Register of Sasines Part 1

1861 to 1864 and 1901 <u>to</u> 1917

6. Decuntur 579 Owned wearph 17

## 20 hours 1879.

Sir, Referring to the loviendar Letter of the late ! Deputy Resper of Records of date 26 June 1871 Araumid: thing to you in pursuance of the Lands Registers (Scotland) act 1805 the abridgment of Samier for the boundry of Sutherland, I now beg to advice you that in conthimation of that transmission which terminated of date 1860 there is now forwarded to you a toolime bringing down the work to the close of the year 1864.

## This transmission is made to you on

The footnig and for the purposes mentioned in the before mentioned Letter of 26 gues in and Ishall feel obliged by your acknowledging receipt of the bolume which is forwarded to you by Railway.

Jane,

your me. obeat Low. John b b hinste

Airi ,

Deputy Keefer of Presents

The Sheriff blerk of Insherlandshere Dorwoch

bounty of Sutherland

Register glasmes 1861-64.

Received 22. hn: 1879. Senden Jaypor Shinff- Club

# REGISTERS OF SEISINS.

## SUTHERLAND.

#### Jan. 14. 1861.

GEORGE POLSON, Cooper, Navidale, gets Assig., Jan. 11. 1861, by George Munro, formerly Mason, Helmsdale, now residing at Farnich (Fanich?),—to Lease by George Granville Sutherland Leveson Gower, Duke of Sutherland, Apr. 25. May 2. 1853,—of 2 Lots of ground with the Houses and Erections thereon, in the Village of HELMSDALE on the north east side of Sutherland Street, par. formerly Loth now Kildonan. (Vide 7 S. No. 70). P. R. 63. 67. Kildonan. (Vide 7 S. No. 70).

#### Feb. 25. 1861.

Lady EMMA AUGUSTA CAMPBELL residing in St. Cuthbert Street, Edinburgh, gets Assig., Feb. 2. 7. 1861, by the Trustees under the Mar. Con. between George Dempster of Skibo, and Joanna Hamilton Dundas, his spouse,-to Bond and Disp. for £8000, to the extent of £7300, by the said George Dempster, with consent of the Parliamentary Trustees for selling, &c. parts of the Estate of Skibo, to James Balfour of Whittingham, Dec. 30. 1836.—Jan. 9. 1837,—secured over the lauds of SKIBO CASTLE called the MAINS of SKIBOLL, with the Castle or Fortalice and Brewery of the same, and others. (Vide 5 S. No. 21). G. R. 3128. 77.

#### Feb. 25. 1861.

The Trustees under the Mar. Con. between GEORGE DEMP-STER of Skibo, and JOANNA HAMILTON DUNDAS, his spouse, get Bond and Disp. for £7300, by the said George Dempster, Feb. 23. 1861,—over the lands of SKIBO CASTLE called the MAINS of SKIBOLL with the Castle or Fortalice and Brewery of the same;-Barony of Skibo;-parts of the lands and Estate of Over Skibo closely adjacent to the Mansion House of Skibo, viz., that Field called the Dovecot Park, and that Piece of ground called Croft Gilbert immediately to the west of the Yellow Yard or Orchard of Skibo; Towns and lands of Alustie, Ardalzies, Alvaich and Ferryton, with the Passages and Ferry Boat on the Shore of Portnaculter, and Salmon Fishings on the Water of Polchurick, Ferryan and Ardnakolkie, and the northmost of the 2 Mills of Sidderay, par. Dornoch;--Tenandry of Pulrossie; and Town and lands of Newton and Pendicles thereof called Clashnaranish and Inchnabulkin, par. Creech ;—part of the lands and Estate of Skibo called Blackpenny adjacent to the Mansion House of Over Skibo on the east thereof; and the Town and 2 Davoch lands of Over Skibo with the Pendicle thereof called Achgormlie, par. Dornoch ;-and Teinds;-under exceptions. G. R. 3128. 86.

Bank Agent, residing in Dingwall, Apr. 15. 1861,-of a Tenement and Yard now divided into two parts, on the east side of the Public Street of DORNOCH, par. Dornoch.

P. R. 63, 120.

#### May 6. 1861.

JOHN MACKAY, presently residing at Achurigle of Rose-hall, gets Lease for 99 years from Whitsunday 1845, by George Granville Sutherland Leveson Gower, Duke of Sutherland, Nov. 1. 25. 1859,--of a Lot of Building ground to the north of and fronting the Public Road leading from the Castle of Dornoch to the Receiving House, in the Burgh of DORNOCH, P. R. 63. 138. par. Dornoch.

(6) May 16. 1861. ELIZABETH JOHNSTON, relict of William Robert Baillie, W.S., as his General Disponee and Executor, grants Disch., May 8. 1861,—of Bond and Assig. and Disp. for £500, by George Dempster of Skibo, Jul. 11. 1859,-and declares the lands of SKIBO CASTLE called the MAINS of SKIBOLL, with the Castle or Fortalice and Brewery of the same, and others,-disburdened thereof. (Vide 7 S. No. 42).

G. R. 3143. 90.

#### May 16. 1861.

The Trustee of ALEXANDER RANALDSON MACDONELL of Glengarry and Clanranald, grants Disch., May 10. 1861,— of Bond and Disp. for  $\pounds 6000$ , to the extent of  $\pounds 2500$ , by George Dempster of Skibo, Nov. 7. 1857,—and declares the lands of SKIBO CASTLE called the MAINS of SKIBOLL, 

#### May 16. 1861.

ANN ALLAN, presently residing at Greenhill Gardens near Edinburgh, relict and Executrix of George Bean Macdonell, Surgeon, E.I. Co. Serv., grants Disch., Apr. 29. 1861,-of Bond and Disp. and Assig. for £1000, and Premiums of Insurance, by George Dempster of Skibo, during his life, to the Trustees of James Macdonell, W.S., Feb. 15. 1850,-and Bond Corrob. and Disp. for said £1000, to the said Ann Allan, Jul. 22. 1857,and declares the lands of SKIBO CASTLE called the MAINS of SKIBOLL, and others,-disburdened thereof. (Vide 7 S G. R. 3143. 101. No. 10).

Apr. 18. 1861. WILLIAM MUNRO, Railway Contractor, residing at White Colne, Co. Essex, Registers Disp. to himself, by Hector Munro,

May 16, 1861. (9)The surviving Trustee of CECIL MELLISS, relict of John Cowan, Flesher, Edinburgh, grants Disch., May 8. 1861,-of Α

(11)

(13)

Bond and Assig. and Disp. for £500, and Premiums of Insurance, by George Dempster of Skibo, Jul. 11. 1859,-and declares the lands of SKIBO CASTLE called the MAINS of SKIBOLL, and others,-disburdened thereof. (Vide 7 S. No. 41).

G. R. 3143. 108.

May 16. 1861.

DAVID CHALMERS, M.D., Edinburgh, and Barbara Bell, his spouse, grant Disch., May 11. 1861,—of Bond and Disp. for £2700, to the extent of £2200, by George Dempster of Skibo, with consent of the Trustees therein mentioned, Nov. 28.—Dec. 19. 1837,—and declare the lands of SKIBO CASTLE called the MAINS of SKIBOLL, and others,-disburdened thereof. (Vide 4 S. No. 29). G. R. 3143. 113.

(11) May 16. 1861. The Trustees of the FREE CHURCH MINISTERS WIDOWS AND ORPHANS FUND, grant Disch., May 14. 1861,-of Bond and Disp. for £10,000, to the extent of £6800, by George Dempster of Skibo, to the Royal Bank of Scotland, Mar. 5. 1849; and declare the lands of SKIBO CASTLE called the MAINS of SKIBOLL, with the Castle or Fortalice and Brewery of the same, and others,-disburdened thereof. (Vide 7 S. No. 56). G. R. 3143. 119.

### (12) May 16. 1861. The Trustees of WILLIAM YOUNGER of Craigielands, Brewer, Edinburgh,-MARY DOUGLAS residing in Nelson Street, Edinburgh, as Trustee for behoof of herself and the Trustees and Executors of JANET and BARBARADOUGLAS, her sisters,-and the Trustees under the Mar. Con. between ALEXANDER GORDON of Campbeltown, and SARAH LAWSON, his spouse, grant Deed of Restriction, May 11. 13. 1861,—of Bond and Disp. for £6000, to the extent of £3500, by George Dempster of Skibo, to the Trustee of Alexander Ranaldson Macdonell of Glengarry and Clanranald, Nov. 7. 1857,-Bond and Disp. for £10,000, to the extent of £2000, by the said George Dempster, with consent therein mentioned, to the Royal Bank of Scotland, Mar. 5. 1849,-and Bond and Disp. and Assig. for £1000, by the said George Dempster, Aug. 17. 1853, and Bond Corrob. and Disp. for said £1000, Jul. 22. 1857,-declaring the 9 Penny land of MACKAILL including that Portion thereof commonly called Balblair; and a small Portion of the lands and Barony of Skibo to the east of said lands of Mackail and Balblair, and Teinds, par. Creich,disburdened thereof,—and *restricting* the security to the other lands. (*Vide* No. 7, 7 S. No. 21, and No. 11).

G. R. 3143, 126.

#### May 16. 1861.

Lady EMMA AUGUSTA CAMPBELL residing in St. Cuthbert Street, Edinburgh, and DAVID CHALMERS, M.D., Edinburgh, grant Deed of Restriction, May 2. 7. 1861,-of Bond and Disp. for £8000, by George Dempster of Skibo, with consent therein mentioned, to James Balfour of Whittinghame, Dec. 30. 1836 .- Jan. 9. 1837, - declaring the 9 Penny land of MACKAILL including that Portion thereof commonly called Dalblair; and a small Portion of the lands and Barony of Skibo to the east of said lands of Mackaill and Balblair, and Teinds, par. Creich,-disburdened thereof,-and restricting the security to other lands. (Vide No. 2).

#### G. R. 3143. 130.

(14) May 16. 1861. KATHERINE HAWKINS DEMPSTER, CHARLOTTE LOUISA HAWKINS DEMPSTER, HELEN HAWKINS DEMPSTER and GERTRUDE JEMIMA HAWKINS DEMPSTER, daughters of James Whitshed Hawkins, Advocate, grant Deed of Restriction, Apr. 15. 17. 1861,---of 4 Bonds and Disp. for £512. 10s. each, by George Dempster of Skibo, all dated Apr. 28. 1860,-declaring the 9 Penny land that Portion thereof commonly of MACKAILL including called Balblair; and a small Portion of the lands and Barony of Skibo to the east of said lands of Mackaill and Balblair, and Teinds, par. Creich,-disburdened thereof,-and restricting the security to other lands. (Vide 7 S. Nos. 51, 52, 53 and 54). G. R. 3143, 134.

(16) May 21. 1861. The Trustees of GEORGE GOLDIE, M.D., York,—and the Trustees for behoof of the following parties, (viz., the Factor loco tutoris for DONALD SIMON FRASER and JOHN LOGAN FRASER, ....., ELIZABETH KENNEDY LAURIE, spouse of James Dickson, ..., and the Tutor to ELIZA JANE MANSEL MACKENZIE, only child of Richard James Mackenzie, Surgeon, Edinburgh), grant Deed of Restric-tion, May 13.—20. 1861,—of Bond and Disp. for £5000, by George Dempster of Skibo, Jul. 22. 1857,—and Bond and Assig. for £1000, by the said George Dempster to the Executor of Eleonora Sharpe, relict of Charles Sharpe of Hoddam, Feb. 12. 1852,—declaring the 9d. land of MACKAILL including that Portion thereof commonly called Balblair; and a small Portion of the lands and Barony of Skibo to the east of said lands of Mackaill and Balblair, and Teinds, par. Creich, -disburdened thereof,-and restricting the securities to other lands. (Vide 7 S. Nos. 13 and 44). G. R. 3146, 168.

(17) May 21. 1861. JOHN SUTHERLAND residing at Lothbeg, gets Assig., May 4. 1861, by the Caledonian Banking Company,—to Lease by George Granville Sutherland Leveson Gower, Duke of Sutherland, to Robert Fraser, Fishcurer, Helmsdale, Apr. 3. 7. 1854,-of 2 Lots of Building ground on the south side of Dunrobin Street, in the Village of HELMSDALE, par. formerly Loth now Kildonan. (Vide 7 S. No. 18).

P. R. 63. 162.

#### May 21. 1861.

(18)

DONALD FRASER, Fishcurer, Helmsdale, gets Assig., May 7. 1861, by Edward Strathearn Gordon, Advocate, Edinburgh, -to Lease by George Granville, Duke of Sutherland, to Joseph Gordon Mackay, Merchant and Postmaster, Helmsdale, Oct. 8. Nov. 11. 1840,—of a Lot of Building ground on the west side of Stafford Street, HELMSDALE, par. formerly Loth now Kildonan. (Vide 7 S. No. 68). P. R. 63, 163.

#### May 27. 1861.

PAUL GORDON, Merchant, Helmsdale, gets Assig., May 4. 1861, by the Caledonian Banking Company,-to Lease by George Granville Sutherland Leveson Gower, Duke of Sutherland, to William Bruce, Fishcurer, Helmsdale, Apr. 3. 7. 1854,—of 2 Lots of Building ground on the north side of Dunrobin Street, in the Village of HELMSDALE, par. for-merly Loth now Kildonan. (*Vide* 7 S. No. 17).

P. R. 63. 167.

#### Jun. 5. 1861.

WILLIAM MACKAY, House Carpenter, Dornoch, gets Assig., Jun. 4. 1861, by John Mackay, sometime residing at Achurigle of Rosehall, and presently residing at Poles near Dornoch,--to Lease by George Granville Sutherland Leveson Gower, Duke of Sutherland, Nov. 1. 25. 1859,—of a Lot of ground with the Houses and other Erections thereon, on the north side of the Public Road leading from the Castle of Dornoch to the Receiving House, in the Burgh of DORNOCH, par. Dornoch. (Vide No. 5). P. R. 63, 179.

#### Jul. 8. 1861.

GEORGE GRANVILLE WILLIAM MACKENZIE SUTHERLAND LEVESON GOWER, DUKE of SUTHER-LAND, Seised,-in the lands and others comprehending and constituting the whole Estate and Country of RAE, viz., the Town and lands of RIBIGILL, Miln and Miln lands thereof, Keanlochmore, Keanlochbeg, Mussal, Dalkeapach, Handryer, Arnaboll and the Salmon Fishings upon the Water of Drietary, Hunlown, Miln and Miln lands, Eriboll, Strathbeg, Handchoirie, Houp and Salmon Fishings thereof, the Forest and Forest lands of Diriemore, and Forest Towns of Auldinnie and Loane and Salmon Fishings thereof upon the Water of Garnrone, Ardbeg, Ardmore, Keanlochbervie, Alschourbeg, Alschourmore, Carumanoch, Sandwood, Kearvag, Havesh, Keoldale, and Salmon Fishings in the Water of Duirness and Cruives thereof, Crangillicle, Borlie, Slamaness, Balnakill, Forret, Gavell, Crossbell, Balnamulick, Sandgayes, Handhoan, Rispyne, Fraskill, Strathmelness, Melness and Milns and Mill lands of the same, Handgyle, Scorlumy, Strathtongue, Caldabacklie, Tongue, Miln and Miln lands thereof, Kirkaboll, Scrabuster, Kinnisaide, Releyden, Oldlangwart, Torrantarrow, Lettermore, Borgiemore, Torrisdale, Skerra, Handroyan and Handcolm; lands of Edderachilless with the Pertinents thereof, viz., Fenziedaillies, Saxfurd or Laxford, with the Salmon Fishings of the same, Scouriebeg, Scouriemore, Caldstroam, and the Island of Handa; Teinds of the lands and Barony of

May 18. 1861. (15)The SCOTTISH EQUITABLE LIFE ASSURANCE SOCIETY, get Assig., May 14. 1861, by John Gordon of Aikenhead,-to Bond and Disp. for £8000, to the extent of £6000, by Daniel Gilchrist of Ospisdale, Jan. 31. 1842,-secured over the Town and lands of HOSPISDALE or OSPISDALE, and others. (Vide 6 S. No. 12).

G. R. 3145. 15.

Ardurness, viz., the lands of Galdwall, Kealdale, Cramugacle, Gerrongarve, Terragavish, Carumanoch, Boroly, Slaness and Salmon Fishings upon the Water of Avongarrone and Sandwood, and Salmon Fishings on the Water of Ardurness and the Fishing of Cruives thereof, with the Miln of the same, the Island of Hoa and other Islands there with the Sea Ports of the same, and of the lands of Sandwood, Alschourbeg and Alschourmore, par. . . . . . . ;- on Gen. Disp. and Settl. by George Granville Sutherland Leveson Gower, Duke of Sutherland, Jan. 28. 1858. (Vide CAITHNESS). G. R. 3156. 105.

#### Jul. 8. 1861.

SIDNEY HADWEN, Kildonan Lodge, *Registers Disp.* to him-self, by George Dempster of Skibo, May 15. 1861,—of the Ninepenuy lands of MACKAILL including that Portion thereof commonly called Balblair with the Houses and others; and a small Portion of the lands and Barony of Skibo to the east of said lands of Mackaill and Balblair, and Teinds, (under exceptions), par. Creich. P. R. 63. 197.

#### Sept. 9. 1861.

The Trustees under the Mar. Con. between DAVID OGILVY, EARL of AIRLIE, and MARGARET BRUCE of Cowden, afterwards MARGARET, COUNTESS of AIRLIE, grant Deed of Restriction, Aug. 31.-Sept. 5. 1861,-of Bond and Disp. for £850, by George Dempster of Skibo, to Katherine, Charlotte-Louisa, Helen and Gertrude-Jemima Hawkins, daughters of James Whitshed Hawkins, Advocate, Nov. 11. 1843,—and Bond and Disp. for £10,000, to the extent of £1200, by the said George Dempster, to the Royal Bank of Scotland, Mar. 5. 1849,—declaring the 9d. land of MACKAILL includ-ing that Portion thereof commonly called Balblair; and a small Portion of the lands and Barony of Skibo to the east of said lands of Mackaill and Balblair, and Teinds, par. Creich,--disburdened thereof,—and *restricting* the security to the other lands. (*Vide* 7 S. No. 55, and No. 12). G. R. 3167. 137.

(24) Sept. 16. 1861. JOANNA HAMILTON DUNDAS, with consent of George Dempster of Skibo, her husband, grants Deed of Restriction, Sept. 13. 1861,-of her liferent annuity of £700, in their Mar. Con., May 7. 1827,—declaring the 9d. land of MACKAILL including that Portion thereof commonly called Balblair; and a small Portion of the lands and Barony of Skibo to the east of said lands of Mackaill and Balblair, and Teinds, par. Creich, -disburdened thereof,--and restricting the security to the other lands. (Vide 5 S. No. 28). G. R. 3168. 189.

#### Nov. 12. 1861.

JOHN FORBES, Merchant, Lochinver, gcts Lease for 99 years from Whitsunday 1859, by George Granville William Mackenzie Sutherland Leveson Gower, Duke of Sutherland, Oct. 15. 22. 1861,—of a Lot of Building ground at FEULIN, LOCHINVER on the south side of the County Road leading from the Bridge across the River Inver through the Village of Lochinver, par. Assynt. Ğ. R. 3178. 70.

(26) Nov. 28. 1861. The INCLOSURE COMMISSIONERS FOR ENGLAND AND WALES, grant Order of Apportionment and Disch., Nov. 14. 1861,—of 2 Rent Charges amounting together to £60. 15s. 7d., in respect of Certificates of Advance for £507, and £428, Jul. 4. 1851, and Aug. 20. 1852,-declaring the 9d. land of MAC-KAILL,—disburdened thereof,—and apportioning the same on the remaining lands. (Vide 6 S. Nos. 3 and 7). G. R. 3183. 23.

(27)Dec. 4. 1861. The COMMERCIAL BUILDING INVESTMENT SOCIETY OF THE CITY OF GLASGOW, get Bond for £200, by John Forbes, Merchant, Lochinver, Dec. 3. 1861,—and in security thereof, Assig. to Lease by George Granville William Mac-Kenzie Sutherland Leveson Gower, Duke of Sutherland, Oct. of the Road leading through the Village of Lochinver, par. Assynt,--with Assig. thereon, by the said James Clarke, to Murdo M<sup>°</sup>Kenzie, . . . . , Oct. 30. 1861. P. R. 63. 271.

#### Dec. 18. 1861.

ANDREW MACKAY, Merchant, Helmsdale, gets Tack for 99 years from Whitsunday 1820, by Elizabeth, Marchioness of Stafford and Countess of Sutherland, with consent of George Granville Leveson Gower, Marquess of Stafford, her husband, Sept. 11. 13. 1826,—of 4 Lots of Building ground on the north side of Dunrobin Street and south side of Sutherland Street in the Village of HELMSDALE, (par. Loth).

P. R. 63. 274.

#### Dec. 19. 1861.

MARGARET SUTHERLAND, Merchant, Golspie, relict of John Low, sometime Merchant there, and David Low, their son, get Lease, in liferent and fee respectively, by George Granville William Sutherland Leveson Gower, Duke of Sutherland, Nov. 7. 19. 1861,-of a Lot of Building ground measuring 83 Feet in front of, and another Lot of Building ground measuring 72 Feet in front of and both on the south side of the Main Street of GOLSPIE, par. Golspie, -the first Lot being for 99 years from Whitsunday 1818, and the second Lot for 99 years from Whitsunday 1832. G. R. 3187. 152.

#### Dec. 20. 1861.

GEORGE GRANVILLE WILLIAM, DUKE of SUTHER-LAND, as heir of tailzie and provision to George Granville, Duke of Sutherland, his father, Registers Decr. Sp. Serv., Dec. 4.\*1861,-of the Earldom of SUTHERLAND;-the Barony of Ardurness;-lands of Kilmallie, Kirkton, Skibo Mains, east part of Skibo and Wester Skibo; Ullestie, Ardalles, Auchraich, Sythera. Davochfyne, Drumderan, Ferritown of Portnacoulter, and Miln of Skibo; Palace of Dornoch and Town of Dornoch, Ward called the Bishop's Ward, and lands of Ernoch, and Mill of Dornoch, lands of Rogartmore and Miln, Skail and Regoboll, and Patronage of the Parish Kirk of Kildonald and Chapel of Kinnald;-lands of Chanterfield or Auchinchanter; -Auchindeans, and half Town and lands of Clyne Kirktown; G. R. 3188. 3. —and Teinds.

(32) Dec. 20. 1861. GEORGE GRANVILLE WILLIAM, DUKE of SUTHER-LAND, Registers Disp. and Deed. of Entail by himself, Oct. 16. 1861,--of the lands and others comp. and constituting the whole Estate and Country of REAY, (excepting the Barony of Farr), viz., the Town and lands of RIBIGILL, Miln and Mill lands thereof, Keanlochmore, Keanlochbeg, Mussal, Dalkeapach, Handryer, Arnaboll and the Salmon Fishings upon the Water of Drietary, Hunlourn, Milu and Miln lands, Eriboll, Strathbeg, Handchoirie, Houp and Salmon Fishings thereof, the Forest and Forest lands of Diriemore, and Forest Towns of Auldinnie and Loane and Salmon Fishings thereof upon the Water of Garnrone, Ardbeg, Ardmore, Keanlochbervie, Alschourbeg, Alschourmore, Carumanoch, Sandwood, Kearvag, Havesh, Keoldale, and Salmon Fishings in the Water of Duirness and Cruives thereof, Crangillicle, Borlie, Slamaness, Balnakill, Forret, Gavell, Crossbell, Balnamulick, Sandgayes, Handhoan, Rispyne, Fraskill, Strathmelness, Melness and Milns and Miln lands of the same, Handgyle, Scorlumy, Strathtongue, Calda-backlie, Tongue, Miln and Miln lands thereof, Kirkaboll, Scrabuster, Kinniesaide, Releyden, Oldlanquart, Torrantarrow, Lettermore, Borgiemore, Torrisdale, Skerra, Handroyan and Handcolme; lands of Edderachilles with the Pertinents thereof, viz., Fenziedaillies, Saxfurd or Laxford with the Salmon Fishings of the same, Scoriebeg, Scouriemore, Caldstroam, and the Island of Handa; Teinds of the lands and Barony of Ardurness, viz., the lands of Galdwall, Kealdale, Cramugacle, Gerrongarve, Terragavich, Carumanoch, Boroly, Slaness, and Salmon Fishings upon the Water of Avongarrone and Sandwood, and Salmon Fishings upon the Water of Ardurness and the Fishing of Cruives thereof, with the Miln of the same, the Island of Hoa and other Islands there, with

15. 22. 1861,—of a Lot of Building ground at FEULIN. LOCHINVER on the south side of the County Road leading from the Bridge across the Inver through the Village of Lochinver, par. Assynt. (Vide No. 25). G. R. 3184. 46.

#### Dec. 18. 1861.

JAMÉS CLARKE, Tacksman of and residing at Oldney, gets Tack for 99 years from Whitsunday 1844, by George Granville Sutherland Leveson Gower, Duke of Sutherland, Jul. 15. 31. 1851,—of a Lot of ground with the Dwelling House thereon, at FEULIN of LOCHINVER, on the north side

the Sea Ports of the same, and of the lands of Sandwood, Alschourbeg and Alschourmore. (Vide CAITHNESS). G. R. 3188. 54.

#### Dec. 30, 1861.

DONALD GRAY, Writer, Golspie, and Agent there for the British Linen Company, gets Assig., Dec. 23. 1861, by Margaret Sutherland, Merchant, Golspie, relict of John Low, sometime Merchant there, and David Low, their son,-to Lease by George Granville William Sutherland Leveson Gower, Duke of Sutherland, Nov. 7. 19. 1861,--of a Lot of Building ground

measuring 83 Feet in front of, and another Lot of Building ground measuring 72 Feet in front of and both on the south side of the Main Street of GOLSPIE, par. Golspie. (Vide No. 30). G. R. 3189. 134.

Dec. 30. 1861.

(34)ANDREW STORIE, W.S., Edinburgh, grants Deed of Restric-tion and Disch., Dec. 30. 1861,-of Bond Corrob. and Disp. for £1500, by George Dempster of Skibo, Jul. 22. 1857,-declaring the 9d. land of MACKAILL including a Portion thereof commonly called Balblair, and a small Portion of the lands and Barony of Skibo to the east of said lands of Mackaill and Balblair, and Teinds, par. Creich,-disburdened thereof,-and restricting the security to the other lands. (Vide 7 S. No. 9). G. R. 3189. 135.

#### Jan. 14. 1862.

MURDO MACKENZIE, Merchant, Lochinver, gets Assig., Dec. 27. 1861, by James Clarke, Tacksman of and residing at Oldney,---to Lease by George Granville Sutherland Leveson Gower, Duke of Sutherland, Jul. 15. 31. 1851,-of a Lot of ground with the Dwelling House and Buildings and Erections thereon at FEULIN of LOCHINVER, on the north side of the Road leading through the Village of Lochinver, par. Assynt. P. R. 63. 287. (Vide No. 28).

#### Jan. 25. 1862.

JOHN MACLEOD, Fishcurer, Helmsdale, gets Assig., Jan. 17. 1862, by Andrew Mackay, Merchant there,---to Lease by Elizabeth, Marchioness of Stafford and Countess of Sutherland, and George Granville Leveson Gower, Marquess of Stafford, her husband, Sept. 11. 13. 1826,-of 4 Lots of ground with the Houses and Erections thereon, on the north side of Dunrobin Street and south side of Sutherland Street, HELMS-P. R. 64. 6. DALE. (Vide No. 29).

Feb. 14. 1862.

The INCLOSURE COMMISSIONERS FOR ENGLAND AND WALES, grant Order, Feb. 13. 1862,—apportioning a Rent Charge of £29. 19s. 4d., in respect of Absolute Order, Feb. 12. 1857, on the lands of FLODE and SWORDALE, par. Creich,—and declaring the lands of BALBLAIR, par. Creich, -discharged of said Rent Charge. (Vide 7 S. No. 6).

G. R. 3197. 152.

SUTHERLAND.

(37)

(38) Feb. 15. 1862. The BRITISH LINEN COMPANY, get Assig., Feb. 10. 1862, by John Macleod, Fishcurer, Helmsdale,--to Lease by Elizabeth, Marchioness of Stafford and Countess of Sutherland, with consent of George Granville Leveson Gower, Marquess of Stafford, her husband, to Andrew Mackay, Merchant, Helmsdale, Sept. 11. 13. 1826,-secured over 4 Lots of ground with the Houses and other Erections thereon, on the north side of Dunrobin Street and south side of Sutherland Street, in the Village of HELMSDALE. (Vide No. 36). P. R. 64. 38.

#### Feb. 17. 1862.

JOHN KENNEDY of Kirkland, gets Bond and Disp. for £8100, by Sir Charles William Augustus Ross of Balnagown, Sept. 19, 1861,-over the lands and Barony of BALNA-GOWN, and others, (under exception),—as particularly de-scribed in Sasine in his favor, recorded Jul. 3. 1824. (Vide G. R. 3198. 14. Ross).

#### Feb. 20. 1862.

GEORGE GRANVILLE WILLIAM SUTHERLAND LEVE-SON GOWER, DUKE of SUTHERLAND, as heir to George Granville Sutherland Leveson Gower, Duke of Sutherland, his father, Registers Decr. Sp. and Gen. Serv., Jan. 13. 1862,of the 2 Davoch lands of EMBO with the Manor House thereof, and lands of Hilltown and Auchintreasurer, par. Dor-G. R. 3198. 124. noch.

Houses, Stables and other Buildings thereon, in the Village of HELMSDALE pertaining to the said Donald Ross sen.

P. R. 64. 70.

#### Apr. 19. 1862.

GEORGE GRANVILLE WILLIAM, DUKE of SUTHER-LAND, Registers Disch. and Ren. to himself, Apr. 17. 1862, by George Loch, of Albemarle Street, Co. Middlesex, Barrister-at-Law,--of £520, being the redemption charge in Con. of Wadset between Elizabeth, Marchioness of Stafford, and George Granville, Marquess of Stafford, her husband, and James Loch of Lincolns Inn, London, Barrister-at-Law, Sept. 18. 23. 1813, and of the lands of KIRKTOMY, and Teinds, par. Farr,—and Reconvey. containing Clause of Resig. ad Rem. to the said Duke,—of said lands and others. (Vide 6 S. No. 19). G. R. 3208. 58.

#### Apr. 21. 1862.

GEORGE LOCH of the Middle Temple, Barrister-at-Law, Registers Disp. to himself in liferent, by George Granville William, Duke of Sutherland, Apr. 17. 1862,—of the MAINS FARM of EMBO, being part of the 2 DAVOCH LANDS of P. R. 64, 72. EMBO, par. Dornoch.

#### May 7. 1862.

ROBÉRT MUNRO, Clerk to John and Robert Tennent, Brewers, Glasgow, Registers Feu Con. between George Dempster of Skibo, and Colin Munro, son of Samuel Munro, Wright, Rosebank by Clashmore, Feb. 13. 14. 1851,-of 21 Falls of ground with the Dwelling House thereon, at ROSEBANK on the east side of the High Road from Clashmore to the Meikle Ferry, being part of the Estate of SKIBO, par. Dornoch. G. R. 3210. 87.

#### And eod. die

(45)Assig. by the said Colin Munro, to the said Robert Munro, Apr. 30. 1862,-of said Feu Con. G. R. 3210. 91.

#### May 15. 1862.

KENNETH MACKENZIE, Edinburgh, and JOHN ORD MACKENZIE, W.S. there, and survivor of them, in Trust, get Bond and Disp. for £1500, by George Dempster of Skibo, May 9. 1862,-over the lands of SKIBO CASTLE called the MAINS of SKIBOLL with the Castle or Fortalice and Brewery of the same, earld. Sutherland ;---the Barony of Skibo; -parts of the lands and Estate of Over Skibo closely adjacent to the Mansion House of Skibo, viz., that Field called the Dovecot Park to the north west of said Mansion House, and that Piece of ground called Croft Gilbert and Plantation thereon; Towns and lands of Alustie, Ardalzies, Alvaich and Ferryton with the Passages and Ferry Boat on the Shore of Portnaculter, and Salmon Fishings on the Water of Polchurick, Ferryan and Ardnakolkie with the northmost of the two Mills of Sidderay, par. Dornoch; -- Tenandry of Pulrossie, par. Creech, and. Rogart; -- Town and lands of Newton and Pendicles thereof called Clashnarnish and Inchnabulkin, par. Creech ;--part of the lands and Estate of Skibo called Blackpenny, and the Town and 2 Davoch lands of Over Skibo with the Pendicle thereof called Achgormlie, par. Dornoch,---and Teinds ;---under exceptions.

#### G. R. 3212. 35.

#### Jun. 6. 1862. (47)

GEORGE GRANVILLE WILLIAM SUTHERLAND LEVE-SON GOWER, DUKE of SUTHERLAND, Seised,-in the SALMON and other FISHINGS in the DORNOCH FIRTH or Estuary of the Oykill, and Salmon and other Fishings in the Rivers and Streams flowing into said Firth, par..... -on Gen. Disp. and Settl. by George Granville Sutherland Leveson Gower, Duke of Sutherland, 'Jan. 28. 1858. (Vide

Apr. 16. 1862, (41) JOHN ROSS, of the City of Toronto, Canada, Labourer, and his Attorney, Donald Ross, Clerk in the Custom House, Liverpool, and Christina Ross, and Robert Rutherford, Merchant, Helmsdale, her husband, children of Donald Ross, Merchant and Innkeeper there, Register to themselves, Con. between them,---and George Ross, Merchant, Helmsdale, one of the sons of the said Donald Ross sen., by his second marriage, and Executor to him, Jun. 10. 17. 1853,—*relative* to the division, &c. of the Property contained in Leases of Lots of ground with the

Ross, and CROMARTY).

(48)

(49)

G. R. 3219. 139.

#### Jul. 10. 1862.

ALEXANDER ROSS, Blacksmith, Helmsdale, gets Tack for 99 years from Whitsunday 1826, by Elizabeth, Marchioness of Stafford and Countess of Sutherland, with consent of George Granville Leveson Gower, Marquess of Stafford, her husband, Mar. 14. Apr. 21. 1829,-of 2 Lots of Building ground on the south side of Dunrobin Street and west side of Trentham Street, HELMSDALE. P. R. 64. 141.

#### Jul. 15. 1862.

DAVID SUTHERLAND, Baker, Helmsdale, gets Assig., Jul. 29. 1856, by Donald Mackay residing in Helmsdale, son and heir and Executor dative of William Mackay, sometime

62.

ge of

**i**. 70.

IER-

2, by

er-at-

n. of

and

and

·Law,

, and

ig. ad e 6 S.

8. 58.

Law,

nville

INS

DS of

4. 72.

ment,

pster

right,

lls of

ANK

b the

par.

unro,

0. "91.

ORD

Γrust,

škibo,

d the

e and

Skibo;

acent

d the

e, and

tation

vaich

the the Water

nmost

ry of ds of

Inch-

te of

lands

rmlie,

2. 35.

EVE-

n the

IRTH

igs in

erland

(Vide

. 139.

ck for

0. 87.

Stafford and Countess of Sutherland, with consent of George Granville Leveson Gower, Marquess of Stafford, her husband, to Alexander Ross, Blacksmith, Helmsdale, Mar. 14. Apr. 21. 1829,---of 2 Lots of Building ground on the south side of Dunrobin Street and west side of Trentham Street, HELMS-DALE,—but that only to the extent of the Lot of ground with the Houses and other Buildings thereon, on the east side of the Lane betwixt said 2 Lots, which Lease the said William Mackay acquired right by Assig. by the said Alexander Ross, Feb. 4. 1830. (Vide No. 48). P. R. 64. 144.

#### Jul. 15. 1862.

DAVÍD SUTHERLAND, Baker, Helmsdale, gets Not. Instrument, Jul. 14. 1862,-of Tack or Lease by Elizabeth, Marchioness of Stafford and Countess of Sutherland, and George Granville Leveson Gower, Marquis, of Stafford, her husband, to Alexander Ross, sometime Blacksmith, Helmsdale, Mar. 29. (14?) Apr. 21. 1829,-of 2 Lots of Building ground on the south side of Dunrobin Street and west side of Trentham Street, HELMSDALE,-but in so far only as regards the Lot of ground on the east side of the Lane betwixt said 2 Lots;-on Assig. by the said Alexander Ross, to William Mackay, sometime residing at Gartymore, Feb. 4. 1830; and Assig. by Donald Mackay residing at Helmsdale, Jul. 29. 1856. (Vide No. 49). P. R. 64. 147.

#### Jul. 15. 1862.

WILLIAM MCKAY, Gartymore, gets Assig., Feb. 4. 1830, by Alexander Ross, Blacksmith, Helmsdale,—to Tack by Elizabeth, Marchioness of Stafford and Countess of Sutherland, and George Granville Leveson Gower, Marquis of Stafford, her husband, Mar. 14. Apr. 21. 1829,-of 2 Lots of Building ground with the Dwelling House and other Erections thereon, on the south side of Duntoon Street, Trentham Street, HELMSDALE. (Vide No. 50). P. R. 64. 148. thereon, on the south side of Dunrobin Street and west side of

Aug. 11. 1862. JOHN MACKENZIE, Merchant, Golspie Mills, gets Assig., Aug. 6. 1862, by David Sutherland, Baker, Helmsdale,-to

Lease by Elizabeth, Marchioness of Stafford and Countess of Sutherland, and George Granville Leveson Gower, Marquis of Stafford, her husband, to Alexander Ross, sometime Black-smith, Helmsdale, Mar. 29. (14?) Apr. 21. 1829,—of 2 Lots of Building ground on the south side of Dunrobin Street and west side of Trentham Street, HELMSDALE,-but in so far only as regards the Lot of ground on the east side of the Lane betwixt said 2 Lots. (Vide No. 50). P. R. 64. 151.

#### Sept. 5. 1862.

THOMAS MURRAY, Baker, Helmsdale, gets Tack for 99 years from Whitsunday 1827, by George Granville, Duke of Sutherland, Sept. 28. 1840, Oct. 7. 1844,-of 2 Lots of Building ground with the Dwelling House on each of said Lots, on the north side of Sutherland Street and east side of Lilleshall Street, HELMSDALE, par. Loth. P. R. 64. 164.

#### Sept. 5. 1862.

ALEXANDER PENDRITH residing in Golspie, gets Assig., Jan. 14. 1851, by the Trustee on the Seq. Estate of Thomas Murray, sometime Baker, Helmsdale, and afterwards Ship Master or Seaman,-to Tack or Lease by George Granville, Duke of Sutherland, to the said Thomas Murray, Sept. 28. 1840, Oct. 7. 1844,-of 2 Lots of Building ground on the north side of Sutherland Street and east side of Lilleshall Street, HELMSDALE, par. Loth now Kildonan. (Vide No. 53). P. R. 64. 166.

#### Sept. 5. 1862.

(55) ISABELLA PENDRITH, spouse of DONALD GORDON, Labourer, Golspie, and the said Donald Gordon, for his interest, get Not. Instrument, Aug. 29. 1862,-of Tack or Lease by George Granville, Duke of Sutherland, to Thomas Murray, Baker, Helmsdale, Sept. 28, 1840, Oct. 7, 1844,-of 2 Lots of Building ground on the north side of Sutherland Street and east side of Lilleshall Street, HELMSDALE, par. Loth;--on Assig. and Convey. in Disp. and Last Will and Settl. by Alexander Pendrith residing in Golspie, Feb. 19. 1852, and Codicil thereto, Apr. 14. 1855, to the said Isabella Pendrith. (Vide No. 54). P. R. 64. 169.

the two Trontails, viz., Trontailmore and Trontailbeg, and lands of Forseis, viz., Forsinain and Forsinaird with the Mill lands and Milns of the same, par. Reay ;-Town and lands of Linsetcroy and Linsetmore, Town and lands of Douchally, Town and lands of Inveran with the Mansion House thereof and Wood of Glenshinn, with the Mills thereof; lands and Grazings of Greechmore, otherwise described as the Town and lands of Creechmore, Creechblair, Riefinnach and Badercowie or Baderlowie, Carris or Camis, and the Woods and Pasture of Leadmore and Shealing of Torbreck, with the Mansion House thereof; the half of the Salmon Fishing and Water of Shinn with a fourth part of the Salmon Fishing upon the Linn of the same, Salmon Fishing of half of the Water of Shinn and of the Linn of the same, Salmon Fishing of the Coble of and upon the Kyle of Oykell with the half of the Water and of the Linn of the same, and fourth part of the Salmon Fishings of the Linn of the Water of Shinn with the said fourth part of said Linn,-which Fishings are now described as the Salmon Fishing upon the Water and Lynn of Shinn and Miln of Invershinn, par. Creech ;---the lands and Barony or reputed Barony of Assint or Assin, comp. Glenlerach, Nedd, Drumpach, Culkein, Sayne, Unlapool, Cromald, Auldneachie, Elphin, Knockan, Leadbegg and Miln thereof, Leadmore, Riencreich, Stronchrubie, Douchlass, Drumswardalen, Knockmeach, Inverkirkhag, Culachs, Fillin, Inver, Baddidaroch, Airdrow, Torbreck, Assintbeg, Lochbainick, Auchinelvick, Clashmore or Cleishmore, Bracklich, Oldinnie, and the Islands of Ellandura and Ellanchrona pertaining thereto, Stoir, Clacktoll, Clashneshir and Miln of the same, Auchnacarnan, Ardvair, Rientrade,

Sutherland, his father, Seised, --- in the lands of BIGHOUSE,

Auchmore with Triemoir and Poulheargan as Pendicles thereof, Camore, and the two Tubegs, Inchnadamph, and Edrachalda and Miln of the same, par. Assint ;---and Teinds ;---on Crown Ch. Resig. and Conf. to Elizabeth, Duchess of Sutherland, and the said George Granville, Duke of Sutherland, in liferent and fee respectively, Feb. 3. 1836; and Decr. Gen. Serv., Aug. 18. 1862. G. R. 3236. 154.

#### Sept. 23. 1862.

GEORGE GRANVILLE WILLIAM, DUKE and EARL of SUTHERLAND, as heir to George Granville Leveson Gower, Duke of Sutherland, his father, Registers Writ of Cl. Con. by himself, Aug. 26. 1862,—of the Town and lands of CRACAIGG, and Teinds,-as particularly described in Sasine in favor of the said George Granville Leveson Gower, Duke of Sutherland, (Vide 7 S. No. 8). G. R. 3236. 173.

#### Sept. 23. 1862.

GEORGE GRANVILLE WILLIAM, DUKE and EARL of SUTHERLAND, as heir to George Granville, Duke of Sutherland, his father, Registers Writ of Cl. Con. by himself, Aug. 26. 1862,—of a Tenement of land, Kiln and Yard adjacent thereto in DORNOCH on the north east part thereof, Tenement of land and Yard on the north side of the Church Yard of Dornoch; Croft of land called Goosecroft (and another Croft of land called Kilncroft, in warrandice), Croft of land called Croft Peddie, and principal Dwelling House, Kiln and Yard, all in Dornoch, Kiln and Yard with the Crofts of land, viz., Croft of land called Croft Loan in Baloan, and another Croft of land be-east the Town of Dornoch in Bishopfield called Croft Calloch, par. Dornoch ;--certain of the subjects under redemption. G. R. 3236. 174.

#### Sept. 23. 1862.

(59)

GEORGE GRANVILLE WILLIAM, DUKE and EARL of SUTHERLAND, as heir to George Granville, Duke of Sutherland, his father, Registers Writ. of Cl. Con. by himself, Aug. 26. 1862,-of parts of the Estate of SKIBO, viz., the 3 Penny land of Langwell, par. . . . . G. R. 3236. 177.

(60) Sept. 23. 1862. GEORGE GRANVILLE WILLIAM, DUKE and EARL of SUTHERLAND, as heir to George Granville, Duke of Sutherland, his father, Registers Writ of Cl. Con. by himself Aug. 26. 1862,-of a Tenement of Houses consisting of 4 Houses and Stable with the Garden ground behind said Houses, on the north side of the High Street and Church Yard and east side of Dog Street, and a Tenement of land with the Dwelling House thereon and Garden adjacent thereto, all in the Burgh of DORNOCH. G. R. 3236. 179.

ioness leorge sb**an**d, round de of . 141.

*.,* Jul. n and letime (56) Sept. 23. 1862. GEORGE GRANVILLE WILLIAM, DUKE and EARL of SUTHERLAND, as heir to George Granville, Duke of

Sept. 24. 1862. (61) GEORGE GRANVILLE WILLIAM, DUKE of SUTHER-LAND, Registers Disp. containing Clause of Resig. ad Rem. B

by himself, Aug. 26. 1862,-of the Town and lands of URACAIGG, and Teinds, par. .... G. R. 3237. 35.

Oct. 3. 1862.

GEORGE GRANVILLE WILLIAM, DUKE and EARL of SUTHERLAND, as heir to George Granville, Duke of Sutherland, his father, Seised, --- in the Towns, lands and Barony of FARR, comp. the Towns and lands of Armadale and Strathie, with the Salmon Fishings of the same, par. Reay ;—lands of Bronach, Debrit and Cattach ;—the Penny land of Ardbeg, being a part of the Barony of Farr ;—the Grazings part of the Estate of Reay, being parts of the lands of Torrisdale, Borgiemore and others including the Grazings of Islandgoul, the Green of Torrisdale, the west side of Drumcleiff, Baddinadamph, Aultan Roy, Eliginara, and part of Poole, Knock-namoine, Achorostommie, Baddinafaud, Badinacrubaig, Dal-ness, Auchnatoule, Dalnalaine, Ellanreaich, Ellananune, Loanbaddinadamph and Malvaich, par. Tongue ;- Town, lands and Barony of Skelbo with the Castle, Tower, Fortalice or Manor Place of Skelbo; Town and lands of Easter Skelbo, Town and lands of Coull, Eallutter, Crockgrass, Middle Skelbo, Auchindrew, Cubaig and Balvraid; Towns and lands of Grudie, Pitgrudie, Braegrudie, Graigie, Carrochmair, Kirrienamain, Langwell, Wester Aberscross, Easter Abercross, Meikle Torboll and Mill and Mill lands thereof, Little Torboll, Dalnamain and Brae thereof, Auchinduick, Invershinn, Meikle Balblair, and Towns and lands of Avilicks, and Mill and Mill lands thereof, Towns and lands of Pronsie, Castle Pronsie, Pronsiecroy and Pronsienain, Nether Pronsie, Kinicauld, Town and lands of Blairish and Mill thereof, Town and lands of Siberscross, Town and lands of Alimoil, Little Rogart, Knockarthur, Moriness, Morrich, Pittentrail, Pitfuir, Blairish, Leadie, Cainy and Kil-· fedder, Rearquhar, Auchosnich and Ausdale, Auchincloich, Meikle Balblair and Balchraggan, par. Dornoch, Golspy, Clyne, Creech, Kildonan, and Rogart;—Towns and lands of Kilnabraren, Carrol and Killicallumkill with the Milns and Miln lands of the same, par. Clyne ;—Town and lands of Leattie, par. Rogart ;—Town and Mains of Uppat, Manor Place thereof and Pendicles thereto belonging called Strathsteven and Spultie with the Miln and Miln lands of the same, par. Golspie; -Pendicle of the lands and Barony of Skibo to the west of the Glebe and close to Dornoch called Sandycroft or Captain's Park with the Pasture or waste ground attached thereto, and a Lot being No. 17 of the Loanmore of Dornoch, lands of Bishopfield adjacent to Dornoch, small Croft of land and Garden and 2 Dwelling Houses thereto adjoining in the east end of the Burgh of Dornoch, Piece of land called Kilncroft to the north west of Dornoch, Croft of land called Croftmore in Darnoch, Piece of land known by the name of Croftkeil to the north west of Dornoch, with the Houses and Garden belonging thereto, Piece of land called Martins Croft with the Houses thereto belonging on the eastside of Dornoch, a small Croft following Martin's Croft close to the Links of Dornoch, Croft of land called Croft Neil at the west part of Dornoch, 2 Crofts of land, the one commonly called Croft Culloch and the other Croft Mattoch in Dornoch, Tenement or Manse and Yards in the west end of the Burgh of Dornoch, with the Croft of land of 6 Bolls pay commonly called Croft-nacalloch on the west end of Dornoch, being part of the Dean of Caithness his lands and commonly called the Parsonage of Clyne's Manse and Crofts; Crofts and Platts of land of old consisting of 2 Bolls Pay Bear Sowing and Teinds of the same commonly called the Rector or Dean of Canasbaigs Crofts and of late and now called the lands and Place of Westfield; Croft of land consisting of 2 Bolls Pay in the territories of the Burgh of Dornoch, Tenement, Office Houses and Yards in the Burgh of Dornoch on the north side of the Church Yard, with a proportional part of the Commonty of Lonemore; New Tenement of land with the Houses, Barns, Yards, Byres and Stables thereto belonging on the south east part of Dornoch, Kiln Tenement and Yard in Dornoch, Piece of Garden ground called the Piper's Garden, Tenement of land with the Garden adjoinkeeper, Helmsdale, Apr. 7. 1859,-and declares Lease by George Granville Sutherland Leveson Gower, Duke of Sutherland, Feb. 25. Mar. 2. 1858,—of a Lot of ground on the south side of Dunrobin Street, and a Lot of ground on the south side of Sutherland Street, in the Village of HELMS-DALE, par. Kildonan,-disburdened thereof. (Vide 7 S. No. 33). P. R. 64. 181.

Oct. 6. 1862.

HÀRRIET ROSS, spouse of Robert Mackay, Innkeeper, Helmsdale, gets Assig., Oct. 3. 1862, by the said Robert Mac-kay,—to Lease by George Granville Sutherland Leveson Gower, Duke of Sutherland, Feb. 25. Mar. 2. 1858,—of a Lot of ground on the south side of Dunrobin Street, and a Lot of ground on the south side of Sutherland Street, in the Village of HELMSDALE, par. Kildonan. (Vide No. 63).

P. R. 64. 182.

#### Oct. 15. 1862.

GEORGE GRANVILLE WILLIAM, DUKE and EARL of SUTHERLAND, as heir of tailzie and provision to George Granville, Duke of Sutherland, his father, Registers Writ of Clare Constat by himself, Oct. 9. 1862,—of the lands and Barony or reputed Barony of ASSINT or ASSIN, comp. the Towns and lands of Glenlerach, Nedd, Trumpack, Culkein, Ulbonny, Unlapoll, Cromald, Andneachie, Elphin, Knockan, Leadbeg and Miln thereof, Leadmore, Riencreich, Stron-chrubie, Douchlash, Drumswardalen, Knockineach, Inverkirkhag, Culacks, Fillin, Inverbadidaroch, Airdraw, Torbreck, Assintbeg, Lochbainich, Auchincloich, Clashmore, Bracklick, Oldinnie and Islands of Ollandura and Ellanchrona belonging to the same, Stoir, Clacktoll, Clashneshie and Mill thereof, Auchnacarnoch, Ardvair, Reintrade, Auchmore with Tuimore and Poulheargan, being Pendicles of the same, Cullin, Camore, Two Tubegs, Inchnadamph and Edrachalda and Miln thereof, par. Assint;—lands of Little Torboll, Auchachinal, Easwick, Terrorefullock, Achladwick; lands of Michael-Wells, Croftinigiduck, and the other lands and Crofts in and about Dor-noch belonging to the Estate of Little Torboll; lands of Dalmore, par. Dornech;—lands and Estate of Clyne, comp. the Towns and lands of Clynelish, Drumnacroy, Ardachy, Dalchallum, Town and lands of Brora on the east side of the Water thereof, Towns and lands of Kirktown of Clyne, Milntown of Clyne, Miln of Clyne with the Miln lands thereof, and lands of Auchindavet, par. Clyne, and Kildonan; —1 Davoch land of Kilfedderbeg in Strathbrora with the Sheallings thereof particularly called Puttenarb, Kulzean, and Tornachinan with the other Shealings and Grazings thereof, par. Clyne;-Croft of land called Croft Maddock to the east of Dornoch with the Gallowhill north thereof; large Dwelling House or Tenement of Houses commonly called Provost Manson's House with the Office Houses and Gardens belonging thereto, other Houses near the same and the Yard called the Bridge Yard in Dornoch; lands of Cam-busavie with the Pertinents thereof called Cambusmore and Blackstones, par. Dornoch ;- Town, lands and, Barony, of Skelbo with the Castle, Tower, Fortalice or Manor Place of Skelbo, and Mill and Mill lands of the same, Towns and lands of Easter Skelbo, Coull, Eallutter, Crockgrass, Middle Skelbo, Auchindrew, Cubaig and Balvraid, Grudie, Pitgrudie, Braegrudie, Craigie, Carrochmair, Kirrienamain, Langwell, Wester Aberscross, Easter Abercross, Meikle Torboll and Mill and Mill lands thereof, Little Torboll, Dalnamain and Brae thereof, Auchinduick, Invershinn, Meikle Balblair, Avilicks, and Mill and Mill lands thereof, Pronsie, Castle Pronsie, Pronsiecroy and Pronsienain, Nether Pronsie, Kinicauld, Blairish and Mill thereof, Siberscross, Alimoil, Little Rogart, Knockarthur, Moriness, Morrich, Pittentrail, Pitfuir, Blairish, Leadie, Cainy and Kilfedder, Rearquhar, Auchornich and Ausdale, Auchincloich, Meikle Balblair and Balchraggan, par. Dornoch, Golepy, Clyne, Creech, Kildonan, and Rogart ;---and Teinds. G. R. 3240. 39.

のないのないのか

#### Oct. 21. 1862.

(66) Oct. 21. 1862. GEORGE HENDERSON, Shoemaker, Helmsdale, gets Assig. ing thereto in Dornoch, (under exceptions); and Larochs, Oct. 15. 1862, by Isabella Pendrith, and Donald Gordon, Houses, Tenements and Pieces of ground in and about Dornoch; Labourer, Golspie, her husband,-to Lease by George Granville, -and Teinds :---on Con. and Deed of Tailzie and Disp. by Elizabeth, Duchess of Sutherland, and the said George Duke of Sutherland, to Thomas Murray, Baker, Helmsdale, Granville, Duke of Sutherland, in liferent and fee respectively, Sept. 28. 1840, Oct. 7. 1844,-of 2 Lots of Building Aug. 31. 1835; and Decr. Gen. Serv., Aug. 18. 1862. ground on the north side of Sutherland Street and east G. R. 3238, 129. side of Lilleshall Street, HELMSDALE, par. Loth. (Vide P. R. 64. 186. No. 55). Oct. 6. 1862. (63)JAMÉS HENDERSON of Bilbster, grants Disch., Oct. 3. (67) Jan. 9, 1863. ROBERT MACKENZIE, Innkeeper, Bonar Bridge, Registere 1862,-of Bond and Assig. for £80, by Robert Mackay, Inn-

to himself, Feu Con.º between him,-and George Dempster of Skibo, May 14. 17. 1862,—of a Lot of 8 Poles and 26 yards of ground in the Village of BONAR BRIDGE on the south side of the Parliamentary Road leading from Bonar Bridge P. R. 64. 228 to Spinningdale, par. Creech.

#### Jan. 9. 1863.

ALEXANDER MACKENZIE residing at Tulloch near Bonar Bridge, Registers to himself, Feu Con. between him, --- and George Dempster of Skibo, Oct. 31. Nov. 6. 1862, --- of 2 Lots of Building ground with the Dwelling House on each of said Lots, in the Village of BONAR, on the north side of the Parliamentary Road from Bonar Bridge to Portnalick commonly called the P. R. 64. 229. Tongue Road, par. Creech.

(69) Jan. 9. 1863. GEORGE MACGREGOR residing at Bonar Bridge, gets Feu Disp., Oct. 31. 1862, by George Dempster of Skibo,-of a Lot of ground with the Dwelling House and others thereon, in the Village of BONAR BRIDGE on the north side of the Parliamentary Road, being part of the Estate of SKIBO, par. P. R. 64. 231. Creech.

(70) Mar. 27. 1863. The Trustees of JAMES METHUEN, Fishcurer, Leith, get Assig., Mar. 12. 1863, by the National Bank of Scotland,-to Lease by Elizabeth, Marchioness of Stafford, with consent of George Granville Leveson Gower, Marquis of Stafford, her husband, to the said James Methuen, therein designed, Fishcurer, Burntisland, Mar. 14. Jun. 27. 1829,-of a Lot of Building ground with the Buildings thereon, on the south east side of the Castle Park at HELMSDALE, par. Loth,—and Lease by the said Marchioness of Stafford, with consent of her said husband, to Philip Redpath, Merchant, Berwick-on-Tweed, Nov. 4. 1819, Jun. 25. 1823,—of a Lot of Building ground with the Buildings thereon, on the north west side of Harbour Street and east side of Litchfield Street, in the Village of Helmsdale, par. Loth. (Vide 7 S. No. 60). G. R. 3271. 43.

#### Nov. 21. 1863.

(71) The Trustees of ANDREW STORIE, W.S., get Not. Instrument, Nov. 19. 1863,—declaring their right by Disp. by him, Nov. 19. 1856, and Codicil thereto, Aug. 14. 1858,-to £1500, in Bond and Assig. and annualrent Right by George Dempster of Skibo, to the said Andrew Storie, Aug. 5. 1842,-secured over the Tenandry of PULROSSIE, par. Creech, and Rogart .--- and Bond Corrob. and Disp. for said sum of £1500, Jul. 22. 1857,—secured over the lands of SKIBO CASTLE called the MAINS of SKIBOLL with the Castle or Fortalice and Brewery of the same, earld. Sutherland, and others;--under G. R. 3319. 149. exceptions. (Vide No. 34).

### Dec. 2. 1863.

(72) The Trustees for the FREE CHURCH CONGREGATION AT CULNARAH, Parish of Creich, Register Disp. to themselves, by George Dempster of Skibo, Nov. 13. 1863,—of a Piece of ground consisting of 1 Acre on part of which a place of Worship, with a Manse and Schoolhouse and Schoolmaster's Dwelling House have been erected, and Piece of ground adjoining thereto for the purpose of a Glebe, being part of the Estate of SKIBO, par. Creich. G. R. 3322. 21.

(73) Dec. 31. 1805. GEORGE MCLEOD residing at, Achnacard, Ullapool, and Norman M<sup>c</sup>Leod, Cattle Dealer, Stoer, Lairg, get Bond of Relief for £150, by John Forbes, Merchant, Lochinver, Dec. 3. 1863,-and in security thereof, Assig. to Lease by George Granville William Mackenzie Sutherland Leveson Gower, Duke of Sutherland, Oct. 15. 22. 1861,—of a Lot of Building ground with the House and other Buildings thereon at FEULIN, LOCHINVER, (on the south side of the County Road leading from the Bridge across the River Inver through the Village of Lochinver, par. Assynt. (Vide No. 27).

Village of HELMSDALE, par. formerly Loth now Kildonan, -disburdened thereof. (Vide 7 S. No. 40). P. R. 65. 203.

(75) Feb. 29. 1864. The SCOTTISH EQUITABLE LIFE ASSURANCE SOCIETY, get Bond and Disp. for £10,000, by Sir James Matheson of Achany and the Lews, Feb. 24. 1864,—over the Town and Davoch of lands of ACHNESS and Mill thereof, with half of the Salmon Fishing in the Water of Cassly, and the Towns and lands of Inchnaline or Inchnalien or Inchnavalien, Rossall or Rosehall, Inchnakirk or Inisakirk. Badchrieve or Badichrew, Baddingtaggart or Ballintaggart, Langwell and Daltairach sometimes called Daltintach or Dalteinrach or Dalharvie or Dalkarvie, being parts of the said Davoch of lands of Achness; Towns and Davoch of lands of Meikle and Little Altas, comp. the Towns and lands of Auchintowl or Auchtentowl or Auchnatowl, Midtown, Torrilea sometime called Corrilea, Invernauld or Invernauld, Derichea or Derichae or Deriha, Achuragall or Achurigill and Teanbeg sometime called Cairnbeg, with the Mansion House and Offices of Rosehall, and other Houses and Buildings on said lands, which are now known by the general name of the Estate of ROSEHALL, and Teinds, (under exception), par. Creich;-and about 36 Acres of pasture land and about 3 Acres of arable land on the left side of the Water of Chassley, being parts of the Estate of Balnagown. G. R. 3336, 115.

#### Mar. 29. 1864.

(76)

ALEXANDER MACKENZIE, and WILLIAM MAC-KENZIE, both Merchants, residing in Ullapool, and survivor of them, get Tack for 99 years from Whitsunday 1849, by George Granville Sutherland Leveson Gower, Duke of Sutherland, May 31. Jul. 6. 1850,-of a Lot of Building ground at LOCHINVER, on the south side of the Road through Lochinver from Inverbridge to Lochinver House, par. Assynt.

P. R. 65. 257.

#### Mar. 29. 1864.

THOMAS MACKENZIE, Merchant, Lochinver, gets Not. Instrument,-of Tack by George Granville Sutherland Leveson Gower, Duke of Sutherland, to Alexander Mackenzie, and William Mackenzie, Merchants, both residing at Ullapool, May 31. Jul. 6. 1850,—of a Lot of Building ground at LOCH-INVER, on the north side of the Road through Lochinver from Inverbridge to Lochinver House, par. Assynt;—on Assig. by the said Alexander Mackenzie, and William Mackenzie, Šept. 3. 1860, (Vide No. 76). P. R. 65. 261.

(78) May 2. 1864. The Trustees of ALEXANDER MACKENZIE sen., Merchanit, Ullapool, get Bond for £350, by Thomas Mackenzie, Merchant, Lochinver, Apr. 29. 1864,—and in security thereof, Assig. to Tack by George Granville Sutherland Leveson Gower, Duke of Sutherland, to Alexander Mackenzie and William Mackenzie, Merchants, and residing at Ullapool, May 31. Jul. 6. 1850,-of a Lot of Building ground at LOCHINVER, on the south side of the Road through Lochinver from Inverbridge to Lochinver House, par. Assynt. (Vide No. 77).

P. R. 65. 288.

May 7. 1864. (79) ALEXANDER GRANT, Blacksmith, Brora, Registers to himself, Tack for 99 years from Whitsunday 1818, by Elizabeth, Marchioness of Stafford and Countess of Sutherland, with consent of George Granville Leveson Gower, Marquis of Stafford, her husband, Jul. 18. Aug. 10. 1820,—of a Lot of Building ground measuring 25 Falls marked No. 1 on a Plan, on the south side of Sutherland Street in the Village of BRORA, par. Clyne. P. R. 66. 23.

#### May 17. 1864.

(80) WILLIAM DOCKAR, Merchant, London, gets Bond and Disp. for £6000, by Sir James Matheson of Achany and the Lews, May 13. 1864,—over the lands of BALLOAN near the Burgh of Dornoch, par. Dornoch;—and the lands and Barony of Gruids, comp. the Town and Davochs of Pitarskie, with the Mill and Mill lands thereof, Town and lands of Pitfour, Plaids and Clunel, and Pendicles thereof called Arskeg and Salloch or Sallochy, and Upper and Under Braes, and Teinds, par. Lairg. G. R. 3349. 171.

1

G. R. 3327. 21.

(81)

(74) Jan. 21. 1804. ALEXANDER GORDON, Merchant, Helmsdale, grants Disch., Discharts for £60. by Margaret Jan. 19. 1864,—of Bond and Assig. for £60, by Margaret Gordon or Robson residing in Helmsdale, Jun. 17. 1859,—and declares Lease by George Granville Sutherland Leveson Gower, Duke of Sutherland, Dec. 28. 1848, Feb. 6. 1849,-of a Lot of Building ground with the Houses thereon, on the west side of Trentham Street and south side of Sutherland Street, in the

#### May 17. 1864.

The Trustees under the Mar. Con. between ENEAS WILLIAM MACKINTOSH of Raigmore, and GRACE ELLENAUGUSTA MENZIES, his spouse, get Bond and Disp. for £9000, by Sir

(89)

James Matheson of Achany and the Lews, May 13. 1864, over the lands of BALLOAN near the Burgh of Dornoch, par. Dornoch;—and the lands and Barony of Gruids, comp. the Town and Davochs of Pitarskie with the Mill and Mill lands thereof, Town and lands of Pitfour, Plaids and Clunel, and Pendicles thereof called Arskeg and Salloch or Sallochy, and Upper and Under Braes, and Teinds, par. Lairg. G. R. 3349, 174.

#### May 27. 1864.

DANIEL GRANT, Blacksmith, Brora, gets Assig., May 9. 1864, by Alexander Grant, Blacksmith there,—to Lease by Elizabeth, Marchioness of Stafford, with consent of George Granville Leveson Gower, Marquis of Stafford, her husband, Jul. 18. Aug. 10. 1820,—of a Lot of Building ground measuring 25 Falls with the Houses and Erections thereon marked No. 1 on a Plan, on the south side of Sutherland Street in the Village of BRORA, par. Clyne. (Vide No. 79).

P. R. 66. 50.

#### May 31. 1864.

GEORGE GRANVILLE WILLIAM, DUKE of SUTHER-LAND, Seised,—in the SALMON and other FISHINGS in the DORNOCH FIRTH or Estuary of the OYKILL adjacent or contiguous to the lands of Alexander Matheson now of Ardross, and Salmon and other Fishings in the Rivers and Streams flowing into said Firth ;—on Disp. and Deed of Entail by his Grace, Jul. 4. 1862. G. R. 3354. 5.

#### Aug. 9. 1864.

JAMES ANDERSON, Carter, residing in Golspie, *Registers* to himself *Tack* for 99 years from Whitsunday 1850, by George Granville Sutherland Leveson Gower, Duke of Sutherland, Oct. 25. 31. 1851,—of a Lot of Building ground at the west end of the Village of GOLSPIE, par. Golspie.

P. R. 66. 105.

#### (85) Aug. 9. 1864. ALEXANDER MACGREGOR, Merchant, Golspie, *Registers* to himself *Tack* for 99 years from Whitsunday 1820, by George Granville, Duke of Sutherland, Oct. 19. 1855, of a Lot of Building ground on the north side of the Main Street of the Village of GOLSPIE, par. Golspie.

P. R. 66. 110.

#### Sept. 15. 1864.

DONALD GRAY, Agent for the British Linen Company Bank at Golspie, *Registers Assig.* to himself, by Alexander MacGregor, Merchant there, Aug. 27. 1864,—of Lease by George Granville, Duke and Earl of Sutherland, Oct. 19. 1855,—of a Lot of Building ground on the north side of the Main Street of GOLSPIE, par. Golspie. (*Vide* No. 85).

P. R. 66. 120.

#### Sept. 15. 1864.

DONALD GRAY, Agent for the British Linen Company Bank at Golspie, *Registers Assig.* to himself, by James Anderson, Carter, residing in Golspie, Sept. 1. 1864,—of Lease by George Granville Sutherland Levèson Gower, Duke of Sutherland, Oct. 25. 31. 1851,—of a Lot of Building ground at the west end of the Village of GOLSPIE, par. Golspie. (Vide No. 84). P. R. 66. 121.

(88) Oct. 12. 1864. DONALD GRAY, Agent at Golspie for the British Linen Company Bank, grants Disch., Oct. 6. 1864,—of Bond and Assig. for £115, by Donald Ross jun., sometime Merchant, Helmsdale, now Slater, Thurso, Sept. 13. 1858,—and *declares* Lease by George Granville Sutherland Leveson Gower, Duke of Sutherland, to John Mackay, Mason, Helmsdale, Apr. 23. May 1. 1849,—of a triangular shaped Lot of Building ground on the south side of Strathaven Street, in the Village of HELMSDALE, par. formerly Loth now Kildonan,—disburdened thereof. (*Vide* 7 S. No. 27).

P. R. 66. 184.

#### Oct. 12. 1864.

ALEXANDER LAING, Banker, Thurso, gets Assig., Oct. 11. 1864, by Donald Ross jun., sometime Merchant, Helmsdale, now Slater, Thurso,—to Lease by George Granville Sutherland Leveson Gower, Duke of Sutherland, to John Mackay, Mason, Helmsdale, Apr. 23. May 1. 1849,—of a triangular shaped Lot of Building ground on the south side of Strathnaver Street, in the Village of HELMSDALE, par. Loth now Kildonan. (Vide No. 88). P. R. 66. 185.

#### Nov. 17. 1864.

GEORGE POLSON, Shoemaker, Helmsdale, Registers to himself Lease for 99 years from Whitsunday 1839, by George Granville William Leveson Gower, Duke of Sutherland, Oct. 29. Nov. 2. 1864,--of a Lot of Building ground on the north side of Strathnaver Street in the Village of HELMS-DALE, par. Kildonan. P. R. 66. 219.

91) Nov 17. 1864.

JAMÉS GUNN, Lotter, West Helmsdale, *Registers* to himself Leose for 99 years from Whitsunday 1821, by George Granville William Sutherland Leveson Gower, Duke of Sutherland, Oct. 29. Nov. 3. 1864,—of a Lot of Building ground on the north side of Dunrobin Street in the Village of HELMS-DALE, par. Kildonan. P. R. 66. 222.

#### Nov. 17. 1864.

JOSEPH M<sup>c</sup>LEOD, Mason, Helmsdale, *Registers* to himself, *Lease* by George Granville Sutherland Leveson Gower, Duke of Sutherland, Feb. 25. Mar. 2. 1858,—of a Lot of ground on the north side of Dunrobin Street, and a Lot of ground on the south side of Sutherland Street, both in the Village of HELMSDALE, par. Kildonan,—said first Lot being for the space of 62 years, and the second Lot for the space of 68 years from Whitsunday 1857. P. R. 66. 224.

### Dec. 12. 1864.

JOHN MACKENZIE, General Merchant, Golspie, gets Bond for £100, by Joseph Macleod or M<sup>e</sup>Leod, Mason, Helmsdale, Nov. 24. 1864,—and in security thereof, Assig. to Lease by George Granville Sutherland Leveson Gower, Duke of Sutherland, Feb. 25. Mar. 2. 1858,—of a Lot of ground on the north side of Dunrobin Street, and a Lot of ground on the south side of Sutherland Street, both in the Village of HELMSDALE, par. Kildonan. (Vide No. 92).

P. R. 66. 265.

#### Dec. 16. 1864.

THOMAS ARMSTRONG, Shepherd, Elderable, Registers Assig. to himself, by George Polson, Shoemaker, Helmsdale, Nov. 29. 1864,—to Lease by George Granville William Sutherland Leveson Gower, Duke of Sutherland, Oct. 29. Nov. 2. 1864,—of a Lot of Building ground with the Houses and other Erections thereon, on the north side of Strathnaver Street in the Village of HELMSDALE, par. Kildonan. (Vide No. 90). P. R. 66. 283.

EDINBUEGH : NEILL AND CO. PRINTERS TO HER MAJESTY'S STATIONERY OFFICE.

(94)

This page is intentionally blank

# REGISTER OF SASINES.

## INDEX OF PERSONS.

## SUTHERLAND.

1901.

BARROW

•

#### FIRST SUTHERLAND

CE

		DUNLOP— Alexander, Trustees of, 68 Eliza Esther, or Murray, Trustees of, 68
$\mathbf{A}$	C	
	CAITHNESS (FIRST) VOLUNTEER ARTILLERY CORPS, 32, 38 CARNEGIE— Andrew, 59, 82 Louise, or Whitfield, 82 CONGESTED DISTRICTS (SCOT- LAND) ACT, 1897— Trustees for purposes of, 39 COX—	E " ELLAN "— John Sutherland, 35, 44
В	Georgiana Amy, or Murray, 49 CREICH— Parish Council of Parish of, 59 CUTHBERT— Mary, or Gunn, 83	

BARROW—			$\mathbf{F}$
John James, 75, 76, 80			
BRIDGEFORD— George, 62		T.	
BRITISH LINEN COMPANY, 2, 8, 57		D	
BRUCE—			FIRST CAITHNESS VOLUNTEER
Katherine Hamilton, or Laurie, 85			ARTILLERY CORPS, 32, 38
Mary, or Littlejohn, 47			FIRST SUTHERLAND (SUTHER-
Robert Thomas Hamilton, 74, 85			LAND HIGHLAND) RIFLE
Robert Thomas Hamilton, Trustees	DOUGLAS-		<b>VOLUNTEER CORPS, 59</b>
<b>bf</b> , 74, 85	William, 58		— "E" Company of, 30
		-	1 1

<b>2</b>	FRASER	SUTHERLAND.	NORTH 1901.	1
			M <sup>c</sup> KAY—continued	
FRASER_	-		James, 14	
	oeth M <sup>c</sup> Leay, or Smith, 21		John "Renton," 33, 34	
James			Mary, or Fraser, 28	
Malcol	lm, 70		Mary, or Fraser, Trustee of, 28	
Mary,	or Mackay, 28		Paul, 82	
Mary,	or Mackay, Trustee of, 28		Robert, 28	
			Robert, Trustee of, 28	
		$\mathbf{J}$	William, 75, 76	
		<b>U</b>	MCKENZIE-	
			Alexander, 3, 4	
			Emily, 77	
			Kenneth Peter, 4	
			Margaret, or M <sup>°</sup> Kenzie, 29	
		JAMES WATSON & COMPANY,	Murdo, 3	PE
	C	Limited, 53		
	G	JOHNSON (see JOHNSTON)	Sybil, 77	
		JOHNSTON-	Thomas, 29	
		George, 50	M°LACHLAN-	PI
		George, Executor of, 50, 71	Margaret, 11	
		Margaret, 85, 86	M°LEAY-	
GILCHRI	ST	Margaret, or Logan, 85, 86	George, 25, 26	
	15, 17	mingurou, or hogin, ou, ou	M°LEOD-	PO
GOLSPIE			Hugh, 67, 81	10
Vour	g Men's Christian Association,		William, 13	PU
48,				10
GRAHAM				
GRAHAM	orr, or Stewart, Trustees of,			
68	on, of Stewart, Husters of,			
	s Dunsterville — Dunstable,		· · · ·	
James	B Dunstervine - Dunstable,			
	istees of, 68			
GRANT-		$\mathbf{L}$		
Georg	ge, 37			
	am, 64, 65		M	
GUILD-			TAT .	
	s Lyon, 53			
	COMPANY, 53			
GUNN		LAIRG-		
Mary,	, or Cuthbert, 83	Free Presbyterian Church of Scot-		
Willie	amiua, or Henderson, 83	land at, Congregation of, 14	MAIN	
		LAURIE-	George, 47	" R
		Katherine, or Hamilton Bruce, 85	MAITLAND-	
		LAWSON-	Henry, 50, 71	RO
		Alexander Brown, Trustees of, 12	MATHESON-	
		LEGAL AND GENERAL LIFE ASSUR-	Charles, 63, 64	
		ANCE SOCIETY—	Donald, 50, 71	
		Estate Trustees of, 50, 71	George, 70	
		LITTLEJOHN	METHUEN	
		Mary, or Bruce, 47	James, 5, 19, 20	
	$\mathbf{H}$	LOBNITZ-	James, Trustees of, 19	
		Henry Christian, Trustees of, 24	MILLER-	
		LOGAN—	Robert, Trustees of, 68	
		Margaret, or Johnson, 85, 86	MONCKTON	
		TOW		
** / * *		LOW-	Henry Grant, 86	
HALL	<b>m</b>	Murdoch, 6, 7	MUNRO	
John,	, Trustees of, 54		Alexander, Judicial Factor on Trust	
HAMILT	ON BRUCE (see BRUCE)		Estate of, 36, 52	
	ALE HARBOUR TRUSTEES,		James, 25, 26, 27	
66			John, 16	
HENDER	SON-		William, 51, 80	
Willi	amina, or Gunn, 83		MURDOCH	
HILL	, .		John, 68	
Jame	es John, 19		MURRAY-	
	rt Robertson, 32		Eliza Esther, or Dunlop, Trustees of,	
" HUGH	1		68	
	Ross, 31	$MAC$ (see $M^{c}$ )	Georgiana Amy, or Cox, 49	
	r Ross, $22$	,	Goorgiana Amy, or Oux, 47	SCO
	iam Ross, 22, 31			
W 1111	IGLI 10038, 20, 01	$\mathbf{M}^{\mathbf{c}}$		
		171		

M°AULAY--Arthur Newton, 65 M°DONALD--Duncan, 1 James, 18 M°INTOSH--George, 37, 41, 43 M°KAY--Alexander, 82 Angus, 60, 61 Ann, or Ross, 9, 10, 11

### NORTH OF SCOTLAND HERITABLE INVESTMENT COMPANY, 81

N

INVERNESS INVESTMENT AND PERMANENT BUILDING SO-CIETY, 27, 44

T

### 1901. PEARSON

## SUTHERLAND.

3

PEARSON---Margaret Ethel, or Stewart, Trustees of, 69 Robert Barclay, Trustees of, 69 PIRIE---Angus, 72 Duncan, 72, 73 Robert, 72, 73 POLSON---John Alexander, 52 PUBLIC WORKS LOAN COMMIS-SIONERS, 38

Ρ

 $\mathbf{R}$ 

"RENTON "--John Mackay, 33, 34 ROSS--Andrew, 8, 53, 54, 55, 56, 57, 58 Ann, or Mackay, 9, 10, 11 Donald, 42 John "Hugh," 31 Kenneth, 9, 10, 11 Peter "Hugh," 22 William, 15, 17, 77, 84, 87 William "Hugh," 23, 31

 $\mathbf{S}$ 

SCOBIE--Donald Mitchell Mackay, 6, 7 James Matheson, 7

SCOTLAND-Indigent Gentlewomen of, Society for Relief of, 74 North of (see NORTH OF SCOT-LAND) SCOTTISH METROPOLITAN LIFE ASSURANCE COMPANY, Limited, 87 SINCLAIR-George, 55, 56, 58 SMITH-David Wilson, 21 Elizabeth McLeay, or Fraser, 21 SQUAIR-Francis, 58 STAFFORD-Elizabeth, Marchioness of, 5, 19, 20 George Granville Leveson Gower, Marquis of, 5, 19, 20 George Granville Sutherland Leveson Gower, Marquis of, Trustees for, 45**, 4**6, **6**8 STANDARD PROPERTY INVEST-MENT COMPANY, Limited, 29, 63 STEWART-Annie Orr, or Graham, Trustees of, -68 James, Trustees of, 24, 68, 69 John, 2 Margaret Ethel, or Pearson, Trustees of, 69 Rachel, or Westmacott, Trustees of, 24, 68 William Burton, 24 William Burton, Trustees of, 24, 68 STEWART & COMPANY, 2 SUTHERLAND-Alexander, 40 Hector, 42, 43 John "Ellan," 35, 44 SUTHERLAND-Cromartie — Cromartie Sutherland Leveson Gower, Duke and Earl of, 3, 12, 13, 15, 16, 17, 18, 20, 22, 23, 24, 33, 34, 35, 37, 39, 40, 41, 45, 46, 48, 60, 61, 62, 66, 67, 68, 69, 73, 75, 76, 78, 79, 84, 85 Duke and Earl of, 32 Elizabeth, Countess of (see STAF-FORD, Elizabeth, Marchioness of) George Granville, Duke and Earl of, 15, 17 George Granville Sutherland Leveson Gower, Duke and Earl of, 6, 7, 75, 76George Granville William Sutherland Leveson Gower, Duke and Earl of, 9, 10, 11, 37, 40, 68 George Granville William Sutherland Leveson Gower, Duke and Earl of, Trustees of, 45, 46, 68 SUTHERLAND-County Council of, 79 First (Sutherland Highland) Rifle Volunteer Corps, 59 - "E" Company of, 30

### $\mathbf{U}$

URQUHART--Charles Henry, 51, 80

W

WATSON— John, Sir, Trustees of, 68 WATSON & COMPANY, Limited— James, 53 WESTMACOTT— Rachel, or Stewart, Trustees of, 24, 68 WHITFIELD— Louise, or Carnegie, 82 WILLIAMSON— Alexander, 78 WILSON—

WILSON-William, 1

Y

YOUNG---Richard Davidson, 5, 19, 20

Mackay John, 6

Andrew 34

SWANSON-

Robert, 5, 19

# REGISTER OF SASINES.

## INDEX OF PLACES.

## SUTHERLAND.

1901.

ABDEN

 $\mathbf{A}$ 

Abden, 85, 86 Achany, 50, 71 Argyle Street, 25, 26, 27 Argyle Terrace, 9, 10, 11 Armadale, 68, 69

### $\mathbf{C}$

 $\mathbf{D}$ 

Caithness Road, Old, 17, 83 Castle Street, 84, 87 Clashmore, 82 Corry, 70 Croftmaidoch, 60, 62

### GRUIDS

Drill Hall, Bonar Bridge, 30 Drumbeg, 77 Duirness, 24, 68, 69 Dunrobin Street, 32, 38

### $\mathbf{E}$

١

East—Easter (see under respective final or proper names) Embo, 22, 23, 31 Eriboll, 24, 68, 69

G

Balloan, 51, 80 Bishopfield, Dornoch, 18, 85, 86 Bonar Bridge, 21, 30, 36, 47, 52, 59 Brora—

- East, 8, 53, 54, 55, 56, 57, 58

 $\mathbf{B}$ 

- Roads and Streets with proper names (see under initial letters)

Dog Street, 51, 61, 80 Dornoch, 37, 41, 42, 43, 60, 62, 74, 75, 76 — Evelix, Road from, to, 28 — Roads and Streets with proper names (see under initial letters) Bilchrist's Square, 61 Golspie, 12, 35, 44, 48, 49 — Roads and Streets with proper names (see under initial letters) Gilchrist's Square, 61 Golspie, 12, 35, 44, 48, 49 — Roads and Streets with proper names (see under initial letters) J

2 HELMSDALE	SUTHERLAND.	TONGUE 1901.
Н	M	R
Helmsdale, 5, 19, 20 — Harbour of, 66 — Roads and Streets with proper names (see under initial letters) Hope, Loch, 24, 68, 69	Main Street, Golspie, 2, 40 Melvich— — Bettyhill, Road from, to, 33, 34 — Strathy, Road from, to, 33, 34 Mid (see under respective final or proper names) Millton Bank, 72, 73	Reay, 13, 39, 46, 67, 79, 81 Rogart, 70
I	N	S
Inver, 29		
	Naver River, 39, 68, 69	Saint Gilbert Street, 84, 87 Scourie, 67, 79, 81 Scourie Bay, 79 Skibo, 21, 30, 36, 47, 52, 59, 82 Smoo, 6, 7 Stafford Street, 32, 38
К.,	Ο.	Strath Camaig—Carnaig Road, 36, 52 Strathnaver Street, 15, 17 Strathy, 68, 69 Sutherland, 1, 2, 3, 4, 8, 9, 10, 11, 12, 1 17, 18, 22, 23, 24, 28, 33, 3 35, 37, 39, 40, 41, 45, 48, 4
Kyle Cottage, 47	Old (see under respective final or proper names)	60, 61, 62, 68, 69, 72, 73, 7 75, 77, 78, 82, 83, 84, 85, 8 87 Syre, 39, 68, 69
$\mathbf{L}$		
	Р	Т
Lairg, 14, 78 Lilleshall Street, 15, 17 Lochinver, 1 — Feulin of, 3, 4		
Lower (see under respective final o proper names)	r   Parliamentary Road, 15   Pittentrail, 63, 64, 65, 70	Tongue, 13

l

# REGISTER OF SASINES.

## SUTHERLAND.

## 1901.

1 (No. 1) Jan. 10. 1901. 10-11. Bond for £200, and Disp. in security, by WILLIAM WILSON, Lochinver—To Duncan Macdouald, Bank Agent, Lairg,—of Piece of ground (696 square Yards) with Buildings thereon, bounded on the west by the Public Road from Lochinver to Culag and on the north by a Road leading from said Public Road to the Lochinver Hotel Stables, in the Village of LOCHINVER, being part of the Earldom and Estate of SUTHERLAND, in Parish of Assynt. Dated Jan. 3, 1901; with Warrant of Registration thereon, on behalf of said Grantee. Presented by Thomas Curran, Register of Sasines.

Lib. 28. 79.

2 (No. 1) Jan. 11. 1901. 2-3. Bond for a Cash Credit of £100, by STEWART AND COMPANY, Grocers, Main Street, Golspie, and JOHN STEWART, Auctioneer and Grocer, Golspie, as sole Partner of said Firm or Company of Stewart & Company, and as an individual, and Disp. in security by said John Stewart-To The British Linen Company and their Governor, Deputy Governor and Directors,—of Lot of ground (540 square Yards) with Buildings thereon, bounded on the south east or front by the MAIN STREET, in the Village of GOLSPIE, being part of the Earldom and Estate of SUTHERLAND, in Parish of Golspie. Dated Jan. 8, 1901; with Warrant of Registration thereon, on behalf of said Grantees. Presented by W. K. Mylne, Writer, Edinburgh.

Lib. 28. 81.

1

behalf of said Grantee. Presented by Thomas Curran, Register of Sasines.

Lib. 28, 88,

4 (No. 2) Jan. 23. 1901. 10-11. Disp. by ALEXANDER MACKENZIE, Draper, Loftus, County of York, eldest son and heir-at-law of the deceased Murdo Mackenzie, Merchant, Lochinver-To his brother Kenneth Peter Mackenzie, Merchant, Lochinver,-of the subjects in the immediately preceding Minute. Dated Jan. 18, 1901; with Warrant of Registration thereon, on behalf of said Grantee. Presented by Thomas Curran, Register of Sasines.

Lib. 28. 89.

5 (No. 1) Feb. 6. 1901. 10-11. Not. Instrument, RICHARD DAVIDSON YOUNG, Cooper, Helmsdale,-of Lease (dated 14th Mar. and 27th Jun. 1829, and an Extract whereof is recorded in General Register of Sasines 1st May 1860) by the deceased Elizabeth, Marchioness of Stafford and Countess of Sutherland, and her husband the deceased George Granville Leveson Gower, Marquis of Stafford, to James Methuen,-of Lot of Building ground, measuring 107 Feet in length or front, and bounded on the front or north east side by a vacant space of 25 Feet betwixt said ground and the Sea and on the south east and south west by the Sea and Sea Beach, at HELMSDALE, in Parish formerly of Loth now Kildonan :-- on Decr. of Gen. Serv., dated 20th Nov., and recorded in Chancery 19th Dec. 1900, of said Richard Davidson Young, as heir of his father Robert Young, Fishcurer, Helmsdale; and another Writ. Dated Jan. 29, 1901; with Warrant of Registration thereon, on behalf of said Richard Davidson Young. Presented by Thomas Curran, Register of Sasines.

3 (No. 1) Jan. 23. 1901. 10-11. Writ of Cl. Con. by CROMARTIE, DUKE AND EARL OF SUTHERLAND, heir of entail in possession of the Earldom and Estate of Sutherland—To Alexander Mackenzie, Draper, Loftus, County of York, as heir of his father Murdo Mackenzie, Merchant, Lochinver,—in Lot of Building ground at FEULIN of LOCHINVER (on part of which a Dwelling House and others have been erected), bounded on the south by and extending 111 Feet 3 inches along the Road leading through the Village of Lochinver, being part of said Earldom and Estate of SUTHERLAND, in Parish of Assynt. Dated Nov. 23, 1900; with Warrant of Registration thereon, on

Lib. 28. 90.

6 (No. 1) Feb. 13. 1901. 1—2. Not. Instrument, DONALD MITCHELL MACKAY SCOBIE residing sometime at No. 17 Nordstrasse, Brunswick, Germany, but now Edinburgh,—of Lease (dated 28th Dec. 1848, and

16th Feb. 1849, and recorded in Particular Register of Sasines for Sutherlandshire, &c. 11th Jul. 1867) by George Granville Sutherland Leveson Gower, Duke and Earl of Sutherland, to Murdoch Low, -- of Lot of Building ground measuring 120 Feet from east to west and 120 Feet from south to north, on which a Dwelling House, &c. had been erected, bounded on the south by the Public Road from Loch Eriboll to Durine, at SMOO, in Parish of Durness;—on Extract Decr. of Gen. Serv., dated 24th, and recorded in Chancery 26th Dec. 1900, of said Donald Mitchell Mackay Scobie, as heir of his father Col. Mackay John Scobie, formerly of the 42nd Royal Highlanders, thereafter of the Third Battalion Royal Scots, sometime residing at "The Glen," Camberley, Surrey, afterwards at Linkfield Cottage, Mussel-burgh; with Warrant of Registration thereon, on behalf of said Donald Mitchell Mackay Scobie. Presented by Wm. Rodger, Writer, Edinburgh.

Lib. 28. 92.

7 (No. 1.) Feb. 20. 1901. 10-11. Assig. by DONALD MITCHELL MACKAY SCOBIE residing sometime at No. 17 Nordstrasse, Brunswick, Germany, now in Edinburgh-To James Matheson Scobie residing at Smoo House, Parish of Durness,-of Lease (dated 28th Dec. 1848 and 16th Feb. 1849, and recorded in Particular Register of Sasines for Sutherlandshire, &c. 11th Jul. 1867, and said Granter's title to which is recorded in this Register 13th Feb. 1901) by George Granville Sutherland Leveson Gower, Duke and Earl of Sutherland, to Murdoch Low,---of Lot of Building ground measuring 120 Feet from east to west and 120 Feet from south to north, on which a Dwelling House, &c. had been erected, bounded on the south by the Public Road from Loch Eriboll to Durine, at SMOO, in Parish of Durness. Dated Feb. 13, 1901; with Warrant of Registration thereon, on behalf of said James Matheson Scobie. Presented by Thomas Curran, Register of Sasines.

Lib. 28, 95.

8 (No. 1) Feb. 28. 1901. 11-12. Bond for a Cash Credit of £300, and Disp. in security, by ANDREW ROSS of the Station Hotel, Brora (sometime designed Shipowner, North Kessock, Ross-shire)—To The British Linen Company and their Governor, Deputy-Governor and Directors,—of Piece of ground (4840 square Yards) at EAST BRORA, bounded on the south by the Road to the Brora Golf Links, being part of the Earldom and Estate of SUTHERLAND, in Parish of Clyne: Dated Feb. 25, 1901; with Warrant of Registration thereon, on behalf of said Grantees. Presented by James J. Spence, Writer, Edinburgh. Lib. 28. 98.

9 (No. 1) Mar. 21. 1901. 10-11. Lease by GEORGE GRANVILLE WILLIAM SUTHER-LAND LEVESON GOWER, DUKE AND EARL OF SUTHERLAND, heir of entail in possession of the Estate and Earldom of Sutherland - To Ann MacKay, wife of William Ross, Carpenter, Dornoch, for 99 years from Whitsunday 1861,—of Lot of Building ground measuring 48 Feet in front and 100 Feet backwards, and bounded on the south or front by the Road from the Parish School to the Free Church Manse (called ARGYLE TERRACE), forming part of said Estate and Earldom of SUTHERLAND, in Royal Burgh of DORNOCH and Parish of Dornoch. Dated Nov. 7 and 22, 1861; with Warrant of Registration thereon, on behalf of Kenneth Ross, Joiner, residing at No. 34 Henderson Street, New City Road, Glasgow. Presented by Thomas Curran, Register of Sasines. Lib. 28. 103.

Serv., dated 19th, and recorded in Chancery 28th Feb. 1901, of said Kenneth Ross, as heir of his mother Ann Mackay or Ross, wife of William Ross, Carpenter, Dornoch, the original Lessee; with Warrant of Registration thereon, on behalf of said Kenneth Ross. Presented by Thomas Curran, Register Lib. 28, 106. of Sasines.

11 (No. 1) Mar. 23. 1901. 10-11. Assig. by KENNETH ROSS, Joiner, residing at No. 34 Henderson Street, New City Road, Glasgow-To Margaret M<sup>c</sup>Lachlan residing in Golspie,-of the Lease specified and referred to in the two immediately preceding Minutes. Dated Mar. 21, 1901; with Warrant of Registration thereon, on behalf of said Grantee. Presented by Thomas Curran, Register of Sasines. Lib. 28, 107.

12 (No. 1) Apr. 1. 1901. 10-11. Feu Ch. by CROMARTIE, DUKE AND EARL OF SUTHER-LAND, heir of entail in possession of the Earldom and Estate of Sutherland-To Trustees under Deed of Trust by the deceased Alexander Brown Lawson, Farmer, Clynelish Farm, Broza,-of Lot of ground (5 Acres) at the west end of GOLSPIE, bounded on the south partly by lands belonging to the Highland Railway Company and partly by the Public Road from the Mound to Golspie, being part of the Earldon and Estate of SUTHERLAND, in Parish of Golspie, with exclusive right of access by Carriage Drive across adjoining lands on the west side of the subjects before mentioned and right to lay Sewage Pipe from the Buildings on said Lot of ground through Plantation to the south of the Railway so as to join Main Sewage Pipe at Public Road, all as therein mentioned,—reserving Minerals. Dated Mar. 9, 1901; with Warrant of Registration thereon, on behalf of said Grantees. Presented by Thomas Curran, Register of Sasines.

Lib. 28. 109.

13 (No. 2) Apr. 1. 1901. 10-11. Feu Ch. by CROMARTIE, DUKE AND EARL OF SUTHER-LAND, heir of entail in possession of the Estate and Country of Reny-To William M<sup>c</sup>Leod, Merchant and Crofter, Tongue, -of Piece of ground, bounded on the front or east side by the Public Road through the Village of TONGUE, along which it extends 61 Feet and on the north by a Lane 9 Feet wide, along which it extends 69 Feet in the Village of Tongue, being part of the Estate and Country of REAY, in Parish of Tongue,-reserving Minerals. Dated Mar. 9, 1901; with Warrant of Registration thereon, on behalf of said Grantee. Presented by Thomas Curran, Register of Sasines.

Lib. 28. 116.

14 (No. 3) Apr. 1. 1901. 10-11. Feu Ch. by JAMES MACKAY, Sydney House, Lairg-To Trustees for the Congregation of the Free Presbyteriau Church of Scotland, presently worshipping at Lairg,-of Piece of ground, on which a Church has been erected in connection with the Free Presbyterian Church of Scotland, bounded on the north by the Road to Lairg Muir and on the west by the Road to Lairg Cemetery, in Parish of LAIRG.

## 1901.

and said interest b and to the this Regi Earl of S ground n bounded c on the we the PAR DALE, is Mar. 7, behalf of sented by

16 Feu Ch. b LAND, he of Sutherle ground (11 GRANĜE mutual Pa being parts in Parish 1901; with said Grant Sasines.

17 Feu Ch. (ir 1840, and ] Sasines for George Gra Gilchrist, Pe been renoun to which ar 27th Apr. 1 SUTHERL. and Estate of Piece of or front by S OLD CAIT HALL STRI of said Earld Kildonan,-r Warrant of Ross. Prese:

18 Feu Ch. by CH LAND, heir o of Sutherland-Church Minie ground (2420 a bounded on th the north west of the Earldon Dornoch,--rese Warrant of Re

Presented by J

10 (No. 2) Mar. 21. 1901. 10-11. Not. Instrument, KENNETH ROSS, Joiner, residing at No. 34 Henderson Street, New City Road, Glasgow,-of the Lease in the immediately preceding Minute;-on Decr. of Gen. Dated Mar. 19, 1901; with Warrant of Registration thereon, on behalf of said Grantees. Presented by Thomas Curran, Register of Sasines. Lib. 28. 123.

15 (No. 1) Apr. 6. 1901. 10-11. Ren. by WILLIAM ROSS, Baker, Tain-In favor of Cromartie, Duke and Earl of Sutherland, heir of entail in possession of the Estate and Earldom of Sutherland,-of Lease (dated 28th Sept. and 11th Nov. 1840, and Extract whereof is recorded in Register of Sasines for Inverness-shire, &c. 30th Jan. 1868,

and said Granter's title to which to the extent of one half interest therein, is recorded in this Register 13th Apr. 1881, and to the extent of the remaining half interest therein, in this Register 27th Apr. 1895) by George Granville, Duke and Earl of Sutherland, to John Gilchrist,—of 2 Lots of Building ground measuring 90 Feet in front and 100 Feet back, and bounded on the south or front by STRATHNAVER STREET, on the west by LILLESHALL STREET and on the north by the PARLIAMENTARY ROAD, in the Village of HELMS-DALE, in Parish formerly of Loth now Kildonan. Dated Mar. 7, 1901; with Warrant of Registration thereon, on behalf of said Cromartie, Duke and Earl of Sutherland. Presented by Thos. W. Dalgleish, Register of Sasines.

Lib. 28. 127.

16 (No. 1) Apr. 9. 1901. 10-11. Feu Ch. by CROMARTIE, DUKE AND EARL of SUTHER-LAND, heir of entail in possession of the Earldom and Estate of Sutherland—To John Munro, Mason, Dornoch,—of Piece of ground (1163 square Yards) bounded on the front or south by GRANGE ROAD and on the east partly by the centre of a mutual Passage or Lane, in the Royal Burgh of DORNOCH, being parts of said Earldom and Estate of SUTHERLAND, in Parish of Dornoch,—reserving Minerals. Dated Mar. 9, 1901; with Warrant of Registration thereon, on behalf of said Grantee. Presented by Thomas Curran, Register of Sasines.

Lib. 28. 128.

17 (No. 1) Apr. 10. 1901. 10 - 11. Feu Ch. (in lieu of Lease, dated 28th Sept. and 11th Nov. 1840, and Extract of which is recorded in the Register of Sasines for Sutherlandshire, &c. 30th Jan. 1868, by the late George Granville, Duke and Earl of Sutherland to John Gilchrist, Pensioner, residing in Helmsdale, which Lease has been renounced by William Ross, after designed, whose titles to which are recorded in this Register 13th Apr. 1881 and 27th Apr. 1895) by CROMARTIE, DUKE and EARL of SUTHERLAND, heir of entail in possession of the Earldom and Estate of Sutherland—To William Ross, Baker, Tain, of Piece of ground (1517 square Yards) bounded on the south or front by STRATHNAVER STREET, on the north by the OLD CAITHNESS ROAD and on the west by LILLES-HALL STREET, in the Village of HELMSDALE, being part of said Earldom and Estate of SUTHERLAND, in Parish of Kildonan,-reserving Minerals. Dated Mar. 9, 1901; with Warrant of Registration thereon, on behalf of said William Ross. Presented by Thomas Curran, Register of Sasines.

Lib. 28. 136.

18 (No. 1) Apr. 22. 1901. 10-11. Feu Ch. by CROMARTIE, DUKE AND EARL OF SUTHER-LAND, heir of entail in possession of the Earldom and Estate of Sutherland—To the Rev. James Macdonald, United Free Church Minister, Shebster, Reay, Caithness,—of Piece of ground (2420 square Yards) at BISHOPFIELD, DORNOCH, bounded on the front or south east by a new Road and on the north west by the line of a proposed new Road, being part of the Earldom and Estate of SUTHERLAND, in Parish of Sasines 1st May 1860) by Elizabeth, Marchioness of Stafford and Countess of Sutherland, and her husband George Granville Leveson Gower, Marquis of Stafford [to James Methuen],—of Lot of Building ground, measuring 107 Feet in length or front, and bounded on the front or north east side by a vacant space of 25 Feet betwixt said ground and the Sea and on the south east and south west by the Sea and Sea Beach, at HELMSDALE, in Parish formerly of Loth now Parish of Kildonan. Dated Feb. 6, 1901; with Warraut of Registration thereon, on behalf of Richard Davidson Young, Cooper, Helmsdale. Presented by Thomas Curran, Register of Sasines.

Lib. 28. 148.

20 (No. 2) Apr. 26. 1901. 10-11. Ren. by RICHARD DAVIDSON YOUNG, Cooper, Helmsdale—In favor of Cromartie, Duke and Earl of Sutherland, ---of the Lease specified in the immediately preceding Minute, said Granter's title to which is recorded in this Register 6th Feb. 1901. Dated Apr. 10, 1901; with Warrant of Registration thereon, on behalf of said Duke. Presented by Thomas Curran, Register of Sasines.

Lib. 28. 149.

21 (No. 1) Apr. 29. 1901. 10--11. Disp. by ELIZABETH M<sup>c</sup>LEAY FRASER or SMITH, formerly ELIZABETH M<sup>c</sup>LEAY FRASER, Domestic Servant, daughter of Alexander Fraser, Mason, Bonar Bridge, and then residing at 294 Logan Avenue, Toronto, Canada, now wife of DAVID WILSON SMITH, Wood Turner, Toronto, Canada, with consent of and by her said husband—To James Fraser residing at Asdale, Parish of Creich,—of Piece of Building ground at BONAR BRIDGE, with Dwelling House, &c. thereon, being part of the Estate and Barony of SKIBO and others, in Parish of Creich. Dated Apr. 10, 1901; with Warrant of Registration thereon, on behalf of said Grantee. Presented by Thomas Curran, Register of Sasines.

Lib. 28. 150.

22 (No. 1) May 8. 1901. 10-11. Feu Ch. by CROMARTIE, DUKE AND EARL OF SUTHER-LAND, heir of entail in possession of the Earldom and Estate of Sutherland—To Peter Ross "Hugh," Fisherman, Embo, of Lot of ground (98 square Yards), in the Village of EMBO, bounded on the south or front by the Village Street, being part of the Earldom and Estate of SUTHERLAND, in Parish of Dornoch,—reserving Minerals. Dated Mar. 16, 1901; with Warrant of Registration thereon, on behalf of said Grantee. Presented by Thomas Curran, Register of Sasines.

Lib. 28. 152.

23 (No. 2) May 8. 1901. 10-11. Feu Ch. by CROMARTIE, DUKE AND EARL OF SUTHER-LAND, heir of entail in possession of the Earldom and Estate of Sutherland—To William Ross "Hugh," Fisherman, Embo, —of Lot of ground (82 square Yards) in the Village of EMBO, bounded on the south or front by the Village Street and on the west by a Lane, being part of the Earldom and Estate of SUTHERLAND, in Parish of Dornoch,—reserving Minerals. Dated Mar. 16, 1901; with Warrant of Registration thereon, on behalf of said Grantee. Presented by Thomas Curran, Register of Sasines. Lib. 28. 159.

Dornoch,--reserving Minerals. Dated Mar. 9, 1901; with Warrant of Registration thereon, on behalf of said Grantee. Presented by Jas. A. Masterton, Register of Sasines.

Lib. 28. 141.

19 (No. 1) Apr. 26. 1901 10-11. Disch. by JAMES JOHN HILL, Bank Agent, Helmsdale,disburdening, to the extent of £71, of Bond (dated 15th, and recorded in this Register 17th Feb. 1875) for £130, by Robert Young, Fish Curer, Helmsdale, to Trustees of James Methuen,-Lease (dated 14th Mar. and 27th Jun. 1829, and an Extract whereof is recorded in General Register of

24 (No. 1) May 16. 1901. 10-11. Assig. and Deed of Restriction containing I. Assig. by Mar. Con. Trustees of WILLIAM BURTON STEWART, Member of the Scottish Faculty of Advocates, now residing in London, and RACHEL WESTMACOTT or STEWART, and by said

William Burton Stewart-To Trustees of the late Henry Christian Lobnitz, Shiphuilder and Engineer, Renfrew, to the extent of £10,000,—of Bond (dated 13th, and recorded in this Register 18th Feb. 1895) for £25,000, by Cromartie Sutherland Leveson Gower, Duke and Earl of Sutherland, to Trustees of James Stewart,-and also the Earldom and Estate of SUTHERLAND, in the Counties of Sutherland and Ross and Cromarty (formerly in the Counties of Sutherland and Ross) as particularly described in Disp. and Deed of Entail by George Granville William Sutherland Leveson Gower, Duke and Earl of Sutherland, recorded in the Divisions of this Register applicable to the Counties of Sutherland and Ross 5th Nov. 1878, and in which said lands and others are declared to be designed and known by the Earldom and Estate of Sutherland (under exceptions); and II. Deed of Restriction by said Mar. Con. Trustees,-disburdening, to the extent of said £10,000, of said Bond,-(I.) the lands, Fishings, Teinds and others, in the County of Sutherland, forming parts of said Earldom and Estate of SUTHERLAND, being the lands, Fishings, Teinds and others, particularly described in Iostrument of Disentail by said Cromartie Sutherland Leveson Gower, Duke and Earl of Sutherland, recorded in this Register 8th Jun. 1900, and (II.) the lands, Fishings, Teinds and others, in the County of Sutherland, forming parts of said Earldom and Estate of Sutherland, being the lands, Fishings, Teinds and others, particularly described in Instrument of Disentail by said Cromartie Sutherland Leveson Gower, Duke and Earl of Sutherland, recorded in this Register 11th Jun. 1900 [see Minute No. 50, 11th Jun. 1900],-and restricting, to the extent foresaid, the security constituted by said Bond, to the lands and others therein contained not disburdened. Dated May 13 and 15, 1901; with Warrant of Registration thereon, on behalf of said Assignees. Presented by Thomas Curran, Register of Sasines. (See ROSS AND CROMARTY.)

Lib. 28. 165,

25 (No. 2) May 16. 1901. 10-11. Disch. by GEORGE MACLEAY, Solicitor, Tain,—disburdening of Bond (dated 26th, and recorded in this Register 29th Nov. 1897) for £75, by James Munro, Mason, Dornoch,—Lot of Building ground measuring 45 Feet in front and 100 Feet backwards, and bounded on the south or front by ARGYLE STREET, in Royal Burgh of DORNOCH, being part of the Earldom and Estate of SUTHERLAND. Dated Apr. 16, 1901; with Warrant of Registration thereon, on behalf of said James Munro. Presented by Thomas Curran, Register of Sasines. Lib. 28, 173.

26 (No. 3) May 16. 1901. 10-11. Disp. by GEORGE M<sup>c</sup>LEAY, Solicitor, Tain-To James Munro, Mason, Dornoch,-of the subjects in the immediately preceding Minute. Dated Apr. 16, 1901; with Warrant of Registration thereon, on behalf of said Grantee. Presented by Thomas Curran, Register of Sasines. Lib. 28. 174.

27 (No. 4) May 16. 1901. 10-11. Disp. by JAMES MUNRO, Mason, Dornoch-To the Inverness Investment and Permanent Building Society, having its chief Office at No. 53 Academy Street, Inverness,—of Lot of Building ground measuring 45 Feet in front and 100 Feet backwards, and bounded on the south or front by ARGYLE STREET, with Buildings thereon, in Royal Burgh of DORNOCH, being part of said Earldom and Estate of SUTHERLAND, in Parish of Dornoch. Dated Apr. 20, 1901; with Warrant of Registration thereon, on behalf of said Grantee. Presented by Thomas Curran, Register of Sasines. Lib. 28. 175. at Clashmore Road, Dornoch, and MARY FRASER (afterwards MARY FRASER or MACKAY) now deceased, disburdening, to the extent of £500, of Bond (dated 6th, and recorded in this Register 8th Nov. 1897) for £1054, 18s. 4d. by said Robert Mackay and Mary Fraser or Mackay,—Lot of ground (2420 square Yards) on the north side of the Public Road from Dornoch to Evelix, being part of the Earldom and Estate of SUTHERLAND, in Parish of Dornoch. Dated May 8, 1901; with Warrant of Registration thereon, on behalf of said Robert Mackay. Presented by Thomas Curran, Register of Sasines. Lib. 28. 177.

(No. 6) May 16. 1901. 29 Bond for £400 by THOMAS MACKENZIE, formerly Merchant and Postmaster, Lochinver, now residing at 35 Scotland Street, Edinburgh, and MARGARET MACKENZIE or MACKENZIE, spouses - To the Standard Property Investment Company, Limited, having their registered Office in Edinburgh, and in security, inter alia, Disp. by said Margaret Mackenzie or Mackenzie, with consent of and by her said husband,---of, inter alia, Lot of ground to the north of the Road from Lochinver Bridge to Badidarroch, at INVER, in Parish of Assynt, being the subjects described in Feu Ch. to said Margaret Mackenzie or Mackenzie, recorded in this Register 3rd Jul. 1888 [see Minute No. 118, 3rd Jul. 1888]. Dated Apr. 18, 1901; with Warrant of Registration thereon, on behalf of said Company. Presented by Thos. Duncan, Writer, Edinburgh. Lib. 28, 180.

> [The Writ in the immediately preceding Minute is engrossed at length in the 3923rd Book of the Division of this Register applicable to the County of Edinburgh, commencing on folio 14.]

30 (No. 1) May 17. 1901. 12-1. Disp. by the OFFICER COMMANDING "E" COMPANY OF THE 1ST SUTHERLAND (THE SUTHERLAND HIGHLAND) RIFLE VOLUNTEER CORPS, which Company was formerly known as the 5TH SUTHERLAND RIFLE VOLUNTEER CORPS—To the Officer commanding the 1st Sutherland (the Sutherland Highland) Rifle Volunteer Corps, in trust for said Corps,—of Piece of Building ground, with DRILL HALL, &c. thereon, at BONAR BRIDGE, being part of the Estate and Barony of SKIBO and others, in Parish of Creich, the Superior being bound to keep open the vacant space of ground between the ground disponed and the Parliamentary Road. Dated May 3, 1901; with Warrant of Registration thereon, on behalf of said Grantee. Presented by W. A. Adams Cairns, Writer, Edinburgh. Lib. 28. 180.

31 (No. 1) May 21. 1901. 12-1. Bond for £180, and Disp. in security, by WILLIAM ROSS "HUGH," Fisherman, Embo-To John Ross "Hugh," Fisherman, Embo,-of Lot of ground (82 square Yards) in Village of EMBO, bounded on the south or front by the Village Street and on the west by a Lane, with Shop, Dwelling House, &c. thereon, being part of the Earldom and Estate of

SUTHERLAND, in Parish of Dornoch. Dated May 13, 1901; with Warrant of Registration thereon, on behalf of said Grantee. Presented by Thomas Curran, Register of Sasines.

Lib. 28. 182.

32 (No. 1) May 22. 1901. 3-4. Disp. by ROBERT ROBERTSON HILL residing at Maviedale, Kildonan-To the Commanding Officer of the 1st Caithness Volunteer Artillery Corps, for behoof of said Corps,-of Piece of ground on north side of and extending 72 Feet 6 inches along DUNROBIN STREET, HELMSDALE, with the Drill Hall and other Buildings thereon, being part of Piece of ground particularly described in Feu Ch. to said

28 (No. 5) May 16. 1901. 10-11. Disch. by surviving Mar. Con. Trustee of ROBERT MACKAY, sometime of Plaids Cottage, Tain, now residing

Granter, recorded in this Register 29th Aug. 1890 [see Minute No. 243, 29th Aug. 1890], in Parish of Kildonan. Dated Apr. 22, 1901; with Memorandum by Commissioner for the Duke and Earl of Sutherland, —whereby the proportion of the original Feu-duty of  $\pounds 5$ , 5s. allocated on the lands disponed, is fixed at  $\pounds 2$ , 5s., and Warrant of Registration on behalf of said Commanding Officer, both written thereon. Presented by W. A. Adams Cairns, Writer, Edinburgh.

Lib. 28, 185.

33 (No. 1) Jun. 7. 1901. 10-11. Lease by CROMARTIE, DUKE AND EARL OF SUTHER-LAND—To John Mackay "Renton" residing near Melvich, for 99 years from Whitsunday 1893,—of Lot of Building ground (2400 square Yards) ou the south side of the Road from Bettyhill to Melvich, bounded on the north by the Public Road leading from Strathy to Melvich, being part of the Earldom and Estate of SUTHERLAND, in Parish of Farr,-reserving Minerals. Dated Jan. 11 and 18, 1894; with Warrant of Registration thereon, on behalf of said Grantee. Presented by Thomas Curran, Register of Sasines. Lib. 28. 188.

34 (No. 2) Jun. 7. 1901. 10-11. Assig. by JOHN MACKAY "RENTON" residing near Melvich-To Andrew Swanson, Farmer, Thurso, Parish of Thurso,-of the Lease in the immediately preceding Minute, with Dwelling House on the ground leased. Dated May 3, 1901; with Warrant of Registration thereon, on behalf of said Assignee. Presented by Thomas Curran, Register of Sasines.

Lib. 28, 194.

35 (No. 1) Jun. 12. 1901. 10-11. Feu Ch. by CROMARTIE, DUKE AND EARL OF SUTHER-LAND—To John Sutherland "Ellan," Fisherman, Golspie,— of Piece of ground (791 square Yards) at the west end of the VILLAGE of GOLSPIE, bounded on the front or south west by the line of a proposed new Street and on the north west by the line of a proposed Road, being part of the Earldom and Estate of SUTHERLAND, in Parish of Golspie,reserving Minerals. Dated Mar. 9, 1901; with Warrant of Registration thereon, on behalf of said Grantee. Presented by Thomas Curran, Register of Sasines. Lib. 29, 3.

11-12. 36 Extract Interim Decr. by the Lords of Council and Session,granting Warrant to Judicial Factor thereby appointed on the Estate of the deceased ALEXANDER MUNRO, Blacksmith, Tulloch, Bonar Bridge, Parish of Creich,-to complete a title to (I.) Piece of ground (123 Falls) bounded on the south by a Stone Dyke or Wall along the north Bank of the Kyle of Sutherland, on the west by the Abutment of the Iron Bridge of Bonar, and on the east partly by a Public Road, in the Village of BONAR BRIDGE, and (II.) Lot of ground (1 Rood 21 poles and 17 yards) bounded on the south by the Parliamentary Road from Bonar Bridge to Portinlick and on the east and north by the Public Road from Bonar Bridge to the Fleet Mound called the Strath Carnaig [Camaig] Road, with Dwelling House, &c. thereon, in the Village of Bonar Bridge, being part of the Estate of Skibo, all in Parish of Creich,-and granting Warrant to said Judicial Factor to expose for sale said subjects, as therein mentioned. Dated May 29, and extracted Jun. 12, 1901; with Warrant of Registration thereon, on behalf of said Judicial Factor. Presented by Henry Cant, Writer, Edinburgh. Lib. 29. 9.

37 (No. 1) Jun. 17. 1901. 10-11. Ren. by GEORGE MCINTOSH, Mail Convractor, Dornoch-In favor of Cromartie, Duke and Earl of Sutherland, heir of entail in possession of the Entailed Estate and Earldom of Sutherland (as from Whitsunday 1894), --- of Lease (dated 23rd and 25th Oct. 1877, and recorded in this Register 24th Apr. 1880, and said Granter's title to which is recorded in this Register 21st Sept. 1887) by the late George Granville William Sutherland Leveson Gower, Duke and Earl of Sutherland, to George Grant,-of Lot of Building ground (7000 square Feet) bounded on the north or front by the Public Street, forming part of the Entailed Estate and Earldom of SUTHERLAND, in the Royal Burgh of DORNOCH and Parish of Dornoch. Dated Jan. 29, 1897; with Warrant of Registration thereon, on behalf of said first mentioned Duke. Presented by Thomas Curran, Register of Sasines.

Lib. 29, 13.

(No. 1) Jun. 19. 1901. 38 Bond for £900, and Disp. in security, by the COMMAND-ING OFFICER OF THE 1ST CAITHNESS VOLUNTEER ARTILLERY CORPS - To The Secretary of the Public Works Loan Commissioners,-of Piece of ground on the north side of and extending 72 Feet 6 inches along DUNROBIN STREET, HELMSDALE, with Drill Hall, &c. thereon, being part of Piece of ground, in Parish of Kildonan, and particularly described in Feu Ch. to Robert Robertson Hill, recorded in this Register 29th Aug. 1890 [see Minute No. 243, 29th Aug. 1890]. Dated May 31, 1901; with Warrant of Registration thereon, on behalf of said Grantee. Presented by W. A. Adams Cairns, Writer, Edinburgh.

Lib. 29. 14.

39 (No. 1) Jun. 20. 1901. 3-4. Disp. by CROMARTIE SUTHERLAND LEVESON GOWER, DUKE AND EARL OF SUTHERLAND - To Trustees for carrying out the purposes of the Congested Districts (Scotland) Act 1897,-of lands extending to 12,116 Acres, forming the northern portion of the Farm of SYRE, with Buildings thereon, in Parishes of Farr and Tongue, with Teinds, being the lands particularly described (Secundo) in two Instruments of Disentail by said Granter, both recorded in this Register 8th Jun. 1900 [see Minutes Nos. 47 and 48, 8th Jun. 1900] (under exceptions and declaration). Dated Jun. 17, 1901; with Warrant of Registration thereon, on behalf of said Trustees. Presented by Walter Murray, Writer, Edinburgh. Lib. 29. 21.

40 (No. 1) Jun. 27. 1901. 10-11. Feu Ch. by GEORGE GRANVILLE WILLIAM SUTHER. LAND LEVESON GOWER, DUKE AND EARL OF SUTHERLAND - To Alexander Sutherland, Labourer, Golspie,—of Piece of ground (523} square Yards) bounded on the north or front by the MAIN STREET of the Village of GOLSPIE, on the south by the Sea Shore and on the east by a Road from the said Main Street to the Sea Shore, comprehending (I.) one half on which a Dwelling House and Smithy have been erected, measuring 371 Feet in front of subjects described in Lease referred to as Lot of Building ground, measuring 75 Feet in front along Main Street of said Village, and 711 Feet backwards, and (II.) an additional Piece of ground on the south side of said subjects, and being part of the Earldom and Estate of SUTHERLAND, in Parish of Golspie,-reserving Minerals. Dated Jun. 25, 1892; with relative Minute of Consent by CROMARTIE, DUKE AND EARL OF SUTHERLAND, dated 17th Jun. 1901, and Warrant of Registration, on behalf of said Grantee, both written thereon. Presented by Thomas Curran, Register of Sasines. Lib. 29. 25.

41 (No. 2) Jun. 27. 1901. 10-11. Feu Ch. by CROMARTIE, DUKE AND EARL OF SUTHER-LAND-To George McIntosh, Farmer, Pitgrudy,-of (I.) Lot

2

46

of Building ground (777 square Yards) bounded on the north or front by the Public Street (described in Lease, dated 23rd and 25th Oct. 1877, and recorded in this Register 24th Apr. 1880, and said George McIntosh's title to which is recorded in this Register 21st Sept. 1887, by George Granville William Sutherland Leveson Gower, Duke and Earl of Sutherland, to George Grant), and (II.) Piece of ground (875 square Yards), bounded on the south by the line of a proposed Road and on the north by the subjects first before mentioned, being parts of the Earldom and Estate of SUTHERLAND, in the Royal Burgh of DORNOCH and Parish of Dornoch,-reserving Minerals. Dated Feb. 17, 1897; with relative Minute of Consent by said Cromartie, Duke and Earl of Sutherland, dated 17th Jun. 1901, and Warrant of Registration, on behalf of George McIntosh, Farmer, Pitgrudy, Dornoch, both written thereon. Presented by Thomas Curran, Register of Sasines. Lib. 29. 34.

42 (No. 1) Jul. 11. 1901. 10-11. Diep. by DONALD ROSS, Sheriff Officer, Dornoch-To Hector Sutherland, Blacksmith, Culmaily, Golspie,-of Lot of ground, bounded on the east by the Public Road or Street leading to the Shore of Dornoch, and measuring 79 Feet 10 inches in breadth along said Road or Street, and on the west by the River or Burn called the Dornoch River, and measuring 63 Feet from south to north by the side of said River or Burn, with Buildings thereon, in the east low part of the Royal Burgh of DORNOCH and Parish thereof. Dated Jan. 12, 1880; with Warrant of Registration thereon, on behalf of said Grantee. Presented by Thomas Curran, Register of Sasines. Lib. 29. 42.

(No. 2) Jul. 11. 1901. 10-11. Disp. by HECTOR SUTHERLAND, Blacksmith, residing sometime at Culmaily, Golspie, now at No. 2 Montague Row, Inverness-To George MoIntosh, Farmer, Pitgrudy, Parish of Dornoch, — of the subjects in the immediately preceding Minute. Dated Jul. 8, 1901; with Warrant of Registration thereon, on behalf of said Grantee. Presented by Thomas Curran, Register of Sasines. Lib. 29. 44.

(No. 3) Jul. 11. 1901. 10-11. 44 Bond for £171, and Disp. in security, by JOHN SUTHER-LAND "ELLAN," Fisherman, Golspie-To The Inverness Investment and Permanent Building Society, having its chief Office at No. 53 Academy Street, Inverness,—of Piece of ground (791 square Yards) at the west end of the VILLAGE of GOLSPIE, bounded on the front or south west by the line of a proposed new Street and on the north west by the line of a proposed Road, with Buildings thereon, being part of the Earldom and Estate of SUTHERLAND, in Parish of Golspie. Dated Jul. 9, 1901; with Warrant of Registration thereon, on behalf of said Inverness Investment and Permanent Building Society. Presented by Thomas Curran, Register of Sasines.

Lib. 29. 45.

Divisions of this Register applicable to the Counties of Sutherland and Ross 5th Nov. 1878, and which lands and others are declared to be designed and known by said name of the Earldom and Estate of Sutherland (under exceptions);--on Extract Deed of Assump. and Convey., dated 5th and 6th, and with Minute of Acceptance thereon, registered in Books of Council and Session 20th Nov. 1900; with Warrant of Registration thereon, on behalf of said first mentioned Trustees. Presented by W. B. Dickie Jun., Writer, Edinburgh. (See Ross and CROMARTY.)

Lib. 29. 48.

2 - 3

(No. 2) Jul. 12. 1901.

Not. Instrument, Trustees for GEORGE GRANVILLE SUTHERLAND LEVESON GOWER commonly called MARQUIS OF STAFFORD residing at Dunrobin Castle, Golspie, eldest son of Cromartie Sutherland Leveson Gower, Duke and Earl of Sutherland,—of Bond (dated 14th Feb., and recorded in this Register 1st Mar. 1895) for £30,526, 1s. 3d., by said Duke and Earl, to Trustees of George Granville William Sutherland Leveson Gower, Duke and Earl of Sutherland,-over the lands, Milns, Fishings, Teinds and others comprehending and constituting the whole Estate and Country of REAY (under exceptions);-on Extract Deed of Assump. and Convey., dated 5th and 6th, and with Minute of Acceptance thereon, recorded in Books of Council and Session 20th Nov. 1900; with Warrant of Registration thereon, on behalf of said first mentioned Trustees. Presented by W. B. Dickie Jun., Writer, Edinburgh. (See CAITHNESS.)

Lib. 29. 51.

47 (No. 1) Jul. 15. 1901. 10-11. Disp. by MARY BRUCE or LITTLEJOHN, wife of Alexander Littlejohn of Invercharron, Ardgay, and of No. 1 Pembroke Gardens, Kensington, London, W.—To George Main, Fishery Manager, Bonar Bridge,—of Piece of Building ground, with the Dwelling House called "KYLE COTTAGE" and other Buildings thereon, bounded on the south by the centre of the Little Burn, at BONAR BRIDGE, being part of the Estate and Barony of SKIBO and others, and which Piece of ground includes as part thereof Lot or Piece of ground particularly described in Sasine of David Finlayson, recorded in Particular Register of Sasines for Sutherlandshire, &c. 13th May 1857 [see Minute No. 21, 16th Mar. 1876], in Parish of Creich. Dated Jul. 1, 1901; with Warrapt of Registration thereon, on behalf of said George Main. Presented by Thomas Curran, Register of Sasines. Lib. 29. 57.

48 (No. 1) Jul. 25. 1901. 10-11. Feu Ch. by CROMARTIE, DUKE AND EARL OF SUTHER-LAND, heir of entail in possession of the Earldom and Estate of Sutherland-To Trustees of the Young Mens Christian Association in Golspie,—of Piece of ground (519 square Yards) bounded on the front or south east by the VILLAGE STREET, in the Village of GOLSPIE, being part of the Earldom and Estate of SUTHERLAND, in Parish of Golspie, -reserving Minerals. Dated Mar. 9, 1901; with Warrant of Registration thereon, on behalf of said Grantees. Presented by Thomas Curran, Register of Sasines.

45 (No. 1) Jul. 12. 1901. 2-3. Not. Instrument, Trustees for GEORGE GRANVILLE SUTHERLAND LEVESON GOWER, commonly called MARQUIS OF STAFFORD residing at Dunrobin Castle, Golspie, eldest son of Cromartie Sutherland Leveson Gower, Duke and Earl of Sutherland, to the extent of £56,683, 18s. 9d., -of Bond (dated 14th and 23rd Feb., and recorded in this Register 1st Mar. 1895) for £70,841, 1s. 3d., by said Duke and Earl, to Trustees of George Granville William Sutherland Leveson Gower, Duke and Earl of Sutherland,---over the Earldom and Estate of SUTHERLAND, in Counties of Sutherland and Ross and Cromarty (formerly in Counties of Sutherland and Ross), as particularly described in Disp. and Deed of Entail by said last mentioned Duke and Earl, recorded in the

(No. 2) Jul. 25. 1901. 49 10-11. Bond for £250, and Disp. in security, by Trustees for the YOUNG MENS CHRISTIAN ASSOCIATION, Golspie -To Georgiana Amy Cox or Murray, widow of the Rev. John Murray, Free Church Minister, Brora, presently residing at "The Beeches" No. 5 Queen Street, Nairn,-of the subjects in the immediately preceding Minute. Dated Jul. 22 and 24, 1901; with Warrant of Registration thereon, on behalf of said Grantee. Presented by Thomas Curran, Register of Sasines. Lib. 29, 68.

50 (No. 1) Jul. 26. 1901. 3-4. Not. Instrument, HENRY MAITLAND of Balmungo near Saint Andrews, Executor dative of GEORGE JOHNSTON of Lathrisk and Rossie, Fifeshire, -of Bond (dated 14th, and recorded in this Register 21st Sept. 1894) for £16,500, by Donald Matheson, then residing at 46 Harcourt Terrace, London, to the Estate Trustees of the Legal and General Life Assurance Society,-over, inter alia, the lands and Estate of ACHANY, and the lands, Estate and Barony of GRUIDS, all with lands and others in the County of Ross and Cromarty, as particularly described in Deed of Entail to said Donald Matheson, recorded in this Register 18th Feb. 1885, and in which Deed of Entail, inter alia, said lands, Barony and others are declared to be designed and known by said names of Achany and Gruids respectively ;--on Testament Dative of said George Johnston, expede before the Sheriff of Fife and Kinross as Commissary of Fifeshire on 10th Apr. 1901; with Warrant of Registration thereon, on behalf of said Henry Maitland, as Executor dative foresaid. Presented by A. Blake, Writer, Edinburgh. Lib. 29. 72.

[The Writ in the immediately preceding Minute is engrossed at length in the 66th Book of the Division of this Register applicable to the County of Ross and Cromarty, commencing on folio 41 .]

51 (No. 1) Jul. 31. 1901. 10-11. Disp. by WILLIAM MUNRO, Contractor, Dornoch-To Charles Henry Urquhart, Agent for the Caledonian Banking Company, Limited, Dornoch,-of Piece of ground (23 Poles 22 square yards and  $7\frac{1}{4}$  square feet) bounded on the west by DOG STREET, sometime part of the Estate of BALLOAN, in Burgh and Parish of DORNOCH. Dated Jul. 30, 1901; with Warrant of Registration thereon, on behalf of said Grantee. Presented by Thomas Curran, Register of Sasines.

Lib. 29, 73.

52 (No. 1) Aug. 1. 1901. 10-11. Disp. by Judicial Factor on the Trust Estate of the deceased ALEXANDER MUNRO, Blacksmith, Tulloch, Bonar Bridge —To John Alexander Polson, Merchant, Bonar Bridge, —of (I.) Lot of ground (1 Rood 21 poles and 17 yards) bounded on the south by the Parliamentary Road from Bonar Bridge to Portinlick and on the east and north by the Public Road from Bonar Bridge to the Fleet Mound called the STRATH CAMAIG ROAD, with Dwelling House, &c. thereon, in the Village of BONAR BRIDGE, being part of the Estate of SKIBO, and (II.) Piece of ground (12<sup>3</sup>/<sub>4</sub> Falls) bounded on the south by a Stone Dyke or Wall along the north bank of the Kyle of Sutherland, on the west by the Abutment of the Iron Bridge of Bonar, and on the east partly by a Public Road, in the Village of Bonar Bridge, all in Parish of Creech or Creich. Dated Jun. 28, 1901; with Warrant of Registration thereon, on behalf of said Grantee. Presented by Thomas Curran, Register of Sasines.

Lib. 29. 74.

53 (No. 1) Aug. 5. 1901. 10—11. Disp. by JAMES LYON GUILD residing at Struan House, Annfield Road, Inverness, sole Partner of the Firm of GUILD AND COMPANY, Brewers, Thornbush Brewery, Inverness, and JAMES WATSON & COMPANY, Limited, Distillers, Dundee, having their registered Office at Dundee—To Andrew Ross, sometime Shipowner, North Kessock, Ross-shire, now Hotelkeeper, Brora,—of Piece of ground (4840 square Yards) at EAST BRORA, bounded on the south by the Road to the Brora Golf Links, being part of the Earldom and Estate of SUTHERLAND, in Parish of Clyne. Dated Jun. 6 and 13, 1901; with Warrant of Registration thereon, on behalf of said Andrew Ross, now (or lately) Hotelkeeper, Brora. Presented by Thomas Curran, Register of Sasines. 54 (No. 2) Aug. 5. 1901. 10-11. Disch. by Trustees of the deceased JOHN HALL, 'Tacksman of Tomich near Invergordon,—disburdening of Bond (dated 2nd, and recorded in this Register 8th Dec. 1897) for £2000, by Andrew Ross, sometime Shipowner, North Kessock, County of Ross and Cromarty, thereafter Hotelkeeper, Brora, —the subjects in the immediately preceding Minute. Dated May 15, 16, 18 and 20, 1901; with Warrant of Registration thereon, on behalf of said Andrew Ross. Presented by Thomas Curran, Register of Sasines.

Lib. 29, 80.

55 (No. 3) Aug. 5. 1901. 10-11. Disp. by ANDREW ROSS, sometime Shipowner, North Kessock, Ross-shire, now Hotelkeeper, Brora—To George Sinclair, Hotel Keeper, Caledonian Hotel, Inverness,—of the subjects in the two immediately preceding Minutes. Dated Jul. 13, 1901; with Warrant of Registration thereon, on behalf of said Grantee. Presented by Thomas Curran, Register of Sasines.

Lib. 29, 82.

56 (No. 4) Aug. 5. 1901. 10-11. Bond for £4000, and Disp. in security, by GEORGE SINCLAIR, Hotelkeeper, Caledonian Hotel, Inverness -To Andrew Ross, sometime Shipowner, North Kessock, Ross-shire, now Hotel Keeper, Brora,-of the subjects in the three immediately preceding Minutes, with Buildings, &c. thereon. Dated Jul. 13, 1901; with Warrant of Registration thereon, on behalf of said Andrew Ross, now or lately Hotelkeeper, Brora. Presented by Thomas Curran, Register of Sasines.

Lib. 29, 84,

57 (No 1) Aug. 7. 1901. 10-11. Disch. by Commissioner for THE BRITISH LINEN COMPANY, and their Governor, Deputy Governor and Directors,—disburdening of Bond (dated 25th, and recorded in this Register 28th Feb. 1901) for Cash Credit of £300, by Andrew Ross of the Station Hotel, Brora,—Piece of ground (4840 square Yards) at EAST BRORA, bounded on the south by the Road to the Brora Golf Links, being part of the Earldom and Estate of SUTHERLAND, in Parish of Clyne. Dated Jul. 5, 1901; with Warrant of Registration thereon, on behalf of said Andrew Ross. Presented by Thomas Curran, Register of Sasines.

Lib. 29. 87.

58 (No. 1) Aug. 14. 1901. 10-11. Assig. by ANDREW ROSS, sometime Shipowner, North Kessock, Ross-shire, thereafter Hotel Keeper, Brora - To Francis Squair, Solicitor, Inverness, and William Douglas, Bank Agent, Inverness, jointly,-of Bond (dated 13th Jul., and recorded in this Register 5th Aug. 1901) for £4000, by George Sinclair, Hotelkeeper, Caledonian Hotel, Inverness,and also Piece of ground (4840 square Yards) at EAST BRORA, bounded on the south by the Road to Brora Golf Links, with Buildings, &c. thereon, being part of the Earldom and Estate of SUTHERLAND, in Parish of Clyne. Dated Aug. 9, 1901; with Warrant of Registration thereon, on

1901.

.

Lib. 29. 78.

behalf of said Grantees. Presented by Thomas Curran, Register of Sasines.

Lib. 29, 88.

59 (No. 1) Sept. 17. 1901. 10-11. Disp. by Officer Commanding the 1ST SUTHERLAND (THE SUTHERLAND HIGHLAND) RIFLE VOLUNTEER CORPS—To the Parish Council of the Parish of Creich,—of Piece of Building ground (1 Rood 14 poles and 8 square yards) on which a Public Library and others are to be erected

at BONAR BRIDGE, bounded on the east hy ground used as a Private Road, being part of the Estate and Barony of SKIBO and others, in Parish of Creich, and forming the south portion of subjects particularly described in Feu Ch. to Commanding Officer of the 5th Sutherland Rifle Volunteer Corps, recorded in this Register 29th Jan. 1877 (under declaration). Dated May 6, 1901; with *Memorandum* by ANDREW CARNEGIE, Superior of said lands, annexed, whereby the proportion of the original Feu-duty of 17s. 2d., allocated on the lands disponed is fixed at 5s. 6d.; with Warrant of Registration thereon, on behalf of said Parish Council. Presented by Thos. W. Dalgleish, Register of Sasines.

Lib. 29. 90.

60 (No. 1) Sept. 25. 1901. 10-11. Feu Ch. by CROMARTIE, DUKE AND EARL OF SUTHER-LAND, heir of entail in possession of the Earldom and Estate of Sutherland—*To* Angus Mackay, Carpenter, Dornoch, —of Lot of ground (1235 square Yards) at CROFT-MAIDOCH, in Royal Burgh of DORNOCH, being part of the Earldom and Estate of SUTHERLAND, in Parish of Dornoch Dornoch,—reserving Minerals. Dated Aug. 23, 1901; with Warrant of Registration thereon, on behalf of said Grantee. Presented by Thos. W. Dalgleish, Register of Sasines.

Lib. 29. 93.

61 (No. 2) Sept. 25. 1901. 10-11. Feu Ch. by CROMARTIE, DUKE AND EARL OF SUTHER-LAND, heir of entail in possession of the Earldom and Estate of Sutherland -- To Angus Mackay, Carpenter, Dornoch, -of Lot of Building ground measuring 25 Feet in front and 61 Feet backwards, and bounded on the west or front by DOG STREET and on the north by Tenements called "GILCHRIST'S SQUARE," in Royal Burgh of DORNOCH, being part of said Earldom and Estate of SUTHERLAND, in Parish of Dornoch,-reserving Minerals. Dated Aug. 23, 1901; with Warrant of Registration thereon, on behalf of said Grantee. Presented by Thos. W. Dalgleish, Register of Sasines. Lib. 29. 99.

62 (No. 3) Sept. 25. 1901. 10-11. Feu Ch. by CROMARTIE, DUKE AND EARL OF SUTHER-LAND, heir of entail in possession of the Earldom and Estate of Sutherland—To George Bridgeford, Inspector of Police, Dornoch,—of Lot of ground (1232 square Yards) at CROFT-MAIDOCH, in Royal Burgh of DORNOCH, being part of the Earldon and Estate of SUTHERLAND, in Parish of Dornoch,-reserving Minerals. Dated Aug. 17, 1901; with Warrant of Registration thereon, on behalf of said Grantee. Presented by Thos. W. Dalgleish, Register of Sasines.

Lib. 29. 105.

63 (No. 1) Oct. 9. 1901. 10-11. Disch. by THE STANDARD PROPERTY INVESTMENT COMPANY, Limited, having their registered Office in Edin-burgh,—disburdening of Bond (dated 29th Nov. 1889, and recorded in this Register 24th Jan. 1890) for £150, by Charles Matheson, sometime Merchant, Pittentrail, and residing at Banscoll, Parish of Rogart, --triangular Piece of ground (777 uare Yards) at PITTENTRAIL, and to the north of the Public Road from Lairg to Golspie [part of the Entailed Earldom and Estate of SUTHERLAND], in Parish of Rogart. Dated Oct. 1, 1901 ; with Warrant of Registration thereon, on behalf of said Charles Matheson. Presented by Thomas Curran, Register of Sasines. Lib. 29. 112.

PITTENTRAIL, and to the north of the Public Road from Lairg to Golspie, with Buildings thereon, which Piece of ground formed part of the Earldom and Estate of SUTHER-LAND, in Parish of Rogart. Dated Oct. 2, 1901; with War-rant of Registration thereon, on behalf of said Grantee. Presented by Thomas Curran, Register of Sasines.

Lib. 29. 113.

(No. 3) Oct. 9. 1901. 65 10 - 11Bond for £165, and Disp. in security, by WILLIAM GRANT, Station House, Rogart-To Alfred Newton Macaulay, Solicitor, Golspie,---of triangular Piece of ground (777 square Yards) at PITTENTRAIL and to the north of the Public Road from Lairg to Golspie, with Buildings thereon [part of the Entailed Earldom and Estate of SUTHERLAND], in Parish of Rogart. Dated Oct. 4, 1901; with Warrant of Registration thereon, on behalf of said Grantee. Presented by Thomas Curran, Register of Sasines. Lib. 29. 114.

66 (No. 1) Oct. 11. 1901. 2-3. Not. Instrument, CROMARTIE SUTHERIAND LEVESON GOWER, DUKE AND EARL OF SUTHERLAND;-proceeding on a King's Copy of the Pier and Harbour Orders Confirmation (No. 1) Act. 1901, 1 Edward VII, Chapter 52, which Act confirmed, inter alia, a Provisional Order for transferring to said Duke and Earl of Sutherland, and the successors in title of the Earl of Sutherland, the HARBOUR of HELMSDALE and for other purposes connected therewith, and by which Order it is provided, inter alia, that the same shall be read together with the Helmsdale Harbour Order 1890, and may be cited as the Helmsdale Harbour Order 1901, that the Harbour of Helmsdale, and the Quays, Piers, Works, Roads and conveniences connected therewith, and all Plant and other Property thereof, within the Harbour and appertaining thereto, shall subject to any debts and liabilities existing at the commencement of said Order of 1901, be transferred to and invested in said Duke and Earl of Sutherland, that said Duke and Earl of Sutherland shall be the undertaker for the purpose of the Order of 1890, in place of the Helmsdale Harbour Trustees, that said Trustees shall be dissolved, but notwithstanding said dissolution, shall be entitled (if required by said Duke and Earl of Sutherland) to grant in his favor a Convey. or Disp. of said Harbour, and that the Act confirming said Order of 1901, and said Order shall for all purposes be deemed to be and be a Convey. or Disp. to said Duke and Earl of Sutherland of the Harbour and Works connected therewith, at Helmsdale, without any further or other Convey., Disp. or title, and a copy of the Act confirming said Order, with Warrant of Registration thereon, on behalf of said Duke and Earl of Sutherland, may accordingly be recorded in the appropriate Division of the General Register of Sasines, or a Not. Instrument may be passed thereon to the same intent and effect as if the same were a Convey. or Disp. from a Proprietor fully infeit; with Warrant of Registration thereon, on behalf of said Cromartie Sutherland Leveson Gower, Duke and Earl of Sutherlaud. Presented by W. B. Dickie Jr. Writer, Edinburgh. Lib. 29, 116.

(No. 1) Oct. 16. 1901. 10-11 Feu Ch. by CROMARTIE, DUKE AND EARL OF SUTHER-LAND, heir of entail in possession of the Estate and Country

19 dec

res

ES

sec

rec

Co for

Gee

and JA

dec

ivel

Lev

exte

Div

the Div

Bon

Reg

Oct. 189' BÜI

Parl and

be c

cons

dece

land £10,

(V.)

GRA

GRA

Cast

decla

secui

of t

decla

(date

18th

Leve MUE

ment

burde

recor

£10,0

Earl GRA

GOW Trust

LEV

STAI

respec

the se and re for £

Gowe

Georg

and I

others

Earld

Suthe Teind

Disen and F

1900 Fishir

formir

Count

lands,

64 (No. 2) Oct. 9. 1901. 10-11. Disp. by CHARLES MATHESON residing at Banscoll, Parish of Rogart-To William Grant, Station House, Rogart, --of triangular Piece of ground (777 square Yards) at of Reay-To Hugh McLeod, Maildriver, Scourie,-of Lot of ground (1216 square Yards) at SCOURIE, bounded on the south or front by the Public Road between Scourie and Lairg and on the east by the Road to Scourie House, being part of the Estate and Country of REAY, in Parish of Eddrachillis,reserving Minerals. Dated Aug. 17, 1901; with Warrant of Registration thereon, on behalf of said Grantee. Presented by Thomas Curran, Register of Sasines. Lib. 29. 120.

(No. 1) Oct. 28. 1901. 10-11. 68 Deed of Restriction,-whereby (I.) Mar. Con. Trustees of the

instru Gower 11th . severa two Ir Estate and C partici Granv: of Su applics 1878, ε describ name ( respect securit

1901.

deceased ALEXANDER DUNLOP, Advocate, sometime residing in South Charlotte Street, Edinburgh, and ELIZA ESTHER MURRAY, declare to be disburdened of the security constituted by Bond (dated 25th and 26th May, and recorded in the Divisions of this Register applicable to the Counties of Sutherland and Ross and Cromarty 1st Jun. 1891) for £6000, by Commissioners and Attorneys for the deceased George Granville William Sutherland Leveson Gower, Duke and Earl of Sutherland, (II.) Trustees of the deceased JAMES STEWART, Iron Tube Manufacturer, Glasgow, declare to be disburdened of the security constituted respectively by the following Bonds, all by Cromartie Sutherland Leveson Gower, Duke and Earl of Sutherland, viz., (1) to the extent of £5000, Bond (dated 13th, and recorded in said Divisions of this Register 18th Feb. 1895) for £25,000, (2) to the extent of £8000, Bond (dated 1st, and recorded in said Divisions of this Register 16th May 1896) for £18,000, (3) Bond (dated 14th, and recorded in said Divisions of this Register 17th May 1897) for £8000, and (4) Bond (dated 27th Oct., and recorded in said Divisions of this Register 12th Nov. 1897) for £8000, (III.) Mar. Con. Trustees of WILLIAM BURTON STEWART, Advocate, formerly residing at Ratho Park, Midlothian, presently Lieut. in H.M. Imperial Yeomanry, and RACHEL WESTMACOTT or STEWART, declare to be disburdened, to the extent of £10,000, of the security constituted by said Bond for £25,000, (IV.) Trustees of the deceased Sir JOHN WATSON, Bart. of Earnock and Neilsland, Lanarkshire, declare to be disburdened, to the extent of £10,000, of the security constituted by said Bond for £25,000, (V.) Mar. Con. Trustees of JAMES DUNSTERVILLE GRAHAM (sometime designed JAMES DUNSTABLE GRAHAM), son of and residing with Donald Graham, Airthrey Castle, Bridge of Allan, and ANNIE ORR STEWART, declare to be disburdened, to the extent of £10,000, of the security constituted by said Bond for £18,000, (VI.) Trustees of the deceased ROBERT MILLER, Merchant, Glasgow, declare to be disburdened of the security constituted by Bond (dated 13th, and recorded in said Divisions of this Register 18th Feb. 1895) for £15,000, by said Cromartie Sutherland Leveson Gower, Duke and Earl of Sutherland, (VII.) JOHN MURDOCH residing at the Edinburgh Hydropathic Establishment, Craiglockhart, County of Midlothian, declares to be disburdened of the security constituted by Bond (dated 27th, and recorded in said Divisions of this Register 29th May 1899) for  $\pounds 10,000$ , by said Cromartie Sutherland Leveson Gower, Duke and Earl of Sutherland, and (VIII.) (1) Trustees of said GEORGE Earl of Sutherland, and (VIII.) (1) Trustees of said GEORGE GRANVILLE WILLIAM SUTHERLAND LEVESON GOWER, DUKE AND EARL OF SUTHERLAND, and (2) Trustees for GEORGE GRANVILLE SUTHERLAND LEVESON GOWER, commonly called MARQUESS OF STAFFORD residing at Dunrobin Castle, Golspie, for their respective rights and interests, declare to be disburdened of the gravity constituted by Bond (dated 14th and 22rd Feb the security constituted by Bond (dated 14th and 23rd Feb., and recorded in said Divisions of this Register 1st Mar. 1895) for £70,841, 1s. 3d., by said Cromartie Sutherland Leveson Gower, Duke and Earl of Sutherland, to said Trustees of said George Granville William Sutherland Leveson Gower, Duke and Earl of Sutherland,—(I.) the lands, Fishings, Teinds and others, in the County of Sutherland, forming parts of the Earldom and Estate of SUTHERLAND, in the Counties of Sutherland and Ross and Cromarty, being the lands, Fishings, Teinds and others, particularly described in Instrument of Disentail by said Cromartie Sutherland Leveson Gower, Duke and Earl of Sutherland, recorded in this Register 8th Jun. 1900 [see Minute No. 47, 8th Jun. 1900], and (II.) the lands, Fishings, Teinds and others, in the County of Sutherland, forming parts of the Earldom and Estate of Sutherland, in the Counties of Sutherland and Ross and Cromarty, being the lands, Fishings, Teinds and others, particularly described in Instrument of Disentail by said Cromartie Sutherland Leveson of Sutherland, recorded in this Register

to the lands and others contained in said Bonds respectively other than those by said Deed of Restriction and previously disburdened. Dated Jul. 16 and 21, Aug. 8 and 20, and Sept. 10, 1900, and Feb. 13, 15, 22 and 23, May 13, Jul. 16 and 26, Aug. 7 and 13, Sept. 9 and 26 and Oct. 7, 8 and 21, 1901; with Warrant of Registration thereon, on behalf of said Cromartie Sutherland Leveson Gower, Duke and Earl of Sutherland. Presented by Wm. B. Dickie jun., Writer, Edinburgh.

Lib. 29. 127.

10 - 11.

### (No. 2) Oct. 28. 1901.

Deed of Restriction by Mar. Con. Trustees of ROBERT BARCLAY PEARSON, Advocate, Edinburgh, and MAR-GARET ETHEL STEWART or PEARSON,—disburdening of the security constituted by Bond (dated 27th Oct., and recorded in the Divisions of this Register applicable to the Counties of Sutherland and Ross and Cromarty 12th Nov. 1897) for £8000, by Cromartie Sutherland Leveson Gower, Duke and Earl of Sutherland, to Trustees of James Stewart, —the lands and others in the immediately preceding Minute, —and restricting the security constituted by said Bond, to the lands and others therein contained other than those by said Deed of Restriction and previously disburdened. Dated Sept. 5, 7 and 9, 1901; with Warrant of Registration thereon, on behalf of said Duke and Earl of Sutherland. Presented by Wm. B. Dickie, jun., Writer, Edinburgh.

Lib. 29. 140.

70 (No. 1) Nov. 11. 1901. 10-11. Disp. by MALCOLM FRASER, retired Gamekeeper, Kinnauld, Rogart—To George Matheson, Kinnauld, Rogart, --of Lot of ground (555 square Yards) at PITTENTRAIL, ROGART, bounded on the front or south west by the Public Road from Pittentrail to Golspie, formerly part of the Farm of CORRY, in Parish of Rogart. Dated Nov. 4, 1901; with Warrant of Registration thereon, on behalf of said Grantee. Presented by Thomas Curran, Register of Sasines.

Lib. 29. 143.

71 (No. 2) Nov. 11. 1901. 2-3. Assig. by HENRY MAITLAND of Balmungo near Saint Andrews, Executor dative of GEORGE JOHNSTON of Lathrisk and Rossie, Fifeshire—To himself said Henry Maitland, as an individual, — of Bond (dated 14th, and recorded in this Register 21st Sept. 1894) for £16,500, by Donald Matheson, then residing at 46 Harcourt Terrace, London, to the Estate Trustees of the Legal and General Life Assurance Society,—and also, *inter alia*, the lands and Estate of ACHANY, and the lands, Estate and Barony of GRUIDS, all with lands and others in the County of Ross and Cromarty, as particularly described in Deed of Entail to said Donald Matheson, recorded in this Register 18th Feb. 1885, and in which Deed of Entail, *inter alia*, said lands, Barony and others are declared to be designed and known by said names of Achany and Gruids respectively. Dated Nov. 8, 1901; with Warrant of Registration thereon, on behalf of said Assignee. Presented by And. Erskine, Writer, Edinburgh.

Lib. 29, 144.

Gower, Duke and Earl of Sutherland, recorded in this Register 11th Jun. 1900 [see Minute No. 50, 11th Jun. 1900], which several lands, Fishings, Teinds and others described in said two Instruments of Disentail are parts of said Earldom and Estate of Sutherland, in the Counties of Sutherland and Ross and Cromarty (formerly the Counties of Sutherland and Ross) particularly described in Deed of Entail to said George Granville William Sutherland Leveson Gower, Duke and Earl of Sutherland, recorded in the Divisions of this Register applicable to the Counties of Sutherland and Ross 5th Nov. 1878, and in which the lands and others therein particularly described are declared to be designed and known by said name of the Earldom and Estate of Sutherland, and said respective Granters of said Deed of Restriction, restrict the security constituted by the respective Bonds before mentioned,

[The Writ in the immediately preceding Minute is engrossed at length in the 67th Book of the Division of this Register applicable to the County of Ross and Cromarty, commencing on folio 130.]

72 (No. 1) Nov. 12. 1901. 10-11. Disp. by ROBERT PIRIE, New York, United States of America, eldest son and heir of the deceased Duncan Pirie, Weaver, Birch Cottage, Rogart—To Angus Pirie, Weaver, residing at Birch Cottage foresaid,—of Piece of ground (800 square Yards) at MILLTON BANK, and bounded on the west by the Public Road from Pittentrail, being part of the

3

Earldom and Estate of SUTHERLAND, in Parish of Rogart. Dated Mar. 12, 1895; with Warrant of Registration thereon, on behalf of said Grantee. Presented by Thomas Curran, Register of Sasines. Lib. 29. 145.

73 (No. 2) Nov. 12. 1901. 10—11. Writ of Cl. Con. by CROMARTIE, DUKE AND EARL OF SUTHERLAND, heir of entail in possession of the Earldom and Estate of Sutherland-To Robert Pirie, New York, United States of America, as heir of his father Duncan Pirie, Weaver, Rogart,—in the subjects in the immediately preceding Minute. Dated Nov. 23, 1900; with Warrant of Registration thereon, on behalf of said Grantee. Presented by Thomas Curran, Register of Sasines.

Lib. 29. 147.

74 (No. 3) Nov. 12. 1901. 2-3. Disch. by Trustees for behoof of THE SOCIETY FOR THE RELIEF OF INDIGENT GENTLEWOMEN OF SCOTLAND, without prejudice to Disch. and Deed of Restriction, recorded in this Register 11th [14th] May 1896, by Trustees of said Society,—*discharging* Bond (dated 12th, and recorded in this Register 13th Jan. 1893) for £1200, by the now deceased Robert Thomas Hamilton Bruce, Merchant, Glasgow, residing sometime at No. 32 George Square, Edinburgh, and sometime at No. 2 Lennox Street, Edinburgh, and latterly at Grange, Dornoch,—and disburdening thereof,—inter alia, Piece of ground and others, with Dwelling House, &c. thereon, in Burgh of DORNOCH, being the subjects particularly described in Feu Ch. to said Robert Thomas Hamilton Bruce (therein designed particular in Ediphyrach) recorded in this (therein designed residing in Edinburgh), recorded in this Register 25th Jan. 1892 [see Minute No. 6, 25th Jan. 1892]. Dated Nov. 7 and 8, 1901; with Warrant of Registration thereon, on behalf of Trustees of said Robert Thomas Hamilton Bruce. Presented by W. Cairns Burke, Writer, Edinburgh. (See EDINBURGH.) Lib. 29. 149.

(No. 1) Nov. 18. 1901. 10-11. Feu Ch. (in lieu of Lease, dated 14th Jan. and 16th Feb. 1850, and recorded in this Register 9th Mar. 1900, by the deceased George Granville Sutherland Leveson Gower, Duke and Earl of Sutherland, to William Mackay, which Lease is to be renounced by John James Barrow, after designed, whose title to which is recorded in this Register 5th Jun. 1900) by CROMARTIE, DUKE AND EARL OF SUTHERLAND, heir of entail in possession of the Earldom and Estate of Suther-land-To John James Barrow of Holmewood, Tunbridge Wells, Kent, and Northfield, Dornoch,-of Piece of Building ground (2758 square Yards) bounded on the front or west by the Road from Doruoch to the Little Ferry, being parts of said Earldom and Estate of SUTHERLAND, in Royal Burgh of DORNOCH and Parish of Dornoch,-reserving Minerals. Dated Oct. 26, 1901; with Warrant of Registration thereon, on behalf of said John James Barrow. Presented by Thomas Curran, Register of Sasines. Lib. 29. 152.

#### (No. 1) Nov. 23. 1901. 10-11. Ren by JOHN JAMES BARROW of Holmewood, Tunbridge

77 (No. 2) Nov. 23. 1901. 10-11. Disp. by SYBIL MACKENZIE and EMILY MACKENZIE, sometime residing at The Cottage, Saint Leonard Road, Forres, now at Rosebank, Forres—To William Ross, Merchant, Drumbeg,-of Lot of ground (818 square Yards) at DRUM-BEG, bounded on the south west or front by the Public Road and on the south east partly by a Road leading to said subjects, with Buildings, &c. thereon, being part of the Earldom and Estate of SUTHERLAND, in Parish of Assynt. Dated Nov. 18 and 20, 1901; with Warrant of Registration thereon, on behalf of said Grantee. Presented by Thomas Curran, Register of Sasines. Lib. 29. 161.

78 (No. 1) Nov. 25. 1901. 10-11. Feu Ch. by CROMARTIE, DUKE AND EARL OF SUTHER-LAND, heir of entail in possession of the Earldom and Estate of Sutherland—To Alexander Williamson, Horse Dealer, Lairg,-of Lot of ground (833 square Yards) at LAIRG, bounded on the front or south by the Public Road from Lairg to Tongue, being part of the Earldom and Estate of SUTHERLAND, in Parish of Lairg, - reserving Minerals. Dated Oct. 30, 1901; with Warrant of Registration thereon, on behalf of said Grantee. Presented by Thomas Curran, Register of Sasines. Lib. 29, 163.

79 (No. 1) Nov. 28. 1901. 10-11. Disp. by CROMARTIE, DUKE AND EARL OF SUTHER-LAND, heir of entail in possession of the Estate and Country of Reay-To The County Council of Sutherland,-of said Granter's right and interest in, to and over Piece of ground and Foreshore at the north east corner of SCOURIE BAY extending to 4450 square Yards (as a Site for the Pier to be erected at SCOURIE), being part of the Entailed Estate and Country of REAY in Parish of Eddrachilles,—reserving Minerals. Dated Oct. 26, 1901; with Warrant of Registra-tion thereon, on behalf of said County Council. Presented by Thomas Curran, Register of Sasines. Lib. 29. 169.

80 (No. 1) Dec. 6. 1901. 10-11. Disp. by CHARLES HENRY URQUHART, Agent for the Caledonian Banking Company, Limited, Dornoch, with consent of and by WILLIAM MUNRO, Contractor, Dornoch -To John James Barrow of Northfield, Dornoch, and of Holmewood, Tunbridge Wells, Kent, — of Piece of ground (23 Poles 22 square yards and 7<sup>1</sup>/<sub>4</sub> square feet) bounded on the west by DOG STREET, sometime part of the Estate of BALLOAN, in Burgh and Parish of DORNOCH. Dated Nov. 28 and 29, 1901; with Warrant of Registration thereon, on behalf of said Grantee. Presented by Thomas Curran, Register of Sasines. Lib. 29, 172.

(No. 1) Dec. 10. 1901. 10 - 11.Bond for £150, and Disp. in security, by HUGH M<sup>c</sup>LEOD, Maildriver, Scourie—To Trustees of the North of Scotland Heritable Investment Company in Inverness,—of Lot of ground (1216 square Yards) at SCOURIE, bounded on the south or front by the Public Road between Scourie and Lairg and on the east by the Road to Scourie House, with Buildings thereon, being part of the Estate and Country of REAY, in Parish of Eddrachillis. Dated Oct. 19, 1901; with Warrant of Registration thereon, on behalf of said Grantees. Presented by Thomas Curran, Register of Sasines. Lib. 29. 174.

34

)

Wells, Kent, and of Northfield, Dornoch-In favor of Cromartie, Duke and Earl of Sutherland,-of Lease (dated 14th Jan. and 16th Feb. 1850, and recorded in this Register 9th Mar. 1900, and said Granter's title to which is recorded in this Register 5th Jun. 1900) by the deceased George Granville Sutherland Leveson Gower, Duke and Earl of Sutherland, to William Mackay,—of Lot of Building ground measuring 147 Feet along the Road from Dornoch to the Littleferry, and 54 Feet backwards, and bounded on the west by said Road, in Royal Burgh of DORNOCH, at the north side of said Burgh, in Parish of Dornoch. Dated Nov. 2, 1901; with Warrant of Registration thereon, on behalf of said Cromartie, Duke and Earl of Sutherland. Presented by Thomas Curran, Register of Sasines. Lib. 39, 160.

(No. 1) Dec. 21. 1901. 10-11. 82 Feu Ch. by ANDREW CARNEGIE of Skibo, and LOUISE 5.

WHITFIELD or CARNEGIE, spouses, joint heritable Proprietors of the Estate of Skibo, of which the Piece of ground hereinafter described is part-To Paul M°Kay residing in Clyde Street, Glasgow, eldest son and heir-at-law of Alexander M°Kay, Butcher, Clachmore,—of Piece of ground (5 Poles 7 yards) bounded on the north by the Road formerly the March Road between the Estates of Sutherland and Skibo and on the south by the north bank of the Stream or Burn called CLASHMORE BURN, in the Village of CLASH-MORE, being part of the Estate of SKIBO, in Parish of Dornoch,-reserving Minerals. Dated Oct. 23, 1901; with Warrant of Registration thereon, on behalf of Paul McKay, before designed as residing in Clyde Street, Glasgow, presently residing in Hall Street, Clydebank, Dumbartonshire. Presented by Thomas Curran, Register of Sasines.

Lib. 29. 177.

(No. 1) Dec. 26. 1901. 10-11. Disch. by MARY GUNN or CUTHBERT, widow of Donald Cuthbert, Helmsdale,-disburdening of her liferent right of and in the subjects and others after mentioned, and of real burden for payment to her of annuity of  $\pounds 12$ , 11s. during her life, contained in and constituted by Disp. (dated 27th Jul., and recorded in this Register 29th Sept. 1896) by her, to herself, in liferent, for her liferent use allenarly, and Williamina Henderson or Gunn, wife of John Gunn, then of Aldie, Tain, now of the Royal Hotel, Tain, in fee,-Lot of ground (987 square Yards) fronting the OLD CAITHNESS ROAD, at the back of the Village of HELMSDALE, and bounded on the south and south west by said Old Caithness Road and on the west and north west partly by a Road leading from said Old Caithness Road, with Buildings thereon [being part of the Earldom and Estate of SUTHERLAND], in Parish of Kildonan. Dated May 4, 1901; with Warrant of Registration thereon, on behalf of said Williamina Henderson or Gunn. Presented by Thomas Curran, Register of Sasines. Lib. 29. 180.

(No. 2) Dec. 26. 1901. 12 - 1. 84 Feu Ch. by CROMARTIE, DUKE AND EARL OF SUTHER-LAND, heir of entail in possession of the Earldom and Estate of Sutherland-To William Ross, Bootmaker, East Clyne, Brora,-of Lot of ground (124 square Yards) bounded on the south west or front by CASTLE STREET, DORNOCH, on the north west by the Public Road leading into St. Gilbert Street and on the north east by ST. GILBERT STREET, being part of the Earldom and Estate of SUTHERLAND, in Parish of Dornoch,—reserving Minerals. Dated Aug. 17, 1901; with Warrant of Registration thereon, on behalf of said Grantee. Presented by Alfred J. Clarke, Writer, Edinburgh.

Lib. 29. 182.

(No. 1) Dec. 27. 1901. 10-11. Disp. by Trustees of the deceased ROBERT THOMAS HAMILTON BRUCE, Merchant, Glasgow, who formerly resided at No. 2 Lennox Street, Edinburgh, and latterly at Grange, Dornoch, with consent of his widow Katherine Laurie or Hamilton Bruce residing at Grange aforesaid-To

Margaret Logan or Johnson, widow, residing at Abden, Dornoch, in liferent, for her liferent use allenarly, and her daughter Margaret Johnson, also residing there, in fee,-of (I.) irregularly shaped Piece of ground (I Acre) bounded on the south or front by the Road to the Grange and the new Feus at Bishopfield and on the west and north west by the line of a proposed new back Road or Lane 15 Feet wide, and (II.) Lot of ground (1 Acre) in Bishopfield, bounded on the south east or front by Bishopfield New Road, on the south west by the subjects first before mentioned, and on the north west by a back Road, with the House called Abden, and other Buildings connected therewith on the subjects first and second before mentioned, in Royal Burgh of DORNOCH, being parts of the Earldom and Estate of SUTHERLAND, in Parish of Dornoch; and by which Disp. said Margaret Logan or Johnson and Margaret Johnson, bind themselves and their successors in the subjects first before mentioned, to free and relieve said Trustees and their successors in the remainder of the cumulo subjects, in Feu Ch. (dated 1st Jan., and recorded in this Register 26th Mar. 1896) by Cromartie, Duke and Earl of Sutherland, to said Robert Thomas Hamilton Bruce, of the Feu-duty of £10, payable for the whole subjects contained in said Feu Ch., consisting of the subjects first before mentioned, and a separate Piece of ground extending to 2196 square Yards now possessed along with the adjoining Feu called Grange belonging to said Trustees, which whole Feu-duty of £10, and said obligation to relieve, are by said Disp. declared real burdens in favor of said Trustees and their foresaids on and affecting the subjects first before mentioned. Dated Dec. 9, 19 and 21, 1901; with Warrant of Registration thereon, on behalf of said Margaret Logan or Johnson and Margaret Johnson. Presented by A. Kinnoch Anderson, Writer, Edinburgh.

Lib. 29. 188.

(No. 2) Dec. 27. 1901. 10 - 11Bond for £1150, and Disp. in security, by MARGARET LOGAN or JOHNSON, widow, and MARGARET JOHNSON, both residing at Abden, Dornoch—To Henry Grant Monckton, Lieut.-Commander in the Royal Navy, who was Capt. of H.M. Coast Guard at Inverness, and resided at Braerannoch, Inverness, and who is at present an iumate of James Murray's Royal Asylum, Perth,-of the subjects in the immediately preceding Minute. Dated Dec. 20, 1901; with Warrant of Registration thereon, on behalf of said Grantee. Presented by A. Kinnoch Anderson, Writer, Edinburgh.

Lib. 29, 194.

(No. 3) Dec. 27. 1901. 2 - 3. Bond for £200 (besides 4s. 6d. yearly for Premium of Insurance, &c.), and *Disp.* in security, by WILLIAM ROSS, Bootmaker, East Clyne, Brora-To The Scottish Metropolitan Life Assurance Company, Limited, having their registered Office in Edinburgh,—of Lot of ground (124 square Yards) bounded on the south west or front by CASTLE STREET, DORNOCH, on the north west by the Public Road leading into Saint Gilbert Street and on the north east by SAINT GILBERT STREET, with Buildings thereon, being part of the Earldom and Estate of SUTHERLAND, in Parish of Dornoch. Dated Dec. 21, 1901; with Warrant of Registration thereon, on behalf of said Scottish Metropolitan Life Assurance Company, Limited. Presented by D. M. Mackay, Writer, Edinburgh.

Edinburgh : Printed by Neill & Company, Limited, for His Majesty's Stationery Office.

# REGISTER OF SASINES.

## INDEX OF PERSONS.

## SUTHERLAND.

1902.

ARGO

DORNOCH

A	BRIDGEFORD George, 92 BRITISH LINEN COMPANY, 34, 43, 86 BRUCE Robert Thomas Hamilton, Trustees of, 88	Adam M , 58 CROMARTY
ARGO— Archibald, 21 ARNOTT— Jane, or Steven, 63	C	
	CALEDONIAN BANKING COM- PANY, Limited, 28, 30	D

BARROW-John James, 51 BELL-George, 66 John, 38 BEST-John, 91 BOOTH-Williamson, 50

В

Alexander, 86, 97, 98 Catherine Jane Herkis Mackie, 86, 97, 98 James David, 98 CAMPBELL— Annie, 41 Margaret, or Matheson, 41 Robert, 41 CLARK— Anne—Annie, or Munro, 29 Christian Birnie, or Smith or Mitchell, 50 James, 22 John, 23 William, 22, 23, 51

DANIEL— Agnes, or Rennie, 10 William, 10 DAVIE— Andrew Sutherland, 54, 57 James Sutherland, 55, 56 DONALDSON— William, 12 William, Trustees of, 11, 12 DORNOCH— Free Presbyterian Church of Scotland, 59 Magistrates of, 22, 23

<b>2</b>	DORNOCH	SUTHERLAND.	MAXWELL 1902.
F DOUGI Wil DUNLC	liam, 87		L
Eliz 9	a Esther, or Murray, Trustees of, 0	Η	
	${f E}$	HADDOCK— Annie, or Jappy, 96 HADWEN— Adele Louise, or Rougemont, 61 Charlotte Amy, or Maxwell, 61 Frederick Walter, 61 George Arthur, 61 HALIFAX AND HUDDERSFIELD UNION BANKING COMPANY,	LAWSON Alexander Brown, Trustees of, 85 LOGAN Margaret, or Johnstone, 62 LOYAL LODGES OF ODDFELLOWS (see under ODDFELLOWS)
	CHILLES— ool Board of Parish of, 37	Limited, 61 HENDERSON- Williamina or Gunn, 2, 9	MAC (see M <sup>c</sup> )
			M°
	$\mathbf{F}$	Ι	M <sup>c</sup> AULAY— Alfred Newton, 11 M <sup>c</sup> INTOSH— John, 48, 49 M <sup>c</sup> KAY—
Jan Joh	R hie, or Wilson, 77, 78, 79, 80, 81 hes, 45 n, 24 liam Sutherland, 27	INVERNESS INVESTMENT AND PERMANENT BUILDING SO- CIETY, 89	Alexander, 20, 21 Catherine, 101 Donald, 18, 34 Hector, 99, 100 James, 50, 99, 100, 101 Jesse, 45 John, 88 Joseph, 101 Paul, 24 Robert, 34 M <sup>c</sup> KENZIE— Alexander, 14, 16
	G	J	Charles Hugh, 73 David, 16 Donald, 16 Jane, or Grant, 32 John, 32 John Alexander, 73
8 Hug Tho HLCHH John HLLES Cha HLMOU Will GRANT	abeth, or Wilson, 77, 78, 79, 80, h, 4 mas, 29 MIST n Reoch, Trustees of, 102 PIE rles M <sup>c</sup> Gregor, 38 JR liam Ewing, 46];	JAMES WATSON & COMPANY, Limited, 72 JAPPY Annie, or Haddock, 96 JOHNSTONE Margaret, 62 Margaret, or Logan, 62	Kenneth Peter, 23 Margaret, 73 M°LAREN John, 93 M°LEAY George, 65 M°LEOD Donald, 13, 14, 15 John, 14 M°RAE James "Cromarty," 6 M°TAVISH Patrick Duncan, 29

Alexander, 31, 35, 70 Daniel, 31 Donald, 102 Jane, or Mackenzie, 32 John, 28 GRAY---Alexander, 68, 69 GUILD---James Lyon, 72 GUILD & COMPANY, 72 GUILD & COMPANY, 72 GUNN---Mary, or Cuthbert, 9 John, 2 Williamina, or Henderson, 2, 9 Williamina, or Munro, 92

KENNEDY— Harry Angus Alexander, 48, 49 KING— William, 32

 $\mathbf{K}$ 

MATHESON— George, 89 Margaret, or Campbell, 41 MAXWELL— Charlotte Amy, or Hadwen, 61

M

4+

v.'

ŧ١

**1902**. MITCHELL

## SUTHERLAND.

3

847 (G.) 1944 (G.)

MITCHELL-Christian Birnie, or Smith, or Clark, 50MUNRO-Anne-Annie, or Clark, 29 David, 25, 26 Elsie Bruce, or Smith, 42, 66 George, 29 James, 65 Robert, 67, 71 Williamina, or Gunn, 92 MURRAY-Alexander, 3, 4 Alexander Macleod, 50 Andrew, 19, 43 Ann, or Sutherland, 103 Donald William, 34 Eliza Esther, or Dunlop, Trustees of, 90 George, 103 George Finlay, 31 Georgina Ann, or Murray, 103 Grant, 19, 34, 43, 44 Henrietta, or Wilson, 77, 78, 79, 80, 81 Janetus, 34 Margaret, 103 Peter, 30 William, 34 MURRAY & COMPANY, 34 MURRAY & MACKAY, 50

N

-----NEILL-Frederick George, 12 John William, 12 NORTH OF SCOTLAND HERITABLE INVESTMENT COMPANY, 70

ODDFELLOWS-Loyal St. Barr's Lodge, No. 1155 of National Independent Order of, 40 OLIVER-

0

 $\mathbf{R}$ RENNIE-Agnes, or Daniel, 10 RITCHIE-Robert Lamont, 39, 40, 66 ROGART-United Free Church, 36 ROSS-Andrew, 72, 87 Charles Henry Augustus Frederick Lockhart, Sir, 60 Donald, 5 John Fraser, 67 Thomas, 15 William, 5 ROUGEMONT-Adele Louise, or Hadwen, 61 RUTHERFORD-Thomas Houstoun, 95 Thomas Houstoun, Trustees of 95, 96

S

GILBERT MASONIC LODGE, ST. DORNOCH, 39, 40 SCOTTISH METROPOLITAN LIFE ASSURANCE COMPANY, Limited, 44 SCOTTISH PROVIDENT INSTITU-TION FOR ANNUITIES AND ASSURANCES ON LIVES, 46 SINCLAIR-George, 72, 85, 87 SKINNER— Annie, or Sutherland, 27 Alexander, 27 SMITH-Christian Birnie, or Mitchell, or Clark, 50 Elsie Bruce, or Munro, 42, 66 Georgina Birnie, 50 Helen Birnie, 50 SQUAIR-Francis, 87

STAFFORD-Elizabeth, Marchioness of, 31 Granville Lev

SUTHERLAND-Andrew "Davie," 54, 57 Aun, or Murray, 103 Annie, or Skinner, 27 Donald, 2 James, "Davie," 55, 56 John, 50 SUTHERLAND-Cromartie, Duke and Earl of, 9, 17, 18, 25, 26, 35, 36, 37, 42, 47, 52, 54, 55, 58, 59, 62, 64, 72, 94 Cromartie Sutherland Leveson Gower, Duke and Earl of, 1, 90, 91 Elizabeth, Countess of (see STAF-FORD, Elizabeth, Marchioness of) George Granville, Duke and Earl of, 10, 13, 14, 15, 76, 82, 83 George Granville Sutherland Leveson Gower, Duke and Earl of, 95, 96 Gower, Duke and Earl of, 35, 56 George Granville William Sutherland Leveson Gower, Duke and Earl of, 3, 4, 6, 9, 20, 21, 25, 28, 49, 50, 68, 69, 86, 90, 97, 99, 101 George Granville William Suther-land Leveson Gower, Duke and Earl of Trustees of 1 Earl of, Trustees of, 1 SUTHERLAND-County Council of, 64

First (Sutherland Highland) Rifle Volunteer Corps, 33

U

URQUHART-Charles Henry, 28, 30

W

WATSON-Alice, or Wilson, 77, 78, 79, 80, 81 WATSON & COMPANY, Limited-James, 72 WEST COAST MISSION, 52 WILSON

Alice, 53	George Granvine Leveson Gower,	
Elisabeth—Elizabeth, 53	Marquis of, 31	Alice, or Watson, 77, 78, 79, 80, 81
Initabeth Inizabeth, ee	George Granville Sutherland Leveson	Annie, or Fraser, 77, 78, 79, 80, 81
	Gower, Marquess of, Trustees	David, 3, 6, 7, 8, 10, 14, 74, 75, 76,
	for, 1	77, 78, 79, 80, 81, 82, 83, 84
	STANDARD LIFE ASSURANCE	James, 3, 4, 6, 7, 8, 10, 13, 14, 15,
	COMPANY, 60	20, 74, 75, 76, 77, 78, 79, 80, 81,
	STANDARD PROPERTY INVEST-	82, 83, 84
	MENT COMPANY, Limited, 56,	Elizabeth, or Gibson, 77, 78, 79, 80,
	57.71	81
Р	STEVEN_	Henrietta, or Murray, 77, 78, 79, 80,
	David, 63	81
	Jane, or Arnolt, 63	Margaret, 82, 83
	STOER_	Mary, 77, 78, 79, 80, 81
PUBLIC WORKS LOAN COMMIS-	Free Presbyterian Church of Scotland	Wilfrid, 82, 83, 84
SIONERS, 33	at, 47	William, 93
01011110,00	, _,	••••••••••••••••••••

# REGISTER OF SASINES.

## INDEX OF PLACES.

## SUTHERLAND.

## 1902.

### ACHIORIGALL

Baddentaggart—Ballentaggart, 46 Balblair, 61 Ballinleich, 60 Balloan, 48, 88 Ballone, 60 Balnagown—Balngown, 46, 60 Bighouse Bay, 46 Bonar, 16 Bonar Bridge, 33, 45 Braehead, 22, 51 Bridge Street, 35, 70 Brora, 19, 34, 103 — East, 17, 19, 43, 44, 72, 85, 87 — Helmsdale, Road to, from, 41 Brora Golf Links, Road from, 85, 87

### DORNOCH

	Corrielea (see Torrielea) Corry, 89 Corrymore, 46 Croftmaidoch, 92 Culcairn, 60 Culdrain, 36 Culkein, 64
87	

D

т. т. т. н. с

A

Achiorigall—Auchorigall, 46 Achness, 46 Allan, Easter, 60 Altas, Little and Meikle, 46 Ammot, 60 Ardmore, 60 Argyle Street, 26, 65 Argyle Terrace, 25, 49 Armadale, 1, 46 Assynt, 64 Auchaguillane, 60 Auchagyll, 60 Auchintowl—Auchentowl—Auchnatowl,

#### 46 Auchnaferne, 60

В

Back Street, Dornoch, 68, 69 Badcall, 60 Badchrieve-Badichrew, 46 Cairnbeg (see Teanbeg) Caithness Road, Old, 2, 9 Cassley—Chassly, Water of, Salmon Fishing in, 46, 60 Castle Street, 35, 38, 70 Cathedral Street, 28 Charron, Water of, Fishing in, 60 Clashmore, 24 Clashmore Burn, 24 Clynelish Quarry, Road to, 34

C

Daan, Little, 60 Dalharvie-Dalkarvie (see Daltenrach) Dallas, Little and Meikle, 60 Dallinachtoun, 60 Daltenrach - Daltentach - Daltonrach, **46** Derichea-Derichae-Dericha, 46 Dog Street, 88 Dornoch-Roads and Streets with proper names (see under initial letters) Subjects in or about, 22, 23, 27, 30, 48, 94 Meikle Ferry, Road from, to, 30
 Mound, Road to, from, 42, 48, 66 Dornoch Burn, 39, 40, 48 1

2	DOUNE	SUTHERLAND.	SPINNINGDALE 1902.
Doune, 60 Downie, 60 Drumbeg, 5, 52 Drumvaich, 60 Duchally, 46 Duirness, 1, 46		I	
			O
		Inchnakirk—Inisnakirk, 46 Inchnalien — Inchnaline — Inchnavalien,	
	E	46 Inverchasseley—Inverchasley, 46, 60 Invermauld—Invernauld, 46	Old (see under respective final or proper names)
Eaglefield, 48			
East—Easter (s or pro	ee under respective final per names) , Salmon Fishing in, 60	K	Р
,			Γ
Fanagmore, 37 Feulin, Lochinva		Kenlochalshe, 60 Knockan, 20 Knockgartie, 60 Knockinnarrow, 60	Parliamentary Road, 31, 33 Pitfure, West, 53 Piticin, 60 Pitmadowie (see Piticin) Pittentrail, 36, 89 Pollsain, 46 Portgower, 41
Fothinteirooh, 66 Fre <mark>ew</mark> ater, 60	0		
	G	Lairg, 67, 71, 101 — Golspie, Road from, to, 36, 53, 67, 99 — Lower, 100 Langwell, 46, 60 Lilleshall Street, 63 Little (see under respective final or proper names) Littletown, 27 Lochinver, 32, 93	R Rarichee, Easter, 60 Reay, 37, 46, 50 Dhiadarai 26
Glenmuick, 60 Glenrossal, 46 Golspie, 3, 4, 6, 54, 55, 79, 80,	enchassley, 46, 60 7, 8, 10, 13, 14, 15, 20, 21, 56, 57, 74, 75, 76, 77, 78, 81, 82, 83, 84, 86, 97, 98	Lower (see under respective final or proper names)	Rhiandoggie, 36 Rieuachait (see Stoer) Rosehall, 46 Rossal, 46 Rosshall (see Rosehall)
Frange Road, 62		M	

H	Mackaill, 61 Main Street— — Dornoch, 38 — Golspie, 3, 4, 7, 8, 10, 13, 14, 15, 74, 75, 76, 77, 78, 79, 80, 81, 82, 83, 84, 86, 97	S Saint Gilbert's Street, 18, 38
<ul> <li>Helmsdale, 2, 9, 58</li> <li>East, 2</li> <li>Kildonan, Road to, from, 58</li> <li>Roads and Streets with proper names (see under initial letters)</li> <li>Hope Loch, 1, 46</li> <li>Hospisdale, 60</li> </ul>	Meikle (see under respective final or proper names) Melvich Bay (see Bighouse Bay) Midtown, 46 Milton, 60 Mosshill, 34 Moyblaine—Moyblairie, 60 Multovie, 60	Scoulihael, 60 Scourie, 50 Shoemaker Street, 17 Skibo, 24, 33, 45, 61 Slogack, 60 Soulack, 60 Soyell, 60 Spinningdale, 102

•

190 <b>2</b> ,	STAFFORD	SUTHERLAND.	westpoint 3
Strathfleet, Strathnaver Strathoicle, Strathy, 1, 4 Sutherland- — Bron — Kyle — Land — Part 20 36 47 66 77 87	Strathcharon, 60 53 Street, 95, 96 60 46	9, Tarbat, Easter, 60 5, Teanbeg, 46 6, Termitchell (see Tormitchell) 4, Tongue Road, 16, 29 5, Torbreck, 36	W Wallace Street, 35, 70 WestWester (see under respective final or proper names) Westpoint, 46

o the o

# **REGISTER OF SASINES.**

## SUTHERLAND.

## 1902.

1

1 (No. 1) Jan. 3. 1902. 3-4. Corroborative Deed of Restriction by Trustees for GEORGE GRANVILLE SUTHERLAND LEVESON GOWER com-monly called MARQUESS oF STAFFORD residing at Dunrobin Castle, Golspie,-disburdening, to the extent of £56,683, 18s. 9d., of the security constituted by Bond (dated 14th and 23rd Feb., and recorded in the Divisions of this Register applicable to the Counties of Sutherland and Ross and Cromarty 1st Mar. 1895) for £70,841, 1s. 3d., by Cromartie Sutherland Leveson Gower, Duke and Earl of Sutherland, to Trustees of George Granville William Sutherland Leveson Gower, Duke and Earl of Sutherland,-(I.) the lands, Fishings, Teinds and others, in the County of Sutherland, forming parts of the Earldom and Estate of SUTHER-LAND, in the Counties of Sutherland and Ross and Cromarty, being the lands, Fishings, Teinds and others particularly described in Instrument of Disentail by said Cromartie Sutherland Leveson Gower, Duke and Earl of Sutherland, recorded in this Register 8th Jun. 1900 [see Minute No. 47, 8th Jun. 1900], and (II.) the lands, Fishings, Teinds and others, in the County of Sutherland, forming parts of the Earldom and Estate of Sutherland, in the Counties of Sutherland and Ross and Cromarty, being the lands, Fishings, Teinds and others, particularly described in Instrument of Disentail by said Cromartie Sutherland Leveson Gower, Duke and Earl of Sutherland, recorded in this Register 11th Jun. 1900 [see Minute No. 50, 11th Jun. 1900], which several lands, Fishings, Teinds and others described in said two Instruments of Disentail are parts of said Earldom and Estate of Sutherland, in the Counties of Sutherland and Ross and Cromarty (formerly the Counties of Sutherland and Ross) particularly described in Deed of Entail to said George Granville William Sutherland Leveson Gower, Duke and Earl of Sutherland, recorded in the Divisions of this Register applicable to the Counties of Sutherland and Ross 5th Nov. 1878, and in which the lands and others therein particularly described are declared to be designed and known by said name of the Earldom and Estate of Sutherland,—and restrict-ing the security constituted by said Bond, so far as said first mentioned Trustees have right thereto, to the lands and others therein contained other than those by said Deed of Restriction and previously disburdened. Dated Dec. 27 and 28, 1901; with Warrant of Registration thereon, on behalf of said Cromartie Sutherland Leveson Gower, Duke and Earl of Sutherland. Presented by Wm. B. Dickie jun., Writer, Edinburgh. Lib. 30. 6.

2 (No. 1) Jan. 4. 1902. 10-11. Bond for £275, by JOHN GUNN, Royal Hotel, Tain, and Disp. in security by him, and his wife WILLIAMINA HENDERSON or GUNN-To Donald Sutherland, Proncy House, Helmsdale,—of (I.) irregularly shaped Piece of ground (870 square Yards) in EAST HELMSDALE, in Parish of Kildonan, being the subjects particularly described in Feu Ch. to said Granters, recorded in this Register 17th Aug. 1899 [see Minute No. 55, 17th Aug. 1899], and (II.) Lot of ground fronting the Old Caithness Road, at the back of the Village of Helmsdale, in Parish of Kildonan, being the subjects particularly described in Feu Ch. to Mary Gunn or Cuthbert, recorded in this Register 14th Jan. 1887 [see Minute No. 33, 14th Jan. 1887], which Lot of ground second before mentioned now belongs to said Williamina Henderson or Gunn, with Buildings, &c. on said two Lots. Dated and ratified Dec. 30, 1901; with Warrant of Registration thereon, on behalf of said Donald Sutherland. Presented by Thomas Curran, Register of Sasines.

Lib. 30. 11.

3 (No. 1) Jan. 15. 1902. 10-11. Not. Instrument, JAMES WILSON, Baker, Golspie,-of Lease (dated 12th and 14th May 1863, and recorded in this Register 4th May 1874) by George Granville William Sutherland Leveson Gower, Duke and Earl of Sutherland, to Alexander Murray -of Lot of ground measuring 22 Foot to Alexander Murray,-of Lot of ground, measuring 22 Feet in front and 110 Feet backwards, bounded on the south by MAIN STREET, forming part of the Entailed Estate and Earldom of SUTHERLAND, in Village and Parish of GOLSPIE; -- on Gen. Serv., dated 12th, and recorded in Chancery 15th Nov. 1901, of said James Wilson, as heir of his father David Wilson, Baker and Grocer, Golspie; and other Writs; with Warrant of Registration thereon, on behalf of said James Wilson. Presented by Thomas Curran, Register of Sasines. Lib. 30. 14.

(No. 2) Jan. 15. 1902. 10 - 11Assig. by JAMES WILSON, Baker, Golspie-To Hugh

Gibson, Carter there,-of the Lease in the immediately preceding Minute. Dated Jan. 11, 1902; with Warrant of Registration thereon, on behalf of said Assignee. Presented by Thomas Curran, Register of Sasines.

Lib. 30, 15.

(No. 1) Jan. 16. 1902. 10-11. Bond for £150, and Disp. in security, by WILLIAM ROSS, Merchant, Drumbeg—To Donald Ross, Slater, Academy Street, Tain,—of Lot of ground (818 square Yards) at DRUMBEG, bounded on the south west or front by the Public Road and on the south east partly by a Road leading to said subjects, with Dwelling House and Shop, &c. thereon, being part of the Earldom and Estate of SUTHERLAND, in Parish of Assynt. Dated Jan. 7, 1902; with Warrant of Registration thereon, on behalf of said Grantee. Presented by Thomas Curran, Register of Sasines.

Lib. 30, 16.

6 (No. 1) Jan. 17. 1902. 10-11. Not. Instrument, JAMES WILSON, Baker, Golspie, -of Lease (dated 18th and 26th, and recorded in this Register 31st Jan. 1883) by George Granville William Sutherland Leveson Gower, Duke and Earl of Sutherland, to James MacRae "Cromarty,"-of Lot of Building ground (3060 square Feet) bounded on the south or front by the Road leading from the Main Street of Golspie to the Free Church, in the Village of GOLSPIE, forming part of the Earldom and Estate of SUTHERLAND, in Parish of Golspie;—on Gen. Serv., dated 12th, and recorded in Chancery 15th Nov. 1901, of said James Wilson, as heir of his father David Wilson, Baker, Golspie; with Warrant of Registration thereon, on behalf of said James Wilson. Presented by Thomas Curran, Register of Sasines.

Lib. 30. 19.

7 (No. 2) Jan. 17. 1902. 10-11. Not. Instrument, JAMES WILSON, Baker, Golspie,-of (I.) Lot of Building ground (280 square Yards) bounded on the north west by the MAIN STREET of the Village of GOLSPIE and on the south west by a Public Lane leading from said Main Street to the Shore, and (II.) adjoining Piece of ground (596 square Yards) bounded on the north west by said Main Street, on the north east by a Road or Lane, on the south east by the Sea Shore and on the south west partly by the subjects first before mentioned and partly by said Public Lane leading from said Main Street to the Sea Shore, being parts of the Earldom and Estate of SUTHERLAND, in Parish of Golspie;-on Extract Decr. of Gen. Serv., dated 12th, and recorded in Chancery 15th Nov. 1901, of said James Wilson, as heir to his father David Wilson, Baker, Golspie; and another Writ; with Warrant of Registration thereon, on behalf of said James Wilson. Presented by Thomas Curran, Register of Sasines.

Lib. 30. 21.

(No. 3) Jan. 17. 1902. 10-11. Not. Instrument, JAMES WILSON, Baker, Golspie,-of Lot

recorded in this Register 14th Jan. 1887, by George Granville William Sutherland Leveson Gower, Duke and Earl of Sutherland, to Mary Gunn or Cuthbert, widow of Donald Cuthbert, Helmsdale, of Lot of ground (987 square Yards) fronting the OLD CAITHNESS ROAD, at the back of the Village of HELMSDALE, and bounded on the south and south west by said Old Caithness Road and on the west and north west partly by a Road leading from said Old Caithness Road, being part of the Earldom and Estate of SUTHERLAND, in Parish of Kildonan] by CROMARTIE, DUKE AND EARL OF SUTHERLAND, heir of entail in possession of the Earldom and Estate of Sutherland, -whereby (on the narrative, inter alia, that the extent of the Lot of ground described in said Feu Ch. is therein stated to be 987 square Yards, and it has now been discovered that the actual extent is 556 square Yards) he provides and declares that the Feu-duty hereafter payable to him and his successors as Superiors of said ground under said Feu Ch. shall be £1, 3s. 2d. per annum, and said Ch. shall be read as if 556 square Yards had appeared therein as the Area of said Lot of ground instead of 987 square Yards, and as if £1, 3s. 2d. had appeared therein as the Feu-duty instead of £2, 1s., and subject to these alterations he confirms said Feu Ch. Dated Jan. 2, 1902; with Warrant of Registration thereon, on behalf of Williamina Henderson or Gunn, wife of John Gunn, Royal Hotel, Tain. Presented by Thomas Curran, Register of Sasines.

Lib. 30, 24.

10 (No. 1) Jan. 23. 1902. 10-11. Not. Instrument, JAMES WILSON, Baker, Golspie,-of Lease (dated 4th Jan. and 15th Feb. 1854, and recorded in this Register 15th May 1877) by George Granville, Duke and Earl of Sutherland, to Agnes Rennie or Daniel and William Daniel,-of Lot of Building ground marked No. 28 on Plan, on the north side of the MAIN STREET, measuring 41 Feet in front along said Street and 110 Feet backwards, and bounded on the east by a Passage or Vennel, in the Village and Parish of GOLSPIE;—on Gen. Serv. dated 12th, and recorded in Chancery 15th Nov. 1901, of said James Wilson, as heir of his father David Wilson, Baker, Golspie; with Warrant of Registration thereon, on behalf of said James Wilson. Presented by Thomas Curran, Register of Sasines.

Lib. 30. 25.

11 (No. 1) Jan. 24. 1902. 10-11. Disp. by ALFRED NEWTON MACAULAY, Solicitor and Bank Agent, Golspie-To Trustees of the late William Donaldson, Merchant, Brora,-of Lot of Building ground (4998 square Feet) bounded on the east or front by the Parliamentary Road from Brora to Helmsdale and on the south by the Roadway from said Parliamentary Road to Brora Works, with Buildings, &c. thereon, forming part of the Earldom and Estate of SUTHERLAND, in Parish of Clyne. Dated Jan. 22, 1902; with Warrant of Registration thereon, on behalf of said Grantees. Presented by Thomas Curran, Register of Sasines.

Lib. 30. 27.

(No. 2) Jan. 24. 1902. 1210-11. Disch. by JOHN WILLIAM NEILL residing at No. 65 Holland Park Avenue, London, W.,--disburdening of Bond (dated 15th, and recorded in this Register 18th Feb. 1882) for £250, by the deceased William Donaldson, Merchant, Brora, to Frederick George Neill,-subjects and others, being the subjects and others particularly described in said Bond [wherein is described Lot of Building ground (4998 square Feet) bounded on the east or front by the Parliamentary Road from Brora to Helmsdale and on the south by the Roadway from said Parliamentary Road to Brora Works with Buildings thereon, forming part of the Earldom and Estate of SUTHERLAND, in Parish of Clyne]. Dated Nov. 12, 1901; with Warrant of Registration thereon, on behalf of Trustees of said William Donaldson. Presented by Thomas Curran, Register of Sasines. Lib 30. 29.

of ground (252 square Yards) bounded on the south east or front by the MAIN STREET, in the Village of GOLSPIE, being part of the Earldom and Estate of SUTHERLAND, in Parish of Golspie;-on Extract Decr. of Gen. Serv., dated 12th, and recorded in Chancery 15th Nov. 1901, of said James Wilson, as heir to his father David Wilson, Baker, Golspie; and another Writ; with Warrant of Registration thereon, on behalf of said James Wilson. Presented by Thomas Curran, Register of Sasines.

Lib. 30, 22.

9 (No. 4) Jan. 17. 1902. 10 - 11. Minute [written on Feu Ch., dated 7th Dec. 1886, and

(No. 1) Feb. 20. 1902. 13 10 - 11. Lease by GEORGE GRANVILLE, DUKE AND EARL OF SUTHERLAND, Proprietor and heir of entail in possession of the Estate of Sutherland - To Donald Macleod, Blacksmith, Golspie, for 64 years from Whitsunday 1856,--of Lot of Building ground, No. 46 on Plan, measuring 35 Feet in front and 110 Feet backwards, and bounded on the south or front by MAIN STREET, and on the west by a Passage, in Village and Parish of GOLSPIE. Dated Nov. 6 and 7, 1856; with Warrant of Registration thereon, on behalf of James Wilson, Baker, Golspie. Presented by Thomas Curran, Register of Sasines.

Lib. 30, 30,

14 (No. 2) Feb. 20. 1902. 10-11. Not. Instrument, JAMES WILSON, Baker, Golspie,-of the Lease in the immediately preceding Minute;-on Assig., dated 29th Dec. 1879, by John Macleod residing at Clynemilton, Brora, only son and heir of Donald MacLeod (the original Lessee), to Alexander Mackenzie, Road Contractor, Skelbo; Assig., dated 13th Nov. 1889, by him, to David Wilson, Baker and Grocer, Golspie; and Decr. of Gen. Serv., dated 12th, and recorded in Chancery 15th Nov. 1901, of said James Wilson, as heir of his father said David Wilson; with Warrant of Registration thereon, on behalf of said James Wilson. Presented by Thomas Curran, Register of Sasines.

Lib. 30, 35.

15 (No. 3) Feb. 20, 1902. 10-11. Assig. by JAMES WILSON, Baker, Golspie-To Thomas Ross, Carpenter, Golspie,—of the Lease in the two immedi-ately preceding Minutes. Dated Feb. 18, 1902; with Warrant of Registration thereon, on behalf of said Assignee. Presented by Thomas Curran, Register of Sasines.

Lib. 30. 36.

16 (No. 4) Feb. 20. 1902. 10-11. Not. Instrument, DAVID MACKENZIE, Farmer, Carnmore, Tulloch, Bonar Bridge,-of Lot of Building ground, measuring 50 Feet in front, and 108 Feet in depth from north to south, on which a Dwelling House is erected, bounded on the south by TONGUE ROAD, being the subjects secondly described in Feu Con. to which Alexander Mackenzie was a party, recorded in Particular Register of Sasines for Sutherlandshire 9th Jan. 1863, in Village of BONAR and Parish of Creech or Creich;—on Disp. mortis causa, dated 9th Jun. 1866, by deceased Alexander Mackenzie, residing at Tulloch near Bonar Bridge, to Donald Mackenzie residing at Tulloch; Extract Decr. of Gen. Serv., dated 17th, and recorded in Chaucery 19th Dec. 1901, of said David Mackenzie, as heir of his father said Donald Mackenzie; and another Writ; with Warrant of Registration thereon, on behalf of said David Mackenzie. Presented by Thomas Curran, Register of Sasines.

Lib. 30. 38.

### (No. 5) Feb. 20, 1902. 1710 - 11.

LAND—To Donald Mackay, Police Constable, Dornoch,— of Lot of ground (364 square Yards) bounded on the south or front by SAINT GILBERT STREET, being part of the Entailed Earldom and Estate of SUTHERLAND, in Royal Burgh and Parish of DORNOCH,—reserving Minerals. Dated Jan. 15, 1902; with Warrant of Registration thereon, or behalf of roid Counter Proceeding Counter of Street Stree on behalf of said Grantee. Presented by Thomas Curran, Register of Sasines.

Lib. 30. 46.

(No. 1) Mar. 4. 1902. 10-11. 19 Extract Decr. of Sp. Serv. by Sheriff-Substitute of Suther-land, &c.-Of GRANT MURRAY, Joiner and Builder, Brora, as heir of his brother Andrew Murray, Mason Contractor, Brora,-in ½ pro indiviso of Lot of ground (2921 square Yards) bounded on the south by Accommodation Road to Brora Golf Links and on the west by a Road 15 Feet wide, being part of the Earldom and Estate of SUTHERLAND, at EAST BRORA, BRORA, in Parish of Clyne. Dated 21st, and recorded in Chancery 23rd Jan. 1902; with Warrant of Registration thereon, on behalf of said Grant Murray. Presented by Thomas Curran, Register of Sasines.

Lib. 30. 52.

20 (No. 1) Mar. 7. 1902. 10-11. Assig. by JAMES WILSON, Baker, Golspie-To Alexander Mackay, Road Contractor, Golspie,-of Lease (dated 18th and 26th, and recorded in this Register 31st Jan. 1883) by George Granville William Sutherland Leveson Gower, Duke and Earl of Sutherland,—of Lot of Building ground (3060 square Feet) bounded on the south by the Road from the Main Street to the Free Church, in Village of GOLSPIE, forming part of the Earldom and Estate of SUTHERLAND, in Parish of Golspie. Dated Mar. 4, 1902; with Warrant of Registration thereon, on behalf of said Assignee. Presented by Thomas Curran, Register of Sasines.

Lib. 30. 54.

21 (No. 2) Mar. 7. 1902. 10-11. Assig. by ALEXANDER MACKAY, Road Contractor, Golspie-To Archibald Argo, Solicitor there,-of the Lease in the immediately preceding Minute. Dated Mar. 5, 1902; with Warrant of Registration thereon, on behalf of said Assignce. Presented by Thomas Curran, Register of Sasines.

Lib. 30. 55.

22 (No. 1) Mar. 8. 1902. 10-11. Writ of Cl. Con. by MAGISTRATES OF BURGH OF DORNOCH — To William Clark, West Zorra, Embro, Ontario, as heir of his grandfather James Clark, second son of John Clark, Shoemaker, Dornoch, sometime residing in Achley,—in Tenement of Houses and Garden, bounded on east by the Street leading from the north, and on north by the Braehead, in Burgh of DORNOCH. Dated Mar. 4, 1902; with Warrant of Registration thereon, on behalf of said Presented by Thomas Curran, Register

Feu Ch. by CROMARTIE, DUKE AND EARL OF SUTHER-LAND-To School Board of Parish of Clyne,-of Lot of ground (1 Acre 2 roods and  $8\frac{1}{3}$  poles) bounded on the east by the Public Road from Brora to Helmsdale, on the north by the Public Road to Clynelish Badnellan, &c., and on the south by SHOEMAKER STREET, BRORA, being part of the Entailed Earldom and Estate of SUTHERLAND, at EAST BRORA, in Parish of Clyne, --reserving Minerals. Dated Jan. 15, 1902; with Warrant of Registration thereon, ou behalf of said Grantee. Presented by Thomas Curran, Register of Sasines.

Lib. 30. 40.

(No. 6) Feb. 20. 1902. 18 10-11. Feu Ch. by CROMARTIE, DUKE AND EARL OF SUTHER-

Grantee. Sasines.

Lib. 30. 57.

(No. 2) Mar. 8. 1902. 10-11.  $\mathbf{23}$ Writ of Cl. Con. by MAGISTRATES OF BURGH OF DORNOCH — To William Clark, West Zorra, Embro, Ontario, as heir of his great-grandfather John Clark, Burgess in Dornoch,—in Tenement of House and Garden, bounded on east by Public Street leading from the north, in Burgh of DORNOCH. Dated Mar. 4, 1902; with Warrant of Registration thereon, on behalf of said Grantee. Presented by Thomas Curran, Register of Sasines. Lib 30. 58.

24 (No. 3) Mar. 8. 1902. 10-11. Disp. by PAUL M<sup>o</sup>KAY residing in Hall Street, Clydebank -To John Fraser, Carter, Clashmore,—of Piece of ground (5 Poles 7 yards) with Dwelling House, &c. thereon, bounded on the north by the Road formerly the March Road between the Estates of Sutherland and Skibo and on the south by the north bank of CLASHMORE BURN, in Village of CLASH-MORE, being part of the Estate of SKIBO, in Parish of Dornoch. Dated Feb. 28, 1902; with Warrant of Registration thereon, on behalf of said Grantee. Presented by Thomas Curran, Register of Sasines.

Lib. 30. 60.

25 (No. 1) Mar. 15. 1902. 10-11. Ren. by DAVID MUNRO, Mason, Dornoch-In favor of Cromartie, Duke and Earl of Sutherland, heir of entail in possession of the Earldom and Estate of Sutherland,—of Lease (dated 11th and 19th Jan. 1883, and recorded in this Register 9th Feb. 1898) by the late George Granville William Sutherland Leveson Gower, Duke and Earl of Sutherland,—of Lot of Building ground (4500 square Feet) in ARGYLE TERRACE of the Royal Burgh of DORNOCH, and bounded on the south or front by Argyle Terrace and on the west by the line of a Road or Street which was to have been formed to lead northwards from said Terrace, being part of said Earldom and Estate of SUTHERLAND, in Parish of Doruoch. Dated Mar. 3, 1902; with Warrant of Registration thereon, on behalf of Cromartie, Duke and Earl of Sutherland. Presented by Will. Florence, Register of Sasines.

Lib. 30. 61.

26 (No. 1) Mar. 17. 1902. 10—11. Feu Ch. by CROMARTIE, DUKE AND EARL OF SUTHER-LAND, heir of entail in possession of the Earldom and Estate of Sutherland—To David Munro, Mason, Dornoch,—of 1655 square Yards of ground, bounded on the south or front by ARGYLE STREET and on the east by the line of a new Street to be formed, in Royal Burgh of DORNOCH, being part of said Earldom and Estate of SUTHERLAND, in Parish of Dornoch,— reserving Minerals. Dated Mar. 1, 1902; with Warrant of Registration thereon, on behalf of said Grantee. Presented by Will. Florence, Register of Sasines.

Lib. 30, 62.

27 (No. 1) Mar. 24. 1902. 10-11. Disp. by ANNIE SUTHERLAND or SKINNER and her husband ALEXANDER SKINNER, Fishcurer and Vintner, Williamson Street, Pulteneytown, Wick-To William Sutherland Fraser, Merchant, Dornoch,-of Lot of Building ground measuring 39 Feet in front and 100 Feet back, and bounded on the west by a Lane, in LITTLETOWN, in Royal Burgh of DORNOCH. Dated Mar. 20, 1902; with Warrant of Registration thereon, on behalf of said Grantee. Presented by Thomas Curran, Register of Sasines.

Lib. 30, 68,

29 (No. 1) Apr. 10. 1902. 10-11. Assig. by ANNE otherwise ANNIE CLARK or MUNRO and her husband GEORGE MUNRO, Merchant and Draper, Bonar Bridge-To Patrick Duncan Mactavish and Thomas Gibson, Solicitors, Inverness, and survivor, to the extent of £40,—of Bond (dated 10th, and recorded in this Register 23rd May 1898) for £80, by said George Munro,—and also Pieces of ground, with Dwelling Houses, &c. thereon, in the Village of BONAR, viz., (I.) Piece of ground (14 Falls 27 ells 6 feet) on which a Dwelling House and other Buildings have been erected, bounded on the south by the Parliamentary Road known as the TONGUE ROAD; (II) Piece of ground (16 Falls 1 ell 7 feet) on which a Dwelling House and other Buildings have been erected, bounded on the east by the Lot of ground before mentioned and on the south by said Road; (III.) Piece of ground (16 Falls 1 ell 7 feet) on which a Dwelling House and other Buildings have been erected, bounded on the east by the Piece of ground last before mentioned and on the south by said Road; and (IV.) Piece of ground (37 Falls 10 ells 2 feet) sometime occupied as Garden ground, bounded on the north by said Road and on the south by a Wall along the north side of the Kyle of Sutherland, all in Parish of Creich. Dated Mar. 27, 1902 ; with Warrant of Rgistration thereon, on behalf of said Assignees. Presented by Alex. Smith, Register of Sasines.

Lib. 30. 71.

30 (No. 1) Apr. 14. 1902. 10-11. Disp. by CHARLES HENRY URQUHART, Bank Agent, Dornoch, with consent of and by PETER MURRAY, Carpenter there—To The Caledonian Banking Company, Limited,—of 1465 square Yards of land, bounded on front or north by Public Road from Dornoch to Meikle Ferry, in Burgh of DORNOCH. Dated Apr. 7, 1902; with Warrant of Registration thereon, on behalf of said Grantee. Presented by Thomas Curran, Register of Sasines.

Lib. 30. 75.

31 (No. 1) Apr. 26. 1902. 10-11. Assig. by DANIEL GRANT, Blacksmith, Brora-To George Finlay Murray, Carpenter, Brora,—of Lease (dated 18th Jul. and 10th Aug. 1820, and recorded in Particular Register of Sasines for Sutherlandshire, &c. 7th May 1864, and said Granter's title to which is recorded in said Register 27th May 1864) by Elizabeth, Marchioness of Stafford and Countess of Sutherland, with consent of and by her husband George Granville Leveson Gower, Marquis of Stafford, to Alexander Grant,—of Lot of Building ground (25 Falls), marked No. 1 of SUTHERLAND STREET on Plan, and bounded on the north west by the PARLIAMENTARY ROAD, on the north by Sutherland Street, and on the south by a Lane or Veunel, with Houses, &c. thereon, in the Village of BRORA and Parish of Clyne. Dated Apr. 16, 1902; with Warrant of Registration thereon, on behalf of said George Finlay Murray. Presented by Thomas Curran, Register of Sasines.

Lib. 30, 76.

32 (No. 1) Apr. 30. 1902. 10-11. Disp. by JOHN MACKENZIE, Commercial Traveller, Motherwell (whose wife Jane Grant or Mackenzie, is dead)-To William King, Agent of the Royal Bank of Scotland, Motherwell, — of Lot of ground (675 square Yards) at LOCHINVER, bounded on the west or front by the Public Road and on the south by the centre of a mutual Lane, with Buildings thereon, being part of the Earldom and Estate of SUTHERLAND, in Parish of Assynt. Dated Apr. 29, 1902; with Warrant of Registration thereon, on behalf of said Grantee. Presented by Thomas Curran, Register of Sasines.

1902.

28 (No. 1) Apr. 2. 1902. 10--11. Assig. by CHARLES HENRY URQUHART, Agent at Dornoch of Caledonian Banking Company, Limited, with consent of John Grant, Butcher, Dornoch—To Caledonian Banking Company, Limited, Inverness,—of Lease (dated 5th and 16th Sept. 1887, and recorded in this Register 23rd Jul. 1900) by George Granville William Sutherland Leveson Gower, Duke and Earl of Sutherland, to said John Grant,—of Piece of ground (255 square Yards) with ground at back, bounded on south and west by Streets, on north partly by a Passage Way and on east by CATHEDRAL STREET, being part of Earldom and Estate of SUTHERLAND, in Royal Burgh and Parish of DORNOCH. Dated Mar. 27, 1902; with Warrant of Registration thereon, on behalf of said Assignee. Presented by Thomas Curran, Register of Sasines. Lib. 30, 69.

### Lib. 30. 78.

33 (No. 1) May 1. 1902. 2-3. Bond for £300, and Disp. in security, by COMMANDING

OFFICER OF THE FIRST SUTHERLAND (THE SUTHER-LAND HIGHLAND) RIFLE VOLUNTEER CORPS-To The Secretary of The Public Works Loan Commissioners,-of Piece of Building ground, with Drill Hall, &c. thereon, at BONAR BRIDGE, being part of the Estate and Barony of SKIBO and others, in Parish of Creich, the Superior being bound to keep open the vacant space of ground between the ground disponed and the Parliamentary Road (under exception). Dated Mar. 25, 1902; with Warrant of Registration thereon, on behalf of said Grantee. Presented by J. B. Forrest, Writer, Edinburgh.

Lib. 30. 79.

11 - 12.

34

(No. 1) May 5. 1902. Bond for a Cash Credit of £200, by MURRAY AND COMPANY, Quarry Masters and Builders, Brora, and GRANT MURRAY, Joiner and Builder, DONALD WILLIAM MURRAY, Joiner, WILLIAM MURRAY, Mason, JANETUS MURRAY, Joiner, and ROBERT MACKAY, Mason, all of Brora, the individual Partners of said Firm or Company of Murray & Company, as Partners of said Company and as individuals and DONALD of said Company, and as individuals, and DONALD MACKAY, Mason and Crofter, West Clyne, Brora, and ROBERT MACKAY, Merchant, Brora, and Disp. in security by said William Murray (sometime designed Mason, Clyne, Brora), Proprietor of the subjects I after mentioned, and said Grant Murray and Donald William Murray (sometime named and designed Grant Murray jun., and Donald William Murray, Carpenter, Brora) Proprietor of the subjects II after mentioned, for their respective rights and interests—To The British Linen Company, and their Governor, Deputy Governor and Directors,—of (I.) Lot of ground (1366 square Yards) at MOSSHILL, BRORA, bounded on the west by the Road to CLYNELISH QUARRY, and on the north by the Road to the Poor Houses, with Buildings thereon, and (II.) Piece of ground (642 square Yards) bounded on the north east by a Street or Road, on the north west by a Road leading out of Gower Street to Brora Bridge and on the south west by a Road, with Buildings thereon, in the Village of Brora, being all parts of the Earldom and Estate of SUTHER-LAND, in Parish of Clyne. Dated Apr. 22, 24, 26 and 30, 1902; with Warrant of Registration thereon, on behalf of said Grantees. Presented by George A. Robertson, Writer, Edinburgh.

Lib. 30. 87.

2

35 (No. 1) May 13. 1902. 10-11. Feu Ch. by CROMARTIE, DUKE AND EARL OF SUTHER-LAND, heir of entail in possession of the Earldom and Estate of Sutherland-To Alexander Grant, Butcher, Dornoch,-of 227 square Yards of ground, bounded on west by BRIDGE STREET, on east by WALLACE STREET and on south by CASTLE STREET, in Royal Burgh of DORNOCH, being part of said Earldom and Estate of SUTHERLAND, in Parish of Dornoch,-reserving Minerals. Dated Apr. 29, 1902; with Warrant of Registration thereon, on behalf of said Grantee. Presented by Thomas Curran, Register of Sasines. Lib. 30. 96.

34 - 41

37 (No. 1) May 17. 1902. 10-11. Feu Ch. by CROMARTIE, DUKE AND EARL OF SUTHER-Feu Ch. by CROMARTIE, DUKE AND EARL OF SUTHER-LAND, heir of entail in possession of the Entailed Estate and Country of Reay—To The School Board of the Parish of Eddrachilles,—of Lot of ground (1 Rood 5 poles) at FANAG-MORE, bounded on the south by high water mark, being part of the Estate and Country of REAY, in Parish of Eddrachilles, —reserving Minerals. Dated Apr. 29, 1902; with Warrant of Registration thereon, on behalf of said School Board. Presented by Thomas Curran, Register of Sasines.

Lib. 30. 112.

38 (No. 1) May 21. 1902. 10 - 11. Bond for £350, and Disp. in security, by JOHN BELL, Saddler, Dornoch-To Charles McGregor Gillespie, Merchant, Dornoch,-of (I.) Lot of Building ground (290 square Yards) with Buildings thereon, bounded on the south west or front by CASTLE STREET and on the north east by SAINT GILBERT'S STREET, in the Royal Burgh of DORNOCH, and (II.) Piece of ground (680 square Yards) with Buildings thereon, on the south side of the Main Street of said Burgh of Dornoch, being parts of the Earldom and Estate of SUTHERLAND, in Parish of Dornoch. Dated May 13, 1902; with Warrant of Registration thereon, on behalf of said Grantee. Presented by Thomas Curran, Register of Sasines.

Lib. \$0. 118.

39 (No. 2) May 21. 1902. 10-11. Disch. by the Rev. ROBERT LAMONT RITCHIE, Minister of the Established Church of Scotland of the Parish of Creich, --disburdening, to the extent of £50, of Bond (dated 27th Jun., and recorded in this Register 4th Jul. 1898) for £200, by Trustees for the Masonic Lodge "St. Gilbert," Dornoch, No. 790, holding of the Grand Lodge of Scotland,—Piece of ground (601 square Yards) bounded on the north partly by the Public Street and partly by a Footpath, on the west partly by the Public Street and on the east by the DORNOCH BURN [with Hall, &c. thereon], in Royal Burgh of DORNOCH, being part of the Earldom and Estate of SUTHERLAND, in Parish of Dornoch. Dated May 12, 1902; with Warrant of Registration thereon, on behalf of said Trustees. Presented by Thomas Curran, Register of Sasines. Lib. 30. 123.

40 (No. 3) May 21. 1902. 10-11. Assig. by the Rev. ROBERT LAMONT RITCHIE, Minister of the Established Church of Scotland of the Parish of Creich -To Trustees of the Loyal St. Barr's Lodge, No. 1155 of the National Independent Order of Oddfellows, to the extent of £150,-of Bond in the immediately preceding Minute,-and also the subjects in said Minute. Dated May 12, 1902; with Warrant of Registration thereon, on behalf of said Assignees. Presented by Thomas Curran, Register of Sasines.

Lib. 30. 125.

13. 1902. 36 Feu Ch. by CROMARTIE, DUKE AND EARL OF SUTHER-LAND, heir of entail in possession of the Earldom and Estate of Sutherland-To Trustees for the Congregation of the United Free Church, Rogart,-of (I.) triangular Lot of ground (84 square Yards) bounded on north by a Public Roadway, at RHIANDOGGIE, (II.) 2700 square Yards of ground, with Buildings thereon, bounded on west by Public Road from Pittentrail to Sciberscross, at Culdrain, and (III.) 1690 square Yards of ground, with Buildings thereon, bounded on north by Public Road from Lairg to Golspie, at Torbreck, being parts of said Earldom and Estate of SUTHERLAND, in Parish of Rogart,—reserving Minerals. Dated Apr. 26, 1902; with Warrant of Registration thereon, on behalf of said Grantees. Presented by George Tudhope, Writer, Edin-Lib. 30. 102. burgh.

41 (No. 1) May 23, 1902. 10 - 11Not. Instrument, MARGARET MATHESON or CAMPBELL, Portgower, widow of Robert Campbell, Merchant, Portgower, in liferent, and ANNIE CAMPBELL, Portgower, daughter of said Robert Campbell, in fee,-of (I.) Piece of ground at PORTGOWER, bounded on the south east by and extending 43 Feet 6 inches along the Public Road from Brora to Helmsdale, and (II.) Lot of ground (340 square Yards) in Portgower, bounded on the south east or front by said Public Road, in Parish of Loth;-on Extract Settl. (containing a Gen. Convey.) dated 18th Mar. 1897, and with Codicil, recorded in the Sheriff Court Books of Sutherland 25th Nov. 1901, by said Robert Campbell; and other Writs; with Warrant of Registration thereon, on behalf of said Margaret Matheson or Campbell and Annie Campbell. Presented by Thomas Curran, Register of Sasines. Lib. 30. 129.

42 (No. 2) May 23. 1902. 10-11. Feu Ch. by CROMARTIE, DUKE AND EARL OF SUTHER-LAND, heir of entail in possession of the Earldom and Estate of Sutherland—To Elsie Bruce Smith or Munro, widow, Balvraid, Dornoch,-of Piece of ground (2420 square Yards) bounded on the north east by the Public Road from Dornoch to the Mound, being part of the Earldom and Estate of SUTHERLAND, in Municipal Burgh and Parish of DORNOCH,—reserving Minerals. Dated Apr. 29, 1902; with Warrant of Registration thereon, on behalf of said Grantee. Presented by Thomas Curran, Register of Sasines.

Lib. 30. 131.

(No. 1) May 24. 1902. 11-12.  $\mathbf{43}$ Disch. by Commissioner for the BRITISH LINEN COM-PANY, and their Governor, Deputy Governor and Directors, -disburdening of Cash Credit Bond (dated 27th Jan., and recorded in this Register 1st Feb. 1899) for £450, by Andrew Murray, Mason, Contractor, Builder and Quarrymaster, Brora, now deceased, and Grant Murray, Joiner and Builder, Brora, -2921 square Yards of ground, with Buildings thereon, bounded on south or front by Accommodation Road leading to Brora Golf Links and on west by a Road 15 Feet wide, at EAST BRORA, BRORA, being part of Earldom and Estate of SUTHERLAND, in Parish of Clyne. Dated May 21, 1902; with Warrant of Registration thereon, on behalf of said Grant Murray. Presented by Peter Simpson, Writer, Edinburgh.

Lib. 30. 138.

(No. 2) May 24. 1902. 11 - 1244 Bond for £450 (besides 10s. yearly for Premium of Insurance), and Disp. in security, by GRANT MURRAY, Joiner and Builder, residing at Brora—*To* 'The Scottish Metropolitan Life Assurance Company, Limited, Edinburgh, — of the subjects in the immediately preceding Minute. Dated May 10, 1902; with Warrant of Registration thereon, on behalf of said Grantee. Presented by Peter Simpson, Writer, Edinburgh.

Lib. 30 140.

(No. 1) May 28, 1902. 10 - 11. Bond for £90, and Disp. in security, by JAMES FRASER residing at Asdale, Parish of Creich—To Jesse Mackay, Tenant, Asdale aforesaid,—of Piece of Building ground at BONAR BRIDGE, with Dwelling House, &c. thereon, being part of the Estate and Barony of SKIBO and others, in Parish of Creich. Dated May 20, 1902; with Warrant of Registration thereon, on behalf of said Grantee. Presented by Thomas Curran, Register of Sasines. Lib. 30. 144.

46 (No. 1) May 29. 1902. 12-1. Bond for £100,000, and Disp. in security, by WILLIAM EWING GILMOUR of Glencassley and of Inveroykel and others, Turkey Red Dyer and Calico Printer, Alexandria, Dumbartonshire, and residing at Woodbank House, Dumbartonshire-To Scottish Provident Institution for Annuities and Assurances on Lives,—of, inter alia, (I.) (1) lands and others, both Superiority and Property or as regards parts which have been feued out by the Duke of Sutherland, and of which the Property does not belong to him, both the over-Superiority and immediate or mid-Superiority thereof, viz., parts of lands of DUIRNESS, ERIBOLL and others, bounded as follows, commencing at Sea Shore to north west of Sandwood Loch thence in a south south easterly direction to the Parish March between Durness and Eddrachilles thence in a south easterly and southerly and northerly direction to Strathmore Water and along said Water to Loch Hope thence along west side of said Loch and River Hope to the Sea and thence by the Sea to said first mentioned point, with Islands ex adverso of said last mentioned boundary, and the Foreshore and Salmon Fishings in Rivers and Waters within

said boundaries, and in the Sea and right of Angling on Loch Hope (under exception), in Parishes of Durness and Eddrachilles, and Teinds, which lands and others, as regards the Superiority thereof, or over Superiority of parts which had been feued out by said Duke were parts of Earldom and Estate of SUTHERLAND, and as regards the Property thereof and immediate or mid-Superiority of such portions as had been feued out by said Duke were parts of Estate and Country of REAY, and (2) parts of Earldom and Estate of Sutherland, viz., parts of lands of Armadale, Strathy and others, bounded as follows, commencing at a rocky point on Shore a little to westward of Bighouse Bay (otherwise called Melvich Bay) known as Geo Umha Dhu, where the old Parish march between Parishes of Farr and Reay touches the Shore, and thence in a southward, westward and northward direction to the Sea at Pollsain and thence eastward by the Sea to said first mentioned point, with the Foreshore and Salmon Fishings in Rivers and Waters within said boundaries and in the Sea, in Parish of Farr, with Teinds, which lands and others were parts of Earldom and Estate of Sutherland; (II.) lands of Duchally containing 3744 Acres, with Salmon Fishings, &c., being parts of Earldom and Estate of Suther-land, in Parish of Creich, with Teinds; (III.) (1) lands and Estate of Rosehall and others, viz., Town and Davoch of lands of ACHNESS and Mill thereof, with half of Salmon Fishing in Water of Cassley, and Towns and lands of Inchualine or Inchnalien or Inchnavalien, Rosshall or Rosehall, Inchnakirk or Inisuakirk, Badchrieve or Badichrew, Baddentaggart or Ballentaggart, Langweil and Daltenrach, sometime called Daltentach or Daltonrach or Dalharvie or Dalkarvie, being parts of said Davoch of lands of Achness, Towns and Davoch of lands of Meikle and Little Altas comprehending Towns and lands of Auchintowl or Auchtentowl or Auchnatowl, Midtown, Torrielea, sometimes called Corrielea, Inver-mauld or Invernauld, Derichea or Derichae or Dericha, Achiorigall or Auchorigill and Teanbeg sometime called Cairnbeg, with Mansion House and Offices of Rosehall, in Parish of Creich, all known by general name of Estate of Rosehall, with Teinds, (2) portions of lands of Inverchasseley, sometime belonging to Estate of Balnagown, on left side of Water of Casseley, being the lands and others described in Sasine of Sir James Matheson, recorded in General Register of Sasines 24th Feb. 1851, with right of angling for trout on north side of Kyle of Sutherland, and (3) lands and Estate of Westpoint, extending to 68 Acres, part of Estate of Rosehall, being the lands and others described in Disp. to George Denny Mackay, recorded in this Register 9th Oct. 1871 (under exceptions); (IV.) lands and Estate of Glencassley and others extending to 10,688 Acres, with right of Salmon Fishing in River Cassley described in titles as half of Salmon Fishing in Water of Cassley, being upper or northern portion of Estate of Rosehall, in Parish of Creich, with Teinds, and use of landing Pier at Invernauld; (V.) lands and Estates of Corrymore and Rossal now known by general name of Glenrossal, extending to 2508 Acres, with right of Salmon Fishing on north oc north east side of River Casseley, in Parish of Creich, with Teinds, and use of landing Pier at Invernauld or Invernauld, and right of Way by Cart and Carriage for Proprietors in lands and Estate of Glenrossal, over parts of lands of Glen Cassley. Dated May 28, 1902; with Warrant of Registration thereon, on behalf of said Scottish Provident Institution. Presented by Geo. F. Buchanan, Writer, Edinburgh. (See Ross AND CROMARTY.)

Lib. 30. 147.

(No. 1) May 31. 1902. 10-11. 47 Feu Ch. by CROMARTIE, DUKE AND EARL OF SUTHER-

LAND, heir of entail in possession of the Earldom and Estate of Sutherland-To Trustees for Congregation of Free Presbyterian Church of Scotland, Stoer,—of Piece of ground (1330 square Yards) at STOER or RIEUACHAIT, part of the Earldom and Estate of SUTHERLAND, in Parish of Assynt, -reserving Minerals. Dated Apr. 29, 1902; with Warrant of Registration thereon, on behalf of said Grantees. Presented by Thomas Curran, Register of Sasines.

Lib. 30. 180.

10—11. (No. 1) Jun. 7. 1902. 48 Bond for £550, and Disp. in security, by JOHN MCINTOSH,

sometime Mail Contractor, Dornoch, now Farmer, Embo, Parish of Dornoch-To Rev. Harry Angus Alexander Kennedy, D.Sc., Minister of United Free Church, Callander, -of (I.) 17 Acres 1 rood 6 poles of land, bounded on north east by Public Road from Mound to Town of Dornoch; (II.) 2 Roods 4 poles of land, bounded on north west by Accommodation Road between said Public Road and Burn of Dornoch, on north east by said Burn and on south west by said Public Road, all in Burgh and Parish of DORNOCH; (III.) lands or possession of Eaglefield, as extending to 76 Acres, in Parish of Dornoch, all parts of the lands of BALLOAN and others, lying near and now partly within Burgh of Dornoch and in Parish thereof; and (IV.) 407 square Yards of ground, bounded on front or north west by Back Road leading from Bridge Street to the Bishopfield Lands, in Royal Burgh of Dornoch, being part of Earldom and Estate of Sutherland, in Parish of Dornoch. Dated Jun. 5, 1902; with Warrant of Registration thereon, on behalf of said Grantee. Presented by Thomas Curran, Register of Sasines. Lib. 30. 187.

49 (No. 2) Jun. 7. 1902. 10-11. Bond for £250, and Assig. in security, by JOHN MCINTOSH, sometime Mail Gig Driver, Dornoch, now Farmer, Embo, Parish of Dornoch - To Rev. Harry Angus Alexander Kennedy, D.Sc., Minister of United Free Church, Callander, -of Lease (dated 11th and 28th May 1880, and recorded in this Register 13th Dec. 1892) by George Granville William Sutherland Leveson Gower, Duke and Earl of Sutherland, -of 5150 square Feet of Building ground in ARGYLE TERRACE of the Royal Burgh of DORNOCH, bounded on south by Road leading from Dornoch Public School to Free Church Manse (now known as Links House), being part of Earldom and Estate of SUTHERLAND, in Parish of Dornoch. Dated Jun. 5, 1902; with Warrant of Registration thereon, on behalf of said Grantee. Presented by Thomas Curran, Register of Sasines.

Lib. 30. 191.

50 (No. 1) Jun. 17. 1902. 10-11. Assig. by WILLIAMSON BOOTH, Solicitor, Aberdeen-To Christian Birnie Smith or Mitchell or Clark, wife of and residing with Rev. Alexander Clark, United Free Church Manse, Kingswells, Georgina Birnie Smith, and Helen Birnie Smith residing at 74 Don Street, Old Aberdeen, equally, - of Bond (dated 13th Jun., and recorded in this Register 26th Aug. 1890) for £100, by Alexander Macleod Murray and James Mackay, Contractors, Lairg, as Trustees for Firm of Murray & Mackay, Contractors, Lairg, and as individuals,-and also Lease (dated 18th Aug. and 8th Sept. 1885, and recorded in this Register 17th Sept. 1887) by George Granville William Sutherland Leveson Gower, Duke and Earl of Sutherland, to John Sutherland,--of 72 square Yards of ground, bounded on north by Path or Road to Scourie Village Hill, on east by Road or Path and on west by vacant Space of ground in front of Public Road through Scourie Village, with Dwelling House, &c. thereon, being part of Entailed Estate and Country of REAY, in Village of SCOURIE and Parish of Eddrachilles. Dated May 29, 1902; with Warrant of Registration thereon, on behalf of said Assignees. Presented by Thomas Curran, Register of Sasines.

52 (No. 1) Jul. 1. 1902. 10-11. Feu Ch. by CROMARTIE, DUKE AND EARL OF SUTHER-LAND, heir of entail in possession of the Earldom and Estate of Sutherland — To Trustees for the West Coast Mission, having its Office at 200 Buchanan Street, Glasgow, -of 986 square Yards of ground, at DRUMBEG, bounded on south or front by Public Road from Drumbeg to Nedd, being part of Earldom and Estate of SUTHERLAND, in Parish of Assynt, - reserving Minerals. Dated Apr. 29, 1902; with Warrant of Registration thereon, on behalf of said Grantees. Presented by Thomas Curran, Register of Sasines.

Lib. 31. 3.

53 (No. 1) Jul. 4. 1902. 10-11. Not. Instrument, ALICE OLIVER, Nurse, Hawthorn Cottage, West Pitfure, Rogart, -of 722 square Yards of ground, at WEST PITFURE, STRATHFLEET, on north east of Public Road from Lairg to Golspie, being part of Earldom and Estate of SUTHERLAND, in Parish of Rogart; -on Extract Settl., dated 2nd Dec. 1899, and recorded in Books of Council and Session 23rd Jun. 1902, by deceased Elizabeth (or Elisabeth) Oliver residing sometime at 35 Buckingham Terrace, Edinburgh, thereafter at 4 Gateside, Paisley, by which Settl. said Elizabeth Oliver wished her youngest sister said Alice Oliver to receive at her death her House Hawthorn Cottage, being the subjects before men-tioned; and another Writ; with Warrant of Registration thereon, on behalf of said Alice Oliver. Presented by Thomas Curran, Register of Sasines. Lib. 31. 9.

54 (No. 1) Jul. 5. 1902. 12-1. Feu Ch. by CROMARTIE, DUKE AND EARL oF SUTHER-LAND, heir of entail in possession of the Earldom and Estate of Sutherland-To Andrew Sutherland "Davie," Fisherman, Golspie,-of 579 square Yards of ground, bounded on front or south east by line of proposed new Street and on north east by line of proposed new Road, in Village of GOLSPIE, being part of Earldom and Estate of SUTHERLAND, in Parish of Golspie,—reserving Minerals. Dated Oct. 11, 1901; with Minute of Waiver, and Warrant of Registration on behalf of said Grantee, both written thereon. Presented by Thos. King, Writer, Edinburgh.

Lib. 31. 10.

55 (No. 2) Jul. 5. 1902. 12-1. Feu Ch. by CROMARTIE, DUKE AND EARL OF SUTHER-LAND, heir of entail in possession of the Earldom and Estate of Sutherland-To James Sutherland "Davie," Fisherman, Golspie,-of 579 square Yards of ground, bounded on front or south east by line of proposed new Street, in Village of GOLSPIE, being part of Earldom and Estate of SUTHER-LAND, in Parish of Golspie,-reserving Minerals. Dated Oct. 11, 1901; with Minute of Waiver, and Warrant of Registration on behalf of said Grantee, both written thereon. Presented by Thos. King, Writer, Edinburgh. Lib. 31. 17.

LAb. 30. 193.

51 (No. 1) Jun. 20. 1902. 10-11. Disp. by WILLIAM CLARK, West Zorra, Embro, Province of Ontario, Canada-To John James Barrow of Northfield, Dornoch,-of (I.) Tenement of House and Garden, bounded at east by Publick Street leading from the north, and (II.) Tenement of Houses and Garden, bounded at south by said I subjects, at east by Street leading from north and at north by the BRAEHEAD, in Burgh of DORNOCH. Dated Jun. 2, 1902; with Warrant of Registration thereon, on behalf of said Grantee. Presented by Thomas Curran, Register of Sasines. Lib. 30. 195.

56(No. 1) Jul. 8. 1902. 11 - 12Bond for £75, and Disp. in security, by JAMES SUTHER-LAND "DAVIE," Fisherman, Golspie—To The Standard Property Investment Company, Limited, having their registered Office in Edinburgh,—of 579 square Yards of ground, with Buildings thereon [bounded on front or south east by line of proposed new Street], in Village of GOLSPIE, being part of Earldom and Estate of SUTHERLAND, in Parish of Golspie. Dated Jul. 7, 1902; with Warrant of Registration thereon, on behalf of said Company. Presented by Thos. King, Writer, Edinburgh.

Lib. 31. 24.

on south by and extending 111 Feet 3 inches along Road through Village of Lochinver, and on north and west by Seashore, on part of which a Dwelling House, &c. have been erected, being part of Earldom and Estate of SUTHER-LAND, at FEULIN of LOCHINVER, in Parish of Assynt; --on Extract Last Will and Testament, dated 30th Mar. 1898, and registered in Sheriff Court Books of Sutherland 27th Feb. 1902, by Kenneth Peter Mackenzie, Merchant, Lochinver; and another Writ; with Warrant of Registration thereon, on behalf of said Margaret Mackenzie, John Alexander Mackenzie and Charles Hugh Mackenzie. Presented by Thomas Curran, Register of Sasines.

Lib. 31. 73.

(No. 1) Oct. 25. 1902. 10-11. 74 Disp. by JAMES WILSON, Baker, Golspie-To himself and David Wilson, Baker and Grocer there, jointly,-of (I.) 280 square Yards of ground, bounded on north west by MAIN STREET of Village of GOLSPIE, and on south west by a Public Lane from said Street to Shore, and (II.) 596 square Yards of ground, bounded on north west by said Street, on north east by a Road or Lane, on south east by the Sea Shore, and on south west partly by said I subjects and partly by said Public Lane, with Buildings on said subjects, being parts of Earldom and Estate of SUTHERLAND, in Parish of Golspie. Dated Oct. 21, 1902; with Warrant of Registration thereon, on behalf of said Grantees. Presented by Thomas Curran, Register of Sasines. Lib. 31. 74.

75 (No. 2) Oct. 25. 1902. 10-11. Disp. by JAMES WILSON, Baker, Golspie-To himself and David Wilson, Baker and Grocer there, jointly,-of 252 square Yards of ground, with Buildings thereon, bounded on south east by MAIN STREET, being part of Earldom and Estate of SUTHERLAND, in Village and Parish of GOLSPIE. Dated Oct. 21, 1902; with Warrant of Registration thereon, on behalf of said Grantees. Presented by Thomas Curran, Register of Sasines.

Lib. 31. 76.

76 (No. 3) Oct 25. 1902. 10-11. Assig. by JAMES WILSON, Baker, Golspie—To himself and David Wilson, Baker and Grocer there, jointly,—of Lease (dated 4th Jan. and 15th Feb. 1854, and recorded in this Register 15th May 1877) by George Granville, Duke and Earl of Sutherland,—of Lot of Building ground, No. 28 on Plan, bounded on south by and measuring 41 Feet in front along MAIN STREET and 110 Feet backwards, and on east by a Passage or Vennel, in Village and Parish of GOLSPIE. Dated Oct. 21, 1902; with Warrant of Registration thereon, on behalf of said Grantces. Presented by Thomas Curran, Register of Sasines.

Lib. 31. 78.

77 (No. 4) Oct. 25. 1902. 10-11.

78 (No. 5) Oct. 25. 1902. 10-11. Bond for £143, and Disp. in security, by JAMES WILSON and DAVID WILSON, Bakers and Grocers, Golspie-To Elizabeth Wilson or Gibson, wife of Alexander Gibson, Saddler, 31 Claresmont Terrace, Edinburgh,—of the subjects in the immediately preceding Minute,—under declaration as to ranking. Dated Oct. 21, 1902; with Warrant of Registration thereon, on behalf of said Grantee. Presented by Thomas Curran, Register of Sasines.

Lib. 31. 82.

79 (No. 6) Oct. 25. 1902. 10-11. Bond for £143, and Disp. in security, by JAMES WILSON and DAVID WILSON, Bakers and Grocers, Golspie-To Anuie Wilson or Fraser, wife of Oliver Fraser jun., Mason, Golspie,-of the subjects in the two immediately preceding Minutes,--under declaration as to ranking. Dated Oct. 21, 1902; with Warrant of Registration thereon, on behalf of said Grantee. Presented by Thomas Curran, Register of Sasines.

Lib. 31, 86.

80 (No. 7) Oct. 25. 1902. 10-11. Bond for £143, and Disp. in security, by JAMES WILSON and DAVID WILSON, Bakers and Grocers, Golspie-To Alice Wilson or Watson, wife of Alexander Watson jun., Painter, Golspie,-of the subjects in the three immediately preceding Minutes,-under declaration as to ranking. Dated Oct. 21, 1902; with Warrant of Registration thereon, on behalf of said Grantee. Presented by Thomas Curran, Register of Sasines.

Lib. 31. 89.

81 (No. 8) Oct. 25. 1902. 10-11. Bond for £143, and Disp. in security, by JAMES WILSON and DAVID WILSON, Bakers and Grocers, Golspie-To Mary Wilson residing there,--of the subjects in the four immediately preceding Minutes,--under declaration as to ranking. Dated Oct. 21, 1902; with Warrant of Registration thereon, on behalf of said Grantee. Presented by Thomas Curran, Register of Sasines.

Lib. 31. 93.

82 (No. 9) Oct. 25. 1902. 10-11. Bond for £143, and Assig. in security, by JAMES WILSON and DAVID WILSON, Bakers and Grocers, Golspie--To Margaret Wilson residing there,—of Lease (dated 4th Jan. and 15th Feb. 1854, and recorded in this Register 15th May 1877) by George Granville, Duke and Earl of Sutherland,—of Lot of Building ground, No. 28 on Plan, bounded on south by and measuring 41 Feet in front along MAIN STREET and 110 Feet backwards, and on east by a Passage or Vennel, in Village and Parish of GOLSPIE,—declaring that said Bond and the Bond in the immediately succeeding Minute shall rank pari passu. Dated Oct. 21, 1902; with Warrant of Registration thereon, on behalf of said Grantee. Presented by Thomas Curran, Register of Sasines.

1902.

Lib. 31. 96.

Bond for £143, and Disp. in security, by JAMES WILSON and DAVID WILSON, Bakers and Grocers, Golspie—To Henrietta Wilson or Murray, wife of David Murray, 2 St. Anne Circus, Hornsey, London, N.,—of (I.) 280 square Yards of ground, bounded on north west by MAIN STREET of Village of GOLSPIE, and on south west by a Public Lane from said Street to Shore, and (II.) 596 square Yards of ground, bounded on the north west by said Street, on north east by a Road or Lane, on south east by the Sea Shore and on the south west partly by said I subjects, and partly by said Public Lane, being parts of Earldom and Estate of SUTHERLAND, in Parish of Golspie,—declaring that said Bond and the Bonds in the four immediately succeeding Minutes shall rank pari passu. Dated Oct. 21, 1902; with Warrant of Registration thereon, on behalf of said Grantee. Presented by Thomas Curran, Register of Sasines.

Lib. 31. 79.

83 (No. 10) Oct. 25. 1902. 10-11. Bond for £67, and Assig. in security, by JAMES WILSON and DAVID WILSON, Bakers and Grocers, Golspie--To Wilfrid Wilson, Painter there,--of the Lease in the immediately preceding Minute,---under declaration as to ranking. Dated Oct. 21, 1902; with Warrant of Registration thereon, on behalf of said Grantee. Presented by Thomas Curran, Register of Sasines. Lib. 31. 98.

84 (No. 11) Oct. 25. 1902. 10-11. Bond for £75, and Disp. in security, by JAMES WILSON

and DAVID WILSON, Bakers and Grocers, Golspie-To Wilfrid Wilson, Painter there,—of 252 square Yards of ground, bounded on south east by MAIN STREET, being part of Earldom and Estate of SUTHERLAND, in Village and Parish of GOLSPIE. Dated Oct. 21, 1902; with War-rant of Registration thereon, on behalf of said Grantee. Presented by Thomas Curran Register of Surjust Presented by Thomas Curran, Register of Sasines.

Lib. 31. 100.

(No. 1) Oct. 30. 1902. 85 10-11. Bond for £3800 (besides £25 yearly for Premiums of Insur-ance), and Disp. in security, by GEORGE SINCLAIR, Hotel Keeper, sometime of the Caledonian Hotel, Inverness, now of the Station Hotel, Brora-To Trustees of deceased Alexander Brown Lawson, Farmer, Clynelish Farm, Brora,-of 4840 square Yards of ground, with Hotel, &c. thereon, bounded on south by Road to Brora Golf Links, being part of Earldom and Estate of SUTHERLAND, at EAST BRORA, in Parish of Clyne. Dated Oct. 16, 1902; with Warrant of Registration thereon, on behalf of said Grantees. Presented by Thomas Curran, Register of Sasines, Lib 31. 102.

(No. 2) Oct. 30. 1902. 10-11. 86 Disch. by Commissioner for BRITISH LINEN COMPANY AND THEIR GOVERNOR, DEPUTY GOVERNOR AND DIRECTORS-disburdening of Cash Credit Bond (dated 30th Oct., and recorded in this Register 8th Nov. 1882) for £600, by Alexander Cameron, Flesher, Golspie now dcceased, -Lease (dated 30th Jan. and 2nd Feb., and recorded in this Register 31st Mar. 1877) by George Granville William Sutherland Leveson Gower, Duke and Earl of Sutherland,-of 4350 square Feet of ground, No. 84 on Plan, on south side of MAIN STREET, being part of Estate and Earldom of SUTHERLAND, in Village and Parish of GOLSPIE. Dated Oct. 17, 1902; with Warrrant of Registration thereon, on behalf of Catherine Jane Herkis Mackie Cameron, Kirkton, Golspie. Presented by Thomas Curran, Register of Sasines.

Lib. 31. 105.

87 (No. 3) Oct. 30. 1902. 2--3. Disch. by FRANCIS SQUAIR, sometime Solicitor, Inverness, now Sheriff Substitute at Stornoway, and WILLIAM DOUGLAS, Bank Agent, Inverness, — disburdening of Bond (dated 13th Jul., and recorded in this Register 5th Aug. 1901) for £4000, by George Sinclair, Hotelkeeper, Caledonian Hotel, Inverness, to Andrew Ross,-4840 square Yards of ground, bounded on south by Road to Brora Golf Links, being part of Earldom and Estate of SUTHERLAND, at EAST BRORA, in Parish of Clyne. Dated Oct. 16 and 18, 1902; with Warrant of Registration thereon, on behalf of said George Sinclair. Presented by Wm. B. Dickie, jun. Writer, Edinburgh.

Lib. 31. 107.

### (No. 1) Nov. 3. 1902. 2 - 3. 88 Feu Ch. by Trustees of deceased ROBERT THOMAS HAMILTON BRUCE, Merchant, Glasgow-To John Mackay,

with Buildings thereon, bounded on south west by Public Road from Pittentrail to Golspie, formerly part of Farm of CORRY at PITTENTRAIL, ROGART, in Parish of Rogart. Dated Oct. 31, 1902; with Warrant of Registration thereon, on behalf of said Grantee. Presented by Thomas Curran, Register of Sasines. Lib. 31. 115.

90 (No. 1) Nov. 11. 1902. 3-4. Disch. by Mar. Con. Trustees of deceased ALEXANDER DUNLOP, Advocate, sometime residing in South Charlotte Street, Edinburgh, and ELIZA ESTHER MURRAY,disburdening of Bond (dated 25th and 26th May, and recorded in this Register 1st Jun. 1891) for £6000, by Commissioners for deceased George Granville William Sutherland Leveson Gower, Duke and Earl of Sutherland, K.G.,the EARLDOM and ESTATE of SUTHERLAND, in Counties of Sutherland and Ross, as described in Disp. and Deed of Entail, by said Duke and Earl of Sutherland, recorded in this Register (County of Sutherland) 5th Nov. 1878, and in which said lands and others are declared to be designed and known by general name of the Earldom and Estate of Sutherland. Dated Nov. 4, 6 and 7, 1902; with Warrant of Registration thereon, on behalf of Cromartie Sutherland Leveson Gower, Duke and Earl of Sutherland, K.G. Presented by Wm. B. Dickie, jun., Writer, Edinburgh. (See Ross and Cromarty.)

Lib. 31. 117.

(No. 2) Nov. 11. 1902. *Bond* for £16,000, and *Disp.* in security, by CROMARTIE SUTHERLAND LEVESON GOWER, DUKE AND EARL OF SUTHERLAND, K.G., heir of entail in possession of the Earldom and Estate of Sutherland — To John Best, Contractor, Warriston House, Edinburgh,-of the EARL-DOM and ESTATE of SUTHERLAND, in Counties of Sutherland and Ross and Cromarty (formerly in Counties of Sutherland and Ross), as described in Disp. and Deed of Entail by George Granville William Sutherland Leveson Gower, Duke and Earl of Sutherland, recorded in this Register (County of Sutherland) 5th Nov. 1878, and in which said lands and others are declared to be designed and known by said name of the Earldom and Estate of Sutherland (under exceptions),—reserving power to Feu, &c., and under declaration as to ranking. Dated Nov. 6, 1902; with Warrant of Registration thereon, on behalf of said John Best. Presented by Wm. B. Dickie jun., Writer, Edinburgh. (See Ross AND CROMARTY.)

Lib. 31. 120.

(No. 1) Nov. 12, 1902. 10-11. 92Bond for £300, and Disp. in security, by GEORGE BRIDGEFORD, Inspector of Police, Dornoch-To Williamiua Munro or Gunn, widow, residing at Rosebery Avenue, Dornoch,—of Lot of ground [1232 square Yards, being part of Earldom and Estate of SUTHERLAND], at CROFT-MAIDOCH, in Royal Burgh and Parish of DORNOCH, described in Feu Ch. to said Granter, recorded in this Register 25th Sept. 1901. Dated Nov. 8, 1902; with Warrant of Registration thereon, on behalf of said Grantee. Presented by Thomas Curran, Register of Sasines.

Postman, Dornoch,-of 29 Poles of ground, bounded on west by Roadway from DOG STREET, being part of Estate of BALLOAN, in Burgh and Parish of DORNOCH, - reserving Minerals. Dated Aug. 25 and Oct. 20 and 21, 1902; with Warrant of Registration thereon, on behalf of said Grantee. Presented by William Brown, Writer, Edinburgh.

Lib. 31, 109.

(No. 1) Nov. 5. 1902. 10-11. 89 Bond for £150, and Disp. in security, by GEORGE MATHE-SON, Kinnauld, Rogart-To Inverness Investment and Permanent Building Society,-of 555 square Yards of ground,

Lib. 31 129.

93 (No. 1) Nov. 13. 1902. 10-11. Disp. by WILLIAM WILSON, Merchant, Lochinver-To John McLaren, Culag Villa, Rutherglen, Glasgow,-of 1073 square Yards of ground, on which a House, &c. have been erected, bounded on west by Public Road from Lochinver to Culag, being part of Earldom and Estate of SUTHERLAND, in Village of LOCHINVER and Parish of Assynt. Dated Oct. 27, 1902; with Warrant of Registration thereon, on behalf of said Grantee. Presented by Thomas Curran, Register of Sasines. Lib. 31. 131.

94 (No. 1) Nov. 17. 1902. 10-11. Disp. by CROMARTIE, DUKE AND EARL OF SUTHER-LAND, K.G., heir of entail in possession of Earldom and Estate of Sutherland—To The Dornoch Light Railway Company,—of 40 Acres 2 roods 8 poles of ground occupied by said Railway Company with their line and Works, being part of Earldom and Estate of SUTHERLAND and others, in Burgh of DORNOCH and Parishes of Golspie and Dornoch, with Teinds,—reserving Minerals, &c., and under declaration. Dated Oct. 25, 1902; with Warrant of Registration thereon, on behalf of said Grantee. Presented by Thomas Curran, Register of Sasines. Lib. 31, 132.

95 (No. 1) Nov. 28. 1902. 10-11. Not. Instrument, Trustees of THOMAS HOUSTOUN RUTHERFORD, M.D., residing at Kilmote, Parish of Loth, -of Lease (dated 11th and 22nd Sept. 1848, and recorded in General Register of Sasines 8th Nov. 1860) by deceased George Granville Sutherland Leveson Gower, Duke and Earl of Sutherland,-of 2 Lots of Building ground, measuring 90 Feet in front and 118 Feet backwards, bounded on north or front side by STRATHNAVER STREET, on east by STAFFORD STREET and on west by a Lane 10 Feet wide, in Village of HELMSDALE and Parish of Kildonan;-on Gen. Trust Disp. and Settl., dated 25th Dec. 1899, and with Codicils, registered in Books of Council and Session 27th Jun. 1902, by said Thomas Houstoun Rutherford; and another Writ; with Warrant of Registration thereon, on behalf of said Trustees. Presented by Thomas Curran, Register of Sasines.

Lib. 31, 136.

96 (No. 1) Dec. 15. 1902. 10-11. Assig. by Trustees of THOMAS HOUSTOUN RUTHER-FORD, M.D., residing at Kilmote—To Annie Jappy or Haddock, widow of Gordon Haddock, sometime Coachman in Helmsdale,—of Lease (dated 11th and 22nd Sept. 1848, and recorded in General Register of Sasines 8th Nov. 1860) by deceased George Granville Sutherland Leveson Gower, Duke and Earl of Sutherland,—of 2 Lots of Building ground, measuring 90 Feet in front and 118 Feet backwards, bounded on north or front side by STRATHNAVER STREET, on east by STAFFORD STREET and on west by a Lane 10 Feet wide, in Village of HELMSDALE and Parish of Kildonan. Dated Dec. 2 and 3, 1902; with Warrant of Registration thereon, on behalf of said Assignee. Presented by Thomas Curran, Register of Sasines.

Lib. 31. 137.

97 (No. 2) Dec. 15. 1902. 10-11. Not. Instrument, CATHERINE JANE HERKIS MACKIE CAMERON, daughter of deceased Alexander Cameron, Flesher, Golspie,-of Lease (dated 30th Jan. and 2nd Feb., and recorded in this Register 31st Mar. 1877) by George Granville William Sutherland Leveson Gower, Duke and Earl of Sutherland,-of 4350 square Feet of ground, No. 84 on Plan, with Buildings thereon, bounded on north or front by MAIN STREET and on south by Road or Footpath along top of Sea Beach, being part of Estate and Earldom of SUTHERLAND, in Village and Parish of GOLSPIE;-on Will (containing Assig.), dated 30th Aug. 1901, and registered Alexander Cameron, Farmer, Kirkton, Golspie,—of 674 square Yards of ground, bounded on south east by Public Road from Golspie to the Little Ferry, being part of Earldom and Estate of SUTHERLAND, in Parish of Golspie;—on Extract Will (containing Gen. Convey.), dated 30th Aug. 1901, and registered in Books of Council and Session 6th Jun. 1902, by said late Alexander Cameron; and another Writ; with Warrant of Registration thereon, on behalf of said first mentioned Alexander Cameron, James David Cameron and Catherine Jane Herkis Mackie Cameron. Presented by Thomas Curran, Register of Sasines.

Lib. 31, 141.

99 (No. 4) Dec. 15. 1902. 10-11. Not. Instrument, HECTOR MACKAY, Sydney House, Lairg, -of Lease (dated 14th Apr. and 3rd May 1881, and recorded in this Register 27th Jan. 1882) by George Granville William Sutherland Leveson Gower, Duke and Earl of Sutherland, -of 4200 square Feet of ground, with Buildings thereon, bounded on south or front by Public Road from Lairg to Golspie, being part of Earldom and Estate of SUTHERLAND, in Parish of Lairg; -on Settl. (containing Assig.) dated 12th Mar., and recorded in Books of Council and Session 13th Aug. 1901, by James Mackay, Sydney House, Lairg; and another Writ. Dated Dec. 11, 1902; with Warrant of Registration thereon, on behalf of said Hector Mackay. Presented by Thomas Curran, Register of Sasines.

Lib. 31. 143.

100 (No. 5) Dec. 15. 1902. 10-11. Not. Instrument, HECTOR MACKAY, Sydney House, Lairg,—of the lands and others [Croft or Holding in Township of LOWER LAIRG and Parish of Lairg] described in Disp. to James Mackay, after designed, recorded in this Register 28th Sept. 1896;—on Extract Settl. (containing Disp.) dated 12th Mar., and recorded in Books of Council and Session 13th Aug. 1901, by James Mackay, Sydney House, Lairg, sometime designed Crofter, Lower Lairg, Lairg; with Warrant of Registration thereon, on behalf of said Hector Mackay. Presented by Thomas Curran, Register of Sasines. Lib. 31. 144.

101 (No. 6) Dec. 15. 1902. 10-11. Not. Instrument, JOSEPH MACKAY, Sydney House, Lairg, -of (I.) Lease (dated 12th and 21st Nov. 1888, and recorded in this Register 3rd Jan. 1889) by George Granville William Sutherland Leveson Gower, Duke and Earl of Sutherland,of 666 square Yards of ground, bounded on south by Public Road from Lairg to Rogart, and on west by Road to Lairg Public School, being part of Earldom and Estate of SUTHER-LAND, in Village and Parish of LAIRG; and (II.) Lease (dated 30th Jan. and 3rd Feb., and recorded in this Register 15th Feb. 1877) by said Duke and Earl of Sutherland,—of 4500 square Feet of ground, bounded on south or front by Public Road from Lairg to Golspie, forming part of Estate and Earldom of SUTHERLAND, in Parish of Lairg, with the Buildings on said 2 Pieces of ground,—under burden of liferent to Catherine Mackay, sister of said Joseph Mackay, of Dwelling House, &c. occupied by her, and of Baker's Shop and Bakehouse on said ground held under said Leases ;- on Settl. (containing Assig.) dated 12th Mar., and registered in Books of Council and Session 13th Aug. 1901, by James Mackay, Sydney House, Lairg; and other Writs. Dated Dec. 11, 1902; with Wärrant of Registration thereon, on behalf of said Joseph Mackay. Presented by Thomas Curran, of said over... Register of Sasines. Lib. 31, 145,

Will (containing Assig.), dated 30th Aug. 1901, and registered in Books of Council and Session 6th Jun. 1902, by said Alexander Cameron. Dated Dec. 11, 1902; with Warrant of Registration thereon, on behalf of said Catherine Jane Herkis Mackie Cameron, therein designed of Kirkton, Golspie. Presented by Thomas Curran, Register of Sasines.

Lib. 31, 139.

98 (No. 3) Dec. 15. 1902. 10-11. Not. Instrument, ALEXANDER CAMERON, Farmer, Downie, Edderton, JAMES DAVID CAMERON, Farmer, Kirkton, Golspie, and CATHERINE JANE HERKIS MACKIE CAMERON, Kirkton, Golspie, children of late

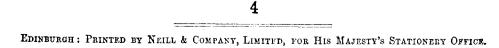
102 (No. 1) Dec. 16. 1902. 10-11. Lease by Trustees of deceased JOHN REOCH GILCHRIST of Ospisdale—To Donald Grant, Merchant, Renton, Dumbartonshire, for 99 years from Whitsunday 1896,—of 1 Rood of ground, bounded on south by a Roadway 9 Feet broad, and on west by ground belonging to said Granters now forming part of Roadway, being part of Estate of SPINNINGDALE. Dated Jan. 22, 24, 25 and 27, 1898; with Warrant of Registration thereon, on behalf of said Grantee. Presented by Thomas Curran, Register of Sasines.

Lib. 31. 148.

103 (No. 1) Dec. 26. 1902. 10--11. Not. Instrument, ANN SUTHERLAND or MURRAY residing at West End, Brora, widow of George Murray, Tailor, Brora, and his daughters MARGARET MURRAY residing at West End, Brora, and GEORGINA ANN MURRAY, wife of Grant Murray, Joiner and Builder, Brora, for their respective rights and interests as after mentioned,—of 3234 square Feet of ground, with Buildings thereon, bounded on south by Parliamentary Road through Brora and ou west by a Lane, being part of Earldom and Estate of SUTHERLAND, in Burgh of Regality of BRORA and Parish of Clyne;—on Last Will and Testament, dated 29th Aug. 1892, by said George Murray, whereby he left and bequeathed his whole heritable Property and Estate to said Ann Sutherland or Murray, for her sole use during her life and after her death to be equally divided between said Margaret Murray and Georgina Aun Murray; and another Writ; with Warrant of Registration thereon, on behalf of said Ann Sutherland or Murray, Margaret Murray and Georgina Ann Murray. Presented by Thomas Curran, Register of Sasines.

Lib. 31. 152.

-103



# REGISTER OF SASINES.

## INDEX OF PERSONS.

## SUTHERLAND.

## 1903.

ABERDEEN

DYKES

A	В	CLYNE Parish Council of, 34 School Board of Parish of, 62 COLQUHOUN William, Trustees of, 71 CONGESTED DISTRICTS (SCOT- LAND) COMMISSIONERS, 39
ABERDEEN PROPERTY INVEST- MENT BUILDING SOCIETY, 46 ANDERSON- Abuer Gallie, Tutors for, 37 Andrew, 37 Annie Mina, 37	BANNERMAN Hugh George, 21, 35, 36 John, 21, 35 BELL George, 63, 75, 76 BRUCE Katherine Ann Hamilton, or Lawrie, 30 Robert, 7 Robert Thomas Hamilton, Trustees	D
Charles Gallie, 37 Charles Gallie, Curators for, 37 Emily Jane, 37 George, 16	of, 41 BUTTERS John Alexander, Trustees of, 35	DORNOCH Magistrates, &c. of, 4, 5 DYKES

George, Trustees of 16, 37 Neil, 37 Rebecca Rose, 37 Rebecca Rose, Curators for, 37 William, Tutors for, 37

,

CALEDONIAN BANKING COM-PANY, LIMITED, 42, 55 CAMPBELL— Alexander, 63 Williamina, or Mackay, 63

 $\mathbf{C}$ 

Jean, or Struthers, Trustees of, 61

2 FARR	SUTHERLAND.	MURRAY 1903.
F FARR— Minister of Parish of, 39	Ι	M°INTOSH- John, 8, 9, 10 M°IVER- James, 44 M°KAY- Catherine, or Macrae, 13 George, 74 Hector Munro, 41 Jesse, 43 Mary, or Fraser, 60 Mary, or Fraser, Trustees of, 60 Robert, 60 Robert, Trustees of, 60
<ul> <li>PERGUSSON— Donald, 22, 46</li> <li>FLEMING— Isabella, or Rattray, 70</li> <li>FRASER— Annie, or Wilson, 40</li> <li>Elizabeth, or Paterson, 66</li> <li>James, 43, 44</li> <li>Mary, or Mackay, 60</li> </ul>	INGHAM— Alfred, Trustee of, 17	Williamina, 63 Williamina, or Campbell, 63 M°LEAN— Charles, 45 M°LEAY— George, 65, 68 M°LEOD— Annie, 18 Donald, 61
Mary, or Mackay, Trustees of, 60 Oliver, 40	K KENNEDY— Harry Angus Alexander, 8, 9 John Macdonald, 58	George, 47, 48 George, Trustee of, 47, 48 Inger Marie, or Schioler, 61 Robert Alexander, 61 M°RAE— Catherine, or Mackay, 13
G	KILTEARN- Parish Council of, 38	
ALLETLY John James, 57 ILCHRIST John Reoch, Trustees of, 2, 70, 71	•	М
ILES— Godfrey Douglas, 54 ILLESPIE— Charles MacGregor, 50		MAIN— George, 18
OLSPIE – Technical School, 29 ORDON – Alexander, 25 Ellen, 11 RANT – Alexander, 31 Donald, 2, 75, 76	LAURIE— Katherine Ann, or Hamilton Bruce, 30 LEGAL AND GENERAL LIFE ASSUR- ANCE SOCIETY, 4 LINDSAY—	MAITLAND Henry, 1 Henry, Trustees of, 1 MARY MATHESON BEQUEST, 34 MATHESON Alexander, 33 Donald, 1
Boliada, 2, 10, 10 William, 2 RAY Andrew, 26, 27, 28, 72, 73 Donald, 12	Andrew, 45 LLOYDS, incorporated under Lloyds Act, 1871, 53	George, 68 James, Sir, 47, 48 Thomas, 33 MATHESON BEQUEST— Mary, 34 MAXWELL— Charlotte Amy, or Hadwen, 49, 56 MELVILLE—
Н	MAC (see M <sup>c</sup> )	David Gordon, 24 MENNIE James, 45 MOORE William Gunn, 73, 75, 76 MUNRO
	M°	George Taylor, 14, 15 James, 65 Margaret, or Macdonald, 14 Margaret, or Macdonald Trustees of

HADWEN--Adele Louise, or Rougemont, 49 Charlotte Amy, or Maxwell, 49, 56 Frederick Walter, 17 Frederick Walter, Trustee of, 17 George Arthur, 17, 49 George Arthur, Trustees of, 49 HADWEN & SONS--John, 17 HALIFAX AND HUDDERSFIELD UNION BANKING COM-PANY, LIMITED, 17 HAMILTON BRUCE (see BRUCE) HIGHLAND RAILWAY COMPANY, 3

M°AULAY--Alfred Newton, 36 M°DONALD--George, 58 James, 6, 7 John Kennedy, 58 Margaret, or Munro, 14 Margaret, or Munro, Trustees of, 14, 15 William, 14, 15 William, Trustees of, 14

Margaret, or Macdonald, 14 Margaret, or Macdonald, Trustees of, 14, 15 Robert, 19 MURDOCH--John, 23 Johu, Trustees of, 23 MURRAY--Alistair, 51 George, 67 George Finlay, 20, 31 Helen, 64 Hugh, 64 Isabella, or Sutherland, 55 Jane, 51 John, 10

24

1903. NICOLL	SUTHERLAND.	WITHERBY
λ.	ROSS—continued Maggie Millar Mackay, 6 Peter, 13, 14, 15 Peter Murray, 59 ROUGEMONT— Adele Louise, or Hadwen, 49	
N		$\mathbf{T}$
NICOLL— George, 34 NORTHERN LIGHTHOUSES— Commissioners of, 53	S	TALLACH— Andrew, 28, 72
Р	SCHIÖLER – Inger Marie, or Macleod, 61 SINCLAIR– George, 32 STAFFORD–	U
PATERSON— Elizabeth, or Fraser, 66 James, 66 PHILLIPS— Charles James, 56	Elizabeth, Marchioness of, 20, 31 George Granville Leveson Gower, Marquis of, 20, 31 STANDARD PROPERTY INVEST- MENT COMPANY, LIMITED, 64 STEPHENS Riceardo, 52, 57 STRUTHERS Jean, or Dykes, Trustees of, 61 STUART	URQUHART Charles Henry, 42
${f R}$	Peter, 69 • SUTHERLAND— Isabella, or Murray, 55 SUTHERLAND— Cromartie, Duke and Earl of, 3, 4, 5, 11, 12, 20, 22, 24, 25, 26, 27, 29, 30, 31, 32, 39, 50, 51, 52, 54, 59, 62, 69	W
RAMSAY Alexander, 37, 38 RATTRAY Isabella, or Fleming, 70 ROSS Andrew, 62 George, 19 John, 42	Cromartie Sutherland Leveson Gower, Duke and Earl of, 23, 67, 74 Elizabeth, Countess of (see STAF- FORD, Elizabeth, Marchioness of) George Granville William Sutherland Leveson Gower, Duke and Earl of, 8, 26, 27, 45	WILSON Annie, or Fraser, 40 David, 40 James, 40 WITHERBY Arthur George, 70, 71

٦

,**,** 

•

S STATISTICS

Market Add

# REGISTER OF SASINES.

## INDEX OF PLACES.

## SUTHERLAND.

1903.

ACHANY

DUNROBIN STREET

1

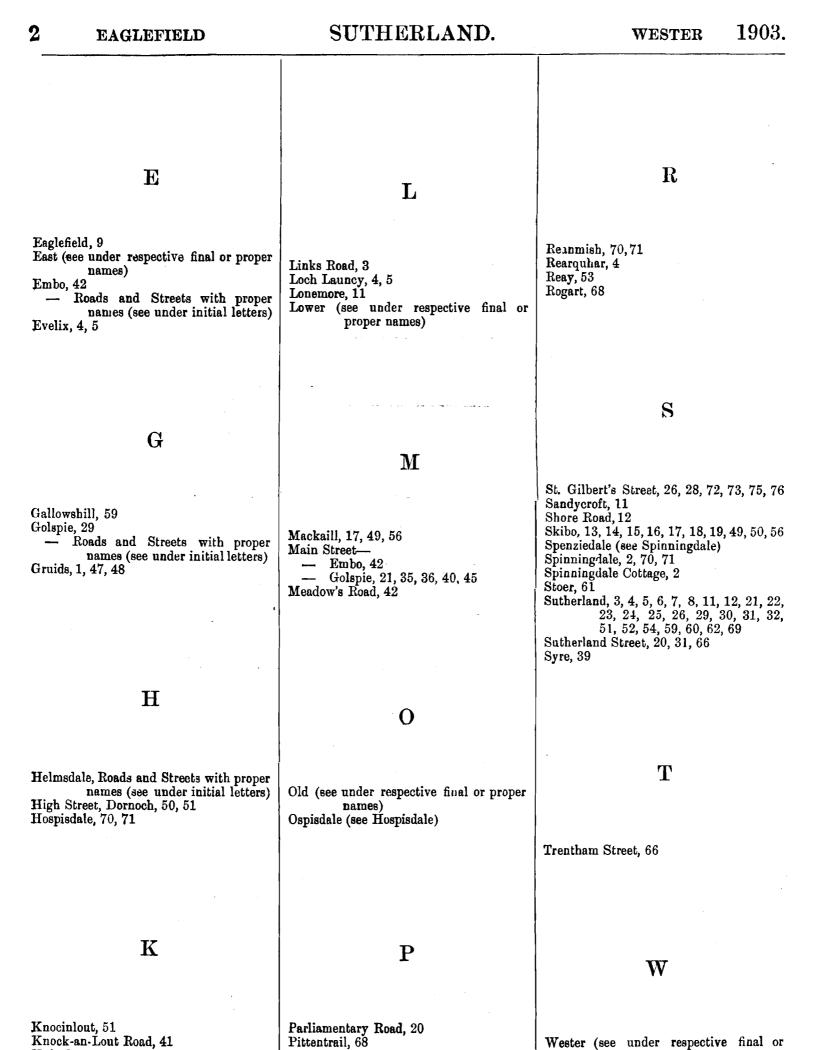
Bishopfield, 3, 6, 7, 30; Bonar Bridge, 13, 14, 15, 16, 18, 19, 33, 37, 38, 43, 44 Brora, 24, 34, 64 - East, 32, 52, 54, 57, 69 Lower, 58 \_ Roads and Streets with proper names (see under initial letters)  $\mathbf{D}$ Α Dornoch-Achany, 1 Acheillach, 67 Balbain, Road to, from, 11 Burn of, 9, 10 Evelix, Road from, to, 22, 46, 60 Mound, Road from, to, 9, 10 Ardens, 70, 71 Argyle Street, 65  $\mathbf{C}$ Argyle Terrace, 8 Roads and Streets with proper names (see under initial letters) Subjects in or about, 6, 7, 10, 30, 42, 55, 59 Drummuie, 29 Caithness Road, Old, 25 Dunrobin Street, 66 Cape Wrath, 53

Castle Street, 26, 28, 63, 72, 73, 75, 76 Clyne Old Public School, 62 Clynekirkton, Wester, 74 Corry, 68

Back Street, Dornoch, 27 Balblair, 17, 49, 56 Balloan, 9, 10, 41 Balnastrone, 70, 71 Berichen, 4

Β

ſ



Kyle Cottage, 18

٦

Pittentrail, 68 Pulrossie, 70, 71

proper names)

# REGISTER OF SASINES.

## SUTHERLAND.

## **1**903.

1 (No. 1) Jan. 2. 1903. 1-2. Not. Instrument, Trustees of deceased HENRY MAITLAND of Balmungo near Saint Andrews,—of Bond (dated 14th, and recorded in this Register 21st Sept. 1894) for £16,500, by Donald Matheson residing at 46 Harcourt Terrace, London, to Estate Trustees of Legal and General Life Assurance Society,—over, inter alia, lands and Estate of ACHANY, and lands, Estate and Barony of GRUIDS, all with lands and others in County of Ross or Cromarty, as described in Deed of Entail to said Donald Matheson, recorded in this Register 18th Feb. 1885, and in which said lands and others are declared to be designed and known by said names;—on Extract Gen. Trust Disp. and Settl., dated 22nd Jul. 1901, and with Codicils, registered in Books of Council and Session 8th Nov. 1902, by said Henry Maitland; and other Writs; with Warrant of Registration thereon, on behalf of said first mentioned Trustees. Presented by A. Blake, Writer, Edinburgh. Lib. 31, 154.

1.1.4

[The Writ in the immediately preceding Minute is engrossed at length in the 74th Book of the Division of this Register applicable to the County of Ross and Cromarty, commencing on folio 3.]

2 (No. 1) Jan. 3. 1903. 10-11. Assig. by DONALD GRANT, Merchant, Renton, Dumbartonshire—To William Grant, Merchant, residing at 2 Ardoch Gardens, Cambuslang,—of Lease (dated 22nd, 24th, 25th and 27th Jan. 1898, and recorded in this Register 16th Dec. 1902) by Trustees of deceased John Reoch Gilchrist of Ospisdale,—of 1 Rood of ground forming the Site of SPINNINGDALE COTTAGE, with Garden and ground attached, being part of Estate of SPINNINGDALE. Dated Dec. 20, 1902; with Warrant of Registration thereon, on behalf of said Assignee. Presented by Thomas Curran, Register of Sasines. and on north east by a new Road, being part of Entailed Earldom and Estate of SUTHERLAND, at BISHOPFIELD, DORNOCH, in Parish of Dornoch,—reserving Minerals. Dated Dec. 24, 1902; with Warrant of Registration thereon, on behalf of said Grantee. Presented by Thomas Curran, Register of Sasines.

Lib. 31. 156.

4 (No. 1) Jan. 21. 1903. 10-11. Feu Ch. and Grant of Servitude by CROMARTIE, DUKE AND EARL OF SUTHERLAND-To Provost, Magistrates and Councillors of Royal Burgh of Dornoch,-of (in supplement of Feu Ch. and Grant of Servitude to Clerk to Provost, Magistrates and Town Council of said Burgh, as Local Authority in said Burgh, recorded in this Register 2nd Oct. 1891), Piece of ground 140 Feet by 100 Feet (upon which to erect a Filter Bed and Reservoir), being part of Croft of Christina Grant, in Township of REARQUHAR, and being part of portion (recently disentailed) of Earldom and Estate of SUTHERLAND, with liberty of taking Water from Loch Launcy for supplementing the present Water supply to said Burgh and right of laying a Pipe for carrying Water from Loch Launcy to a point near Evelix, marked A on Plan, over lands in Townships of Rearquhar, Berichen and Evelix, all in Parish of Dornoch. Dated Jan. 1, 1903; with Warrant of Registration thereon, on behalf of said Grantee. Presented by Thomas Curran, Register of Sasines. Lib. 31. 163.

Lib. 31. 155.

1

3 (No. 1) Jan. 13. 1903. 10-11. Feu Ch. by CROMARTIE, DUKE AND EARL OF SUTHER-LAND-To Highland Railway Company, of 5 Acres of ground, bounded on south east or front by LINKS ROAD 5 (No. 2) Jan. 21. 1903. 10-11. Grant of Servitude by CROMARTIE, DUKE AND EARL OF SUTHERLAND—To Provost, Magistrates and Councillors of Royal Burgh of Dornoch,—of right of laying a Pipe for carrying Water from Loch Launcy for said Burgh, over lands from point near Evelix, marked A on Plan, to a point at Milltown of Evelix, marked B on said Plan, being part of Entailed Estate and Earldom of SUTHERLAND, in Parish of Dornoch. Dated Jan. 1, 1903; with Warrant of Registration thereon, on behalf of said Grantee. Presented by Thomas Curran, Register of Sasines. Lib. 31. 168.

6-16

(No. 1) Jan. 28. 1903. 6 10 - 11. Bond for £150, and Disp. in security, by Rev. JAMES MACDONALD, U.F. Church Minister, Shebster - To Maggie Millar Mackay Ross, Loanscorriebest,-of 2420 square Yards of ground, with Houses thereon, bounded on south east and north west by Roads, being part of Earldom and Estate of SUTHERLAND, at BISHOPFIELD, DORNOCH, in Parish of Dornoch. Dated Jan. 26, 1903; with Warrant of Registration thereon, on behalf of said Grantee. Presented by T. Crossan, Register of Sasines. Lib. 31, 172.

7 (No. 1) Jan. 29. 1903. 10-11. Bond for £200, and Disp. in security, by Rev. JAMES MACDONALD, U.F. Church Minister, Shebster-To Robert Bruce, Solicitor, Thurso,-of the subjects in the immediately preceding Minute. Dated Jan. 26, 1903; with Warrant of Registration thereon, on behalf of said Grantee. Presented by T. Crossan, Register of Sasines. Lib. 31. 175.

8 (No. 1) Feb. 4. 1903. 10-11. Disch. by Rev. HARRY ANGUS ALEXANDER KENNEDY, D.Sc., Minister of United Free Church, Callander,—disburdening of Bond (dated 5th, and recorded in this Register 7th Jun. 1902) for £250, by John M°Intosh, Farmer, Embo,-Lease (dated 11th and 28th May 1880, and recorded in this Register 13th Dec. 1892) by George Granville William Sutherland Leveson Gower, Duke and Earl of Sutherland,—of 5150 square Feet of Building ground, bounded on south by Road leading from Dornoch Public School to Free Church Manse (now known as Links House), being part of Earldom and Estate of SUTHERLAND, in ARGYLE TERRACE of Royal Burgh of DORNOCH, in Parish of Dornoch. Dated Jan. 31, 1903; with Warrant of Registration thereon, on behalf of said John McIntosh. Presented by T. Crossan, Register of Sasines. Lib. 31. 178.

10-11.

(No. 2) Feb. 4. 1903. Disch. by Rev. HARRY ANGUS ALEXANDER KENNEDY, D.Sc., Minister of United Free Church, Callander,—disburdening of Bond (dated 5th, and recorded in this Register 7th Jun. 1902) for £550, by John McIntosh, Farmer, Embo,-(I.) 17 Acres 1 rood 6 poles of land, bounded on north east by Public Road from Mound to Town of Dornoch; (II.) 2 Roods 4 poles of land, bounded on north west by Accommodation Road, on north east by Burn of Dornoch and on south west by said Public Road; (III.) lands or possessions of Eaglefield, as extending to 76 Acres, all parts of lands of BALLOAN and others; and (IV.) 407 square Yards of ground, bounded on north west by Back Road leading from Bridge Street to the Bishopfield Lands, being part of Earldom and Estate of Sutherland, all in Burgh and Parish of DORNOCH. Dated Jan. 31, 1903; with Warrant of Registration thereon, on behalf of said John MoIntosh. Presented by T. Crossan, Register of Sasines. Lib. 31, 179.

(No. 1) Feb. 13. 1903. 10 - 1111 Feu Ch. by CROMARTIE, DUKE AND EARL OF SUTHER-LAND-To Ellen Gordon residing at Jackson Villa, Dornoch, -of 752 square Yards of ground, bounded on south by Roadway from Dornoch to Balbain and on north by Burn or Ditch, being part of lands of LONEMORE and of Entailed Earldom and Estate of SUTHERLAND, at SANDYCROFT, in Royal Burgh of DORNOCH and Parish of Dornoch,reserving Minerals. Dated Jan. 29, 1903; with Warrant of Registration thereon, on behalf of said Grantee. Presented by T. Crossan, Register of Sasines. Lib. 31. 185.

(No. 2) Feb. 13. 1903. 12 10 - 11Feu Ch. by CROMARTIE, DUKE AND EARL OF SUTHER-LAND—To Donald Gray, Carpenter, Dornoch,—of 170 square Yards of ground, bounded on east by SHORE ROAD, being part of Entailed Earldom and Estate of SUTHER. LAND, in Royal Burgh of DORNOCH and Parish of Dornoch,-reserving Minerals. Dated Jan. 29, 1903; with Warrant of Registration thereon, on behalf of said Grantee. Presented by T. Crossan, Register of Sasines. Lib. 81. 191,

13 (No. 1) Feb. 14. 1903. 10-11. Disp. by PETER ROSS, Carpenter, sometime at Langwell, Strathcarron, now residing in Bonar Bridge—To Catherine Mackay or Macrae, wife of Dr. James Donald Macrae, Bonar Bridge,—of 27 Poles of ground, with Dwelling House thereon, bounded on south by Public Road from Bonar-Bridge to Creich, being part of Estate of SKIBO, at BONAR BRIDGE, in Parish of Creich. Dated Dec. 10, 1902; with Warrant of Registration thereon, on behalf of said Grantee. Presented by T. Crossan, Register of Sasines.

Lib. 31. 198.

(No. 1) Feb. 17. 1903. 10 - 11. 14 Not. Instrument, Trustees under Mutual Gen. Trust Disp. and Settl. after mentioned by WILLIAM MACDONALD of Broadstone House, Inverness, and his wife MARGARET MUNRO or MACDONALD, now deceased,— of the following Bond in which she was vest, viz., Bond (dated 1st, and recorded in this Register 3rd Mar. 1879) for £200, by Peter Ross, Carpenter, residing at Bonar Bridge, to George Taylor Munro,—over 27 Poles of ground, with Dwelling House thereon, bounded on south by Public Road from Bonar Bridge to Creich, being part of Estate of SKIBO at BONAR BRIDGE, in Parish of Creich;—on said Mutual Gen. Trust Disp. and Settl., dated 24th Dec. 1892; and other Writs; with Warrant of Registration thereon, on behalf of said Trustees. Presented by T. Crossan, Register of Sasines. Lib. 32. 3.

(No. 2) Feb. 17. 1903. 10-11. Disch. by Trustees of deceased MARGARET MUNRO or MACDONALD, wife of William Macdonald residing at Broadstone House, Inverness, with consent of said William Macdonald,-disburdening of the Bond in the immediately

(No. 3) Feb. 4. 1903. 10---11. 10 Disp. by JOHN MCINTOSH, sometime Mail Gig Driver, Dornoch now Farmer, Embo-To John Murray, Tea Planter, Nagaiswrie Tea Estate, Chulsea, Talpaipurie, India,-of (I.) 17 Acres 1 rood 6 poles of land, bounded on north east by Public Road from the Mound to Town of Dornoch, and (II.) 2 Roods 4 poles of land, bounded on north west by Accommodation Road, on north west [north east] by Burn of Dornoch and on south west by said Public Road, being all parts of lands of BALLOAN and others, in Burgh and Parish of DORNOCH. Dated Jan. 31, 1903; with Warrant of Registration thereon, on behalf of said Grantee. Presented by T. Crossan, Register of Sasines. Lib, 31. 182.

preceding Minute,-the subjects in said Minute. Dated Feb. 10, 1903; with Warrant of Registration thereon, on behalf of Peter Ross, Carpenter, Bonar Bridge. Presented by T. Crossan, Register of Sasines. Lib, 32. 6.

(No. 1) Feb. 20. 1903. 16 10 - 11Not. Instrument, Trustees of deceased GEORGE ANDER-SON, Merchant, Bonar Bridge,-of Piece of ground, being part of Estate and Barony of SKIBO and others at BONAR BRIDGE, in Parish of Creich;-on Extract Last Will and Settl. (containing Gen. Convey.), dated 22nd Jun. 1895, and

Codicils, all recorded in Books of Council and Session 26th Aug. 1901, by him; and another Writ; with Warrant of Registration thereon, on behalf of said Trustees. Presented by T. Crossan, Register of Sasines. Lib. 32. 8.

Road or Footpath along top of the Sea Beach, and on west by Lane, being part of Earldom and Estate of SUTHER-LAND, in Village and Parish of GOLSPIE. Dated Mar. 16, Sasines.

(No. 1) Feb. 24. 1903. 10-11. 17 Disp. and Assig. by Trustee of FREDERICK WALTER HADWEN of Kebroyd Triangle near Halifax, Yorkshire, and ALFRED INGHAM of Dean in Sowerby near Halifax, trading as JOHN HADWEN & SONS at Kebroyd Mills, Triangle, Silk Spinners, adjudged Bankrupts—To Halifax and Huddersfield Union Banking Company, Limited, Halifax,—of 9 Penny lands of MACKAILL, including that portion called Balblair, in Earldom of Sutherland, and small portion of lands and Barony of Skibo, to east of said lands of Mackaill and Balblair, all in Parish of Creich, with Teinds (under exception); containing Assig. of the right and interest of said Frederick Walter Hadwen, and of said Trustee, in and over the lands and Estate of BALBLAIR, under Last Will and Testament made by deceased George Arthur Hadwen of Stavely Bank, Halifax, Silk Spinner, on 13th Apr. 1894. Dated Jan. 30, 1903; with Warrant of Registration thereon, on behalf of said Grantee. Presented by T. Crossan, Register of Sasines.

Iib. 32. 10.

18 (No. 1) Mar. 6. 1903. 10-11. Disp. by GEORGE MAIN, Fishery Manager, Bonar Bridge— To Annie MacLeod, Bridgend House, Lairg,—of Piece of Building ground, with Dwelling House called "KYLE COTTAGE," &c. thereon, bounded on south by Little Burn, being part of Estate and Barony of SKIBO and others, at BONAR BRIDGE, in Parish of Creich. Dated Mar. 4, 10024 mith Worment of Baristantian thereas half 1903; with Warrant of Registration thereon, on behalf of said Grantee. Presented by T. Crossan, Register of Sasines.

Lib. 32. 14.

A . A REAL PROPERTY RANGE AND A SAME

19 (No. 1) Mar. 19. 1903. 10-11. Disp. by GEORGE ROSS, Mason Contractor, Alness-To Robert Munro, Writer, Tain,-of 30 Poles of ground, with Houses, &c. thereon, bounded on north by Road from Bonarbridge to Portnalick, on east by a small Burn and on south by Kyle of Sutherland, being part of lands and Estate of SKIBO, in Village of BONARBRIDGE. Dated Oct. 8, 1887; with Warrant of Registration thereon, on behalf of said Grantee. Presented by T. Crossan, Register of Sasiaes

LAD, 32, 16,

20 (No. 1) Mar. 20. 1903. 10-11. Ren. by GEORGE FINLAY MURRAY, Carpenter, Brora-In favour of Cromartie, Duke and Earl of Sutherland, heir of entail in possession of Estate and Earldom of Sutherland, -of Lease (dated 18th Jul. and 10th Aug. 1820, and recorded in Particular Register of Sasines for Sutherlandshire, &c. 7th May 1864) by Elizabeth, Marchioness of Stafford and Countess of Sutherland, and her husband George Granville Leveson Gower, Marquis of Stafford,—of 25 Falls of ground No. 1 of SUTHERLAND STREET in Plan, bounded on north-west by PARLIAMENTARY ROAD, on north by Sutherland Street and on south by a Lane or Vennel, in Village of BRORA and Parish of Clyne. Dated Mar. 7, 1903; with Warrant of Registration thereon, on behalf of said Cromartie, Duke and Earl of Sutherland. Presented by T. Crossan, Register of Sasines. Lib. 32. 18.

17 - 26

1903; with Warrant of Registration thereon, on behalf of said Grantee. Presented by T. Crossan, Register of Lib. 32. 19. 22 (No. 1) Apr. 3. 1903. 10-11. Feu Ch. by CROMARTIE, DUKE AND EARL OF SUTHER-

thereon, bounded on north by MAIN STREET, on south by

LAND, heir of entail in possession of Earldom and Estate of Sutherland — To Donald Fergusson, Secretary, residing at Achley, Dornoch,-of 2121 square Yards of ground, bounded on south by Public Road from Dornoch to Evelix, being part of Earldom and Estate of SUTHERLAND, at west end of Royal Burgh of DORNOCH, in Parish of Dornoch,—reserving Minerals. Dated Mar. 6, 1903; with Warrant of Registration thereon, on behalf of said Grantee. Presented by T. Crossan, Register of Sasines.

Lib. 32. 20.

(No. 2) Apr. 3, 1903. Not. Instrument, Trustees of late JOHN MURDOCH, who resided at Edinburgh Hydropathic, Craiglockhart,-of Bond (dated 27th, and recorded in this Register 29th May 1899) for £10,000, by Cromartie Sutherland Leveson Gower, Duke and Earl of Sutherland,—over the EARLDOM and ESTATE of SUTHERLAND, in Counties of Sutherland and Ross and Cromarty (formerly in Counties of Sutherland and Ross), described in Disp. and Deed of Entail by George Granville William Sutherland Leveson Gower, Duke and Earl of Sutherland, recorded in this Register 5th Nov. 1878, and in which said lands and others are declared to be designed and known by said name (under exceptions);-on Extract Gen. Trust Disp. and Settl., dated 17th Jul. 1897, and registered in Books of Council and Session 20th Dec. 1901, by said John Murdoch; and Extract Deed of Assump. and Convey., dated 13th, 19th and 21st, and registered in said Books 23rd Jun. 1902; with Warrant of Registration thereon, on behalf of said Trustees. Presented by H. Scott Newlands, Writer, Edinburgh. (See Ross and CROMARTY.)

Lib. 32, 27,

24 (No. 1) Apr. 4. 1903. 10-11. Feu Ch. by CROMARTIE, DUKE AND EARL OF SUTHER. LAND, heir of entail in possession of Earldom and Estate of Sutherland-To David Gordon Melville, Chemist, Brora,-of 822 square Yards of ground, bounded on west by Public Road and on south by Road to the Brora Railway Station, being part of Earldom and Estate of SUTHERLAND, in Village of BRORA and Parish of Clyne,—reserving Minerals. Dated Mar. 6, 1903; with Warrant of Registration thereon, on behalf of said Grantee. Presented by T. Crossan, Register of Sasines. Lib. 32. 33.

25 (No. 1) Apr. 9. 1903. 10-11. Feu Ch. by CROMARTIE, DUKE AND EARL OF SUTHER-LAND-To Alexander Gordon, Fish Merchant, Liverpool,-

### 1903.

of 666 square Yards of ground, bounded on south west by OLD CAITHNESS ROAD and on south east by a Road, being part of Entailed Earldom and Estate of SUTHER-LAND, in Village of HELMSDALE and Parish of Kildonan, -reserving Minerals. Dated Mar. 6, 1903; with Warrant of Registration thereon, on behalf of said Grantee. Presented by T. Crossan, Register of Sasines. Lib. 32. 39.

21 (No. 1) Mar. 27. 1903. 10-11. Disp. by JOHN BANNERMAN, Contractor, Golspie-To Hugh George Bannerman, Draper, Golspie,-of 1 pro indiviso of 4250 square Feet of ground, with Buildings

26 (No. 1) Apr. 13. 1903. 10-11. Feu Ch. by CROMARTIE, DUKE AND EARL OF SUTHER-LAND-To Andrew Gray, Carpenter, Castle Street, Dornoch,

-of the following subjects (contained in Lease, dated 27th Aug. and 6th Sept. 1869, and recorded in this Register 11th Sept. 1902, by George Granville William Sutherland Leveson Gower, Duke and Earl of Sutherland and which has been renounced), viz., 387 square Yards of ground, bounded on south by CASTLE STREET and on north by ST. GILBERT'S STREET, being part of Entailed Earldom and Estate of SUTHERLAND, in Royal Burgh and Parish of DORNOCH, —reserving Minerals. Dated Mar. 10, 1903; with Warrant of Registration thereon, on behalf of said Grantee. Presented by Alex. Smith, Register of Sasines.

Lib. 32. 46.

27 (No. 1) Apr. 15. 1903. 10-11. *Ren.* by ANDREW GRAY, Carpenter, Castle Street, Dornoch — In favor of Cromartie, Duke and Earl of Sutherland, heir in this Register 11th Sept. 1902) by deceased George Granville William Sutherland Leveson Gower, Duke and Earl of Sutherland,—of Lot of Building ground measuring 48 Feet in front and 72 Feet backwards, bounded on south by Public Road from Dornoch to Receiving House, and on north by BACK STREET, in Royal Burgh and Parish of DORNOCH. Dated Mar. 7, 1903; with Warrant of Registration thereon, on behalf of said Cromartie, Duke and Earl of Sutherland. Presented by Alex. Smith, Register of Sasines. Lib, 32. 51.

28 (No. 1) May 8. 1903. 10-11. Disp. by ANDREW GRAY, Carpenter, Castle Street, Dornoch-To Andrew Tallach, Merchant, Dornoch,-of 387 square Yards of ground, bounded on south by CASTLE STREET and on north by ST. GILBERT'S STREET, being part of Earldom and Estate of SUTHERLAND, in Royal Burgh and Parish of DORNOCH. Dated Apr. 14, 1903; with Warrant of Registration thereon, on behalf of said Grantee. Presented by T. Crossan, Register of Sasines.

Lib. 32. 52.

29 (No. 1) May 9. 1903. 12-1. Feu Ch. by CROMARTIE, DUKE AND EARL OF SUTHER-LAND-To Trustees for purposes to be specified in Deed of Constitution of Technical School, Golspie,-of 5 Acres of ground, bounded on south by Public Road from Golspie to the Mound, being part of Entailed Earldom and Estate of SUTHERLAND, at DRUMMUIE, GOLSPIE, in Parish of Golspie,-reserving Minerals. Dated Mar. 12, 1903; with Warrant of Registration thereon, on behalf of Trustees for purposes foresaid. Presented by Gcorge Tudhope, Writer, Edinburgh.

Lib. 32. 54.

(No. 1) May 13. 1903. 10 - 11. Feu Ch. by CROMARTIE, DUKE AND EARL OF SUTHER-LAND — To Katherine Ann Laurie or Hamilton-Bruce residing in Dornoch,-of 1 Acre of ground, bounded on south and south east by a new Road, being part of Entailed Earldom and Estate of SUTHERLAND, at BISHOPFIELD, DORNOCH, in Parish of Dornoch,—reserving Minerals. Dated Mar. 6, 1903; with Warrant of Registration thereon, on behalf of said Grantee. Presented by Alex. Smith, Register of Sasines. Lib. 32. 61.

husband George Granville Leveson Gower, Marquis of Stafford, to Alexander Grant, dated 18th Jul. and 10th Aug. 1820, and recorded in Particular Register of Sasines for Sutherlandshire, &c. 7th May 1864, and which Lease said George Finlay Murray has renounced, viz., 1269 square Yards of ground, bounded on north west by Public Road from Golspie to Helmsdale, and on south west, south east and north east by Public Roads, being part of Entailed Earldom and Estate of SUTHERLAND, in Village of BRORA, and Parish of Clyne,—reserving Minerals. Dated Mar. 6, 1903; with Warrant of Registration thereon, on behalf of said George Finlay Murray. Presented by Alex. Smith, Register of Sasines.

Lib. 32, 67,

32 (No. 3) May 13. 1903. 10-11. Feu Ch. by CROMARTIE, DUKE AND EARL OF SUTHER-LAND-To George Sinclair, Station Hotel, Brora,-of 2106 square Yards of ground, bounded on south west partly by Accommodation Road, being part of Entailed Earldom and Estate of SUTHERLAND, at EAST BRORA, in Parish of Clyne,-reserving Minerals. Dated Mar. 10, 1903; with Warrant of Registration thereon, on behalf of said Grantee. Presented by Alex. Smith, Register of Sasines.

Lib. 32, 72.

33 (No. 1) May 15. 1903. 10-11. Extract Decr. of Sp. Serv. by Sheriff-Substitute of Suther-land, &c.-Of THOMAS MATHESON, Carpenter, Bonar Bridge, as heir of his father Alexander Matheson, Carpenter there,—in Piece of ground, with Dwelling House, &c. thereon, bounded on south by a Passage 10 Feet wide, being part of Estate and Barony of SKIBO and others, at BONAR-BRIDGE, in Parish of Creich. Dated 24th, and recorded in Chancery 26th Mar. 1903; with Warrant of Registration thereon, on behalf of said Thomas Matheson. Presented by T. Crossan, Register of Sasines.

Lib. 32. 78.

34 (No. 1) May 16. 1903. 10-11. Disch. by PARISH COUNCIL OF PARISH OF CLYNE, as Trustees of MARY MATHESON BEQUEST,—disburden-ing of Bond (dated 15th, and recorded in this Register 17th Aug. 1898) for £200, by George Nicoll, M.B., Brora,—736 square Yards of ground, bounded on east by Public Road from Brora to Helmsdale, being part of Earldom and Estate of SUTHERLAND, in Village of BRORA, in Parish of Clyne. Dated May 1, 1903; with Warrant of Registration thereon, on behalf of said George Nicoll. Presented by T. Crossan, Register of Sasines. Lib. 32, 80.

35 (No. 1) May 18. 1903. 10-11. Disch. by Trustees of late JOHN ALEXANDER BUTTERS, Hotelkeeper, Lairg,-disburdening of Bond (dated 1st, and recorded in this Register 5th Dec. 1899) for £500, by John Bannerman, Contractor, Golspie, and Hugh George Bannerman, Draper, Golspie,-the subjects described in said Bond [wherein are described 4250 square Feet of ground, bounded on north

### 190

of G by F SUT 1903 Gran

37 Disp. Merc Jane Andr Charl residi Gallie his cl also r Game being BON. 1903 said C

**3**8 BondRAM To F imme Dated on beł of Sas

39

Agree: SUTH Estate (First LANI Conge agreei Parish tioned, with a (2) tha lands, lands SYRE first pa Jun. 1 said s Parish May 9, Conge tration behalf of Sasi

1903.

by MAIN STREET of GOLSPIE, being part of Earldom and Estate of SUTHERLAND, in Parish of Golspie]. Dated May 7 and 14, 1903; with Warrant of Registration thereon, on behalf of said Hugh George Bannerman. Presented by T. Crossan, Register of Sasines. Lib. 32. 82.

31 (No. 2) May 13. 1903. 10-11. Feu Ch. by CROMARTIE, DUKE AND EARL OF SUTHER-LAND-To George Finlay Murray, Carpenter, Brora,-of the subjects after mentioned, being Lot No. 1 of SUTHER-LAND STREET on Plan, and described in Lease by Elizabeth, Marchioness of Stafford and Countess of Sutherland, and her

(No. 2) May 18. 1908. 10 - 11. 36 Bond for £500, and Disp. in security, by HUGH GEORGE BANNERMAN, Draper, Golspie-To Alfred Newton Mac-Aulay, Solicitor, Golspie,-of 4250 square Feet of ground, with Buildings thereon, bounded on north by MAIN STREET

40 Disch. OLIVI Bond ( 1902) and G bounde GOLS Street bounde Road o west p being

of GOLSPIE, on south by Road or Footpath and on west by Private Lane, being part of Earldom and Estate of SUTHERLAND, in Parish of Golspie. Dated May 15, 1903; with Warrant of Registration thereon, on behalf of said Grantee. Presented by T. Crossan, Register of Sasines.

Lib. 32, 83.

37 (No. 1) May 26. 1903. 10-11. Disp. by Trustees of deceased GEORGE ANDERSON, Merchant, Bonar Bridge, with consent of his widow Emily Jane Anderson residing at Bonar Bridge, and his children Andrew Anderson, Annie Mina Anderson, Neil Anderson, Charles Gallie Anderson and Rebecca Rose Anderson, all residing at Bonar Bridge, and Curators for said Charles Gallie Anderson and Rebecca Rose Anderson, and Tutors for his children Abner Gallie Anderson and William Anderson, also residing at Bonar Bridge—To Alexander Ramsay, retired Gamekeeper, residing at Bonar Bridge,—of Piece of ground, being part of Estate and Barony of SKIBO and others at BONAR BRIDGE, in Parish of Creich. Dated May 14 and 15, 1903; with Warrant of Registration thereon, on behalf of said Grantee. Presented by T. Crossan, Register of Sasines.

Lib. 32. 85.-

38 (No. 2) May 26. 1903. 10-11. Bond for £250, and Disp. in security, by ALEXANDER RAMSAY, retired Gamekeeper, residing at Bonar Bridge-To Parish Council of Kiltearn,—of the subjects in the immediately preceding Minute, with Buildings thereon. Dated May 22, 1903; with Warrant of Registration thereon, on behalf of said Grantee. Presented by T. Crossan, Register of Sasines. Lib 32, 88,

(No. 1) May 30. 1903. 10 - 11. 39 Agreement between CROMARTIE, DUKE AND EARL OF SUTHERLAND, heir of entail in possession of Earldom and Estate of Sutherland and of Estate and Country of Reay, (First Party), and CONGESTED DISTRICTS (SCOT-LAND) COMMISSIONERS, as Trustees for purposes of Congested Districts (Scotland) Act 1897, (Second Party),agreeing (1) that the proportion of stipend to Minister of Parish of Farr, payable in respect of the lands after mentioned, in Parish of Farr, shall be £12, 12s. 1d. per annum, with any augmentation which may hereafter be imposed, and (2) that the proportion of Land Tax payable in respect of said lands, in Parish of Farr, shall be £1, 2. 11d. per annum, viz., lands [12,116 Acres forming northern portion of Farm of SYRE], in Parishes of Farr and Tongue, in Disp. by said first party, to said second party, recorded in this Register 20th Jun. 1901,-declaring that no stipend shall be payable by said second party in respect of small portion of land in Parish of Tongue, included in said Disp. Dated Mar. 30 and May 9, 1903; with Copy Excerpt from Minutes of Meeting of Congested Districts Board annexed; with Warrant of Registration thereon, for preservation as well as for publication, on behalf of said first party. Presented by T. Crossan, R<sup>2</sup>gister of Sasines. Lib. 32. 91,

40 (No. 1) Jun. 10. 1903. 10-11. Disch. by ANNIE WILSON or FRASER and her husband OLIVER FRASER jun., Mason, Golspie.—disburdening of Parish of Golspie. Dated Jun. 6, 1903; with Warrant of Registration thereon, on behalf of said James Wilson and David Wilson. Presented by T. Crossan, Register of Sasines. Lib. 32, 93.

41 (No. 1) Jun. 29. 1903. 10-11. Feu Ch. by Trustees of deceased ROBERT THOMAS HAMILTON BRUCE, Merchant, Glasgow, who resided formerly at 2 Lennox Street, Edinburgh, and latterly at Grange, Dornoch—To Hector Munro Mackay, Solicitor, Town Clerk of Dornoch,—of 93<sup>‡</sup> square Poles of ground, bounded on south by KNOCK-AN-LOUT ROAD and on north by a new Road or Street, being part of Estate of BALLOAN, in Burgh and Parish of DORNOCH,—reserving Minerals. Dated Jun. 5, 6 and 12, 1903; with Warrant of Registration thereon, on behalf of said Grantee. Presented by T. Crossan, Register of Sasines. Lib. 32, 95.

42 (No. 1) Jul. 3. 1903. 10-11. Disp. by CHARLES HENRY URQUHART, Banker, Dornoch, with consent of and by JOHN ROSS, Merchant, Dornoch--To Caledonian Banking Company, Limited, Inverness,-of (I.) 1892 square Yards of ground, bounded on north by Meadow's Road and on east and south by back Road to Lonemore Links, being part of Earldom and Estate of SUTHERLAND, in Royal Burgh and Parish of DORNOCH, and (II.) (1) 742 square Yards of ground, bounded on north west by Cart Track from Embo to Dornoch, near Village of Embo, and (2) 375 square Yards of ground, bounded on south by the Main Street, on west by Road from Embo to Coul and on east by a Lane, in Village of Embo. Dated Jun. 29, 1903; with Warrant of Registration thereon, on behalf of said Grantee. Presented by T. Crossan, Register of Sasines. Lib. 32, 101.

43 (No. 1) Jul. 7. 1903. 10-11. Disch. by JESSE MACKAY, Tenant, Asdale, --disburdening of Bond (dated 20th, and recorded in this Register 28th May 1902) for £90, by James Fraser residing sometime at Asdale, now at 39 Davis Avenue, Toronto, --Piece of ground, with Dwelling House, &c. thereon, being part of Estate and Barony of SKIBO and others, at BONAR BRIDGE, in Parish of Creich. Dated Jul. 2, 1903; with Warrant of Registration thereon, on behalf of said James Fraser. Presented by T. Crossan, Register of Sasines.

Lib. 32, 104.

44 (No. 2) Jul. 7. 1903. 10-11. *Disp.* by JAMES FRASER residing sometime at Asdale, now at 39 Davis Avenue, Toronto-*To* James Maciver, Mason, Bonar Bridge,-of the subjects in the immediately preceding Minute. Dated Jun. 8, 1903; with Warrant of Registration thereon, on behalf of said Grantee. Presented by T. Crossan, Register of Sasines. Lib. 32. 105.

45 (No. 1) Jul. 10. 1903. 10-11. Disch. by CHARLES MACLEAN, Draper, Golspie, and ANDREW LINDSAY, Ironmonger there,—disburdening of Bond (dated 8th, and recorded in this Register 13th Dec. 1892) for £250, by James Mennie, Chemist, Golspie,— Lease (dated 9th and 15th Mar. 1866, and recorded in this Register 28th May 1875) by George Granville William Sutherland Leveson Gower, Duke and Earl of Sutherland, of 2 Lots of ground, No. 88 on Plan, bounded on north by and measuring 80 Feet along MAIN STREET, on west and east by Passages and on south by Sea Beach, being part of Estate and Earldom of SUTHERLAND, in Village and Parish of GOLSPIE. Dated Jul. 8, 1903; with Warrant of Registration thereon, on behalf of said James Mennie. Presented by T. Crossan, Register of Sasines. Lib. 32. 107.

Bond (dated 21st, and recorded in this Register 25th Oct. 1902) for £143, by James Wilson and David Wilson, Bakers and Grocers, Golspie,—(I.) 280 square Yards of ground, bounded on north west by MAIN STREET of Village of GOLSPIE and on south west by a Public Lane from said Street to Shore, and (II.) 596 square Yards of ground, bounded on north west by said Street, on north east by a Road or Lane, on south east by the Sea Shore and on south west partly by said I subjects, and partly by said Public Lane, being parts of Earldom and Estate of SUTHERLAND, in

46 (No. 1) Jul. 11. 1903. 10-11. Bond for £400, and Disp. in security, by DONALD FERGUSSON, Secretary, residing at Achley, Dornoch-To Aberdeen Property Investment Building Society,-of 2121 square Yards of ground, with Dwelling House, &c. thereon, bounded on south by Public Road from Dornoch to Evelix, being part of Earldom and Estate of SUTHERLAND, at west end of Burgh of DORNOCH, in Parish of Dornoch. Dated Jul. 9, 1903; with Warrant of Registration thereon, on behalf of said Grantee. Presented by T Crossan, Register of Sasines. Lib, 32. 108.

47 (No. 1) Jul. 23. 1903. 10-11. Lease by Sir JAMES MATHESON, Bart. of Achany and Gruids-To George Macleod, Blacksmith, Gruids, for 99 years from Whitsunday 1868,—of Lot of ground, measuring 150 Feet in length and 150 Feet backwards, whereon a Dwelling House and Smithy are built, bounded on east by Public Road to Old Ferry of Lairg, being part of Estate and Barony of GRUIDS near to Bridge on River Shin and said Old Ferry, in Parish of Lairg. Dated May 3, 1869; with Warrant of Registration thereon, on behalf of Trustee of said George McLeod, sometime Blacksmith, Gruids, afterwards Ironmonger, Bridgend, Lairg, deceased. Presented by Thomas Curran, Register of Sasines. Lib. 32. 111.

\* 48 (No. 2) Jul. 23, 1903. 10 - 11Not. Instrument, Trustee of deceased GEORGE MCLEOD, Ironmonger, Bridgend, Lairg,-of the Lease in the immedi-ately preceding Minute;-on Gen. Trust Disp. and Settl., dated 20th Dec. 1889, and Codicil, by said George McLeod; with Warrant of Registration thereon, on behalf of said Trustee. Presented by Thomas Curran, Register of Sasines.

Lib. 32, 114,

49 (No. 1) Jul. 30. 1903. 10-11. Not. Instrument, Executors and Trustees of GEORGE ARTHUR HADWEN of Staveley Bank, Halifax, Silk Spinner, and CHARLOTTE AMY MAXWELL or HADWEN residing at Tredinnock, Stirling, now his widow, for their rights and interests as after mentioned, of, inter alia, 9 Penny lands of MACKAILL, including portion called Balblair, in Earldom of Sutherland, and small portion of lands and Barony of Skibo, to east of said lands of Mackaill and Balblair, all in Parish of Creich, with Teinds (under exception);-on Probate, dated 24th Jul. 1894, of Will of said George Arthur Hadwen, having Copy of his Last Will and Testament, dated 13th Apr. 1894, annexed, containing Disp. to said Trustees and Executors, of, inter alia, said lands and others upon trust to permit his said wife to have the use and enjoyment of same during her life, and after her death, in trust for his brother as therein mentioned, by which Last Will and Testament said Charlotte Amy Maxwell or Hadwen will become entitled on the death of Adele Louise Rougemont or Hadwen to the liferent use of said lands and others; and other Writs; with Warrant of Registration thereon, on behalf of said Executors and Trustees and said Charlotte Amy Maxwell or Hadwen. Presented by Thomas Curran, Register of Sasines. (See Ross and Cromarty.)

Lib. 32. 115.

51 (No. 1) Aug. 8. 1903. 10-11. Feu Ch. by CROMARTIE, DUKE AND EARL OF SUTHER-LAND-To Jane Murray, widow, and her son Alistair Murray, both of Hillside Cottage, Dornoch,-of 1098 square Yards of ground, bounded on front by HIGH STREET and on north by Road or Knocinlout, being part of Earldom and Estate of SUTHERLAND, in Royal Burgh and Parish of DORNOCH,—reserving Minerals. Dated Jul. 4, 1903; with Warrant of Registration thereon, on behalf of said Grantees. Presented by Thomas Curran, Register of Sasines.

Lib. 32. 127.

52 (No. 1) Aug. 12. 1903. 11-12. Feu Ch. by CROMARTIE, DUKE AND EARL OF SUTHER-LAND-To Dr. Riccardo Stephens, Brora,-of 3039 square Yards of ground, bounded on south west by an Accommodation Road to Brora Golf Links and on north west by an Accommodation Road, being part of Entailed Earldom and Estate of SUTHERLAND, at EAST BRORA, in Parish of Clyne,-reserving Minerals. Dated Jul. 24, 1903; with Warrant of Registration thereon, on behalf of said Grantee. Presented by K. B. Saunders, Writer, Edinburgh.

Lib. 32. 133.

53 (No. 2) Aug. 12. 1903. 1-2. Feu Ch. by Commissioners of NORTHERN LIGHT-HOUSES—To Lloyds, incorporated under Lloyds Act 1871, -of (as a Coast Guard or Signal Station, &c.) 12 Roods of ground, being part of 60 Acres of ground, part of Estate and Country of REAY, at CAPE WRATH, in Parish of Durness,reserving Minerals. Dated Aug. 1, 1903; with Warrant of Registration thereon, on behalf of said Grantee. Presented by John J. Petrie, Writer, Edinburgh.

Lib. 32 139.

54 (No. 1) Aug. 17, 1903. 10-11. Feu Ch. by CROMARTIE, DUKE AND EARL OF SUTHER-LAND-To Godfrey Douglas Giles, Artist, Douglas Lodge, Newmarket,-of 2422 square Yards of ground, bounded on south west by Accommodation Road to Brora Golf Links and on south east by proposed Road, being part of Entailed Earldom and Estate of SUTHERLAND, at EAST BRORA, in Parish of Clyne,-reserving Minerals. Dated Jul. 24, 1903; with Warrant of Registration thereon, on behalf of said Grantee. Presented by T. Crossan, Register of Sasines. Lib. 32. 142.

55 (No. 1) Aug. 22. 1903. 10-11. Disp. by CALEDONIAN BANKING COMPANY, Limited -To Isabella Sutherland or Murray residing in Dornoch, widow,-of 777 square Yards of ground, bounded on east by Road leading from the Main Street to Sandycroft, part of Earldom and Estate of SUTHERLAND, in Burgh and Parish of DORNOCH. Dated Aug. 19, 1903; with Warrant of Registration thereon, on behalf of said Grantee. Presented by T. Crossan, Register of Sasines. Lib. 32. 149.

st;

53

50 (No. 1) Aug. 5. 1903. 10-11. Feu Ch. by CROMARTIE, DUKE AND EARL OF SUTHER-LAND-To Charles MacGregor Gillespie, Merchant, Dornoch, -of 939 square Yards of ground, bounded on south by HIGH STREET and on north by Road or Track between Knockinlout and Dog Street, being part of Entailed Earldom and Estate of SUTHERLAND, in Royal Burgh and Parish of DORNOCH,-reserving Minerals. Dated Jul. 4, 1903; with Warrant of Registration thereon, on behalf of said Grantee. Presented by Thomas Curran, Register of Sasines.

Lib. 32. 122.

(No. 1) Aug. 24. 1903. 10 - 11Assig. and Disp. by CHARLOTTE AMY MAXWELL or HADWEN residing at Tredinnock, Stirling, widow—To Charles James Phillips of Old Dalby Hall, Melton Mowbray, of said Granter's liferent and interest in the Estate of BALBLAIR, viz., 9 Penny lands of MACKAILL, including portion called Balblair, in Earldom of Sutherland, and small portion of lands and Barony of Skibo, to east of said lands of Mackaill and Balblair, all in Parish of Creich, with Teinds (under exception). Dated Aug. 6, 1903; with Warrant of Registration thereon, on behalf of said Grantee. Presented by T. Crossan, Register of Sasines. Lib. 32. 150.

57 (No. 1) Sept. 8, 1903. 2 - 3Bond for Cash Credit of £650, and Disp. in security, by Dr. RICCARDO STEPHENS, Brora-To John James Galletly, S.S.C., Edinburgh,-of 3039 square Yards of ground, with Buildings thereon, bounded on south west by Accommodation Road to Brora Golf Links and on north west by an Accommodation Road, being part of Earldom and Estate of SUTHER-LAND, at EAST BRORA, in Parish of Clyne. Dated Aug. 29, 1903; with Warrant of Registration thereon, on behalf of said Grantee. Presented by Wm. C. Yellowlees, Writer, Edinburgh. Lib. 32. 153.

58 (No. 1) Oct. 12. 1903. 10-11. Disp. by GEORGE MACDONALD, Fisherman, Brora-To John Macdonald "Kennedy," Fisherman, Brora,-of 8 Poles 27 yards of ground, with Buildings thereon, being part of Earldom and Estate of SUTHERLAND, in LOWER BRORA and Parish of Clyne. Dated Oct. 9, 1903; with Warrant of Registration thereon, on behalf of said Grantee. Presented by T. Crossan, Register of Sasines. Lib. 32, 157.

59 (No. 1.) Oct. 17. 1903. 10-11. Feu Ch. by CROMARTIE, DUKE AND EARL OF SUTHER-LAND, heir of entail in possession of Earldom and Estate of Sutherland—To Peter Murray Ross, Merchant, 9 Bread Street, London, E.C.,—of 4980 square Yards of ground, bounded on north by new Road to Bishopfield from Dornoch to Little Ferry Public Road, being part of Earldom and Estate of SUTHERLAND at GALLOWSHILL, in Burgh and Parish of DORNOCH,-reserving Minerals. Dated Oct. 1, 1903; with Warrant of Registration thereon, on behalf of said Grantee. Presented by T. Crossan, Register of Sasines. Lib. 32 159.

(No. 1) Oct. 22. 1903. 10-11. Disch. by Mar. Con. Trustees of ROBERT MACKAY residing at Westfield, Dornoch (sometime of Plaids Cottage, Tain), and MARY FRASER or MACKAY, now deceased,—disbur-dening, to extent of £554, 18s. 4d., of Bond (dated 6th, and recorded in this Register 8th Nov. 1897) for £1054, 18s. 4d., by said Robert Mackay and Mary Fraser or Mackay,-2420 square Yards of ground, bounded on south by Public Road from Dornoch to Evelix, being part of Earldom and Estate of SUTHERLAND, in Parish of Dornoch. Dated Oct. 16 and 17, 1903; with Warrant of Registration thereon, on behalf of said Robert Mackay. Presented by T. Crossan, Register of Sasines. Lib. 32, 165.

61 (No. 2) Oct. 22. 1903. 10-11. Bond for £150, by DONALD MACLEOD, Rector of Hamilton Academy, Hamilton, and his wife INGER MARIE SCHIÖLER or MACLEOD and ROBERT ALEXANDER MACLEOD, M.D., Mill Road Infirmary, Liverpool (sometime

62 (No. 1) Oct. 28. 1903. 10-11. Disp. by SCHOOL BOARD OF PARISH OF CLYNE and by CROMARTIE, DUKE AND EARL OF SUTHERLAND-To Andrew Ross, Kirktradwell, Brora,-of the following subjects, which (with the exception of small portion, coloured yellow on Sketch, forming part of Earldom and Estate of SUTHERLAND, held in fee simple by said Duke and Earl, and included within the boundary Walls of said subjects) became vested in said School Board, viz., 2645 square Yards of ground, with CLYNE OLD PUBLIC SCHOOL, &c.

thereon, in Parish of Clyne. Dated Oct. 5 and 7, 1903; with

Warrant of Registration thereon, on behalf of said Grantee. Presented by T. Crossan, Register of Sasines. Lib. 32, 171.

63 (No. 1) Nov. 10. 1903. 10-11. Disp. by WILLIAMINA MACKAY or CAMPBELL (formerly Williamina Mackay), Postmistress, Dornoch, and her husband ALEXANDER CAMPBELL, Commission Agent there—To George Bell residing there,—of 630 square Yards of ground, with Dwelling House, &c. thereon, bounded on south by CASTLE STREET and on east by Dornoch Burn being port of Farldom and Fatate of SUTHERIAND Burn, being part of Earldom and Estate of SUTHERLAND, in Royal Burgh and Parish of DORNOCH. Dated and ratified Nov. 2, 1903; with Warrant of Registration thereon, on behalf of said Grantee. Presented by T. Crossan, Register of Sasines. Lib. 32. 174.

64 (No. 1) Nov. 11. 1903. 1-2. Disch and Assig. by STANDARD PROPERTY INVEST-MENT COMPANY, LIMITED, Edinburgh, containing (I) Disch.-disburdening, to extent of £37, 7s. 2d., of Bond (dated 1st, and recorded in this Register 3rd Jul. 1889) for £125, by Hugh Murray, Mason, Brora,-the subjects after mentioned; and (II.) Assig .- To Helen Murray, widow of said Hugh Murray residing in Brora, to extent of £87, 12s. 10d.,-of said Bond,-and also Piece of ground [736 square Yards, bounded on east by Public Road from Brora to Helmsdale], in Village of BRORA, described in Feu Ch. to said Hugh Murray, recorded in this Register 27th May 1889. Dated Nov. 10, 1903; with Warrant of Registration thereon, on behalf of said Assignee. Presented by Robert Christie, Writer, Edinburgh.

Lib. 32. 176.

65 (No. 1) Nov. 16. 1903. 10-11. Disp. by JAMES MUNRO, Mason, Dornoch-To George McLeay, Solicitor, Tain,-of Lot of Building ground measuring 45 Feet [in front and 100 Feet] backwards, with Buildings thereon, bounded on south by ARGYLE STREET, being part of Earldom and Estate of SUTHERLAND, in Burgh and Parish of DORNOCH. Dated Nov. 12, 1903; with Warrant of Registration thereon, on behalf of said Grantee. Presented by T. Crossan, Register of Sasines.

Lib. 32, 178,

(No. 1) Nov. 19. 1903. 10 - 1166 Not. Instrument, JAMES PATERSON, Merchant and Helmsdale,-of (I.) (1) 1460 square Yards Chemist, ground, bounded on south west by DUNROBIN STREET. on north west partly by a Lane and on north east by extension of SUTHERLAND STREET, and (2) 2766 square Yards of ground, bounded on south west by extension of Sutherland Street, and (II.) 444 square Yards of ground, bounded on south west by Dunrobin Street and on south east by Trentham Street, being part of Earldom and Estate of SUTHERLAND, with Buildings on said subjects, in Village of HELMSDALE and Parish of Kildonan ;---on Mutual Trust Disp. and Settl., dated 23rd Jan. 1896, by him and his wife Elizabeth Fraser or Paterson, now deceased, containing Gen. Convey. by her; and another Writ; with Warrant of Registration thereon, on behalf of said James Paterson. Presented by T. Crossan, Register of Sasines. Lib. 32, 180.

1903.

designed Medical Student, The University, Edinburgh), and Disp. in security by said wife, with consent of and by said Donald Macleod and by said Robert Alexander Macleod-To Trustees of late Jean Struthers or Dykes, wife of William Dykes, Surgeon, R.N., Woodview, Hamilton, —of (I.) 488 square Yards of ground, with Teacher's Dwelling House, &c. thereon, bounded on east by Public Road from Lochinver to Drumbeg, (II.) 1452 square Yards of Garden ground, bounded on north east by Road to Lower Grave Yard, and (III.) 4840 square Yards of ground, with Old Public School, &c. thereon, bounded on east partly said Public Road and partly by a Burn running under said Public Road, all at STOER, in Parish of Assynt. Dated Oct. 16 and 19, 1903; with Warrant of Registration thereon, on behalf of said Grantees. Presented by T. Crossan, Register of Sasines. Lib. 32, 168.

67 (No. 1) Nov. 21. 1903. 10-11. Disp. by CROMARTIE SUTHERLAND LEVESON GOWER, DUKE AND EARL OF SUTHERLAND-To George Murray, Acheillach, Rogart,-of 5 Acres 1 rood 30 poles of Hill ground, bounded on north by Public Road from Drum-an-Airgeid to Pitfure, at ACHEILLACH, in Parish of Rogart,-reserving Minerals. Dated Oct. 1, 1903; with Warrant of Registration thereon, on behalf of said Grantee. Presented by T. Crossan, Register of Sasines. Lib. 32. 182.

68 (No. 1) Nov. 26. 1903. 10-11. Disp. by GEORGE MATHESON, Kinnauld, Rogart-To George M<sup>c</sup>Leay, Solicitor, Tain,-of 555 square Yards of ground, bounded on south west by Public Road from Pittentrail to Golspie, being formerly part of Farm of CORRY at PITTENTRAIL, ROGART, in Parish of Rogart. Dated Nov. 21, 1903; with Warrant of Registration thereon, on behalf of said Grantee. Presented by T. Crossan, Register of Sasines. Lib. 32, 183.

69 (No. 1) Nov. 30. 1903. 10-11. Feu Ch. by CROMARTIE, DUKE AND EARL OF SUTHER-LAND-To Peter Stuart, Distillery Manager, Clynelish, Brora, --of 2613 square Yards of ground, bounded on south west by an Accommodation Road to Brora Golf Links, being part of Entailed Earldom and Estate of SUTHERLAND, at EAST BRORA, in Parish of Clyne, --reserving Minerals. Dated Oct. 31, 1903; with Warrant of Registration thereon, on behalf of said Grantee. Presented by T. Crossan, Register of Sasines. Lib. 32. 185.

(No. 1) Dec. 12. 1903. 70 11 - 12Assig. by ARTHUR GEORGE WITHERBY residing sometime at 117A Earls' Court Road, London, now at Ablington Manor, Fairford, Gloucestershire-To Isabella Rattray or Fleming of Inchyra, residing at Hamilton House, Perth, widow, to extent of £900,--of Bond (dated 4th, 6th and 10th Apr., and recorded in this Register 13th May 1895) for £2400, by Trustees of late John Reoch Gilchrist of Ospisdale, -and also (I.) Town and lands of HOSPISDALE or OSPISDALE, with Pendicle called Reanmish, (II.) Town and lands of Ardens, in Parish of Creich, and (III.) parts of lands of Spinningdale, being part of Estate of Pulrossie, consisting of the following Parcels, viz., (1) 7 Acres 3 roods 21 falls of Arable lands of Balnastrone on west side of Burn of Spenziedale, (2) 15 Acres 32 falls of Arable lands of Mains of Spenziedale now called Spinningdale on east side of said Burn, (3) 2 Acres 2 roods 29 falls of Arable lands in occupation of ..... Miller, (4) additional part of lands of Spenziedale now called Spinningdale, consisting of 6 Acres 38 falls, to eastward of said Mains, 8 Acres 1 rood 31 falls of Pasture ground, and 7 Acres 26 falls of natural Woods extending in whole to 47 Acres 2 roods 21 falls, with Mill of Spenziedale thereon, all bounded on south by Kyle or Firth of Dornoch, on north partly by Road from Dornoch to Bonar by Loch Migdale and on east partly by Bay of Spinningdale, with the Minerals, in Parisb of Creich, with right to Water of Loch Migdale on lands and Estate of Skibo, and to Mill Dam of Corn Mill and Mill Streams, and privilege of Moss from Mosses in Estate of Pulrossie and right to Shores and to Stones from lands of

---of the Bond,---and also the lands and others in the immediately preceding Minute. Dated Dec. 9, 1903; with Warrant of Registration thereon, on behalf of said Assignces. Presented by D. M°Kenzie, Writer, Edinburgh. Lib. 32. 195.

72 (No. 1) Dec. 14. 1903. 10—11. Disp. by ANDREW TALLACH, Merchant, Dornoch—To Andrew Gray, Carpenter, Castle Street, Dornoch,—of 387 square Yards of ground, bounded on south by CASTLE STREET and on north by ST. GILBERTS STREET, being part of Earldom and Estate of SUTHERLAND, in Burgh and Parish of DORNOCH. Dated Dec. 4, 1903; with Warrant of Registration thereon, on behalf of said Grantee. Presented by T. Crossan, Register of Sasines. Lib. 33. 3.

73 (No. 2) Dec. 14. 1903. 10-11. Disp. by ANDREW GRAY, Carpenter, Castle Street, Dornoch-To William Gunn Moore, Tailor and Clothier, Dornoch,-of the subjects in the immediately preceding Minute, with Dwelling House, &c. thereon. Dated Dec. 7, 1903; with Warrant of Registration thereon, on behalf of said Grantee. Presented by T. Crossan, Register of Sasines. Lib. 33. 4.

74 (No. 1) Dec. 16. 1903. 10-11. Disp. by CROMARTIE SUTHERLAND LEVESON GOWER, DUKE AND EARL OF SUTHERLAND—To George Mackay, Teacher, Skerries, Lerwick,—of Croft or Holding extending to 23 Acres 3 roods, No. 171, with Buildings thereon, bounded on south by Public Road from Gordonbush to Clynelish and Brora and on west partly by a Service Road, at WESTER CLYNEKIRKTON, in Parish of Clyne, with servitude of Common Grazing on Hill or Grazing marked Common Grazings on Plan,—reserving Minerals, &c. Dated Nov. 14, 1903; with Warrant of Registration thereon, on behalf of said Grantee. Presented by T. Crossan, Register of Lib. 33. 6.

75 (No. 1) Dec. 19. 1903. 10-11. Bond for £300, and Disp. in security, by WILLIAM GUNN MOORE, Tailor and Clothier, Dornoch—To George Bell residing there,—of 387 square Yards of ground, with Buildings thereon, bounded on south by CASTLE STREET and on north by ST. GILBERT'S STREET, being part of Earldom and Estate of SUTHERLAND, in Burgh and Parish of DORNOCH,—declaring that said Bond and the Bond in the immediately succeeding Minute shall rank pari passu. Dated Dec. 8, 1903; with Warrant of Registration thereon, on behalf of said Grantee. Presented by T. Crossan, Register of Sasines. Lib. 33. 8.

Pulrossie, Spenziedale or Estate of Skibo, &c. Dated Dec. 9, 1903; with Warrant of Registration thereon, on behalf of said Assignee. Presented by D. McKenzie, Writer, Edinburgh. Lib. 32. 191.

71 (No. 2) Dec. 12. 1903. 11-12. Assig. by ARTHUR GEORGE WITHERBY residing sometime at 117A Earls' Court Road, London, now at Ablington Manor, Fairford, Gloucestershire—To Trustees of late William Colquhoun, who resided at Rossdhu, Luss, to extent of £1500, 76 (No. 2) Dec. 19. 1903. 10-11. Bond for £400, and Disp. in security, by WILLIAM GUNN MOORE, Tailor and Clothier, Dornoch—To Rev. Donald Grant, D.D., Minister of Parish of Dornoch, residing in Dornoch,—of the subjects in the immediately preceding Minute,—under declaration as to ranking. Dated Dec. 8, 1903; with Warrant of Registration thereon, on behalf of said Grantee. Presented by T. Crossan, Register of Sasines.


Lib, 33, 11.

EDINBURGH : PRINTED BY NEILL & COMPANY, LIMITED, FOR HIS MAJESTY'S STATIONERY OFFICE.

## REGISTER OF SASINES.

## INDEX OF PERSONS.

## SUTHERLAND.



Commissioners under, 12

John, 31

В COX-CUNNINGHAM-BELL-John, 14, 49 BRITISH LINEN COMPANY, 15, 65 BRUCE-George, 18, 19

CONGESTED DISTRICTS (SCOT-LAND) ACT, 1897  $\mathbf{F}$ Georgiana Amy, or Murray, 19 FARR-School Board of Parish of, 12 FORBES-William, Trustees of, 49 1

<b>2</b>	FRASER	SUTHERLAND.	MUNRO 1904.
Don Eliz Fred Rob Wil	2.— ie, or Wilson, 11 ald Ross, 16, 17, 60, 61 abeth, 30 lerick Simon, 16, 17, 60, 61 ert James, 16, 17, 60, 61 liam, 13 liam Sutherland, 36	J	M <sup>c</sup> BETH John, 69 John, Executrix of, 69 Margaret, or M <sup>c</sup> Dougall, 69 M <sup>c</sup> DONALD Donald, 57 M <sup>c</sup> DOUGALL Margaret, or Macbeth, 69
			MCINTOSH— Dolina, or Munro, 25 George, 25 MCKAY— Andrew, 9
	G	JOHNSON Margaret, 75 Margaret, or Logan, 75	Catherine, or Munro, 38 Christina, or Munro, 5 Donald, 40 James, 4, 20
	G		John, 38 M <sup>c</sup> KENZIE— Alexander, 14, 22, 23, 24, 49 Alexander, Trustees of, 14, 22, 23, 24, 49, 81, 82
GLOAG-	n James, 42, 45 — ie, or Grasby, 43, 44	K	Grace Bain, or Matheson, 74 Grigor, 22 Margaret, or Mackenzie, 55 Thomas, 6, 55 M <sup>o</sup> KIE (see M <sup>o</sup> KAY)
Line Will GOVAN	neth, 76, 78 2 Munro, 34 Liam, 34 — nor Julian, 1	KENNEDY— Harry Angus Alexander, 80 KILDONAN—	M <sup>c</sup> LEAN— Charles, 79 Charles, Trustees of, 63, 64, 79 M <sup>c</sup> LEOD— Grace Ross, 68
Mar GRANT Alex Hug	y Charlotto, 1 	Parish Council of, 21 School Board of Parish of, 21, 28 KYDD— Harriet Hamilton, 41	Margaret, or Moyes, 72 Robert, 29, 71 M <sup>c</sup> MILLAN Donald, 50 Duncan, 50
Jess GUNN-	ie, or Glong, 43, 44		
		L	
	Н		M
		LAWSON— Alexander Brown, 33 Alexander Brown, Trustees of, 33,	MAIN-
HOYES- Eliza	_ beth, or Taylor, 38, 80	51 LEGAL AND GENERAL LIFE ASSUR- ANCE SOCIETY- Estate Trustees of, 1 LOGAN- Margaret, or Johnson, 75	George, 66 MAITLAND Henry, Trustees of, 1 MATHESON Donald, 1 Grace Bain, or M <sup>e</sup> Kenzie, 74
	T		James, 58 John Sandison, 46 Thomas, 74 MELVILLE Barbara, or Sutherland, 51, 73
	Ι	$\mathbf{MAC}$ (see $\mathbf{M}^{\mathrm{C}}$ )	MONCKTON— Henry Grant, 75 Henry Grant, Curator bonis to, 75 MOORE— Alexander, 40, 41
INVERN PI	ESS INVESTMENT AND		MOYES

PERMANENT BUILDING SO-CIETY, 7, 52

M<sup>o</sup>ANGUS— Alexander, 70 James, 70 William, 70 M<sup>o</sup>AULAY— Alfred Newton, 71, 73

 $\mathbf{M}^{\mathrm{C}}$ 

MOYES--Margaret, or MacLeod, 72 MUNRO--Catherine, or Mackay, 38 Catherine Mackay, 78 Christina, or Mackay, 5 Dolina, or M°Intosh, 25 Elsie Bruce, or Smith, 20 Henrietta Reid, or Ross, 83 John, 25 John Murray, 25 Thomas, 48 William, 72

1904. MURRAY	SUTHERLAND.	WILSON 3
MURRAY— Alexa, or Ross, 26 Alexander, 10, 50 David, 54 George Finlay, 76 Georgiana Amy, or Cox, 19 Henrietta, or Wilson, 54 John, 10	R	SUTHERLAND— Alexander, 33, 51, 52, 53, 73 Barbara, or Melville, 51, 73 Donald, 70 Williamina, or Gunn, 52, 53 SUTHERLAND— Cromartie, Duke and Earl of, 3, 5, 11, 28, 29, 30, 31, 32, 34, 35, 37, 56, 57, 58, 59, 62, 68, 83
N NORTH OF SCOTLAND HERITABLE	ROSS— Alexa, or Murray, 26 Alexander Hugb, 67 Andrew, 83 Betsy, 81, 82 George, 8, 9, 15, 16, 17, 18, 60, 61, 62, 63, 64 Henrietta Reid, or Munro, 83 John, 36 Peter Murray, 80 Robert, 67 William, 65	George Granville William Suther- land Leveson Gower, Duke and Earl of, 37, 69 SUTHERLAND — Commissioners of Supply of County of, 37 County Council of, 13, 37, 56 Heritors of, 37
INVESTMENT COMPANY, 33, 46, 51, 73		T
Р	S S	TAYLOR— Elizabeth, or Hoyes, 38, 80
POLSON— William, 37	SCOTTISH METROPOLITAN LIFE ASSURANCE COMPANY— SCOTTISH METROPOLITAN LIFE ASSURANCE COMPANY, LIMITED, 69 SHAW— David, 47 SMITH—	W
	Elsie Bruce, or Munro, 20 STANDARD PROPERTY INVEST- MENT COMPANY, LIMITED, 4, 6, 8, 53, 55, 67 STEPHENS Riccardo, 42, 43, 44, 45 STRACHAN Joseph, 39, 47	WHITFIELD— Louise, or Carnegie, 66 WILSON— Annie, or Fraser, 11 David, 54 Henrietta, or Murray, 54 James, 54

8.4



# REGISTER OF SASINES.

## INDEX OF PLACES.

## $\mathbf{\tilde{S} U T H E R L A N D}.$

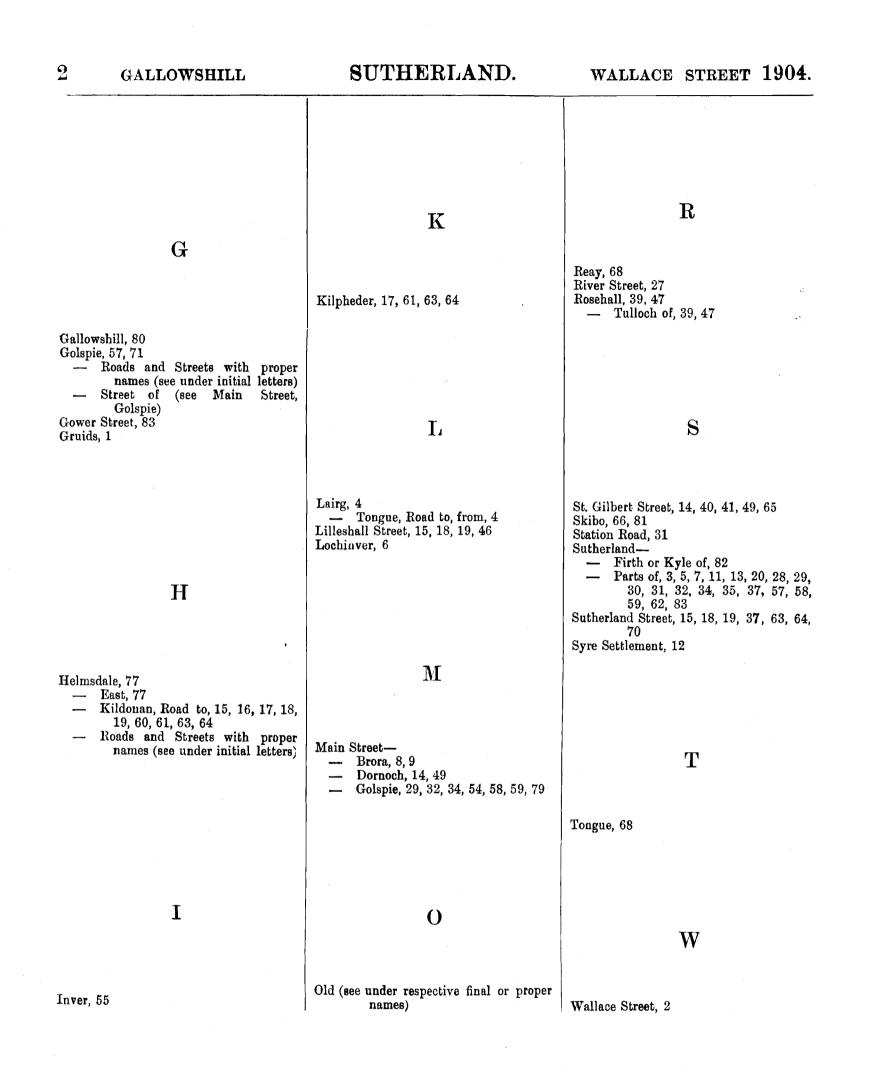
1904.

ABDEN

FOUNTAIN ROAD

Λ	С	Dornoch continued— — Roads and Streets with proper names (see under initial letters) — Subjects in or about, 5, 13, 25, 38, 69, 72, 80 Dornoch Burn, 10 Droman, 56 Dunrobin Street, 21, 30, 62, 63, 64, 67
Abden, 75 Achany, 1	Caithness Road, Old, 28, 46, 77 Carnaig Street, 26, 48 Castle Street, 2, 14, 49, 65	${f E}$
В		East (see under respective final or proper names) Embo, 7
Balloan, 10	D	

Bettyhill to Altnaharra, Road from, 12	Ŋ			
Bishopfield, 5, 75				
Bishopfield New Road, 75				
Bonar—				
— Iron Bridge of, 22, 82				
— Kyle, Road to, from, 22	Dog Street, 36			
Bonar Bridge, 23, 24, 50, 66, 81, 82	Dorno h-	म		
Bridge Street, 2	— Burgh Lands of, 26, 27, 48	-	,	
Brora, 33, 51, 52, 53, 73, 76, 78	— Embo, Road to, from, 3, 7			
- East, 42, 43, 44, 45	- Evelix, Road from, to, 35			
Golspie to Helmsdale, Road from,	— Grange, Road to, 75			
78	— Littletown of, 26, 27, 48			
— Roads and Streets with proper	- Meikle Ferry, Road to, from, 69	Feling, 6		
names (see under initial letters)	- Mound, Road to, from, 10, 20	🗆 Fountain Road, 11, 74		
· · · · · · · · · · · · · · · · · · ·			1	



-

# REGISTER OF SASINES.

## SUTHERLAND.

## 1904.

ŀ

1 (No. 1) Jan. 4. 1904. 11—12. Assig. by Trustees of deceased HENRY MAITLAND of Balmungo near St. Andrews—To Mary Charlotto Govan and Eleanor Julian Govan, both residing at Blalowan, Cupar,—of Bond (dated 14th, and recorded in this Register 21st Sept. 1894) for £16,500, by Donald Matheson residing at 46 Harcourt Terrace, London, to Estate Trustees of Legal and Ganaral Life Assurance Society—and also inter alian lands General Life Assurance Society,-and also, inter alia, lands and Estate of ACHANY, and lands, Estate and Barony of GRUIDS, all with lands and others in County of Ross or Cromarty, described in Deed of Entail to said Donald Matheson, recorded in this Register 18th Feb. 1885, and in which said lands and others are declared to be designed and known by said names. Dated Dec. 15, 16, 17 and 18, 1903; with Warrant of Registration thereon, on behalf of said Assignees. Presented by A. Blake, Writer, Edinburgh. Lib. 33. 14.

> [The Writ in the immediately preceding Minute is en-grossed at length in the 81st Book of the Division of this Register applicable to the County of Ross and Cromarty, commencing on folio 9 .]

2 (No. 1) Jan. 14. 1904. 10-11. Disp. by ALEXANDER GRANT, Butcher, Dornoch—To Caledonian Banking Company, Limited, Inveruess,—of 227 square Yards of ground, bounded on west by BRIDGE STREET, on east by WALLACE STREET and on south by CASTLE STREET, being part of Earldom and Estate of SUTHERLAND, in Burgh and Parish of DORNOCH. Dated Jan. 11, 1904; with Warrant of Registration thereon, on behalf of said Grantee. Presented by T. Crossan, Register of Sasines. Lib. 33, 15.

Registration thereon, on behalf of said Grantee. Presented by T. Crossan, Register of Sasines. Lib. 33. 16.

4 (No. 1) Jan. 16. 1904. 10-11. Disch. by STANDARD PROPERTY INVESTMENT COM-PANY, LIMITED, Edinburgh,—disburdening of Bond (dated 19th, and recorded in this Register 21st Oct. 1889) for £140, by James Mackay, Tailor, Bridgend, Lairg,—921 square Yards of ground [bounded on south west by Public Road from Lairg to Tongue], at west end of Village of LAIRG, described in English and the public Road for Lairg Feu Ch. to said James Mackay, recorded in this Register 29th Aug. 1889. Dated Jan. 14, 1904; with Warrant of Registration thereon, on behalf of said James Mackay. Presented by Thos. King, Writer, Edinburgh. Lib. 33. 23.

5 (No. 1) Jan. 21. 1904. 10-11. Feu Ch. by CROMARTIE, DUKE AND EARL OF SUTHER-LAND-To Christina Munro or Mackay, widow of Neil Mackay, Tailor, Dornoch, and residing there,-of 1109 square Yards, of ground hounded on south wort and north cost by Yards of ground, bounded on south west and north east by Roads and on north west by a Street, being part of Entailed Earldom and Estate of SUTHERLAND, at BISHOPFIELD, in Burgh and Parish of DORNOCH,-reserving Minerals. Dated Dec. 21, 1903; with Warrant of Registration thereon, on behalf of said Grantee. Presented by T. Crossan, Register of Sasines.

Lib. 33, 24,

3 (No. 1) Jan. 15. 1904. 10-11. Feu Ch. by CROMARTIE, DUKE AND EARL OF SUTHER-LAND-To Hugh Grant, Mason, Embo Village, Dornoch,of 797 square Yards of ground, bounded on south by Public Road from Dornoch to Embo Village, being part of Earldom and Estate of SUTHERLAND, in Parish of DORNOCH,reserving Minerals. Dated Dec. 21, 1903; with Warrant of

6 (No. 1) Jan. 25, 1904. 11 - 12. Bond for £80, and Disp. in security, by THOMAS MAC-KENZIE, Merchant, Lochinver, residing at 22 London Street, Edinburgh-To Standard Property Investment Company, Limited, Edinburgh,—of 1892 square Yards of ground, with Buildings thereon [bounded on north west by Public Road], described in Feu Ch. to said Granter, recorded in this Register 6th Sept. 1898, at FELING, in Village of LOCH-INVER. Dated Jan. 22, 1904; with Warrant of Registration thereon, on behalf of said Grantee. Presented by Thos. King, Writer, Edinburgh.

Lib. 33, 30,

7 (No. 1) Jan. 28, 1904. 10-11. Bond for £125, and Disp. in security, by HUGH GRANT, Mason, Embo, Dornoch—To Inverness Investment and Permanent Building Society,—of 797 square Yards of ground, with Buildings thereon, bounded on south by Public Road from Dornoch to Embo, being part of Earldom and Estate of SUTHERLAND, at EMBO, in Parish of Dornoch. Dated Jan. 25, 1904; with Warrant of Registration thereon, on behalf of said Grantee. Presented by T. Crossan, Register of Sasines. Ltb. 33. 32.

8 (No. 1) Feb. 3. 1904. 10-11. Disch. by STANDARD PROPERTY INVESTMENT COM-PANY, LIMITED, Edinburgh, in consideration of £120 paid, —disburdening of Bond (dated 25th, and recorded in this Register 30th Aug. 1899) by George Ross, sometime Blacksmith, Brora, presently residing at 37 Elder Street, Edinburgh, —230 square Yards of ground, on which a Dwelling House, &c. have been erected, bounded on north or front by the MAIN STREET and on south and east by Lanes, being part of Earldom and Estate of SUTHERLAND, in Village of BRORA and Parish of Clyne. Dated Jan. 29, 1904; with Warrant of Registration thereon, on behalf of said George Ross. Presented by T. Crossan, Register of Sasines.

Lib. 33. 35.

9 (No. 2) Feb. 3. 1904. 10-11. Disp. by GEORGE ROSS, sometime Blacksmith, Brora, presently residing at 37 Elder Street, Edinburgh—To Andrew Mackay, Plumber, Golspie,—of the subjects in the immediately preceding Minute. Dated Jan. 30, 1904; with Warrant of Registration thereon, on behalf of said Grantee. Presented by T. Crossan, Register of Sasines.

Lib. 33. 36.

10 (No. 3) Feb. 3. 1904. 10-11. Bond for £1500, and Disp. in security, by JOHN MURRAY, sometime Tea Planter, Nagaiswrie Tea Estate, Chulsea, Talpaipurie, India, presently residing at Eldon Street, Glasgow —To Alexander Murray, Provision Merchant, Main Street, Glasgow,—of (I.) 17 Acres 1 rood 6 poles of land, bounded on north east by Public Road from the Mound to Town of Dornoch, and (II.) 2 Roods 4 poles of land, bounded on north west by Accommodation Road, on north west [north east] by Burn of Dornoch and on south west by said Public Road, being all parts of lands of BALLOAN and others, in Burgh and Parish of DORNOCH. Dated Feb. 1, 1904; with Warrant of Registration thereon, on behalf of said Grantee. Presented by T. Crossan, Register of Sasines. Lub. 33. 38.

11 (No. 1) Feb. 8. 1904. 10-11. Feu Ch. by CROMARTIE, DUKE AND EARL OF SUTHER-LAND-To Annie Wilson or Fraser, wife of Oliver Benjamin Fraser, Mason, Golspie,-of 944 square Yards of ground, bounded on north east by FOUNTAIN ROAD, GOLSPIE, being part of Entailed Earldom and Estate of SUTHER-LAND, in Parish of Golspie,-reserving Minerals. Dated Dec. 21, 1903; with Warrant of Registration thereon, on with Warrant of Registration thereon, on behalf of said Grantee. Presented by T. Crossan, Register of Sasines.

Lib. 33. 47.

13 (No. 1) Feb. 17. 1904. 10-11. Disp. by COUNTY COUNCIL OF SUTHERLAND—To William Fraser, Hotelkeeper, Dornoch,—of Piece of ground, with boundary Wall thereon, bounded on north by and extending 2 Feet along Public Roadway and on west by and extending 45 Feet 3 inches along Passage or Entrance to County Police Station, being part of subjects described in Feu Ch. by Duke and Earl of Sutherland, recorded in this Register 16th Mar. 1896, part of Earldom and Estate of SUTHERLAND, in Burgh of DORNOCH. Dated Feb. 15, 1904; with Warrant of Registration thereon, on behalf of said Grantee. Presented by T. Crossan, Register of Sasines. Lib. 33. 53.

(No. 1) Feb. 18, 1904. 10-11. 14 Not. Instrument, Executors of ALEXANDER MACKENZIE. Hotelkeeper, Commercial Hotel, Bonar Bridge, to extent of £150,-of Bond (dated 24th Feb., and recorded in this Register 1st Mar. 1900) by John Bell, Saddler, Dornoch, to Moderator of Kirk Session of Parish of Dornoch, for £250 and said Alexander Mackenzie, for said £150,-over (I.) 290 square Yards of ground, with Shop, Dwelling House, &c. thereon, bounded on south west by CASTLE STREET and on north east by ST. GILBERT STREET, being part of Earldom and Estate of SUTHERLAND, in Burgh and Parish of DORNOCH, and (II.) 680 square Yards of ground, with Shop, Dwelling House, &c. thereon, bounded on north by Main Street of said Burgh;—on Extract Last Will and Testament, dated 8th Sept., and recorded in Books of Council and Session 9th Nov. 1903, by said Alexander Mackenzie; and Testament Testamentar of said Alexander Mackenzie, granted by Sheriff of Sutherland, &c. on 27th Oct. 1903; with Warrant of Registration thereon, on behalf of said Executors. Presented by T. Crossan, Register of Sasines.

Lib. 33. 55.

15 (No. 1) Feb. 23. 1904. 10-11. Disch. by Commissioner for BRITISH LINEN COMPANY and their Governor, Deputy Governor and Directors,—disburdening of Bond of Credit (dated 1st and 2nd, and recorded in this Register 5th Feb. 1889) for £800, by George Ross, Hotel Keeper, Helmsdale and others,—(1.) 1960 square Yards of ground, bounded on north by SUTHERLAND STREET, on east by LILLESHALL STREET, HELMSDALE, and on west by Public Road from Helmsdale to Kildonan, and (II.) 1114 square Yards of ground, bounded on south and south west partly by a Lane and partly by Public Road to Kildonan, and on east and north east by said Public Road, in Village of Helmsdale, being all parts of Earldom and Estate of SUTHERLAND, in Parish of Kildonan. Dated Feb. 19, 1904; with Warrant of Registration thereon, on behalf of said George Ross. Presented by T. Crossan, Register of Sasines.

Lib. 33. 59.

by Wa

Pre

19

of

Sa

Dis

Di

Bal

the

LA

16,

of

Sas

Di

ณ

9

on

Fe be

Sa

Ne

K)

of

Sr St Vi

B(

 $\mathbf{18}$ 

behalf of said Grantee. Presented by T. Crossan, Register of Sasines. Lib. 33, 41.

12 (No. 1) Feb. 10. 1904. 10-11. Feu Ch. by Commissioners under CONGESTED DISTRICTS (SCOTLAND) ACT 1897—To School Board of Parish of Farr,—of  $\frac{9}{100}$  Acre of ground, bounded on eastern side by Main Road from Bettyhill to Altnaharra, being formerly part of Holding No. 15 of SYRE SETTLEMENT, in Parish of Farr. Dated Jau. 6, 9, 15, 19, 20 and 22 and Feb. 1, 1904;

(No. 2) Feb. 23. 1904. 1610 - 11. Disp. by GEORGE ROSS, Hotelkeeper, Helmsdale-To Robert James Fraser, Commercial Traveller, Claremont Cottage, Alloa, Frederick Simon Fraser, Fishery Officer, 15 Mount Stuart Road, Rothesay, and Donald Ross Fraser, Fishcurer, Helmsdale, jointly,-of 1114 square Yards of ground, bounded on south and south west partly by a Lane and partly by Public Road to Kildonan, and on east and north east by said Public Road, being part of Earldom and Estate of SUTHERLAND, in Village of HELMSDALE and Parish of Kildonan. Dated Feb. 11, 1904; with Warrant of Registration thereon, on behalf of said Grantees. Presented by T. Crossan, Register of Sasines. Lib. 33. 61.

17 (No. 3) Feb. 23. 1904. 10-11. Disp. by GEORGE ROSS, Hotelkeeper, Helmsdale-To Robert James Fraser, Commercial Traveller, Claremont Cottage, Alloa, Frederick Simon Fraser, Fishery Officer, 15 Mount Stuart Road, Rothesay, and Donald Ross Fraser, Fish-curer, Helmsdale, jointly, - of 2<sup>1</sup>/<sub>2</sub> Acres of land, with Buildings thereon, bounded on south by Public Road from Helmsdale to Kildonan, being part of Earldom and Estate of SUTHER-LAND, at KILPHEDER, in Parish of Kildonan, with access by Private Road on west. Dated Feb. 11, 1904; with Warrant of Registration thereon, on behalf of said Grantees. Presented by T. Crossan, Register of Sasines.

Lib. 33. 63.

18 (No. 4) Feb. 23. 1904. 10-11. Disp. by GEORGE ROSS, Hotelkeeper, Helmsdale-To George Bruce, Baker and Grocer there,-of Piece of ground, bounded on south east by and extending 100 Feet along LILLESHALL STREET, HELMSDALE and on north east by and extending 46 Feet along SUTHERLAND STREET, with Buildings thereon, being part of Earldom and Estate of SUTHERLAND, part of subjects [1960 square Yards, bounded on west by Public Road from Helmsdale to Kildonan] described in Feu Ch. to said Granter, recorded in this Register 26th Nov. 1888, in Parish of Kildonan. Dated Feb. 11, 1904; with Warrant of Registration thereon, on behalf of said Grantee. Presented by T. Crossan, Register of Sasines.

Lib. 33. 64.

19 (No. 5) Feb. 23. 1904. 10-11. Bond for £150, and Disp. in security, by GEORGE BRUCE, Baker and Grocer, Helmsdale-To Georgiana Amy Cox or Murray, widow, residing at The Beeches, 5 Queen Street, Nairn,—of the subjects in the immediately preceding Minute. Dated Feb. 16, 1904; with Warrant of Registration thereon, on behalf of said Grantee. Presented by T. Crossan, Register Lib. 33. 66. of Sasines.

20 (No. 1) Feb. 24, 1904. 10-11. Disp. by ELSIE BRUCE SMITH or MUNRO, widow, Balvraid, Dornoch-To James MacKie, Mains of Fyvie, Fyvie, -of 2420 square Yards of ground, with Dwelling House, &c. thereon, bounded on north east by Public Road from Dornoch to the Mound, being part of Earldom and Estate of SUTHER-LAND, in Burgh and Parish of DORNOCH. Dated Feb. 16, 1904; with Warrant of Registration thereon, on behalf of said Grantec. Presented by T. Crossan, Register of Sasines. Lib. 33. 68.

21 (No. 1) Feb. 27. 1904. 10-11. Disp. by SCHOOL BOARD OF PARISH OF KILDONAN -To Parish Council of Parish of Kildonan,-of Schoolhouse and ground, bounded on north east by and extending 45 Feet 9 inches along DUNROBIN STREET, HELMSDALE, and on south west by a back Lane, in Parish of Kildonan. Dated Feb. 20, 1904; with Warrant of Registration thereon, on behalf of said Grantee. Presented by T. Crossan, Register of

to said Alexander Mackenzie; and Extract Last Will and Testament (containing Gen. Convey.), dated 8th Sept., and recorded in Books of Council and Session 9th Nov. 1903, by said Alexander Mackenzie, with Minute of Acceptance, dated 9th Feb. 1904 endorsed; with Warrant of Registration thereon, on behalf of said Trustees. Presented by T. Crossau, Register of Sasines.

Lib. 33. 73.

(No. 2) Mar. 3. 1904. 10 - 11Not. Instrument, Trustees of deceased ALEXANDER MAC-KENZIE, Hotelkeeper, Commercial Hotel, Bouar-Bridge,of 8 Poles 26 yards of ground, bounded on north by Parliamentary Road from Bouar Bridge to Spinningdale and on west and south by a Branch Roadway, in Village of BONAR BRIDGE and Parish of Creich;—on Extract Last Will and Testament (containing Gen. Convey.), dated 8th Sept., and recorded in Books of Council and Session 9th Nov. 1903, by him, with Minute of Acceptance, dated 9th Feb. 1904 endorsed; and another Writ; with Warrant of Registration thereon, on behalf of said Trustees. Presented by T. Crossan, Register of Sasines.

Lib. 33. 75.

(No. 3) Mar. 3. 1904. 10-11. 24 Not. Instrument, Trustees of deceased ALEXANDER MAC-KENZIE, Hotelkeeper, Commercial Hotel, Bonar Bridge,of 47 Poles 18 yards 8 feet of ground, bounded on north by Parliamentary Road from Bridge of Bonar to Creich, being part of Estate of SKIBO, in Village of BONAR BRIDGE and Parish of Creich;—on Extract Last Will and Testament (containing Gen. Convey.), dated 8th Sept., and recorded in Books of Council and Session 9th Nov. 1903, by him, with Minute of Acceptance, dated 9th Feb. 1904 endorsed; and another Writ; with Warrant of Registration thereon, on behalf of said Trustees. Presented by T. Crossan, Register of Sasines.

Lib. 33. 77.

25 (No. 1) Mar. 15. 1904. 10-11. Disp. by GEORGE M<sup>c</sup>INTOSH, Farmer, Pitgrudy, with consent of John Munro, Gardener, residing there—To Dolina McIntosh or Munro, wife of said John Munro, in liferent allenarly, and their son John Murray Munro, in fee,-of Lot of ground, bounded on east by and measuring 79 Feet 10 inches along Public Road or Street to the Shore and on west hy Dornoch River, with Buildings thereon, in east low part of Burgh of DORNOCH and Parish thereof. Dated Mar. 12, 1904; with Warrant of Registration thereon, on behalf of said Grantees. Presented by T. Crossan, Register of Sasines.

Lib. 33. 79.

26 (No. 1) Apr. 8. 1904. 10-11. Feu Ch. by PROVOST, MAGISTRATES AND COUNCIL-LORS OF ROYAL BURGH OF DORNOCH-To Alexa Murray or Ross, wife of John Ross, General Merchant, Dornoch,-of 646 square Yards of land, bounded on south by CARNAIG STREET and on east by common Passage or Lane, and 932 square Yards of land, bounded on south by Lane or Roadway to Ladies Golf House and Sea Shore, and on north by Carnaig Street, being all part of BURGH LANDS OF DORNOCH, in LITTLETOWN of Dornoch and Burgh of Dornoch,—reserving Minerals. Dated Apr. 5, 1904; with Warrant of Registration thereon, on behalf of said Grantee. Presented by T. Crossan, Register of Sasines.

Sasines.

Lib. 33. 71.

(No. 1) Mar. 3. 1904. 10-11.  $\mathbf{22}$ Not. Instrument, Trustees of deceased ALEXANDER MAC-KENZIE, Hotelkeeper, Commercial Hotel, Bonar-Bridge,of 9 Falls 9 ells of ground, whereon a Dwelling House and Smithy were built, bounded on south by Firth or Kyle of Sutherland and on north by line along side of Road from Village of Bonar to the Kyle, near IRON BRIDGE of BONAR, in Parish of Creich;—on Disp., dated 6th Jul. 1896, by Grigor Mackenzie, Mason Contractor, Cromarty,

Lib. 33. 82.

27 (No. 2) Apr. 8. 1904. 10-11. Feu Ch. by PROVOST, MAGISTRATES AND COUNCIL-LORS OF ROYAL BURGH OF DORNOCH-To Thomas Grant, Carpenter, Evelix, Dornoch, - of 1421 square Yards of

land, bounded on southwest by RIVER STREET, on northeast by Lane or Roadway to Ladies Golf House and Sea Shore, and on southeast by common Street or Passage, and 697 square Yards of land, bounded on southwest by Wall separating same from River of Dornoch and on northeast by River Street, being all part of BURGH LANDS OF DORNOCH, in LITTLETOWN of Dornoch and Burgh of Dornoch,—reserving Minerals. Dated Apr. 5, 1904; with Warrant of Registration thereon, on behalf of said Grantee. Presented by T. Crossan, Register of Sasines.

Lib. 33. 88.

28 (No. 1) Apr. 13. 1904. 10-11. Feu Ch. by CROMARTIE, DUKE AND EARL OF SUTHER-LAND—To School Board of Parish of Kildonan,—of  $653_{10}^{4}$ square Yards of ground, bounded on south by OLD CAITH-NESS ROAD, being part of Entailed Earldom and Estate of SUTHERLAND, in HELMSDALE and Parish of Kildonan, —reserving Minerals. Dated Mar. 21, 1904; with Warrant of Registration thereon, on behalf of said Grantee. Presented by Thomas Curran, Register of Sasines.

Lib. 33. 93.

29 (No. 1) Apr. 15. 1904. 10-11. Feu Ch. by CROMARTIE, DUKE AND EARL OF SUTHER-LAND-To Robert M<sup>o</sup>Leod, Shoemaker, Golspie, ---of 470 square Yards of ground, upon which certain Buildings have been erected, bounded on south east by the Street, being part of Entailed Earldom and Estate of SUTHERLAND, in Village and Parish of GOLSPIE, ---reserving Minerals. Dated Mar. 21, 1904; with Warrant of Registration thereon, on behalf of said Grantee. Presented by Thomas Curran, Register of Sasines.

Lib. 33, 100,

30 (No. 2) Apr. 15. 1904. 10-11. Feu Ch. by CROMARTIE, DUKE AND EARL OF SUTHER-LAND—To Elizabeth Fraser, Belgrave Arms Hotel, Helmsdale,—of 590 square Yards of ground, upon which Buildings have been erected, bounded on south west by DUNROBIN STREET, being part of Entailed Earldom and Estate of SUTHERLAND, in Village of HELMSDALE and Parish of Kildonan,—reserving Minerals. Dated Mar. 21, 1904; with Warrant of Registration thereon, on behalf of said Grantee. Presented by Thomas Curran, Register of Sasines.

Lib. 33. 106.

31 (No. 3) Apr. 15. 1904. 10-11. Feu Ch. by CROMARTIE, DUKE AND EARL OF SUTHER-LAND-To John Cunningham, Ironmonger, Dingwall,-of 915 square Yards of ground, bounded on north east by STATION ROAD, GOLSPIE, being part of Entailed Earldom and Estate of SUTHERLAND, in Parish of Golspie, -reserving Minerals. Dated Mar. 21, 1904; with Warrant of Registration thereon, on behalf of said Grantee. Presented by Thomas Curran, Register of Sasines. Lib. 33. 112.

33 (No. 5) Apr. 15, 1904. 10-11. Not. Instrument, Trustees of deceased ALEXANDER BROWN LAWSON, Farmer, Clynelish Farm, Brora,-of (1) to extent of £29, 10s., Bond (dated 23rd Oct., and recorded in this Register 20th Dec. 1888) for £80, and (2) to extent of £20, 10s., Bond (dated 13th, and recorded in this Register 20th Jul. 1889) for £30, both by Alexander Sutherland, Flesher, Brora, to Trustees of North of Scotland Heritable Investment Company, Inverness,-over Piece of ground [832 square Yards, part of Earldom and Estate of SUTHER-LAND], in Village of BRORA and Parish of Clyne, described in Feu Ch. to said Alexander Sutherland, recorded in this Register 3rd Jul. 1888;—on Extract Gen. Trust Disp. and Settl., dated 15th May 1899, and, with Codicils, registered in Books of Council and Session 29th Jan. 1900, by said Alexander Brown Lawson; with Warrant of Registration thereon, on behalf of said first mentioned Trustees. Presented by Thomas Curran, Register of Sasines. Lib. 33. 124.

34 (No. 1) Apr. 19. 1904. 10-11. Feu Ch. by CROMARTIE, DUKE AND EARL of SUTHER-LAND-To William Gordon, Gardener, Cambusmore, The Mound, and Lina Munro Gordon residing at 57 Montpelier Park, Edinburgh, widow, --of 713 square Yards of ground, on which a Dwelling House, &c. have been erected, bounded on south east by MAIN STREET of Village of GOLSPIE, being part of Entailed Earldom and Estate of SUTHER-LAND, in Parish of Golspie, --reserving Minerals. Dated Mar. 21, 1904; with Warrant of Registration thereon, on behalf of said Grantees. Presented by Thomas Curran, Register of Sasines. Lib, 33, 127.

35 (No. 1) Apr. 23. 1904. 10-11. Feu Ch. by CROMARTIE, DUKE AND EARL OF SUTHER-LAND-To Donald Calder, Carpenter, Clashmore, Dornoch, -of 1841 square Yards of ground, bounded on south west by Public Road from Dornoch to Evelix, being part of Entailed Earldom and Estate of SUTHERLAND, in Burgh and Parish of DORNOCH,-reserving Minerals. Dated Mar. 21, 1904; with Warrant of Registration thereon, on behalf of said Grantee. Presented by Thomas Curran, Register of Sasines. Lib. 33. 134.

36 (No. 1) Apr. 27. 1904. 10-11. Bond for £100, and Disp. in security, by JOHN ROSS, General Merchant, Dornoch—To William Sutherland Fraser, Draper there,—of 1 Rood 8 poles 28 square yards of ground [bounded on west partly by DOG STREET and on east by Dornoch Burn], described in Feu Ch. to said Granter, recorded in this Register 31st Mar. 1898, being part of Estate of BALLOAN, in Burgh and Parish of DORNOCH. Dated Apr. 26, 1904; with Warrant of Registration thereon, on behalf of said Grantee. Presented by T. Crossan, Register of Sasines. Lib, 33, 140.

32 (No. 4) Apr. 15. 1904. 10-11. Feu Ch. by CROMARTIE, DUKE AND EARL OF SUTHER-LAND-To William Campbell, Blacksmith, Golspie, --of 466 square Yards of ground, bounded on south east by MAIN STREET, GOLSPIE, being part of Entailed Earldom and Estate of SUTHERLAND, in Parish of Golspie, --reserving Minerals. Dated Mar. 21 and 29, 1904; with Warrant of Registration thereon, on behalf of said Grantee. Presented by Thomas Curran, Register of Sasines. Lib. 33, 118. 37 (No. 1) May 3. 1904. 10-11. Feu Ch. by CROMARTIE, DUKE AND EARL OF SUTHER-LAND-To County Council of County of Sutherland, as coming in place of Commissioners of Supply of said County (in right of Lease, recorded in Register of Sasines for Sutherlandshire, &c. 28th Nov. 1867, by deceased George Granville William Sutherland Leveson Gower, Duke and Earl of Sutherland, to William Polson, so far as regards the 2 Lots second and third therein described in virtue of Assig. to Heritors and Commissioners of Supply of said County, recorded in said Register 8th Jan. 1868, and which Lease said County Council have renounced to the extent foresaid by Ren. to be delivered of even date with said Feu Ch.),---\*of 6231 square Yards of ground, bounded on south by SUTHERLAND STREET, being part of Entailed Earldom

and Estate of SUTHERLAND, in Village of HELMSDALE and Parish of Kildonan,-reserving Minerals. Dated Mar. 21, 1904; with Warrant of Registration thereon, on behalf of said County Council. Presented by T. Crossan, Register of Sasines.

Lib. 33. 142.

38 (No. 1) May 13. 1904. 10-11. Disp. by ELIZABETH HOYES or TAYLOR residing in Dornoch, widow, with consent of John Mackay, 25 Lutton Place, Edinburgh-To Catherine Munro or Mackay, wife of said John Mackay,-of 935 square Yards of ground, bounded on south by a new Road, being part of Earldom and Estate of SUTHERLAND, in Burgh and Parish of DORNOCH. Dated Apr. 27 and 29, 1904; with Warrant of Registration thereon, on behalf of said Grantee. Presented by T. Crossan, Register of Sasines.

Lib. 33. 148,

 $\mathbf{39}$ (No. 1) May 14. 1904. 10-11. Not. Instrument, Trustees of deceased Rev. JOHN FORBES MITCHELL COCK, D.D., Minister of Parish of Rathen,of Bond (dated 28th Nov., and recorded in this Register 8th Dec. 1879) for £100, by Joseph Strachan residing at Tulloch of Rosehall, Parish of Creich, to said John Forbes Mitchell Cock,-over 50 Acres, Lot 30 on Plan, bounded on north by new branch Road, being part of lands of ROSEHALL, at TULLOCH of ROSEHALL, in Parish of Creich;—on Extract Deed of Assump. and Convey., dated 15th and 18th, and registered in Books of Council and Session 20th Feb. 1904; Extract Minute of Resig., dated 20th, and registered in Books of Council and Session 24th Feb. 1904; Extract Minute of Resig., dated 25th, and registered in Books of Council and Session 27th Feb. 1904; with Warrant of Registration thereon, on behalf of said Trustees. Presented by T. Crossan, Register of Sasines.

Lib. 38, 150.

40 (No. 1) May 16. 1904. 10-11. Disp. by DONALD MACKAY, Police Constable, Doruoch-To Alexander Moore of Acharrie, Creich, Butcher, —of Lot of ground [364 square Yards] in ST. GILBERT STREET, described in Feu Ch. to said Granter, recorded in this Register 20th Feb. 1902, in Burgh and Parish of DORNOCH.

of Sasines.

Lib. 38, 154.

Dated May 14, 1904; with Warrant of Registration thereon,

on behalf of said Grantee. Presented by T. Crossan, Register

(No. 2) May 16. 1904. 10-11. 41 Bond for £240, and Disp. in security, by ALEXANDER MOORE of Acharrie, Creich, Butcher-To Harriet Hamilton Kydd, 232 Darnley Street, Pollokshields, Glasgow,-of the subjects in the immediately preceding Minute. Dated May 14, 1904; with Warrant of Registration thereon, on behalf of said Grantee. Presented by T. Crossan, Register of Sasines.

Lib. 33. 155.

2

(No. 3) May 16. 1904. 10-11. Bond for £260, and Disp. in security, by DR. RICCARDO STEPHENS, Brora-To John James Galletly, S.S.C., Edin-burgh,-of 3039 square Yards of ground, with Buildings thereon, bounded on south west by Road to Brora Golf Links and on north west by a Road, being part of Earldom and Estate of SUTHERLAND, at EAST BRORA, in Parish of Clyne. Dated May 9, 1904; with Warrant of Registration thereon, on behalf of said Grantee. Presented by R. G. Hyndman Caie, Writer, Edinburgh. Lib. 33. 160,

STEPHENS, Brora-To Trustees of deceased James Dodds, formerly Factor to Countess of Rothes at Leslie, residing latterly at Allandale, Bridge of Allan,—of the subjects in the immediately preceding Minute,—declaring that said Boud and the Bond in the immediately succeeding Minute shall rank pari passu. Dated May 9, 1904; with Warrant of Registration thereon, on behalf of said Grantees. Presented by R. G. Hyndman Caie, Writer, Edinburgh.

Lib. 33. 162.

(No. 5) May 16. 1904. 10-11. Bond for £540, and Disp. in security, by Dr. RICCARDO STEPHENS, Brora-To Jessie Gloag or Grasby, widow, residing at Jock's Lodge, Kinnoull, Perth,—of the subjects in the two immediately preceding Minutes,—under declaration as to ranking. Dated May 9, 1904; with Warrant of Regis-tration thereon, on behalf of said Grantee. Presented by R. G. Hyndman Caie, Writer, Edinburgh. Idb. 33, 165

LAb. 33. 165.

45 (No. 6) May 16. 1904. 10-11. Disch. by JOHN JAMES GALLETLY, S.S.C., Edinburgh,— disburdening of Cash Credit Bond (dated 29th Aug., and recorded in this Register 8th Sept. 1903) for £650, by Dr. Riccardo Stephens, Brora,—the subjects in the three immedi-ately preceding Minutes. Dated Apr. 13, 1904; with War-rant of Registration thereon, on behalf of said Dr. Riccardo Stephens. Presented by R. G. Hyndman Caie, Writer, Edinburgh.

Lib. 33. 168.

(No. 1) May 17. 1904. 46 10 - 11. Bond for £80, and Disp. in security, by JOHN SANDISON MATHESON, Plumber, Helmsdale—To North of Scotland Heritable Investment Company, Inverness,—of 7860 square Feet of ground, bounded on north by OLD CAITHNESS ROAD and on east by LILLESHALL STREET, being part of Earldom and Estate of SUTHERLAND, in Village of HELMSDALE and Parish of Kildonan. Dated Apr. 29, 1904; with Warrant of Registration thereon, on behalf of said Grantee. Presented by T. Crossan, Register of Sasines.

Lib. 33. 170.

(No. 2) May 17. 1904. 47 12 - 1Assig. by Trustees of deceased Rev. JOHN FORBES MITCHELL COCK, D.D., Minister of Parish of Rathen-To David Shaw, Agent for Caledonian Banking Company, Limited, Bonar Bridge,—of Bond (dated 28th Nov., and recorded in this Register 8th Dec. 1879) for £100, by Joseph Strachan, residing at Tulloch of Rosehall, to said John Forbes Mitchell Cock,—and also 50 Acres, Lot 30 on Plan, bounded on north by new branch Road, being part of lands of ROSEHALL, at TULLOCH of ROSEHALL, in Parish of Creich. Dated May 14, 1904; with Warrant of Registration thereon, on behalf of said Assignee. Presented by T. Crossan, Register of Sasines.

Lib. 33. 172.

### 1904.

(No. 4) May 16. 1904. 10-11. 43 Bond for £200, and Disp. in security, by DR. RICCARDO 48 (No. 1) May 20. 1904. 10-11. Feu Ch. by PROVOST, MAGISTRATES AND COUNCIL LORS OF ROYAL BURGH OF DORNOCH, with a consent -To Thomas Munro, Carpenter, Carnaig Street, Dornoch,of 499 square Yards of land, bounded on north by CARNAIG STREET, on east by a common Lane or Passage and on south by Lane or Roadway to Ladies Golf House and Sea Shore, being part of Burgh lands of DORNOCH, in LITTLETOWN of Dornoch and Burgh of Dornoch, - reserving Minerals. Dated Apr. 7 and May 10, 1904; with Warrant of Registration thereon, on behalf of said Grantee. Presented by T. Crossan, Register of Sasines. Lib. 33, 176.

(No. 1) May 26. 1904. 10-11. 49 Assig. by Executors of ALEXANDER MACKENZIE, Hotelkeeper, Commercial Hotel, Bonar Bridge-To Trustees of late William Forbes, Farmer, Flode, to extent of £150,-of Bond (dated 24th Feb., and recorded in this Register 1st Mar. 1900) by John Bell, Saddler, Dornoch, to Moderator of Kirk Session of Parish of Dornoch, for £250, and said Alexander Mackenzie, for £150,—and also (I.) 290 square Yards of ground, with Shop, Dwelling House, &c. thereon, bounded on south west by CASTLE STREET and on north east by ST. GILBERT STREET, being part of Earldom and Estate of SUTHERLAND, in Burgh and Parish of DORNOCH, and (II.) 680 square Yards of ground, with Shop, Dwelling House, &c. thereon, bounded on north by Main Street of said Burgh. Dated May 10, 1904; with Warrant of Registration thereon, on behalf of said Assignees. Presented by T. Crossan, Register of Sasines. Lib, 33. 182.

49-58

(No. 1) May 28. 1904. 50 10—11. Not. Instrument, DONALD MACMILLAN, Excise Officer, Bankier Villa, Castlecary,-of 20 Poles 23 yards of ground, whereon a Dwelling House was in course of erection, bounded on south by Parliamentary Road from Bonar-Bridge to Portnalick, being part of Entailed Estate of SKIBO, at BONAR-BRIDGE, in Parish of Creich;—on Feu Con., dated 19th Apr. and 3rd May 1852, between George Dempster of Skibo, and Alexander Murray, Carpenter, Invershin; Assig., dated 30th Oct. 1863, by said Alexander Murray, to Duncan Macmillan, Preventiveman, Bonar-Bridge; and Extract Decr. of Gen. Serv., dated 19th, and recorded in Chancery 25th Apr. 1904, of said Donald Macmillan, as heir to his father said Duncan Macmillan; with Warrant of Registration thereon, on behalf of said Donald Macmillan. Presented by T. Crossan, Register of Sasines.

Lib. 33, 186.

(No. 1) Jun. 16. 1904. 10-11. Assig. by Trustees of deceased ALEXANDER BROWN LAWSON, Farmer, Clynelish Farm, Brora-To Barbara Melville or Sutherland, Riverside Cottage, Brora,-of (1) to extent of £29, 10s., Bond (dated 23rd Oct., and recorded in this Register 20th Dec. 1888) for £80, and (2) to extent of £20, 10s., Bond (dated 13th, and recorded in this Register 20th Jul. 1889) for £30, both by Alexander Sutherland, Flesher, Brora, to Trustees of North of Scotland Heritable Investment Company,—over Piece of ground [832 square Yards], described in Feu Ch. to said Alexander Sutherland, recorded in this Register 3rd Jul. 1888, in Village of BRORA and Parish of Clyne. Dated Jun. 2 and 8, 1904; with Warrant of Registration thereon, on behalf of said Assignee. Presented by T. Crossan, Register of Sasines.

Lib. 33. 190.

52 (No. 1) Jun. 27. 1904. 10-11. Bond for £150 by ALEXANDER SUTHERLAND, Shoe-maker, Brora, and his wife WILLIAMINA GUNN or SUTHERLAND, and Disp. in security by her and him-To Inverness Investment and Permanent Building Society,-of 777 square Yards of ground, bounded on north east by Public Road to Helmsdale, being part of Earldom and Estate of SUTHERLAND, at BRORA, in Parish of Clyne. Dated

in said Bond. Dated Jun. 16, 1904; with Warrant of Registration thereon, on behalf of said spouses. Presented by T. Crossan, Register of Sasines.

Lib. 33. 195.

54 (No. 1) Jul. 6. 1904. 10-11. Disch. by HENRIETTA WILSON or MURRAY, and her husband DAVID MURRAY, 2 St. Anne Circus, Hornsey, London, N.,—disburdening of Bond (dated 21st, and recorded in this Register 25th Oct. 1902) for £143, by James Wilson and David Wilson, Bakers and Grocers, Golspie, -(I.) 280 square Yards of ground, bounded on north west by MAIN STREET of Village of GOLSPIE and on south west by a Public Lane to the Shore, and (II.) 596 square Yards of ground, bounded on north west by said Street, on north east by a Road or Lane, on south east by said Street, on north east south west partly by said I subjects, and partly by said Public Lane, being parts of Earldom and Estate of SUTHER-LAND, in Parish of Golspie. Dated Jun. 30, 1904; with Warrant of Registration thereon, on behalf of said James Wilson and David Wilson. Presented by T. Crossan, Register of Sasines.

Lib. 33. 197

55 (No. 1) Jul. 12. 1904. 2-3. Bond for £200 by THOMAS MACKENZIE, formerly Merchant and Postmaster, Lochinver, and residing formerly at 35 Scotland Street, Edinburgh, now at 22 London Street there, and MARGARET MACKENZIE or MACKENZIE, spouses-To the Standard Property Investment Company, Limited, having their registered Office in Edinburgh, and in security, inter alia, Disp. by said Margaret Mackenzie or Mackenzie, with consent of and by her said husband,-of, inter alia, Lot of ground, with Buildings thereon, to the north of the Road from Lochinver Bridge to Badidarroch, at INVER, in Parish of Assynt, being the subjects described in Feu Ch. to said Margaret Mackenzie or Mackenzie, recorded in this Register 3rd Jul. 1888 [see Minute No. 118, 3rd Jul. 1888]. Dated Jul. 12, 1904; with Warrant of Registration thereon, on behalf of said Company. Presented by John Hogg, Writer, Edinburgh.

Lib. 33, 198.

[The Writ in the immediately preceding Minute is engrossed at length in the 4408th Book of the Division of this Register applicable to the County of Edinburgh, commencing on folio 118 .]

56 (No. 1) Jul. 19. 1904. 10-11. Disp. by CROMARTIE, DUKE AND EARL OF SUTHER-LAND-To County Council of Sutherland,-of (as Site for Pier or Boatslip) said Granters right and interest in Piece of ground and Foreshore extending to 2 Roods 15 poles, being part of Entailed Estate and Country of REAY, at DROMAN, in Parish of Eddrachilles,-reserving Minerals. Dated Jul. 7, 1904; with Warrant of Registration thereon, on behalf of said County Council of County of Sutherland. Presented by Alex. Smith, Register of Sasines.

Lib. 34. 3.

19(

squa STR

Earl Pari 1904 Gran

5 Feu LAI bou by Est ---r Reg by .

D C

Ē R

E

and ratified Jun. 9, 1904; with Warrant of Registration thereon, on behalf of said Grantee. Presented by T. Crossan, Register of Sasines.

Lib, 33. 192.

53 (No, 1) Jul. 2. 1904. Disch. by STANDARD PROPERTY 10—11. INVESTMENT COMPANY, LIMITED, Edinburgh,-disburdening of Bond (dated 9th and 15th, and recorded in this Register 26th Sept. 1898) for £100, by Williamina Gunn or Sutherland and her husband Alexander Sutherland, Shoemaker, Brora,-the subjects [777 square Yards of ground, bounded on north east by Public Road to Helmsdale, at BRORA,] described 57 (No. 1) Aug. 6. 1904. 10-11. Feu Ch. by CROMARTIE, DUKE AND EARL OF SUTHER. LAND-To Donald Macdonald, Labourer, Golspie,-of 770 square Yards of ground, bounded on south east by Public Road from Golspie to Little Ferry, being part of Entailed Earldom and Estate of SUTHERLAND, near Golspie Railway Station, in Parish of Golspie,-reserving Minerals. Dated Mar. 21, 1904; with Warrant of Registration thereon, on behalf of said Grantee. Presented by Alex. Smith, Register of Sasines.

### Lib. 34, 5.

58 (No. 1) Aug. 8. 1904. 10-11. Feu Ch. by CROMARTIE, DUKE AND EARL OF SUTHER-LAND-To James Matheson, Chemist, Golspie,-of 5092 square Yards of ground, bounded on south by MAIN

STREET and on west by a Lane, being part of Entailed Earldom and Estate of SUTHERLAND, in Village and

Parish of GOLSPIE,-reserving Minerals. Dated Jul. 5,

Lib, 34, 11,

59 (No. 2) Aug. 8. 1904. 10-11. Feu Ch. by CROMARTIE, DUKE AND EARL OF SUTHER-LAND-To Hugh Grant (sometime jun.), Shoemaker, Golspie, --of 591 square Yards of ground, with Buildings thereon, bounded on south by MAIN STREET and on east partly by a Lane or Passage, being part of Entailed Earldom and Estate of SUTHERLAND, in Village and Parish of GOLSPIE, --reserving Minerals. Dated Jul. 23, 1904; with Warrant of Registration thereon, on behalf of said Grantee. Presented by Alex. Smith, Register of Sasines.

Lib. 34, 17.

60 (No. 3) Aug. 8. 1904. 10-11. Disp. by ROBERT JAMES FRASER, Commercial Traveller, Claremont Cottage, Alloa, FREDERICK SIMON FRASER, Fishery Officer, 15 Mount Stuart Road, Rothesay, and DONALD ROSS FRASER, Fishcurer, Helmsdale — To George Ross, Hotelkeeper, Helmsdale,—of 1114 square Yards of ground, bounded on south and south west partly by a Lane and partly by Public Road to Kildonan and on east and north east by said Public Road, being part of Earldom and Estate of SUTHERLAND, in Village of HELMSDALE and Parish of Kildonan. Dated Jul. 26 and 27 and Aug. 1, 1904; with Warrant of Registration thereon, on behalf of said Grantee. Presented by Alex. Smith, Register of Sasines.

Lib. 34, 2**3**.

61 (No. 4) Aug. 8. 1904. 10-11. Disp. by ROBERT JAMES FRASER, Commercial Traveller, Claremont Cottage, Alloa, FREDERICK SIMON FRASER, Fishery Officer, 15 Mount Stuart Road, Rothesay, and DONALD ROSS FRASER, Fishcurer, Helmsdale—To George Ross, Hotelkeeper, Helmsdale,—of 2½ Acres of ground, with Buildings thereon, bounded on south by Public Road from Helmsdale to Kildonan, being part of Earldom and Estate of SUTHER-LAND, at KILPHEDER, in Parish of Kildonan, with access by Private Road on west. Dated Jul. 26 and 27 and Aug. 1, 1904; with Warrant of Registration thereon, on behalf of said Grantee. Presented by Alex. Smith, Register of Sasines.

Lib. 34. 25.

62 (No. 5) Aug. 8. 1904. 10-11. Feu Ch. by CROMARTIE, DUKE AND EARL OF SUTHER-LAND—To George Ross, Hotelkeeper, Commercial Hotel, Helmsdale,—of 854 square Yards of ground, bounded on south west by DUNROBIN STREET and on west by Public Road to Kildonan, being part of Entailed Earldom and Estate of SUTHERLAND, in Village of HELMSDALE and Parish of Kildonan,—reserving Minerals. Dated Jul. 23, 1904; with Warrant of Registration thereon, on behalf of said north east by said Public Road; (III.) Piece of ground, bounded on north by and extending 158 Feet 2 inches along Sutherland Street and on west by and extending 114 Feet along Public Road from Heimsdale to Kildonan, being part of subjects [1960 square Yards of ground, bounded on east by Lilleshall Street] described in Feu Ch. to said Granter, recorded in this Register 26th Nov. 1888, all in Village of HELMSDALE; and (IV.)  $2\frac{1}{2}$  Acres of land, bounded on south by said last mentioned Public Road, at Kilpheder, with access by Private Road on west, being all parts of Earldom and Estate of SUTHERLAND, in Parish of Kildonan, with Houses, &c. on said whole subjects, declaring that said Bond and the Bond in the immediately succeeding Minute shall rank pari passu. Dated Aug. 4, 1904; with Warrant of Registration thereou, on behalf of said Grantees. Presented by Alex. Smith, Register of Sasines.

Lib. 34. 34.

64 (No. 7) Aug. 8. 1904. 10-11. Bond for £400, and Disp. in security, by GEORGE ROSS, Hotelkeeper, Helmsdale—To Archibald Argo, Solicitor and County Clerk, Golspie,—of the subjects in the immediately preceding Minute,—under declaration as to ranking. Dated Aug. 4, 1904; with Warrant of Registration thereon, on behalf of said Grantee. Presented by Alex. Smith, Register of Sasines.

Lib. 34. 39.

65 (No. 1) Aug. 19. 1904. 12-1. Bond for Cash Credit of £100, and Disp. in security, by WILLIAM ROSS, Bootmaker, East Clyne, Brora-To British Linen Company and their Governor, Deputy Governor and Directors,-of 124 square Yards of ground, with Buildings thereon, bounded on south west by CASTLE STREET, DORNOCH, on north west by Public Road leading into St. Gilbert Street and on north east by ST. GILBERT STREET, being part of Earldom and Estate of SUTHER-LAND, in Parish of Dornoch. Dated Aug, 16, 1904; with Warrant of Registration thereon, on behalf of said Grantees. Presented by C. Jones, Writer, Edinburgh.

Lib. 34. 44.

66 (No. 1) Aug. 20. 1904. 10-11. Feu Ch. by ANDREW CARNEGIE of Skibo, and LOUISE WHITFIELD or CARNEGIE, spouses—To George Main, Fishery Manager, Bonar Bridge,—of ‡ Acre of ground, bounded on east by Public Road from Bonar Bridge to Dornoch and on west by Bank of River Kyle, being part of Estate of SKIBO, to south of Village of BONAR BRIDGE, in Parish of Creich,—reserving Minerals and under declaration that said Grantee shall have no right of Property in or servitude over said Bank of River Kyle and of access to said River. Dated Jul. 22, 1904; with Warrant of Registration thereon, on behalf of said Grantee. Presented by T. Crossan, Register of Sasines.

Lib. 34, 50,

59 - 67

1904.

Grantee. Presented by Alex. Smith, Register of Sasines.

Lib. 34. 26.

63 (No. 6) Aug. 8. 1904. 10-11. Bond for £1100, and Disp. in security, by GEORGE ROSS, Hotelkeeper, Helmsdale — To Trustees of late Charles MacLean, Draper, Golspie,—of (I.) 854 square Yards of ground, bounded on south west by DUNROBIN STREET and on west by Public Road to Kildonan, (II.) 1114 square Yards of ground, bounded on south and south west partly by a Lane and partly by said Public Road and on east and 67 (No. 1) Sept. 15. 1904. 10-11. Disch. by STANDARD PROPERTY INVESTMENT COMPANY, LIMITED, Edinburgh,—disburdening of (1) Bond (dated 27th Aug., and recorded in this Register 13th Sept. 1900) for £100, and (2) Bond, (dated 3rd, and recorded in this Register 6th Dec. 1900) for £50, both by deceased Robert Ross, Commercial Traveller, 560 New Keppochhill Road, Glasgow,—431 square Yards of ground, with Buildings thereon, bounded on north by DUNROBIN STREET, HELMSDALE, on east by a Lane and on south by a back Road, being part of Earldom and Estate of SUTHERLAND, in Parish of Kildonan. Dated Sept. 6, 1904; with Warrant of Registration thereon, on behalf of Alexander Hugh Ross residing at Dunrobin Street, Helmsdale. Presented by T. Crossan, Register of Sasines.

Lib. 34. 53.

68 (No. 1) Sept. 16. 1904. 10-11. Feu Ch. by CROMARTIE, DUKE AND EARL OF SUTHER-LAND-To Grace Ross MacLeod, Postmistress, Tongue,of 1155 square Yards of ground, bounded on east by Public Road and on north by a Lane, being part of Entailed Estate and Country of REAY, in Village and Parish of TONGUE, -reserving Minerals. Dated Jul. 26, 1904; with Warrant of Registration thereon, on behalf of said Grantee. Presented by T. Crossan, Register of Sasines.

Lib. 34. 55.

69 (No. 1) Sept. 17. 1904. 10-11. Disch. by SCOTTISH METROPOLITAN LIFE ASSURANCE COMPANY, LIMITED, Edinburgh, formerly THE SCOTTISH METROPOLITAN LIFE ASSURANCE COMPANY,—disburdening of Bond (dated 19th, and recorded in this Register 24th Nov. 1898) for £100, by deceased John MacBeth, retired Sergeant (sometime designed Sergeant Instructor of Volunteers), who resided at Ajmere Cottage, Dornoch,—Lease (dated 20th May and 10th Jul. 1879, and recorded in this Register 15th May 1880) by deceased George Granville William Sutherland Levesou Gower, Duke and Earl of Sutherland,-of 6750 square Feet of ground, bounded on north by Public Road from Dornoch to Meikle Ferry, being part of Earldom and Estate of SUTHERLAND, in Burgh and Parish of DORNOCH. Dated Sept. 7, 1904; with Warrant of Registration thereon, on behalf of Margaret M<sup>o</sup>Dougall or MacBeth residing at Ajmere Cottage foresaid, widow and Executrix of said John MacBeth. Presented by T. Crossan, Register of Sasines.

Lib. 34. 62.

(No. 1) Sept. 26. 1904. 70 10-11. Bond for £100, and Disp. in security, by ALEXANDER MACANGUS, JAMES MACANGUS and WILLIAM MAC-ANGUS, Fishermen, Helmsdale—To Donald Sutherland, Proncy House there,—of 707 square Yards of ground, with Buildings thereon, bounded on south west by SUTHER-LAND STREET, HELMSDALE, being part of Earldom and Estate of SUTHERLAND, in Parish of Kildonan. Dated Sept. 22, 1904; with Warrant of Registration thereon, on behalf of said Grantee. Presented by T. Crossan, Register of Sasines.

Lib. 84, 64,

71 (No. 1) Oct. 3. 1904. 10-11. Bond for £180, and Disp. in security, by ROBERT M<sup>c</sup>LEOD, Shoemaker, Golspie—To Alfred Newton Macaulay, Solicitor there,—of 470 square Yards of ground, with Buildings thereon, bounded on south east by the Street, being part of Earldom and Estate of SUTHERLAND, in Village and Parish of GOLSPIE. Dated Sept. 30, 1904; with Warrant of Baristmition thereon on babelie of said Grantee. Presented of Registration thereon, on behalf of said Grantee. Presented by T. Crossan, Register of Sasines,

Lib. 34. 66.

(No. 1) Oct. 7. 1904. 10-11. Disp. by WILLIAM MUNRO, Mason, Dornoch-To Mar-part of Earldom and Estate of SUTHERLAND, in Burgh and Parish of DORNOCH. Dated Sept. 26, 1904; with Warrant of Registration thereon, on behalf of said Grantce. Presented by T. Crossan, Register of Sasines.

23rd Oct., and recorded in this Register 20th Dec. 1888) for £80, by Alexander Sutherland, Flesher, Brora, to Trustees of North of Scotland Heritable Investment Company,—and also Piece of ground [832 square Yards], described in Feu Ch. to said Alexander Sutherland, recorded in this Register 3rd Jul. 1888, in Village of BRORA and Parish of Clyne. Dated Oct. 24, 1904 ; with Warrant of Registration thereon, on behalf of said Assignee. Presented by T. Crossan, Register of Sasines.

Lib. 34. 70.

1904.

74 (No. 1) Nov. 4. 1904. 10-11. Not. Instrument, GRACE BAIN MCKENZIE or MATHE-SON residing at Fountain Road, Golspie, widow of Thomas Matheson, Carpenter, Golspie,—of 683 square Yards of ground, bounded on north east by FOUNTAIN ROAD, GOLSPIE, and on south east by a Road, being part of Earldom and Estate of SUTHERLAND, in Parish of Golspie; —on Extract Will, dated 2nd Jan. 1894, and recorded in Sheriff Court Books of Sutherland 27th Oct 1904, by said Thomas Matheson; and another Writ; with Warrant of Registration thereon, on behalf of said Grace Bain M<sup>o</sup>Kenzie or Matheson. Presented by T. Crossan, Register of Sasines.

Lib. 34. 72.

(No. 1) Nov. 15. 1904. 10-11. 75 Disch. by Curator bonis to HENRY GRANT MONCKTON, Lieut.-Commander, R.N., at present an inmate of James Murray's Royal Asylum, Perth,—*disburdening* of Bond (dated 20th, and recorded in this Register 27th Dec. 1901) for £1150, by Margaret Logan or Johnson, widow, and Margaret Johnson, both residing at Abden, Dornoch, to said Henry Grant Monckton, -(I.) 1 Acre of ground, bounded on south by Road to Grange and new Feus at Bishopfield and on west and north west by new back Road or Lane, and (II.) <sup>1</sup>/<sub>4</sub> Acre of ground, bounded on south east by Bishopfield New Road, on south west by said I subjects, and on north west by a back Road, in Bishopfield, with House called Abden, &c. on said subjects, being parts of Earldom and Estate of SUTHERLAND, in Burgh and Parish of DORNOCH. Dated Sept. 15, 1904; with Warrant of Registration thereon, on behalf of said Margaret Logan or Johnson and Margaret Johnson. Presented by T. Crossan, Register of Sasines. Lib. 34. 73.

. . . .

76 (No. 1) Nov. 16. 1904. 10-11. Disp. by GEORGE FINLAY MURRAY, Carpenter, Brora-To Kenneth Gordon, Merchant, Brora,-of 1269 square Yards of ground, with Buildings thereon, bounded on north west by Public Road from Golspie to Helmsdale and on south west, south east and north east by Public Roads, being part of Earldom and Estate of SUTHERLAND, in Village of BRORA and Parish of Clyne. Dated Nov. 11, 1904; with Warrant of Registration thereon, on behalf of said Grantee. Presented by T. Crossan, Register of Sasines. Lib. 34. 76.

190 78

Bona GOR Gowe bouu tion 1269

south on s SUT Date

on b of S:

Publ

78 Not. MA( on n on e Lot alon Maiı Esta

> GOI 189 Apr

witł Tru of S

8

Bor RO

bet

Ya fiel Eai in Bo An Ca Wa Hc Sa

Di

K

re

or

Sj ar no be B

W P

Lib. 34. 68.

77

73 (No. 1) Oct. 27. 1904. 10-11. Assig. by BARBARA MELVILLE or SUTHERLAND. Riverside Cottage, Brora-To Alfred Newton MacAulay, Solicitor, Golspie, to extent of £29, 10s.,-of Bond (dated

10-11 Bond for £100, and Disp. in security, by ADAM ARM-STRONG, Telegraph Superintendent, Flowerdale Villa, Greig Street, Inverness—To Annie Campbell, daughter of deceased Paul Campbell, Boot and Shoe Maker, Inverness,of (I.) 10,224 square Feet of ground, bounded on west by OLD CAITHNESS ROAD, being part of Earldom and Estate of SUTHERLAND, in Village of HELMSDALE and Parish of Kildonan, and (II.) 624 square Yards of ground, bounded on south by Old Caithness Road and on east partly by a Road, in East Helmsdale. Dated Nov. 29, 1904; with Warrant of Registration thereon, on behalf of said Grantee. Presented by T. Crossan, Register of Sasines. Lib. 34. 77.

(No. 1) Dec. 7. 1904.

(No. 1) Dec. 10. 1904. 78 10-11. Bond for £800, and Disp. in security, by KENNETH GORDON, Merchant, Brora—To Catherine Mackay Munro, Gower Street, Brora,—of (I.) 449 square Yards of ground, bounded on north by Public Road, on south by an Accommodation Road and on west by junction of said Roads, and (II.) 1269 square Yards of ground, bounded on north west by Public Road from Golspie to Helmsdale and on south west, south east and north east by Public Roads, with Buildings on said subjects, being all part of Earldom and Estate of SUTHERLAND, in Village of BRORA and Parish of Clyne. Dated Dec. 5, 1904; with Warrant of Registration thereon, on behalf of said Grantee. Presented by T. Crossan, Register of Sasines.

Lib. 34. 81.

(No. 1) Dec. 17. 1904. 79 10-11. Not. Instrument, Trustees and Executors of CHARLES MACLEAN, Draper, Golspie,-of (I.) Lot of ground, bounded on north by and measuring 83 Feet along MAIN STREET and on south by Road or Footpath along Sea Beach, and (II.) Lot of ground, bounded on west by and measuring 130 Feet along Stone Dyke between same and Road leading from Main Street to the Fountain, being parts of Earldom and Estate of SUTHERLAND, in Village and Parish of GOLSPIE; -- on Trust Disp. and Settl., dated 26th Jan. 1893, and registered in Books of Council and Session 8th Apr. 1904, by said Charles MacLean; and another Writ; with Warrant of Registration thereon, on behalf of said Trustees and Executors. Presented by T. Crossan, Register of Sasines.

Lib. 34, 82.

(No. 1) Dec. 20, 1904. 80 10 - 11. Bond for £350, and Disp. in security, by PETER MURRAY ROSS, Merchant, 9 Bread Street, London, E.C.—To Eliza-beth Hoyes or Taylor residing in Dornoch,—of 4980 square Yards of ground, bounded on north by new Road to Bishopfield from Dornoch to Little Ferry Public Road, being part of Earldom and Estate of SUTHERLAND at GALLOWSHILL, in Burgh and Parish of DORNOCH,-declaring that said Bond and Bond for £350 by said Granter, to Rev. Harry Angus Alexander Kennedy, D.Sc., Minister of U.F. Church, Callander, shall rank pari passu. Dated Dec. 16, 1904; with Warrant of Registration thereon, on behalf of said Elizabeth Hoyes or Taylor. Presented by T. Crossan, Register of Sasines. Lib. 34. 85.

81 (No. 1) Dec. 22. 1904. 10-11. Disp. by Trustees of ALEXANDER MACKENZIE, Hotel Keeper, Commercial Hotel, Bonar-Bridge-To Betsy Ross residing there,-of (I.) 8 Poles 26 yards of ground, bounded on north by Parliamentary Road from Bonar Bridge to Spinningdale and on west and south by a Branch Roadway, and (IL) 47 Poles 18 yards 8 Feet of ground, bounded on north by Parliamentary Road from Bridge of Bonar to Creich, being part of Estate of SKIBO, all in Village of BONAR BRIDGE and Parish of Creich. Dated Dec. 9, 1904; with Warrant of Registration thereon, on behalf of said Grantee. Presented by T. Crossan, Register of Sasines.

(No. 1) Dec. 31. 1904. 10-11. Feu Ch. by CROMARTIÉ, DUKE AND EARL OF SUTHER-LAND-To Henrietta Reid Munro or Ross and her husband Andrew Ross, Ulbster Arms Hotel, Halkirk,-of 893 square Yards of ground, bounded on south west by GOWER STREET, on north west and north partly by Public Road from Loth to Golspie and on north east by a Public Lane, being part of Entailed Earldom and Estate of SUTHER-LAND, in Village of BRORA and Parish of Clyne,-reserving Minerals. Dated Dec. 22, 1904; with Warrant of Registration thereon, on behalf of said Grantees. Presented by T. Crossan, Register of Sasines.

Lib. 34, 92.

### 1904.

82 (No. 2) Dec. 22, 1904. 10 - 11Disp. by Trustees of ALEXANDER MACKENZIE, Hotelkeeper, Commercial Hotel, Bonar Bridge-To Betsy Ross residing there,—of 9 Falls 9 ells of ground, whereon a Dwelling House and Smithy were built, bounded on south by Firth or Kyle of Sutherland and on north by line along side of Road from Village of Bonar to the Kyle, near IRON BRIDGE OF BONAR, in Parish of Creich. Dated Dec. 9, 1904: with Warrant of Registration thereon, on behalf of said Grantee. Presented by T. Crossan, Register of Sasines.

Lib. 34. 90.

3

EDINBURGH : PRINTED BY NEILL & COMPANY, LIMITED, FOR HIS MAJESTY'S STATIONERY OFFICE.

## INDEX OF PERSONS.

### SUTHERLAND.

1905.ARGO DYKES BELL---Isabella, or Woodward, 1 BEST-John, 23 BRIDGEFORD-George, 21 BRITISH LINEN COMPANY, 47, 76 BRUCE-A D Donald, 9 John, 9 Katherine Hamilton, or Laurie, 65 Robert, 83 Robert Thomas Hamilton, Trustees of, 2, 65 ARGO---DEANS\_ Dorothea Mary, or Barrow, 44, 46 DONALDSON--Archibald, 75 BUCKLEY-Elizabeth, or Serjeantson, 26 William, 11 William, Trustees of, 11 Mary Thomasina Houston, or Reed,  $2\check{5}$ DORNOCH-Magistrates and Town Council of, 49 DYKE-Jean, or Struthers, Trustees of, 22

В  $\mathbf{C}$ BANNERMAN-Betsy, 80 Catherine, 80 CALEDONIAN BANKING COMPANY, Ena, or Henderson, 50 LIMITED, 16, 17 BARROW-CARNEGIE-Charles Deans, 42, 43, 44, 45, 46 Audrew, 24, 54 Louise, or Whitfield, 24, 54 Dorothea Mary, 28, 29, 30, 41, 42, 43, 45 COCK-Dorothea Mary, or Deans, 44, 46 Georgiana Amy, or Murray, 40 John James, 28, 29, 30, 41 COX (see COCK)

William Alston, 22 DYKES (see DYKE)—

1

Thomas, 22

2	FORBES	SUTHERLAND.	MORISON 1905
			M <sup>c</sup> DONALD—continued Georgina, 31 Isabella Jessie, 31 James, 81, 82, 83 Margaret, 31 Marg. 21
			Mary, 31 M <sup>c</sup> DONALD & SONS—
	${f F}$	I	D., 31 M°INNES—
	T, ,		Annie, or Macdonald, 31 M <sup>c</sup> INTOSH— George, 63, 67
			John, 63, 67
	n, 56, 57, 58, 77	INVERNESS INVESTMENT AND PERMANENT BUILDING SO- CIETY, 5, 79	Dolina, or Munro, 74 Elizabeth, or MacKay, 74 M <sup>c</sup> IVER—
	:		John, 3, 53 M <sup>c</sup> IVOR (see M <sup>c</sup> IVER) M <sup>c</sup> KAY—
			Andrew, 66 Angus, 64 Annie, or Smith, 49, 79
		K	Donald Hugh, 18 Elizabeth, or MacIntosh, 74 John, 37 Babart 22
			Robert, 33 Roderick, 79
	G	KENNEDY Harry Angus Alexander, 6	M <sup>c</sup> KENZIE Angus, 56, 58 M <sup>c</sup> KINTOSH (see M <sup>c</sup> INTOSH)
		John, 76 John, Executors of, 76	M <sup>c</sup> LEAN— Donald, 2, 34, 35 M <sup>c</sup> LEOD—
	garet, or Ross, 68	KID— Rosa Annat, 62 KYDD (see KID)	Donald, 22 Inger Marie, or Schiöler, 22 Robert Alexander, 22
Jane	erine Rose, or Witherby, 13 Georgina or Lyon, 13		M <sup>c</sup> PHERSON— Alexander, 73
HLLESI Char	les Macgregor, 10		
GRAHAI Ann 23	ie Orr, or Stewart, Trustees of,	L	
	es Dunstable (see James Dunster- lle)	~	
Jame Jane	es Dunsterville, Trustees of, 23 , or Milne, 36		$\mathbf{M}$
GRANT- Hugl GUN		LAURIE	
Will	iamina, or Munro, 21, 34 iamina, or Sutherland, 14 ee GUN)	No. 933 OF GRAND LODGE OF SCOTLAND, 59	MATHESON Donald, 24, 50, 61
ζ.		LYON- Alexander, 13 Jane Georgina, or Gilchrist, 13	Duncan, 7 Mary Ann, or Munro, 24 MATHIESON (see MATHESON)
		Kathleen Jane, 13	MELVILLE— John, 71
			MILL— Jane, or Graham, 36 MILLAR—
	Η		Agnes Wingate, or Salvesen, 78 Agnes Wingate, or Salvesen, Trustee of, 78
		$\mathbf{MAC} \ (\mathbf{see} \ \mathbf{M}^{\mathrm{c}})$	Eliza Paterson, 72 Robert, Trustees of, 70, 72, 78 Robert Gibson, 70

HAMILTON BRUCE (see BRUCE) HILL— Robert Robertson, 48 HENDERSON— Alexander William, 8 Ena, or Bannerman, 50 James Honeyman, 8 HOY— Elizabeth, or Taylor, 6 HOYES (see HOY) HUGH— John Ross, 15 William Ross, 15, 20

M<sup>c</sup>AULAY---Donaldina, 9 M<sup>c</sup>CULLOCH---Margaret, or Murray, 55 M<sup>c</sup>DONALD---Annie, 31 Annie, or Macinness, 31 George, 31

Mc

Robert, Trustees of, 70, 72, 78 Robert Gibson, 70 MILLER (see MILLAR) MILNE (see MILL) MONRO---Dolina, or MacIntosh, 74 Henrietta Reid, or Ross, 1 Jane Marion, 35 John, 74 Mary Ann or Mathieson, 24 Robert, 38, 39 Robert, Trustee of 27, 38, 39 Williamina, or Gunn, 21, 34 MOORE---William Gunn, 10 MORISON---Margaret, 60, 62

MORRISON (see MORISON) ROSS—continued SUTHERLAND—continued MUNRO (see MONRO) MURRAY— Donald, 20 Dora, 69 George Granville, Duke and Earl of, 51, 52 Alexandrina Grant Mackay, 12 George Granville William Suther-George, 40 Henrietta Reid, or Munro, 1 John, Fraser, 38, 39 John "Hugh," 15 Maggie Millar Mackay, 82 George, 12 land Leveson Gower, Duke and Earl of, 63, 67, 71 SUTHERLAND---Georgiana Amy, or Cox, 40 Grant, 47, 66 Jamesina Mackay, 12 County Council of, 4, 54 Margaret or Gallie, 68 Peter Murray, 6 Margaret, or McCulloch, 55 MURRELL-Elizabeth, or Shanlin, 68 Robert, 19 William, 68 William "Hugh," 15, 20 RYLE-Arthur Johnston, 81  $\mathbf{T}$ N TAYLOR---Elizabeth, or Hoyes, 6 S NATIONAL BANK OF SCOTLAND, Frank, 32 LIMITED, 7 James Benjamin, 32, 65 NORTH OF SCOTLAND HERITABLE INVESTMENT COMPANY, 61 NORTH OF SCOTLAND HERITABLE ST. DONAN LODGE, HELMSDALE INVESTMENT COMPANY, No. 933 HOLDING OF GRAND LIMITED, 53, 61 LODGE OF SCOTLAND, 59 SALVESEN-Agnes Wingate, or Miller, 78 Agnes Wingate, or Miller, Trustees of, 78 U Charles Emil, 78 Charles Emil, Trustees of, 78 SANDISON-P Helena Christina, 13 SCHIÖLER-Inger Marie, or MacLeod, 22 URQUHART-SERJEANTSON-Charles Henry, 16 POLSON-Elizabeth, or Buckley, 26 Ann, or Fraser, 39 SHANLIN-Elizabeth, or Murrell, 68 **Owen**, 68 SMITH---Alexander Patrick, 22 Annie, or Mackay, 49, 79 STANDARD PROPERTY INVEST-MENT COMPANY, LIMITED, 11,  $\mathbf{R}$ 31W STEWART-Annie Orr, or Graham, Trustees of, 23 James, Trustees of, 23 STRUTHERS-Jean, or Dykes, Trustees of, 22 REED (see REID) SUTHERLAND--WHITFIELD-Alexander, 14 Louise, or Carnegie, 24, 54 REID-Donald George, 36 WILSON-Mary Thomasina Houston, or Buck-David, 51, 52 James, 51, 52 Williamina, or Gunn, 14 ley, 25 ROSS-SUTHERLAND-Margaret, Executor of, 51, 52 Alexander, 22 Cromartie, Duke and Earl of, 4, 8, 18, 25, 26, 33, 37, 55, 59, 60, 63, 64, 67, 69, 73, 74, 75, 80 Cromartie Sutherland Leveson WITHERBY-Alexander Hugh, 19, 48 Arthur George, 13 Andrew, 1, 14 Catherine Norie, 68 Catherine Rose, or Gilchrist, 13 Gower, Duke and Earl of, 23, 70, WOODWARD-Charles Henry Augustus Frederick Lockhart, Sir, 3 72, 78 Isabella, or Bell, 1

SUTHERLAND.

1905.

MORRISON

1. 24.30

3

WOODWARD

## INDEX OF PLACES.

## SUTHERLAND.

1905.

ACHANY

EMBO

AOIIMI		
A Achany, 7 Allt Nah Atha Burn, 54 Ardens, 13 Argyle Street, 65	Braetongue, 37 Bridge Street, 12 Brora, 14, 47 — East 25, 26, 47 — Roads and Streets with proper names (see under initial letters) Brora to Helmsdale, Road from, 61, 71	Dornoch— — Bonar Bridge, Road to, from, 24 — Burgh Lands of, 49 — Evelix, Road to, from, 55 — Little Ferry, Road to, from, 30, 45 — Littletown of, Subjects in or about, 79 — Roads and Streets with proper names (see under initial letters) — Subjects in or about, 30, 33, 41, 44, 45, 46, 63 Dornoch Links, 29, 43, 44 Dunrobin Street, 19, 40, 48, 76
Argyle Terrace, 63, 67	Castle Street, 10, 64 Clashmore, 24 Croftmaidoch, 21, 60, 62	Е

Balloan, 2, 28, 34, 35, 42, 46 Balnagown, 3, 53 Balnastrone, 13 Bettyhill, 18 Bishopfield, 60, 62, 81, 82, 83 Bishopfield Road, 60, 62 Bonarbridge, 54 Braehead, Dornoch, 41, 46

В

Dalcharn, 18 Dog Street, 2, 28, 34, 35, 42

D

•

East (see under respective final or proper names) Embo, 5, 15, 20

1

<b>2</b>	FEULIN	SUTHERLAND.	WELL STREET 1905
	-		
	$\mathbf{F}$	$\mathbf{L}$	${f R}$
Feulin, 56	6, 57, 58, 77		
Fountain	Road, 75	Lairg, 31, 38, 39 Lairg to Golspie, Road from, 9, 11, 27, 38,	Reaninish, 13 Reay, 8, 37
		39 Lilleshall Street, 40	
		Litchfield Street, 76 Littletown, 29, 43, 44, 49	
		Lochinver, 56, 57, 58, 77 Lochlundie, 4	
	$\mathbf{G}$		
			$\mathbf{S}$
Gallowshi Gilchrist	ill, 6 Square, 2, 34, 35		
Golspie, J	Roads and Streets with proper names (see under initial letters)	M	St. Gilberts Street, 10
Gower Sta Grange, 6	reet, 1, 66 5		Salscraggie, 32 Shore Street, 76
Grange R Gruids, 7	oad, 63, 74		Skibo, 24, 54 Spinningdale—Spinziedale, 13
		Main Street, 51, 52, 69, 75 Migdale, Loch, 13	Station Road, 36 Stoer, 22
	•	11. June, 2000, 20	Sutherland, 4, 18, 23, 25, 26, 27, 33, 48 55, 59, 60, 63, 64, 67, 69, 70, 71
			72, 73, 74, 75, 77, 78, 80, 81, 82 83
			Sutherland Street, 40, 59, 68, 80
	$\mathbf{H}$		
		0	
TT l I			
Harbour : Helmsdal	e		
— Or	ast, 16, 17, 73 rd of Caithness, Road to, from, 73	Ospisdale (see Hospisdale)	$\mathbf{T}$
— Re	and Streets with proper names (see under initial letters)		
— Su Hospisdal	bjects in or about, 40, 59		Tongue, 8
ar ospisual	, 10		
		Р	
		-	

### $\mathbf{K}$

W

Kildonan, Strath of, 32 Kilpheder, 40

 $\overline{}$ 

Pittentrail, 9, 11 Portgower, 50, 61 Portgower Hill, Road to, 61 Pulrossie, 13

Wallace Street, 12 Well Street, 49, 79

### THERLAND.

## 1905.

1

1 (No. 1) Jan. 14. 1905. 10-11. Bond for £600 by ANDREW ROSS, Hotelkeeper, Ulbster Arms Hotel, Halkirk, and *Disp.* in security by him, and his wife HENRIETTA REID MUNRO or ROSS—To Isabella Woodward or Bell, widow, residing at Blythefield, Old Edin-burgh Road, Inverness,—of 893 square Yards of ground, with Buildings thereon, bounded on south west by GOWER STREET, on north west and north partly by Public Road from Loth to Golspie and on north east by a Public Lane, being part of Earldom and Estate of SUTHERLAND, in Village of BRORA and Parish of Clyne. Dated and ratified Jan. 2, 1905; with Warrant of Registration thereon, on behalf of said Grantee. Presented by Don. Stewart, Register of Sasines. Lib. 34. 98.

2 (No. 1) Jan. 17. 1905. 10-11. Feu Ch. by Trustees of late ROBERT THOMAS HAMIL-Feu Ch. by Trustees of late ROBERT THOMAS HAMIL-TON BRUCE, Merchant, Glasgow, formerly at 2 Lennox Street, Edinburgh, afterwards at Grange, Dornoch—To Donald M<sup>c</sup>Lean, Builder, Dornoch,—of 860 square Yards of ground, bounded on south by DOG STREET or GILCHRIST SQUARE, being part of Estate of BALLOAN, in Burgh and Parish of DORNOCH,—reserving Minerals. Dated Dec. 30, 1904, and Jan. 9, 1905; with Warrant of Registration thereon, on behalf of said Grantee. Presented by Don. Stewart, Register of Sasines. Lib. 34. 101. Lib. 34. 101.

(No. 1) Jan. 25. 1905. missioner for Sir CH. 10—11. HENRY Fen Ch. by C AUGUSTUS FREDERICK LOCKHART ROSS of Balnagown, Bart .--- To John MacIvor, Postrunner, residing at Rosehall, Invershin, Parish of Creich,—of Piece of ground, bounded on south east by and measuring 37 Yards along County Road from Lochinver to Lairg and Invershin, being part of lands and Barony of BALNAGOWN, in Parish of Creich. Dated Jan. 24, 1905; with Warrant of Registration thereon, on behalf of said Grantee. Presented by Don. Stewart, Register of Sasines. Lib. 34. 108.

SUTHERLAND, containing Disp.-To County Council of Sutherland as Local Authority of County of Sutherland,—of privilege of taking WATER from LOCH LUNDIE for purposes of Golspie Special Water Supply District, with right of laying down a 6 Inch Pipe for conveying Water from said Loch to Reservoir in Wood above the Farm of Rhives, over part of Enterior Enterior Supply District AVD in Desire Entailed Earldom and Estate of SUTHERLAND, in Parish of Golspie. Dated Jan. 7 and 13, 1905; with Warrant of Registration thereon, on behalf of said Grantee. Presented by Don. Stewart, Register of Sasines. Lib. 34. 112.

Lib. 34. 112.

5 (No. 1) Feb. 1. 1905. 10-11. Bond for £37, 10s., and Disp. in security, by HUGH GRANT, Mason, Embo, Dornoch—To Inverness Investment and Permanent Building Society,—of 797 square Yards of ground, bounded on south by Public Road from Dornoch to Emba heing meet of Farldom and Extern of SUTHER. to Embo, being part of Earldom and Estate of SUTHER-LAND, at EMBO, in Parish of Dornoch. Dated Jan. 31, 1905; with Warrant of Registration thereon, on behalf of said Society. Presented by Don. Stewart, Register of Sasines.

Lib. 34. 116.

(No. 1) Feb. 3. 1905. 10-11. Bond for £350, and Disp. in security, by PETER MURRAY ROSS, Merchant, 9 Bread Street, London, E.C.—To Rev. Harry Angus Alexander Kennedy, D.Sc., Minister of U.F. Church, Callander,—of 4980 square Yards of ground, bounded on north by new Road to Bishopfield from Dornoch to Littleferry Public Road, being formerly part of Earldom and Estate of SUTHERLAND, at GALLOWSHILL, in Burgh and Parish of DORNOCH,-declaring that said sum and the sum of £350 in Bond by said Granter to Elizabeth Hoyes or Taylor residing in Dornoch, shall rank pari passu. Dated Jan. 31, 1905; with Warrant of Registration thereon, on behalf of said Harry Angus Alexander Kennedy. Presented by Don. Stewart, Register of Sasines. Lib. 34. 118,

(No. 1) Jan. 26, 1905. 10--11. Right of Servitude by CROMARTIE, DUKE AND EARL OF

(No. 1) Feb. 7. 1905. 2-3.7 Bond for £33,000, and Disp. in security, by DUNCAN MATHESON of Achany and The Lews, residing at Lewis Castle, Stornoway, heir of entail in possession of the lands and others after mentioned-To National Bank of Scotland, Limited,-of, inter alia, lands and Estate of ACHANY, and lands, Estate and Barony of GRUIDS, all as described in Deed of Entail by Trustees of Sir James Matheson, recorded in this Register 18th Feb. 1885, and in which Deed of Entail said lands and others are declared to be designed and known by said names,-reserving power to Feu. Dated Jan. 28, 1905; with Warrant of Registration thereon, on behalf of said Grantee. Presented by James Milligan, Writer, Edinburgh.

Lib. 34, 121.

[The Writ in the immediately preceding Minute is engrossed at length in the 87th Book of the Division of this Register applicable to the County of Ross and Cromarty, commencing on folio 35 •

8 (No. 1) Feb. 9. 1905. 10-11. Feu Ch. by CROMARTIE, DUKE AND EARL OF SUTHER-LAND-To Alexander William Henderson of Bilbster, and James Honeyman Henderson, Bellevue, Parish of Wick, in conjunct fee,—of 748 square Yards of ground, bounded on west by the Public Road, being part of Entailed Estate and Country of REAY, in Village and Parish of TONGUE,reserving Minerals. Dated Jan. 26, 1905; with Warrant of Registration thereon, on behalf of said Grantees. Presented by Don. Stewart, Register of Sasines.

Lib. 34, 122.

(No. 1) Feb. 17. 1905. 10-11. Not. Instrument, DONALDINA MACAULAY, Pittentrail, Rogart,-of 910 square Yards of ground, bounded on south west by Public Road from Lairg to Golspie and on north west by an Occupation Road, being part of Earldom and Estate of SUTHERLAND, at PITTENTRAIL, in Parish of Rogart;-on Extract Will (containing Gen. Convey.), dated 15th Oct., and registered in Sheriff Court Books of Sutherland 9th Nov. 1904, by Donald Bruce, Merchant, Pittentrail, Rogart, formerly Dalmore, to his brother John Bruce, who resided with him; Extract Will, dated 11th Sept. 1896, and registered in said Sheriff Court Books 31st Jan. 1905, by said John Bruce, therein designed retired Merchant, Pittentrail, Rogart; and another Writ; with Warrant of Registration thereon, on behalf of said Doualdina Macaulay. Presented by Don. Stewart, Register of Sasines.

Lib. 34. 128.

10-11. (No. 1) Mar. 11. I905. 10Disp. and Assig., containing Disp. by WILLIAM GUNN MOORE, Tailor and Clothier, Dornoch-To Charles Macgregor Gillespie, Merchant there,-of 387 square Yards of ground, with Shops, Dwelling House, &c. thereon, bounded on south by CASTLE STREET and on north by ST. GILBERT'S STREET, being part of Earldom and Estate of SUTHERLAND, in Burgh and Parish of DORNOCH. Dated Mar. 8, 1905; with Warrant of Registration thereon, on behalf of said Grantee. Presented by Don. Stewart, Register of Sasines.

Lib. 34 130.

1905.

(No. 1) Mar. 29, 1905. 10-11. Disp. by GEORGE MURRAY, Carpenter, sometime in Dornoch, now at 27 Roman Camps, Uphall, son of Robert Murray, Postman, Dornoch-To said George Murray and Jamesina Mackay Murray, Lady's Maid, Invernevis, Fort William, and Alexandrina Grant Mackay Murray, Head Clerk, Fishers Hotel, Pitlochry, in conjunct fee and liferent,— of 260 square Yards of ground in BRIDGE STREET [bounded on west by Bridge Street, on south by a Street, and on east by WALLACE STREET, being part of Earldom and Estate of SUTHERLAND], in Burgh [and Parish] of DORNOCH, described in Feu Ch. to said Robert Murray, in liferent, and said Granter, in fee, recorded in this Register 4th Jul. 1898. Dated Mar. 25, 1905; with Warrant of Registration thereon, on behalf of said George Murray, Jamesina Mackay Murray and Alexandrina Grant Mackay Murray. Presented by Don. Stewart, Register of Sasines.

Lib. 34. 135.

(No. 1) Apr. 1. 1905. 1310-11. Bond for £1000, and Disp. in security, by Trustees of late JOHN REOCH GILCHRIST of Ospisdale, with consent of Catherine Rose Gilchrist or Witherby and her husband Arthur George Witherby residing at Hotel des Pins, Arcachon, France, Jane Georgina Gilchrist or Lyon and her husband Alexander Lyon, late of Acharoa, New Zealand, now residing at 114 Cambridge Street, Warwick Square, London S.W., and their daughter Kathleen Jane Lyon-To Helena Christina Sandison of Ashfield, Ayton, Berwickshire,-of (I.) Town and lands of HOSPISDALE or OSPISDALE, with Pendicle called Reaninish, (II.) Town and lands of Ardens, in Parish of Creich, and (III.) parts of lands of Spinningdale, being part of Estate of Pulrossie, consisting of the following Parcels, viz., (1) 7 Acres 3 roods 21 falls of Arable lands of Balnastrone on west side of Burn of Spinziedale, (2) 15 Acres 32 falls of Arable lands of Mains of Spinziedale, now called Spinningdale on east side of said Burn, (3) 2 Acres 2 roods 29 falls of Arable lands in occupation of . . . . . Miller, (4) additional part of lands of Spinziedale now called Spinningdale, consisting of 6 Acres 38 falls of ground to eastward of said Mains, 8 Acres 1 rood 31 falls of Pasture ground, and 7 Acres 26 falls of natural Woods extending in whole to 47 Acres 2 roods 21 falls, with Mill of Spenziedale thereon, all bounded on south by Kyle or Firth of Dornoch, on north partly by Road from Dornoch to Bonar by Loch Migdale and on east partly by Bay of Spinningdale, with the Minerals, in Parish of Creich, with right to Water of Loch of Migdale on lands and Estate of Skibo, and to Mill Dam of Corn Mill and Mill Streams, and privilege of Moss from Mosses in Estate of Pulrossie and right to Shores and Fishings thereto corresponding, and to Quarry Stones from lands of Pulrossie, Spinziedale or Estate of Skibo. Dated Mar. 4, 11, 15, 20, 28 and 29, 1905; with Warrant of Registration thereon, on behalf of said Grantee. Presented by Don. Stewart, Register of Sasines. Lib. 34, 136.

14 (No. 1) Apr. 5. 1905. 10-11. Bond for £161 by ALEXANDER SUTHERLAND, Shoemaker, Brora, and *Disp.* in security by WILLIAMINA GUNN or SUTHERLAND, wife of said Alexander Sutherland and him-To Andrew Ross, Ulbster Arms Hotel, Halkirk,-of 777 square Yards of ground, with Buildings thereon, bounded on north east by Public Road to Helmsdale, being part of Earldom and Estate of SUTHERLAND, at BRORA, in Parish of Clyne. Dated 8th and ratified 21st Mar. 1905; 1

Di

Es

lai D

Ro

N

Gl

by La

an

D

W Η

 $D_{i}$ 

Fe

with Warrant of Registration thereon, on behalf of said Grantee. Presented by Don. Stewart, Register of Sasines. Lib. 34. 143.

15 (No. 1) Apr. 12, 1905. 10-11. Disch. by JOHN ROSS "HUGH" Fisherman, Embo,-disburdening of Bond (dated 13th, and recorded in this Register 21st May 1901) for £180, by William Ross "Hugh,' Fisherman, Embo,-82 square Yards of ground, with Shop, Dwelling House, &c. thereon, bounded on south by the Street and on west by a Lane, being part of Earldom and Estate of

(No. 1) Mar. 16. 1905. 10 - 1111 Disch. by STANDARD PROPERTY INVESTMENT COM-PANY, LIMITED, Edinburgh,-disburdening of Bond (dated 28th Nov., and recorded in this Register 5th Dec. 1894) for £380, by deceased William Donaldson, Chemist, Brora,—the subjects [1533 square Yards of ground, bounded on south west by Public Road from Lairg to Golspie and on south by Public Road from Pittentrail to Sciberscross, being parts of Earldom and Estate of SUTHERLAND, at PITTENTRAIL, in Parish of Rogart] described in said Bond. Dated Mar. 9, 1905; with Warrant of Registration thereon, on behalf of Trustees of said William Donaklson. Presented by Don. Stewart, Register of Sasines. Lib. 34. 133. Stewart, Register of Sasines.

SUTHERLAND, in Village of EMBO and Parish of Dornoch. Dated Oct. 4, 1904; with Warrant of Registration thereon, on behalf of said William Ross "Hugh." Presented by Don. Stewart, Register of Sasines.

Lib. 34 146.

16 (No. 1) Apr. 19.,1905. 10-11. Disch. by CHARLES HENRY URQUHART, Agent at Dornoch for CALEDONIAN BANKING COMPANY, LIMITED,-disburdening of Bond (dated 11th and 14th, and recorded in this Register 23rd Jan. 1896) for £300, by Alexander Fraser, Baker, Helmsdale and others,-1200 square Yards of ground, at EAST HELMSDALE, in Parish of Kildonan, described in Feu Ch. to said Alexander Fraser, recorded in this Register 11th Jun. 1895. Dated Feb. 10, 1905; with Warrant of Registration thereon, on behalf of said Alexander Fraser. Presented by Don. Stewart, Register of Sasines.

Lib. 34. 148.

17 (No. 2) Apr. 19. 1905. 10-11. Disp. by ALEXANDER FRASER, Baker, Helmsdale-To Caledonian Banking Company, Limited, Inverness,-of 1200 square Yards of ground, bounded on south by a Road, being part of Earldom and Estate of SUTHERLAND, at EAST HELMSDALE, in Parish of Kildonan. Dated Apr. 14, 1905; with Warrant of Registration thereon, on behalf of said Grantee. Presented by Don. Stewart, Register of Sasines.

Lib. 34. 149.

18 (No. 1) Apr. 20. 1905. 10-11. Feu Ch. by CROMARTIE, DUKE AND EARL OF SUTHER-LAND-To Donald Hugh Mackay, Tailor, Dalcharn, Betty-hill,-of 354 square Yards of ground, bounded on south by a Roadway, being part of Entailed Earldom and Estate of SUTHERLAND, at DALCHARN, BETTYHILL, in Parish of Farr,-reserving Minerals. Dated Oct. 22, 1904; with Warrant of Registration thereon, on behalf of said Grantee. Presented by Don. Stewart, Register of Sasines.

Lib. 34. 150.

(No. 1) Apr. 27. 1905. 10-11. 19Extract Decr. of Sp. Serv. by Sheriff-Substitute of Suther-land, &c.-Of ALEXANDER HUGH ROSS, Carpenter, Dunrobin Street, Helmsdale, as heir of his brother Robert Ross, Commercial Traveller, who resided sometime at 560 New Keppochhill Road, afterwards at 13 Gloucester Street, Glasgow,—in 431 square yards of ground, bounded on north by DUNROBIN STREET, HELMSDALE, on east by a Lane and on south by a back Road, being part of Earldom and Estate of SUTHERLAND, in Parish of Kildonan. Dated Feb. 28, and recorded in Chancery Mar. 3, 1905; with Warrant of Registration thereon, on behalf of said Alexander Hugh Ross. Presented by R. Barron, Register of Sasines.

Lib, 34, 157.

(No. 1) May 1. 1905. 10-11. 20 WILLIAM ROSS Bond for £130, and Disp. in security by "HUGH," Fisherman, Émbo-To Donald Ross, Draper, 7 Charterhouse Square, London,-of 82 square Yards of ground, with Dwelling House, &c. thereon, bounded on south by the Street and on west by a Lane, being part of Earldom and Estate of SUTHERLAND, in Village of EMBO and Parish of Dornoch. Dated Apr. 7, 1905; with Warrant of Registration thereon, on behalf of said Grantee. Presented by Don. Stewart, Register of Sasines.

ing at Rosebery Avenue, Dornoch,-disburdening of Bond (dated 8th, and recorded in this Register 12th Nov. 1902) for £300, by George Bridgeford, sometime Inspector of Police, Dornoch,—Lot of ground [1232 square Yards, being part of Earldom and Estate of SUTHERLAND], at CROFT-MAIDOCH, in Burgh and Parish of DORNOCH, described in Feu Ch. to said George Bridgeford, recorded in this Register 25th Sept. 1901. Dated May 10, 1905; with Warrant of Registration thereon, on behalf of said George Bridgeford. Presented by Don. Stewart, Register of Sasines.

Lib. 34. 162.

22 (No. 1) May 17. 1905. 10-11. Assig. by Trustees of late JEAN STRUTHERS or DYKES, wife of William Dykes, Surgeon, R.N., Woodview, Hamilton -To William Alston Dykes, Thomas Dykes, Alexander Ross and Alexander Patrick Smith, Writers, Hamilton, and survivors and survivor, as Trustees,-of Bond (dated 16th and 19th, and recorded in this Register 22nd Oct. 1903) for £150, by Donald MacLeod, Rector of Hamilton Academy, Hamilton, and his wife Inger Marie Schiöler or MacLeod and Robert Alexander MacLeod, M.D., Mill Road Infirmary, Liverpool,-and also (I.) 488 square Yards of ground, with Teacher's Dwelling House, &c. thereon, bounded on east by Public Road from Lochinver to Drumbeg, (II.) 1452 square Yards of Garden ground, bounded on north east by Road to Lower Grave Yard, and (III.) 4840 square Yards of ground, with Old Public School, &c. thereon, bounded on east partly by said Public Road and partly by a Burn, all at STOER, in Parish of Assynt. Dated May 12, 1905; with Warrant of Registration thereon, on behalf of said Assignces. Presented by Don. Stewart, Register of Sasines.

Lib. 34. 163.

(No. 2) May 17. 1905. 2312 - 1. Assig. by Mar. Con. Trustees of JAMES DUNSTERVILLE GRAHAM (sometime designed JAMES DUNSTABLE GRAHAM), son of late Donald Graham of Airthrey Castle, Bridge of Allan, and ANNIE ORR STEWART or GRAHAM -To John Best, Contractor, Warriston House, Edinburgh, to extent of  $\pounds 10,000$ , of Bond (dated 1st, and recorded in this Register 16th May 1896) for £18,000, by Cromartie Suther-land Leveson Gower, Duke and Earl of Sutherland, to Trustees of James Stewart,-and also Earldom and Estate of SUTHERLAND, in Counties of Sutherland and Ross and Cromarty (formerly Counties of Sutherland and Ross) as described in Disp. and Deed of Entail by George Granville William Sutherland Leveson Gower, Duke and Earl of Sutherland, recorded in this Register (Counties of Sutherland and Ross) 5th Nov. 1878, and in which said lands and others are declared to be designed and known by said name (under exceptions). Dated May 7, 8, 9 and 11, 1905; with Warrant of Registration thereon, on behalf of said Assignee. Presented by Thos. Leadbetter, Writer, Edinburgh. (See Ross AND CROMARTY.)

Lib. 34. 165.

24 (No. 1) May 19. 1905. 10-11. Feu Ch. by ANDREW CARNEGIE of Skibo, and LOUISE WHITFIELD or CARNEGIE, spouses-To Donald Mathieson, Farmer and Contractor, residing at Clashmugach,—of 561 square Yards of ground, bounded on south by Public Road from Dornoch to Bonar Bridge, being part of Estate of SKIBO, in Village of CLASHMORE and Parish of Dornoch, —reserving Minerals. Dated Aug. 29, 1901; with Warrant of Registration thereon, on behalf of said Donald Mathieson and also ex propriis manibus on behalf of Mary Ann Munro or Mathieson, wife of said Donald Mathieson, in liferent. Presented by Don. Stewart, Register of Sasines.

Lib. 34. 159.

#### 21 (No. 1) May 15. 1905. 10-11. Disch. by WILLIAMINA MUNRO or GUNN, widow, resid-

Lib. 34. 172.

25 (No. 2) May 19. 1905. 10-11. Feu Ch. by CROMARTIE, DUKE AND EARL OF SUTHER-LAND-To Mary Thomasina Houston Reed or Buckley, Rossal,

Inverness,—of 11 Acre of ground, bounded on south or south west by a new Road and on south east by Brora Links, being part of Entailed Earldom and Estate of SUTHERLAND, at EAST BRORA, in Parish of Clyne,—reserving Minerals. Dated Apr. 28, 1905; with Warrant of Registration thereon, on behalf of said Grantee. Presented by Don. Stewart, Register of Sasines. Lib. 34. 176.

26 (No. 3) May 19. 1905. 10-11. Feu Ch. by CROMARTIE, DUKE AND EARL OF SUTHER. LAND-To Elizabeth Buckley or Serjeantson, wife of Ronald James Serjeantson, Rossal, Inverness,-of 3722 square Yards of ground, bounded on south west by a new Road, being part of Entailed Earldom and Estate of SUTHERLAND, at EAST BRORA, in Parish of Clyne,—reserving Minerals. Dated Apr. 28, 1905; with Warrant of Registration thereon, on behalf of said Grantee. Presented by Don. Stewart, Register of Sasines.

Lib. 34. 182.

(No. 1) May 22. 1905. 10-11. 27 Not. Instrument, Trustee on Seq. Estate of ROBERT MUNRO, Draper and General Merchant, Lairg, sometime Merchant, Bonar Bridge,-of (I.) 1450 square Yards of ground, bounded on south by Parliamentary Road from Lairg to Golspie, and (II.) 170 square Yards of ground, bounded on south west by Public Road from Lairg to Golspie, being parts of Earldom and Estate of SUTHERLAND, in Parish of Lairg ;-on Extract Act and Warrant of Confirmation of Sheriff of Sutherland, &c., dated 8th Apr. 1905; and other Writs; with Warrant of Registration thereon, on behalf of said Trustee. Presented by Don. Stewart, Register of Sasines.

Lib. 34. 189,

28 (No. 2) May 22. 1905. 10-11. Not. Instrument, DOROTHEA MARY BARROW, widow of John James Barrow of 35 Hyde Park Gardens, London, some-time of Northfield, Dornoch, and of Holmewood, Tunbridge Wells, Kent,—of 23 Poles 22 square yards 74 square feet of ground, bounded on west by DOG STREET, sometime part and Codicil of said John James Barrow, issued by Principal Probate Registry in England on 26th Aug. 1903; and another Writ; with Warrant of Registration thereon, on behalf of said Dorothea Mary Barrow. Presented by Don. Stewart, Register of Sasines.

Lib. 34. 191.

29 (No. 3) May 22, 1905. 10-11. Not. Instrument, DOROTHEA MARY BARROW, widow of John James Barrow, of 35 Hyde Park Gardens, London, sometime of Northfield, Dornoch, and of Holmewood, Tunbridge Wells, Kent,—of Area of ground, bounded on east by DORNOCH LINKS near LITTLETOWN, in Burgh of DORNOCH;—on Probate of Will and Testament (dated 16th Apr. 1894), and Codicil of said John James Barrow, issued by Principal Probate Registry in England on 26th Aug. 1903; and another Writ; with Warrant of Registration thereon, on behalf of said Dorothea Mary Barrow. Presented

Barrow, issued by Principal Probate Registry in England on 26th Aug. 1903; and another Writ; with Warrant of Registration thereon, on behalf of said Dorothea Mary Barrow. Presented by Don. Stewart, Register of Sasines.

Lib. 34, 195.

31 (No. 1) May 27. 1905. 10-11. Bond for £500 by D. MACDONALD & SONS, Mer-chants, Lairg, and GEORGE MACDONALD, Merchant, Lairg, and ANNIE MACINNES or MACDONALD, widow of James MacDonald, Merchant, Lairg, as Partners of said Firm, and as individuals, and *Disp.* in security by said Annie MacInnes or MacDonald, and MARY MACDONALD, MARGARET MACDONALD, ANNIE MACDONALD, ISABELLA JESSIE MACDONALD and GEORGINA MACDONALD, daughters of said Annie MacInnes or MacDonald—To Standard Property Investment Company, Limited, Edinburgh,—of 1560 square Yards of ground, with Buildings thereon, bounded on south west by Public Road from Lairg to Tongue, being part of Earldom and Estate of SUTHERLAND at LAIRG, in Parish of Lairg. Dated May 6, 9 and 12, 1905; with Warrant of Registration thereon, on behalf of said Grantee. Presented by Don. Stewart, Register of Sasines.

Lib. 35. 3.

32 (No. 1) May 29. 1905. 10-11. Disp. by JAMES BENJAMIN TAYLOR, formerly of Gorhambury, St. Albans, now of Sherfield Manor, Basingstoke, and FRANK TAYLOR of Bucknalls, Watford, as Trustees—To said James Benjamin Taylor,—of 8260 square Yards of ground, with Buildings thereon, bounded on south by Public Road from Helmsdale to Kinbrace, being part of Earldom and Estate of SUTHERLAND, at SALSCRAGGIE, in STRATH of KILDONAN, in Parish of Kildonan,—with right of access by Private Road on east. Dated May 23, 1905; with Warrant of Registration thereon, on behalf of said Grantee. Presented by Don. Stewart, Register of Sasines.

Lib. 35. 6.

33 (No. 1) May 30. 1905. 10-11. Feu Ch. by CROMARTIE, DUKE AND EARL OF SUTHER-LAND—To Robert Mackay, Builder, 42 Cromwell Street, Glasgow,—of 1970 square Yards of ground, bounded on south and west by Public Lanes, being parts of Entailed Earldom and Estate of SUTHERLAND, in Burgh and Parish of DORNOCH,—reserving Minerals. Dated May 9, 1905; with Warrant of Begistretion thereon on helpelf of said Grantee Warrant of Registration thereon, on behalf of said Grantee. Presented by Don. Stewart, Register of Sasines.

Lib. 35. 8.

34 (No. 2) May 30. 1905. 10-11. Disp. by DONALD M<sup>c</sup>LEAN, Builder, Dornoch-To Williamina Munro or Gunn, widow, Rosebery Avenue, Dornoch,—of 452<sup>1</sup>/<sub>2</sub> square Yards of ground, with Dwelling Houses, &c, thereon, being part of 860 square Yards of ground [bounded on south by DOG STREET or GILCHRIST SQUARE], sometime part of Estate of BALLOAN, described in Feu Ch. to said Granter, recorded in this Register 17th

### 190

square LOAN of acc 1905; of sai Sasine

36 Disp. law, so and of ment Londo Dorno thereo on no Estate GOLS tration Don. S

37 Feu Cl LAND Road and C Tongu Warra Presen

> 38 Disch disbu Regist and C square from Munre Piece Public said I being at LA Warre Estate Regis

by Don. Stewart, Register of Sasines.

Lib. 34. 193.

80 (No. 4) May 22. 1905. 10-11. Not. Instrument, DOROTHEA MARY BARROW, widow of John James Barrow, of 85 Hyde Park Gardens, London, some-time of Holmewood, Tunbridge Wells, Kent, and of North-field, Dornoch,—of 2758 square Yards of ground, bounded on west by Road from Dornoch to the Little Ferry, being part of Earldom and Estate of SUTHERLAND, in Burgh and Parish of DORNOCH ;—on Probate of Will and Testament (dated 16th Apr. 1894), and Codicil of said John James

Jan. 1905, in Burgh and Parish of DORNOCH, with access by Roadway and a Footpath. Dated May 29, 1905; with Warrant of Registration thereon, on behalf of said Grantee. Presented by Don. Stewart, Register of Sasines.

Lib. 35. 16.

(No. 3) May 30, 1905. 35 10-11. Bond for £250, and Disp. in security, by DONALD MCLEAN, Builder, Dornoch—To Jane Marion Munro, Castle Street, Dornoch,—of  $407\frac{1}{2}$  square Yards of ground, with Dwelling Houses, &c. thereon, bounded on south by DOG STREET or GILCHRIST SQUARE, being part of 860 in thi Munr residi square from SUTI Munr Piece south part o Ch. t Jul. 1 Hous 7 and behal Stewa

39 Disp. ROBI

with

Pitcal

5.

on

iw.

5.

)r-

pt,

٥w

id

ie D, D, A or y, h d of

Ļу

'n,

### SUTHERLAND.

square Yards of ground, sometime part of Estate of BAL-LOAN, in Burgh and Parish of DORNOCH,-under burden of access by Roadway and a Footpath. Dated May 29, 1905; with Warrant of Registration thereon, on behalf of said Grantee. Presented by Don. Stewart, Register of Sasines.

Lib. 35. 19.

36 (No. 1) May 31. 1905. 10-11. Disp. by DONALD GEORGE SUTHERLAND, Barrister-atlaw, sometime Medical Officer of Health for Sutherlandshire, and of Brora, now Assistant Bacteriologist of Local Government Board for England, Lister Institute, Chelsea Bridge, London, S.W.-To Jane Milne or Graham, 2 Barfield Place, Dornoch,—of 806 square Yards of ground, with Buildings thereon, bounded on south west by STATION ROAD and on north east by a new Road, being part of Earldom and Estate of SUTHERLAND, in Village and Parish of GOLSPIE. Dated May 10, 1905; with Warrant of Regis-tration thereon, on behalf of said Grantee. Presented by Don. Stewart, Register of Sasines. Lib. 35. 22.

37 (No. 1) Jun. 5. 1905. 10-11. Feu Ch. by CROMARTIE, DUKE AND EARL OF SUTHER-LAND-To John Mackay, Shoemaker, Braetongue, Tongue, -of 800 square Yards of ground, bounded on west by Public Road from Tongue to Thurso, being part of Entailed Estate and Country of REAY, at BRAETONGUE, in Parish of Tongue,-reserving Minerals. Dated Apr. 27, 1905; with Warrant of Registration thereon, on behalf of said Grantee. Presented by Don. Stewart, Register of Sasines.

Lib. 35. 24.

38 (No. 1) Jun. 15. 1905. 10-11. Disch. by JOHN FRASER ROSS, Farmer, Pitcalnie,disburdening of Bond (dated 5th, and recorded in this Register 6th Sept. 1902) for £600, by Robert Munro, Draper and General Merchant, Lairg,-(I.) Piece of ground [1450 square Yards, bounded on south by Parliamentary Road from Lairg to Golspie], described in Feu Ch. to said Robert Munro, recorded in this Register 24th Mar. 1890, and (II.) Piece of ground [170 square Yards, bounded on south west by Public Road from Lairg to Golspie], described in Feu Ch. to said Robert Munro, recorded in this Register 31st Jul. 1894, being all parts of Earldom and Estate of SUTHERLAND. at LAIRG, in Parish of Lairg. Dated Jun. 10, 1905; with Warrant of Registration thereon, on behalf of Trustee on Seq. Estate of said Robert Munro. Presented by Don. Stewart, Register of Sasines.

Lib. 35. 30.

2

10-11. (No. 2) Jun. 15. 1905. Disp. by Trustee and Commissioners on Seq. Estate of ROBERT MUNRO, Draper and General Merchant, Lairg, with consent of and by JOHN FRASER ROSS, Farmer, Pitcalnie (Creditor conform to Bond, dated 5th, and recorded in this Register 6th Sept. 1902, for £600, by said Robert

40 (No. 1) Jun. 22. 1905. 10-11. Bond for £100, and Disp. in security, by GEORGE ROSS; Hotelkesper, Helmsdale—To Georgiana Amy Cox or Murray, widow, residing at The Beeches, 5 Queen Street, Nairn,— of (I.) 854 square Yards of ground, bounded on south west by DUNROBIN STREET and on west by Public Road to Kildonan, (II.) 1114 square Yards of ground, bounded on south and south west partly by a Lane and partly by said Public Road and on east and north east by said Public Road, (III.) Piece of ground, bounded on north by and extending 158 Feet 2 inches along Sutherland Street and on west by and extending 114 Feet along Public Road from Helmsdale to Kildonan, being part of subjects [1960 square Yards of ground, bounded on east by Lilleshall Street] described in Feu Ch. to said Granter, recorded in this Register 26th Nov. 1888, all in Village of HELMSDALE, and (IV.) 2<sup>1</sup>/<sub>2</sub> Acres of land, bounded on south by said last mentioned Public Road, at Kilpheder, with access by Private Road on west, being all parts of Earldom and Estate of SUTHERLAND, in Parish of Kildonan, with Houses, &c. on said whole subjects. Dated Jun. 20, 1905; with Warrant of Registration thereon, on behalf of said Grantee. Presented by Don. Stewart, Register of Sasines. Lib. 35. 35.

10-11. (No. 1) Jun. 23, 1905. 41 Not. Instrument, DOROTHEA MARY BARROW, widow of John James Barrow of 35 Hyde Park Gardens, London (sometime of Northfield, Dornoch),-of (I.) Tenement of House and Garden, bounded on east by Publick Street leading from the north, and (II.) Tenement of Houses and Garden, bounded at south by said I subjects, at east by Street leading from north and at north by the BRAEHEAD, all in Burgh of DORNOCH ;-- on Probate, dated 26th Aug. 1903, by Principal Probate Registry in England, of Will and Testament, dated 16th Apr. 1894, and Codicil of said John James Barrow; and another Writ; with Warrant of Registration thereon, on behalf of said Dorothea Mary Barrow. Presented by Don. Stewart, Register of Sasines.

Lib. 35. 39.

42 (No. 1) Jul. 7. 1905. 10-11. Disp. by DOROTHEA MARY BARROW, widow of John James Barrow of 35 Hyde Park Gardens, London, of Northfield, Dornoch, and of Holmewood, Tunbridge Wells, Kent-To her son Charles Deans Barrow residing at Holmewood foresaid,—of 23 Poles 22 square yards 71 square feet of ground, bounded on west by DOG STREET, sometime part of Estate of BALLOAN, in Burgh and Parish of DORNOCH. Dated Jun. 16, 1905; with Warrant of Registration thereon, on behalf of said Grantee. Presented by Don. Stewart, Register of Sasines.

Lib. 35. 41.

(No. 2) Jul. 7, 1905. 10—11. Disp. by DOROTHEA MARY BARROW, widow of John James Barrow, of 35 Hyde Park Gardens, London, of Northfield, Dornoch, and of Holmewood, Tunbridge Wells, Kent -To her son Charles Deans Barrow residing at Holmewood foresaid,—of Area of ground, bounded on east by DORNOCH LINKS near LITTLETOWN, in Burgh of DORNOCH. Dated Jun. 16, 1905; with Warrant of Registration thereon, on behalf of said Grantee. Presented by Don. Stewart, Register

Munro), and with another consent-To Ann Fraser or Polson residing in Bonar Bridge,-of (I.) Piece of ground [1450 square Yards, bounded on south by Parliamentary Road from Lairg to Golspie, being part of Earldom and Estate of SUTHERLAND], described in Feu Ch. to said Robert Munro, recorded in this Register 24th Mar. 1890, and (II.) Piece of ground [170 square Yards of ground, bounded ou south west by Public Road from Lairg to Golspie, being part of Earldom and Estate of Sutherland], described in Feu Ch. to said Robert Munro, recorded in this Register 31st Jul. 1894, all at LAIRG, in Parish of Lairg, with Dwelling House, Shop, &c. thereon. Dated May 27 and 31 and Jun. 7 and 8, 1905; with Warrant of Registration thereon, on behalf of said Ann Fraser or Polson. Presented by Don. Stewart, Register of Sasines. Lib. 35. 32.

of Sasines. Lib. 35. 43.

(No. 3) Jul. 7. 1905. 10-11. Disp. by DOROTHEA MARY DEANS or BARROW, widow of John James Barrow of Dornoch Castle, Dornoch, and of Holmewood, Tunbridge Wells, Kent-To her son Charles Deans Barrow residing at Holmewood foresaid,-of (I.) 2 Acres 37 poles of land [bounded on east by DORNOCH LINKS and on west by Road leading from Main Street to Little Town], third described in Disp. to Robert Clark, recorded in this Register 18th Feb. 1871, at south end

of Burgh of DORNOCH, and (II.) 2 Lots of ground, the easter Plot being bounded on north by and measuring 108 Feet on a Roadway, and the wester Plot being bounded on north by and measuring 94 Feet on a common Roadway and on west by and measuring 366 Feet on Dornoch River, at or near Burgh of Dornoch, all in Parish of Dornoch. Dated Jun. 16, 1905; with Warrant of Registration thereon, on behalf of said Charles Deans Barrow. Presented by Don. Stewart, Register of Sasines.

Lib. 35. 45.

(No. 4) Jul. 7. 1905. 45 10-11. Disp. by DOROTHEA MARY BARROW, widow of John James Barrow, of 35 Hyde Park Gardens, London-To her son Charles Deans Barrow residing at Holmewood, Tunbridge Wells, Kent,-of 2758 square Yards of ground, bounded on west by Road from Dornoch to the Little Ferry, being parts of Earldom and Estate of SUTHERLAND, in Burgh and Parish of DORNOCH. Dated Jun. 16, 1905; with Warrant of Registration thereon, on behalf of said Grantee. Presented by Don. Stewart, Register of Sasines. Lib. 35. 47.

(No. 5) Jul. 7. 1905. 10-11. 46 Disp. by DOROTHEA MARY DEANS or BARROW, widow of John James Barrow of Dornoch Castle, Dornoch, of Holmewood, Tunbridge Wells, Kent, and of 35 Hyde Park Gardens, London-To herself, in liferent allenarly, and her son Charles Deans Barrow residing at Holmewood foresaid, in fee,-of (I.) 1 Acre 16 poles 21 yards of ground, bounded on south by a new Road and on west by a new Road 30 Feet broad, (II.) (1) 2 Roods 10 poles 18<sup>1</sup>/<sub>2</sub> square yards of ground, bounded on south by a new Road and on west by a new Road 30 Feet broad, and (2) 2 Roods 24 poles 9 square yards of ground, bounded on south partly by said II (1) subjects and on west by said Road of 30 Feet, said 2 Pieces of ground extending together to 1 Acre 34 poles 27<sup>1</sup>/<sub>2</sub> square yards, being all parts of Estate of BALLOAN, in Burgh and Parish of DORNOCH, and (III.) (1) Tenement of House and Garden, bounded at east by Publick Street leading from the north, and (2) Tenement of Houses and Garden, bounded at south by said III (1) subjects, at east by Street leading from north and at north by the Braehead, in Burgh of Dornoch. Dated Jun. 27, 1905; with Warrant of Registration thereon, on behalf of said Grantees. Presented by Don. Stewart, Register of Sasines. Lib. 35. 49.

47 (No. 6) Jul. 7. 1905. 11-12. Bond for Cash Credit of £200, and Disp. in security, by GRANT MURRAY, Joiner and Builder, Brora-To British Linen Company, and their Governor, Deputy Governor and Directors,-of 2921 square Yards of ground, with Buildings thereon, bounded on south by Accommodation Road to Brora Golf Links and on west by a Road 15 Feet wide, being part of Earldom and Estate of SUTHERLAND, at EAST BRORA, BRORA, in Parish of Clyne. Dated Jul. 4, 1905; with Warrant of Registration thereon, on behalf of said Grantees. Presented by John A. Robertson, Writer, Edinburgh.

Lib. 35, 53.

49 (No. 1) Aug. 7. 1905. 10-11. Feu Ch. by PROVOST, MAGISTRATES AND COUN-CILLORS OF ROYAL BURGH OF DORNOCH-To Annie Smith or Mackay residing at Well Street, Dornoch, wife of Roderick Mackay, Dealer, Dornoch,-of Lot of land, bounded on south by and extending 42 Feet along WELL STREET and on west by a Lane, being part of Burgh Lands of Dornoch, in LITTLETOWN of Dornoch and Burgh of DORNOCH,—reserving Minerals. Dated Aug. 1, 1905; with Warrant of Registration thereon, on behalf of said Grantee. Presented by Thomas Curran, Register of Sasines

Lib. 35. 62.

(No. 1) Aug. 14. 1905. 50 10 - 11Disp. by DONALD MATHIESON, Carpenter, Portgower, Loth—To Ena Bannerman or Henderson, Forsinain, Forsinair, Forsinair, Forsinair, Forsinair, John Strand, and State States of ground, with Buildings thereon, bounded on south by Public Read from Brora to Helmsdale, and on east by Road leading to Portgower Hill, being part of Earldom and Estate of SUTHERLAND, at west end of Village of PORTGOWER, in Parish of Loth. Dated Jul. 31, 1905; with Warrant of Registration thereon, on behalf of said Grantee. Presented by Don. Stewart, Register of Sasines. Lib. 35. 67.

51 (No. 2) Aug. 14. 1905. 10-11. Not. Instrument, JAMES WILSON, Baker and Grocer, Golspie, as Executor of MARGARET WILSON residing in Golspie,-of Bond (dated 21st, and recorded in this Register 25th Oct. 1902) for £143, by said James Wilson and David Wilson, Baker and Grocer, Golspie,-over Lease (dated 4th Jan. and 15th Feb. 1854, and recorded in this Register 15th May 1877) by George Granville, Duke and Earl of Sutherland,-of Lot of Building ground, No. 28 on Plan, bounded on south by and measuring 41 Feet along MAIN STREET and 110 Feet backwards, and on east by a Passage or Vennel, in Village and Parish of GOLSPIE ;--on Confirmation Dative of said James Wilson, by Sheriff of Sutherland, &c., dated 25th May 1905; with Warrant of Registration thereon, on behalf of said James Wilson, as Executor foresaid. Presented by Don. Stewart, Register of Sasines. Lib. 35. 69.

52 (No. 3) Aug. 14. 1905. 10-11. Disch. by JAMES WILSON, Baker and Grocer, Golspie, Executor of MARGARET WILSON residing there,-disburdening of the Bond in the immediately preceding Minute, -the Lease in said Minute. Dated Aug. 11, 1905; with Warrant of Registration thereon, on behalf of said James Wilson and David Wilson, Baker and Grocer, Golspie. Presented by Don. Stewart, Register of Sasines. Lib. 35. 70.

(No. 1) Aug. 15. 1905. 10-11. Bond for £130, and Disp. in security, by JOHN MACding at Rosehall. Invership Parish of Postrunner reg

Creich-To North of Scotland Heritable Investment Company, Limited, 44 Castle Street, Inverness,-of Piece of ground, bounded on south east by and measuring 37 Yards along County Road from Lochinver to Lairg and Invershin, with Buildings thereon, being part of lands and Barony of BALNAGOWN, in Parish of Creich. Dated May 17, 1905; with Warrant of Registration thereon, on behalf of said Grantee. Presented by Don. Stewart, Register of Sasines. Lib. 35, 72.

54 (No. 1) Aug. 19. 1905. 10-11. Feu Ch. by ANDREW CARNEGIE of Skibo, and LOUISE WHITFIELD or CARNEGIE, spouses-To County Council

(No. 1) Jul. 18. 1905. 48 10 - 11. Bond for £210 by ALEXANDER HUGH ROSS, Carpenter, residing at Dunrobin Street, Helmsdale, and another, and Disp. in security by said Alexander Hugh Ross-To Robert Robertson Hill, Naviedale, Helmsdale,-of 431 square Yards of ground, with Buildings thereon, bounded on north by DUNROBIN STREET, HELMSDALE, on east by a Lane and on south by a back Road, being part of Earldom and Estate of SUTHERLAND, in Parish of Kildonan. Dated Jul. 5, 1905; with Warrant of Registration thereon, on behalf of said Presented by Alex. Smith, Register of Sasines. Grantee. Lib. 35. 60.

of County of Sutherland, as Local Authority for said County, -of 2 Roods 6 poles of ground including the bed of the ALLT NAH ATHA BURN, whereon a Reservoir has been constructed for increasing the Supply of Water for special Water Supply District of BONARBRIDGE, to south of Road to Peat Moss which runs eastwards from Road from Airdens to Spinningdale, being part of Estate of SKIBO, in Parish of Creich, with liberty of leading into said Reservoir the Water from the Aultanha or Aultcornacorach Streamlet and from other adjoining Springs or Streamlets,—reserving Minerals. Dated Aug. 10, 1905; with Warrant of Registra-tion thereon, on behalf of said Grantee. Presented by Don. Stewart, Register of Sasines.

Lib. 35. 74.

55 (No. 1) Aug. 25. 1905. 10-11. Feu Ch. by CROMARTIE, DUKE AND EARL OF SUTHER-LAND-To Margaret Murray or McCulloch, Blairbeg, Culduthel Road, Inverness,-of 1834 square Yards of ground, bounded on south by Public Road from Dornoch to Evelix, being part of Entailed Earldom and Estate of SUTHER-LAND, at DORNOCH, in Parish of Dornoch,—reserving Minerals. Dated May 9, 1905; with Warrant of Registration thereon, on behalf of said Grantee. Presented by Don. Stewart, Register of Sasines. Lib. 35. 78. Lib. 35. 78.

56 (No. 1) Sept. 1. 1905. 10-11. Disp. (in virtue of power of sale in Bond, dated 19th, and recorded in this Register 20th Jun. 1894, for £600, by John Forbes, Merchant, Lochinver) by JOHN FORBES, Draper, Inverness-To Angus Mackenzie, Merchant, Lochinver,-of 2837 square Yards of ground, with Buildings thereon, bounded on south west partly by a Passage and on north west by Public Road, being parts of Earldom and Estate of SUTHERLAND, at FEULIN, LOCHINVER, in Parish of Assynt (under exception). Dated Aug. 25, 1905; with Warraut of Registration thereon, on behalf of said Grantee. Presented by Don. Stewart, Register of Sasines.

Lib. 35, 85.

57 '(No. 1) Sept. 4. 1905. 10-11. Disch. by JOHN FORBES, Draper, Inverness,—disburden-ing of the Bond in the immediately preceding Minute,—the subjects in said Minute. Dated Aug. 25, 1905; with Warrant of Registration thereon, on behalf of said John Forbes. Presented by Don. Stewart, Register of Sasines. Lab. 35. 88.

58 (No. 2) Sept. 4. 1905. 10-11. Bond for £350, and Disp. in security, by ANGUS MAC-KENZIE, Merchant, Lochinver—To John Forbes, Draper, Inverness, of the subjects in the two immediately preceding Minutes. Dated Aug. 18, 1905; with Warrant of Registra-tion thereon, on behalf of said Grantee. Presented by Don. Stewart, Register of Sasines. Lib. 35. 90.

60 (No. 1) Sept. 7. 1905. 10-11. Feu Ch. by CROMARTIE, DUKE AND EARL OF SUTHER-LAND-To Margaret Morrison, The Meadows, Dornoch,-of 1420 square Yards of ground, bounded on south east by BISHOPFIELD ROAD, being part of Entailed Earldom and Estate of SUTHERLAND, in BISHOPFIELD or CROFT-MAIDOCH, in Burgh and Parish of DORNOCH,-reserving Minerals. Dated Aug. 14, 1905; with Warrant of Registra-tion thereon, on behalf of said Grantee. Presented by Don. Stewart, Register of Sasines. Lib. 35, 100.

61 (No. 1) Sept. 25. 1905. 10-11. Disch. by Trustee of NORTH of SCOTLAND HERITABLE INVESTMENT COMPANY, INVERNESS with consent of North of Scotland Heritable Investment Company, Limited, 44 Castle Street there,—disburdening of (1) Bond (dated 6th, and recorded in this Register 10th Feb. 1890) for £80, (2) Bond (dated 19th, and recorded in this Register 27th Sept. 1892) for £30, and (3) Bond (dated 9th, and recorded in this Register 18th May 1898) for £40, all by Donald Mathieson (otherwise Matheson), Carpenter, Portgower, Loth, -426 square Yards of ground, bounded on south by Public Road from Brora to Helmsdale and on east by Road to Portgower Hill, at west end of Village of PORTGOWER, in Parish of Loth. Dated Sept. 12, 1905; with Warrant of Registration thereon, on behalf of said Douald Mathieson. Presented by Don. Stewart, Register of Sasines.

Lib. 35. 106.

62 (No. 1) Sept. 29. 1905. 10-11. Bond for £125, and Disp. in security, by MARGARET MORRISON, The Meadows, Dornoch-To Rosa Annat Kydd, 232 Darnley Street, Pollokshields, Glasgow,-of 1420 square Yards of ground, bounded on south east by BISHOPFIELD ROAD, being formerly part of Earldom and Estate of SUTHERLAND, in BISHOPFIELD or CROFTMAIDOCH, in Burgh and Parish of DOBNOCH Dated Sept 27, 1905. in Burgh and Parish of DORNOCH. Dated Sept. 27, 1905; with Warrant of Registration thereon, on behalf of said Grantee. Presented by Don. Stewart, Register of Sasines.

Lib. 35. 109.

63 (No. 1) Oct. 2. 1905. 10-11. Feu Ch. by CROMARTIE, DUKE AND EARL OF SUTHER-LAND-To John Macintosh, sometime Mail Gig Driver, Dornoch, now Farmer, Embo, Dornoch (as in lieu of Lease, dated 11th and 28th May 1880, and recorded in this Register 13th Dec. 1892, by deceased George Granville William Sutherland Leveson Gower, Duke and Earl of Sutherland, to George Macintosh, of Lot of ground [5150 square Feet in ARGYLE TERRACE, bounded on south by Road from Dornoch Public School to Free Church Manse, being part of Earldom and Estate of SUTHERLAND, in Parish of Dornoch], in Burgh of DORNOCH, which Lease is to be renounced),—of (1.) 810 square Yards of ground, bounded on south by GRANGE ROAD and on north by new Lane, and (II.) 161 square Yards of ground, bounded on south or south west by ground occupied by the School Board, being parts of Entailed Earldom and Estate of Sutherland, in Burgh and Parish of Dornoch,-reserving Minerals. Dated Sept. 7, 1905; with Warrant of Registration thereon, on behalf of

said John Macintosh. Presented by Don. Stewart, Register of Sasines. Lib. 35. 111.

(No. 3) Sept. 4. 1905. 59 10 - 11Feu Ch. by CROMARTIE, DUKE AND EARL OF SUTHER-LAND—To Trustees for Lodge St. Donan, Helmsdale, No. 933 holding of Grand Lodge of Scotland,—of 368 square Yards of ground, bounded on south by SUTHERLAND STREET, being part of Entailed EARLDOM AND ESTATE OF SUTHERLAND, in HELMSDALE and Parish of Kildonan,-reserving Minerals. Dated Aug. 14, 1905; with Warrant of Registration thereon, on behalf of said Grantees. Presented by Don. Stewart, Register of Sasines. Lib. 35. 93.

(No. 1) Oct. 12. 1905. 64 10-11. Feu Ch. by CROMARTIE, DUKE AND EARL OF SUTHER-LAND-To Angus Mackay, Carpenter, Dornoch,-of 642 square Yards of ground, bounded on north and west by Streets and on south by triangular Piece of ground between same and CASTLE STREET, being part of Earldom and Estate of SUTHERLAND, in Burgh and Parish of DORNOCH,—reserving Minerals. Dated Aug. 23, 1905; with Warrant of Registration thereon, on behalf of said Grantee. Presented by R. Barron, Register of Sasines.

Lib 35, 119.

65 (No. 1) Oct. 23. 1905. 10-11. Disp. by Trustees of ROBERT THOMAS HAMILTON BRUCE, Merchant, Glasgow, who resided at 2 Lennox Street, Edinburgh, afterwards at Grange, Dornoch, with consent of his widow Katherine Laurie or Hamilton Bruce, sometime residing at Grange, Dornoch, now at Grangehill, Peeblesshire —To James Benjamin Taylor of Sherfield Manor, Basingstoke, Hants,—of (I.) 8322 square Yards of ground, with Dwelling House called GRANGE, &c. thereon, bounded on north by (formerly partly by) a Road and on west by a Road, and (II.) 2196 square Yards of ground, bounded on east by a Road and on north by Argyle Street, being all parts of Earldom and Estate of SUTHERLAND, in Burgh and Parish of DOR-NOCH. Dated Oct. 13, 18 and 19, 1905; with Warrant of Registration thereon, on behalf of said Grantee. Presented by T. Crossan, Register of Sasines. Lib. 35. 126.

66 (No. 1) Oct. 27. 1905. 10-11. Disp. by GRANT MURRAY, Joiner, Brora-To Andrew Mackay, Plumber, Golspie, —of Piece of ground, bounded on south by and extending 25 Feet 6 inches along GOWER STREET, BRORA, on east by a Road and on north by a back Road or Street, whereon a Shop and others have been erected, being east portion of subjects referred to, in Parish of Clyne. Dated Oct. 25, 1905; with Warrant of Registration thereon, on behalf of said Grantee. Presented by Don. Stewart, Register of Sasines. Lib. 35. 132.

67 (No. 1) Oct. 30. 1905. 10-11. Ren. by JOHN MACINTOSH (or MACKINTOSH), sometime Mail Gig Driver, Dornoch, now Farmer, Embo, Dornoch —In favor of Cromartie, Duke and Earl of Sutherland, heir of entail in possession of Earldom and Estate of Sutherland, —of Lease (dated 11th and 28th May 1880, and recorded in this Register 13th Dec. 1892) by deceased George Granville William Sutherland Leveson Gower, Duke and Earl of Sutherland, to George Macintosh,—of 5150 square Feet of ground in ARGYLE TERRACE of Burgh of DORNOCH, bounded on south by Road from Dornoch Public School to Free Church Manse, being part of Earldom and Estate of SUTHERLAND, in Parish of Dornoch. Dated Sept. 9, 1905; with Warrant of Registration thereon, on behalf of said Cromartie, Duke and Earl of Sutherland. Presented by Don. Stewart, Register of Sasines. Lib. 35. 134.

68 (No. 1) Nov. 18. 1905. 10-11. Disp. by ELIZABETH MURRELL or SHANLIN and her husband OWEN SHANLIN, Fishcurer, Helmsdale-To William Ross, retired Keeper, Firthview, Portgower, his wife Margaret Gallie or Ross and his daughter Catherine Norie Ross, both residing with him, and survivors and survivor,of 6000 square Feet of ground, with Buildings thereon, bounded on north by SUTHERLAND STREET, being part of Earldom and Estate of SUTHERLAND, in Village of HELMSDALE and Parish of Kildonan. Dated Nov. 15, 1905; with Warrant of Registration thereon, on behalf of said Grantees. Presented by Don. Stewart, Register of Sasines.

70 (No. 1) Nov. 22. 1905. 10-11. Assig. by Trustees of deceased ROBERT MILLER, Merchant, Glasgow-To Robert Gibson Miller, M.D., Glasgow, to extent of £5000,-of Bond (dated 13th, and recorded in this Register 18th Feb. 1895) for £15,000, by Cromartie Sutherland Leveson Gower, Duke and Earl of Sutherland,-and also Earldom and Estate of SUTHERLAND, in Counties of Sutherland and Ross and Cromarty (formerly Counties of Sutherland and Ross) as described in Disp. and Deed of Entail by George Granville William Sutherland Leveson Gower, Duke and Earl of Sutherland, recorded in this Register (Counties of Sutherland and Ross) 5th Nov. 1878, and in which said lands and others are declared to be designed and known by said name (under exceptions). Dated Nov. 16, 1905; with Warrant of Registration thereon, on behalf of said Assignee. Presented by Don. Stewart, Register of Sasines. (See Ross and CROMARTY.) Lib. 35. 143.

71 (No. 1) Nov. 30. 1905. 10-11. Lease by GEORGE GRANVILLE WILLIAM SUTHER-LAND LEVESON GOWER, DUKE AND EARL OF SUTHERLAND-To John Melville, Post Runner, Brora, for 99 years from Whitsunday 1871,—of Lot of ground, measuring 90 Feet in front and 110 Feet back, bounded on west by Public Road to Helmsdale, being part of Entailed Estate and Earldom of SUTHERLAND, in Burgh of BRORA and Parish of Clyne. Dated Jun. 2 and 10, 1874; with Warrant of Registration thereon, on behalf of said Grantee, now Brickmaker, Brora. Presented by Don. Stewart, Register of Sasines.

Lib. 35. 150.

72 (No. 1) Dec. 2. 1905. 10-11. Assig. by Trustees of deceased ROBERT MILLER, Merchant, Glasgow-To Eliza Paterson Miller residing at 1 Lilybank Terrace, Hillhead, Glasgow, to extent of £5000,-of Bond (dated 13th, and recorded in this Register 18th Feb. 1895) for £15,000, by Cromartie Sutherland Leveson Gower, Duke and Earl of Sutherland,-and also Earldom and Estate of SUTHERLAND, in Counties of Sutherland and Ross and Cromarty (formerly Counties of Sutherland and Ross) as described in Disp. and Deed of Entail by George Granville William Sutherland Leveson Gower, Duke and Earl of Sutherland, recorded in this Register (Counties of Sutherland and Ross) 5th Nov. 1878, and in which said lands and others are declared to be designed and known by said name (under exceptions). Dated Nov. 16, 1905; with Warrant of Registration thereon, on behalf of said Assignee. Presented by Don. Stewart, Register of Sasines. (See Ross AND CROMARTY.)

Lib. 35. 154.

73 (No. 1) Dec. 5. 1905. 10-11. Feu Ch. by CROMARTIE, DUKE AND EARL OF SUTHER-LAND-To Alexander MacPherson, Mason, Helmsdale,--of 799 square Yards of ground, bounded on south east by Public Road from Helmsdale to The Ord of Caithness and on north by an old Road, being part of Entailed Earldom and Estate of SUTHERLAND, in EAST HELMSDALE, in Parish of Kildouan,--reserving Minerals. Dated Nov. 3, 1905; with Warrant of Registration thereon, on behalf of said Grantee. Presented by Don. Stewart, Register of

Lib. 35. 135.

Sasines.

Lib. 35. 160.

69 (No. 1) Nov. 20. 1905. 10-11. Feu Ch. by CROMARTIE, DUKE AND EARL OF SUTHER-LAND-To Dora Ross, Golspie,—of 1221 square Yards of ground, bounded on north west by MAIN STREET, GOLSPIE, on north east by a Lane and on south east by high water mark, being part of Entailed Earldom and Estate of SUTHERLAND, in Parish of Golspie,—reserving Minerals. Dated Nov. 3, 1905; with Warrant of Registration thereon, on behalf of said Grantee. Presented by Don. Stewart, Register of Sasines. Lib. 35. 137. 74 (No. 2) Dec. 5. 1905. 10-11. Feu Ch. by CROMARTIE, DUKE AND EARL OF SUTHER-LAND (and subscribed by Dolina MacIntosh or Munro and her husband John Munro, Dornoch)—To Elizabeth MacIntosh or MacKay, wife of Angus MacKay, Carpenter, Dornoch,—of 829 square Yards of ground, bounded on south by GRANGE ROAD and on north by a new Road, being part of Entailed Earldom and Estate of SUTHERLAND, in Burgh and Parish of DORNOCH,—reserving Minerals. Dated Aug. 23 and Oct. 3, 1905; with Warrant of Registration thereon, on behalf

of said Grantee. Presented by Don. Stewart, Register of Sasines.

Lib. 35. 166.

75 (No. 1) Dec. 6. 1905. 10-11. Feu Ch. by CROMARTIE, DUKE AND EARL OF SUTHER-LAND-To Archibald Argo, Solicitor, Golspie, -- of 506 square Yards of ground, bounded on south east by MAIN STREET, GOLSPIE, on north east by FOUNTAIN ROAD and on north west by an Accommodation Road or Lane, being part of Entailed Earldom and Estate of SUTHERLAND, in Parish of Golspie, - reserving Minerals. Dated Nov. 3, 1905; with Warrant of Registration thereon, on behalf of said Grantee. Presented by Don. Stewart, Register of Sasines.

Lib. 35. 172.

(No. 1) Dec. 8, 1905. 10-11. Disch. by Commissioner for THE BRITISH LINEN COM-PANY, and their Governor, Deputy Governor and Directors, -disburdening of Bond (dated 17th, and recorded in this Register 21st Sept. 1886) for £400, by John Kennedy, Fishcurer, Helmsdale,-subjects [1333 square Yards of ground, with Buildings thereon, bounded on south east or front by SHORE or HARBOUR STREET, on west by LITCH-FIELD STREET and on north by a continuation of DUN-ROBIN STREET, in Village of HELMSDALE and Parish of Kildonan], being the subjects described in said Bond. Dated Dec. 2, 1905; with Warrant of Registration thereon, on behalf of Executors of said John Kennedy. Presented by Don. Stewart, Register of Sasines.

Lib. 35, 178.

77 (No. 2) Dec. 8, 1905. 10-11. Certificate by a Notary Public, - with reference to sale of 2837 square Yards of ground, bounded on south west partly by a Passage and on north west by Public Road, being parts of Earldom and Estate of SUTHERLAND, at FEULIN, LOCHINVER, in Parish of Assynt (under exception); which sale took place at instance of JOHN FORBES, Draper, Inverness, in virtue of power of sale in Bond (dated 19th, and recorded in this Register 20th Jun. 1894) for £600, by John Forbes, Merchant, Lochinver, that there has been submitted to said Notary Public a Statement of the Intromissions of said first mentioned John Forbes, with the price of said subjects, from which it appears that no Surplus remains for consignation in Bank. Dated Dec. 1, 1905; with Warrant of Registration thereon, on behalf of said first mentioned John Forbes. Presented by Don. Stewart, Register of Sasines.

Lib. 35. 179,

(No. 1) Dec. 13. 1905. 10--11.  $\mathbf{78}$ Assig. by Trustees of deceased ROBERT MILLER, Merchant, Glasgow, with consent of Agnes Wingate Miller or Salvesen and her husband Charles Emil Salvesen of Toravon, Muiravonside, Major, R.E .- To Mar. Con. Trustees of said Charles Emil Salvesen and Agnes Wingate Miller or Salvesen, to extent of £5000,-of Bond (dated 13th, and recorded in this Register 18th Feb. 1895) for £15,000, by Cromartie Sutherland Leveson Gower, Duke and Earl of Sutherland,-and also Earldom and Estate of SUTHER-LAND, in Counties of Sutherland and Ross and Cromarty (formerly Counties of Sutherland and Ross) as described in Disp. and Deed of Entail by George Granville William Sutherland Leveson Gower, Duke and Earl of Sutherland, recorded in this Register (Counties of Sutherland and Ross) 5th Nov. 1878, and in which said lands and others are declared to be designed and known by said name (under exceptions). Dated Nov. 16 and Dec. 6 and 12, 1905; with Warrant of Registration thereon, on behalf of said Assignees. Presented by Don. Stewart, Register of Sasines. (See Ross AND CROMARTY.)

79 (No. 1) Dec. 16. 1905. 10-11, Bond for £50 by RODERICK MACKAY, Dealer, Dornoch, and Disp. in security by his wife ANNIE SMITH or MAC-KAY residing at Well Street, Dornoch, and him-To Inverness Investment and Permanent Building Society,-of Lot of land, bounded on south by and extending 42 Feet along WELL STREET and on west by a Lane, with Buildings thereon, being part of Burgh Lands of Dornoch, in LITTLETOWN of Dornoch and Burgh of DORNOCH. Dated 4th and 6th. and ratified 6th Dec. 1905; with Warrant of Registration thereon, on behalf of said Grantee. Presented by Don. Stewart, Register of Sasines.

Lib. 35. 189.

80 (No. 1) Dec. 18. 1905. 10-11. Feu Ch. by CROMARTIE, DUKE AND EARL OF SUTHERLAND-To Betsy Bannerman and Catherine Bannerman, both residing in Helmsdale,-of 1095 square Yards of ground on which Buildings have been erected, bounded on south west by SUTHERLAND STREET, being part of Entailed Earldom and Estate of SUTHER-LAND, in Village of HELMSDALE and Parish of Kildonan,-reserving Minerals. Dated Nov. 18, 1905; with Warrant of Registration thereon, on behalf of said Grantees. Warrant of Registration increasing of Sasines. Presented by Don. Stewart, Register of Sasines. Lib. 35. 192.

(No. 1) Dec. 27. 1905. 10 - 11. 81 Disp. by Rev. JAMES MACDONALD, U.F. Church Minister, Shebster, Reay-To Arthur Johnston Ryle of Dornoch, M.A.,-of 2420 square Yards of ground, bounded on south east and north west by Roads, being part of Earldom and Estate of SUTHERLAND, at BISHOPFIELD, DORNOCH, in Parish of Dornoch. Dated Dec. 21, 1905; with Warrant of Registration thereon, on behalf of said Grantee. Presented by Don. Stewart, Register of Sasines.

Lib. 35. 198.

(No. 1) Dec. 29, 1905. 10-11. Disch. by MAGGIE MILLAR MACKAY ROSS, Loanscorriebest,-disburdening of Bond (dated 26th, and recorded in this Register 28th Jan. 1903) for £150, by Rev. James Macdonald, U.F. Church Minister, Shebster,-the subjects in the immediately preceding Minute. Dated Dec. 15, 1905; with Warrant of Registration thereon, on behalf of said James Macdonald. Presented by Don. Stewart, Register of Sasines.

Lib. 36, 3,

(No. 2) Dec. 29. 1905. 83 10-11. Disch. by ROBERT BRUCE, Solicitor, Thurso,-disburdening of Bond (dated 26th, and recorded in this Register 29th Jan. 1903) for £200, by Rev. James Macdonald, U.F. Church Minister, Shebster,-the subjects in the two immediately preceding Minutes. Dated Dec. 13, 1905; with Warrant of Registration thereon, on behalf of said James Macdonald. Presented by Don. Stewart, Register of Sasines.

#### Lib. 36. 4.

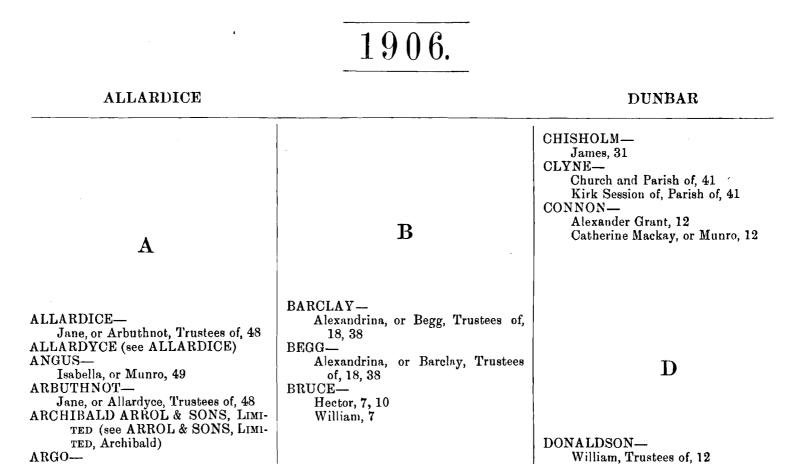
### 1905.

Lib. 35. 182.

EDENBURGH : PRINTED BY NEELL & COMPANY, LIMITED, FOR HIS MAJESTY'S STATIONERY OFFICE.

## INDEX OF PERSONS.

### SUTHERLAND.



Archibald, 17, 34, 51 ARMSTRONG— Adam, 6 ARROL & SONS, LIMITED— Archibald, 28

C CALEDONIAN BANKING COM-PANY, LIMITED, 19, 27, 31 49 CAMPBELL— Annie, 6 Hugh Fraser, 47, 48 DOUGLAS--Hugh, 32 William, 53 DOWEY--Edith Isobel, or Tewsley, 42 DUNBAR--John, Trustees of, 21

.

2 FARR	SUTHERLAND.	STUART 1906
${f F}$	MAC (see M <sup>o</sup> )	N
FARR— School Board of Parish of, 36 FINLAYSON—	M <sup>c</sup>	NORTH OF SCOTLAND HERITABLI
Robert, Trustees of, 45		INVESTMENT COMPANY, 20 27
FRANK— Jane, or Shepherd, Trustees of, 47, 48 Thomas Peirson, Trustees of, 47, 48	M°BEATH John, 51 John Hugh, 51 M°BETH (see M°BEATH) M°DONALD	NORTH OF SCOTLAND HERITABLE INVESTMENT COMPANY LIMITED, 27, 35
G	George, 44 M°KAY Alexander, 19, 51 Christina, 5 Isabel, 5 Jean Macleod, 5 John, 5 M°KENZIE Angus, 50 Denviron	Р
GOLSPIE— U.F. Church, 24 GORDON— Alexander M., 39 GRANT— Alexander, 27 Ann, or Tully, 1, 33 Janet, 33 GUILD— James Lyon, 42 GUILD & COMPANY, 42	Donald, 10 John, 37 Margaret, Trustees of, 4 Thomas, Trustees of, 4 MCLEOD Grace Ross, 35 William, 26 MCPHERSON Alexander, 13 Jane Sutherland, 22 William, 22 MCQUEEN David, 45	POLSON— Hugh, 29 Jemima, or Ross, 29
		R
Н	м	RAPSON — Edward William Justice, 8 ROSS — Andrew, 11, 21, 28, 32, 53 David, 38
HECTOR— Alexander, Trustees of, 47, 48 HELMSDALE— Masonic Lodge St. Donan, 23 HILL— Robert Robertson, 29	MATHESON— Hugh, 16 Hugh, Trustee of, 16 James, 15 MELVILLE— Barbara, or Sutherland, 20 David Gordon, 1	George, 17, 34 Henrietta Reid, or Munro, 32, 53 Jemima, or Polson, 29

New Yorks

ł

ł

.

**第**197

	John, 1 MIDDLETON— John Munro, 53 MITCHELL— Florence Grace, 9	S
J	James, 9 MONRO— Catherine Mackay, or Connon, 12 Henrietta Reid, or Ross, 32, 53 Isabella, or Angus, 49 William, 49	SCOTTISH TEMPERANCE LIFE ASSURANCE COMPANY, LIMI- TED, 13 SHEPHERD—
JAMES WATSON & COMPANY, LIMITED (see WATSON & COM- PANY, LIMITED, James)	MUNRO (see MONRO) MURRAY— James, 17, 34 James, Trustees of, 34	Jaue, or Frank, Trustees of, 47, 48 STEWART— Peter, 25 STUART (see STEWART)

1906. SUTHERLAND	SUTHERLAND.	wood 3
SUTHERLAND Alexander, 20, 30 Barbara, or Melville, 20 Donald, 8, 23, 26, 44 William, 30 SUTHERLAND Cromartie, Duke and Earl of, 11, 14, 15, 22, 24, 33, 36, 37, 39, 40, 41,		TOWN AND COUNTY BANK, LIMITED, 43, 50 TULLY— Ann, or Grant, 1, 33
43 Cromartie Sutherland Leveson Gower, Duke and Earl of, 2, 3, 46 George Granville William Suther- land Leveson Gower, Duke and	Т	W
Earl of, 1, 49, 51, 52 George Granville William Suther- land Leveson Gower, Duke and Earl of, Trustees of, 2, 46 SUTHERLAND— County Council of, 40	TAYLOR James Benjamin, 14 TEWSLEY Edith Isobel, or Dowey, 42 George M°Leod, 42	WATSON AND COMPANY, LIMITED,- James, 42 WOOD- Collingwood Lindsay, Trustees of, 46

.

• •

2), 2), 

## INDEX OF PLACES.

## SUTHERLAND.

# 1906.

٠

#### ALSCHOURBEG

#### DUIRNESS

A	Balnakill, 3 Balnamulick, 3 Bonar, 19 Bonar Bridge, 16, 19 Borgiemore, 3 Borlie, 3 Boroly, 3 Braetongue, 5 Bridge Street, 27 Brora, 30 — East, 25, 33 — Fishertown of, Road to, 28 — Golspie to Helmsdale, Road from,	Cambusavie, 40 Carumanoch, 3 Castle Street, 27, 42 Clyne, Subjects in Parish of, 21 Clyne Old Public School, 21 Cramugacle, 3 Crangillicle, 3 Crossbell, 3
Alschourbeg, 3 Alschourmore, 3 Ardbeg, 3 Ardmore, 3 Ardurness, 3 — Salmon Fishings on Water of, 3 Arnaboll, 3 Auldiunie, Forest Towns of, 3 Avongarrone, Water of, Salmon Fishings on, 3	43 – Helmsdale, Road to, from, 30 – North, 22, 41 – Roads and Streets with proper names (see under initial letters) – Subjects in or about, 1, 11, 20, 28, 43 Buona Vista, 25	D

	С	– Meikle I 52
3		— Roads a
		names — Subjects Parish
0	Caithness Road, Old, Helmsdale, 6, 26, 39	Drietary, Water
9	Caldabacklie, 3 Caldstroam, 3	Duirness, Water 3

Back Road, Golspie, 9 Balloan, 45

B

Dalkeapach, 3 Diriemore, Forest and Forest Lands of, 3 Dornoch-- Castle of Dornoch to Receiving House, Road from, 18, 38 Ferry, Road to, from, 49, and Streets with proper es (see under initial letters) ts in or about Town or h of, 18, 38, 47, 48, 49, 52 er of, Salmon Fishings on, er of, Salmon Fishings in,

2 DUKE'S WOOD	SUTHERLAND.	QUARTERS 1906.
Duke's Wood, 40 Dunrobin Street, 8, 17, 29, 34	Handcolme, 3 Handgyle, 3 Handhoan, 3 Handroyan, 3 Handryer, 3 Havesh, 3 Helmsdale— — East, 6, 13 — Kildonan, Road to, 17, 34 — Roads and Streets with proper names (see under initial letters)	М
Ε	Hoa, Island of, Miln of, 3 Houp, 3 Hunlowin, 3 — Miln and Miln Lands of, 3	Main Street, 15 Melness, 3
Eagle Inn, Dornoch, 42 East (see under respective final or proper names) Edderachilles, 3 Eriboll, 3		— Milns and Miln lands of, 3 Melvich, 36 Mussal, 3
	K	N
F		
Fenziedailles, 3 Feulin, 4, 50 Forret, 3 Fountain Road, 24 Fraskill, 3	Kealdale, 3 Keanlochbeg, 3 Keanlochbervie, 3 Keanlochmore, 3 Kearvag, 3 Keoldale, 3 Kildonan, Strath of, 14 Kilpheder, 17, 34 Kilpheder Burn, 14 Kinniesaide, 3	North (see under respective final or proper names)
	Kirkaboll, 3	0
G	$\mathbf L$	Old (see under respective final or proper names) Oldlanguart, 3
Galdwall, 3 Garnrone, Water of, Salmon Fishings on, 3	12	
Gavell, 3 Gerrongarve, 3 Golspie— — Golf Course, Road to, 24 — Roads and Streets with proper names (see under initial letters) — Street of, 9	Lairg, Lower, 44 Lettermore, 3 Lilleshall Street, 8, 17, 34 Loane, 3 Lochinver, 4, 50	Р

Handa, Island of, 3 Handchoirie, 3 — Salmon, &c., Fishings of, 3

i

Η

Quarters, 31

Pittentrail, 12, 37 Portskerra, 36

 $\mathbf{Q}$ 

1906.	REAY	SUTHERLAND.	WALLACE STREET 3
Reay, 3, 5 Releyden, 3 Ribigill, 3 Rispyne, 3	R	Sandwood, 3 Saxford—Saxfurd, 3 — Salmon Fishings of, 3 Scoriebeg, 3 Scorlumy, 3 Scouriemore, 3 Scrabuster, 3 Shoemaker Street— — East Brora, 33 — North Brora, 41 Shore Street, 8 Skerra, 3 Skibo, 31 Slamaness, 3 Stafford Street, 29 Strathbeg, 3 Strathmelness, 3 Strathmelness, 3 Strathnaver House, 45 Strathongue, 3 Sutherland, 2, 46 — Parts of, 1, 11, 12, 13, 14, 15, 22, 24, 33, 36, 37, 39, 40, 41, 43, 49, 50, 51, 52 Sutherland Street, 17, 23, 34	T Terragavich, 3 Tongue, 3, 35 — Miln and Miln lands of, 3 Torrantarrow, 3 Torrisdale, 3 Trentham Street, 7, 10
	S		W

.

• .

•

.



### SUTHERLAND.

### 1906.

1 (No. 1) Jan. 4. 1906. 10-11. Bond for £800 by DAVID GORDON MELVILLE, Chemist, Brora, and JOHN MELVILLE, Brickmaker, Brora-To Ann Tully or Grant, widow, residing in East Brora, Brora, and in security (I.) Disp. by said David Gordon Melville,-of 822 square Yards of ground, with Buildings thereon, bounded on west by Public Road and on south by Road to Brora Railway Station, being part of Earldom and Estate of SUTHER-LAND, in Village of BRORA and Parish of Clyne; and (II.) Assig. by said John Melville,-of Lease (dated 2nd and 10th Jun. 1874, and recorded in this Register 30th Nov. 1905) by George Granville William Sutherland Leveson Gower, Duke and Earl of Sutherland,-of Lot of ground, measuring 90 Feet in front and 110 Feet back, with Buildings thereon, bounded on west by Public Road to Helmsdale, being part of Estate and Earldom of SUTHERLAND, in Burgh of BRORA and Parish of Clyne. Dated Nov. 29 and Dec. 20, 1905; with Warrant of Registration thereon, on behalf of said Grantee. Presented by Don. Stewart, Register of Sasines.

Lib. 36. 5.

1

2 (No. 1) Jan. 31. 1906. 12-1. Bond for £72,659, 13s. 4d., and Disp. in security, by CROMARTIE SUTHERLAND LEVESON GOWER, DUKE AND EARL OF SUTHERLAND, heir of entail in possession of the Earldom and Estate of Sutherland-To said Duke and Earl of Sutherland, as an individual,-of the EARLDOM and ESTATE of SUTHERLAND, in Counties of Sutherland and Ross and Cromarty (formerly in Counties of Sutherland and Ross), as described in Disp. and Deed of Entail by George Granville William Sutherland Leveson Gower, Duke and Earl of Sutherland, recorded in this Register (County of Sutherland) 5th Nov. 1878, and in which said lands and others are declared to be designed and known by said name (under exceptions),-reserving power to Feu, &c.; and by which Bond and Disp. in security it is declared, and said first mentioned Duke and Earl of Sutherland, as an individual, consents and agrees that said Bond shall be and is thereby postponed to Bonds referred to, granted or to be granted for £100,000, over said lands and others, and to Bond for £70,841, 1s. 3d. by said first mentioned Duke and Earl of Sutherland, to Trustees of said second mentioned Duke and Earl of Sutherland, recorded in this Register 1st Mar. 1895. Dated Jan. 20, 1906; with Warrant of Registration thereon, for preservation as well as for publication, on behalf of said

Cromartie Sutherland Leveson Gower, Duke and Earl of Sutherland. Presented by Thos. Leadbetter, Writer, Edinburgh. (See ROSS AND CROMARTY.) Lib. 36. 8.

3 (No 2) Jan. 31. 1906. 12-1. Bond for £7314, 18s. 8d., and Disp. in security, by CROMARTIE SUTHERLAND LEVESON GOWER, DUKE AND EARL OF SUTHERLAND, heir of entail in possession of Estate and Country of Reay—Tc himself, as an individual, —of lands, Milns, Fishings, Teinds and others comprehend-ing and constituting the Estate and Country of REAY (with exception of Barony of Farr), in County of Sutherland or in County of Caithness, viz., Town and lands of RIBIGILL, Miln and Miln lands thereof, Keanlochmore, Keanlochbeg, Mussal, Dalkeapach, Handryer, Arnaboll and Salmon Fishings on Water of Drietary, Hunlowin, Miln and Miln lands, Eriboll, Strathbeg, Handchoirie, Houp and Salmon Fishings thereof, Forest and Forest lands of Diriemore and Forest Towns of Auldinnie and Loane, and Salmon Fishings thereof on Water of Garnrone, Ardbeg, Ardmore, Keanlochbervie, Alschourbeg, Alschourmore, Carumanoch, Sandwood, Kearvag, Havesh, Keoldale and Salmon Fishings in Water of Duirness and Cruives thereof, Crangillicle, Borlie, Slamaness, Balnakill, Forret, Gavell, Crossbell, Balnamulick, Sandgayes, Handhoan, Rispyne, Fraskill, Strathmelness, Melness, Milns and Miln lands of same, Handgyle, Scorlumy, Strathtongue, Caldabacklie, Tongue, Milu and Milu lands thereof, Kirkaboll, Scrabuster, Kinniesaide, Releyden, Oldlanguart, Torrantarrow, Lettermore, Borgiemore, Torrisdale, Skerra, Handroyan and Handcolme, lands of Edderachilles, with Pertinents thereof, viz., lands of Fenziedailles, Saxfurd or Saxford, with Salmon Fishings of same, Scoriebeg, Scouriemore, Caldstroam and Island of Handa, Teinds of lands and Barony of Ardurness, viz., of lands of Galdwall, Kealdale, Cramugacle, Gerrongarve, Terragavich, Carumanoch, Boroly, Slaness, and Salmon Fishings on Water of Avongarrone and Sandwood, and Salmon Fishings on Water of Ardurness and Fishing of Cruives thereof, with Miln of same and of Island of Hoa and other Islands there, with Seaports of the lands and others before mentioned, and all other Fishings of same as well in Fresh as Salt Waters, and lands of Sandwood, Alschourbeg and Alschourmore (under exceptions),-reserving power to Feu, &c. Dated Jan. 20, 1906; with Warrant of Registration thereon, for preservation as well as for publication, on behalf of said Grantee. Presented by Thos. Leadbetter, Writer, Edinburgh. (See CAITHNESS.) Lib. 36. 24.

4 (No. 1) Feb. 7. 1906. 10-11. Not. Instrument, Mar. Con. Trustees of THOMAS MAC-KENZIE, Merchant, Lochinver, and MARGARET MAC-KENZIE,—of Lot of Building ground, comprehending Lot of ground formerly let by Lease and Piece of ground, part of lands of FEULIN, bounded said Lot of ground on north by and extending 47½ Feet along Road from Inver Bridge to Lochinver House, and on west partly by a Lane, being part of Earldom and Estate of SUTHERLAND, at Lochinver, in Parish of Assynt;—on Extract Deed of Assump. (containing Gen. Convey.), dated 8th, and recorded in Books of Council and Session 11th Apr. 1904; and another Writ; with Warrant of Registration thereon, on behalf of said Trustees. Presented by Don. Stewart, Register of Sasines. Lib. 36. 38.

4-14

5 (No. 1) Feb. 12. 1906. 10—11. Bond for £100, and Disp. in security, by JOHN MACKAY, Shoemaker, Braetongue, Tongue—To Isabel Mackay and Jean Macleod Mackay, both residing in Swanson Street, Thurso, and Christina Mackay residing in Janet Street, Thurso, and survivors and survivor,—of 800 square Yards of ground, with Houses, &c. thereon, bounded on west by Public Road from Tongue to Thurso, being part of Estate and Country of REAY, at BRAETONGUE, in Parish of Tongue. Dated Feb. 5, 1906; with Warrant of Registration thereon, on behalf of said Grantees. Presented by Dou. Stewart, Register of Sasines. Lib. 36, 39.

6 (No. 1) Feb. 13. 1906. 10-11. Disch. by Curator to ANNIE CAMPBELL, daughter of deceased Paul Campbell, Boot and Shoemaker, Inverness, disburdening of Bond (dated 29th Nov., and recorded in this Register 7th Dec. 1904) for £100, by Adam Armstrong, Telegraph Superintendent, Flowerdale Villa, Greig Street, Inverness, to said Annie Campbell,—(I.) 10,224 square Feet of ground, bounded on west by OLD CAITHNESS ROAD, being part of Earldom and Estate of SUTHERLAND, in Village of HELMSDALE and Parish of Kildonan, and (II.) 624 square Yards of ground, bounded on south by Old Caithness Road and on east partly by a Road, in East Helmsdale. Dated Feb. 8, 1906; with Warrant of Registration thereon, on behalf of said Adam Armstrong. Presented by Don. Stewart, Register of Sasines.

Lib. 36, 41.

-1-4 --4

7 (No. 1) Feb. 14. 1906. 10-11. Not. Instrument, HECTOR BRUCE, Teacher, Cromore, Stornoway, in fee,—of 513 square Yards of ground, bounded on south east by TRENTHAM STREET, HELMSDALE, being part of Earldom and Estate of SUTHERLAND, in Parish of Kildonan;—on Gen. Settl., dated 19th Sept. 1899, by deceased William Bruce, Tailor, Helmsdale; and another Writ; with Warrant of Registration thereon, on behalf of said Hector Bruce. Presented by Don. Stewart, Register of Sasines. Lib. 36. 42.

8 (No. 1) Feb. 16. 1906. 10-11. Disp. by DONALD SUTHERLAND, Sergt.-Major, R.E. (retired), residing at Proncy House, Helmsdale—To Edward William Justice Rapson, General Dealer, The Mound,—of 816 square Yards of ground, whereon a Curing Yard and others have been erected, bounded on south west by SHORE STREET, on south east by LILLESHALL STREET and on north east and partly on north west by an open space in front of DUNROBIN STREET, being part of Earldom and Estate of SUTHERLAND, in Village of HELMSDALE and Parish of Kildonan. Dated Feb. 12, 1906; with Warrant of Registration thereon, on behalf of said Grantee. Presented by Don. Stewart, Register of Sasines. Lib. 36. 44. Rostellan, Golspie,—of 2026 square Yards of ground, bounded on south east by the Street and on north west by the Back Road, being part of Earldom and Estate of SUTHER-LAND, in Village and Parish of GOLSPIE;—on Extract of Last Will and Testament (containing Gen. Convey.), dated 20th Apr. 1901, and registered in Books of Council and Session 19th Oct. 1905, by deceased James Mitchell, Rostellan (sometime Hotelkeeper), Golspie; and another Writ; with Warrant of Registration thereon, on behalf of said Florence Grace Mitchell. Presented by Don. Stewart, Register of Sasines.

Lib. 36. 46.

10 (No. 1) Feb. 27. 1906. 10-11. Disp. by HECTOR BRUCE, Teacher, Cromore, Stornoway-To Donald McKenzie, Cooper, Dunrobin Street, Helmsdale,of 513 square Yards of ground, with Buildings thereon, bounded on south east by TRENTHAM STREET, HELMS-DALE, being part of Earldom and Estate of SUTHERLAND, in Parish of Kildonan. Dated Feb. 16, 1906; with Warrant of Registration thereon, on behalf of said Grantee. Presented by Don. Stewart, Register of Sasines.

Lib. 36. 47.

11 (No. 1) Mar. 2. 1906. 10-11. Feu Ch. by CROMARTIE, DUKE AND EARL OF SUTHER-LAND-To Andrew Ross, Hotelkeeper, Ulbster Arms Hotel, Halkirk,-of 1349 square Yards of ground, bounded on enst by Public Road or Street leading to Fishertown of Brora, being part of Entailed Earldom and Estate of SUTHER-LAND, in Village of BRORA and Parish of Clyne,-reserving Minerals. Dated Nov. 18, 1905; with Warrant of Registration thereon, on behalf of said Grantee. Presented by Don. Stewart, Register of Sasines.

Lib. 36. 49.

12 (No. 2) Mar. 2. 1906. 10-11. Disp. by Trustees of deceased WILLIAM DONALDSON, Chemist and Merchant, Brora-To Alexander Grant Connon, Morvich, Rogart, and his wife Catherine Mackay Munro or Connou, and survivor,—of 1533 square Yards of ground, with Shop and Dwelling House, &c. thereon, bounded on south west by Public Road from Lairg to Golspie and on south west by Public Road from Pittentrail to Sciberscross, being parts of Earldom and Estate of SUTHERLAND, at PITTENTRAIL, in Parish of Rogart. Dated Feb. 23, 1906; with Warrant of Registration thereon, on behalf of said Grantees. Presented by Don. Stewart, Register of Sasines. Lib. 36, 55.

13 (No. 1) Mar. 9. 1906. 10-11. Bond by ALEXANDER MACPHERSON, Mason, Helmsdale—To Scottish Temperance Life Assurance Company, Limited, Glasgow, for an annuity of £26, 17s. 8d., during  $8\frac{1}{2}$ years from 28th Apr. 1906 (the same to cease in event referred to or to be redeemable as therein mentioned), and in security, *Disp.*,—of 799 square Yards of ground, bounded on south east by Public Road from Helmsdale to The Ord of Caithness and on north by an old Road, being part of Earldom and Estate of SUTHERLAND, in EAST HELMS-DALE, in Parish of Kildonan. Dated Mar. 6, 1906; with

1906.

9 (No. 1) Feb. 22. 1906. 10-11. Not. Instrument, FLORENCE GRACE MITCHELL, Warrant of Registration thereon, on behalf of said Grantee. Presented by Don. Stewart, Register of Sasines.

Lib. 36. 57.

14 (No. 1) Mar. 16. 1906. 10-11. Feu Ch. by CROMARTIE, DUKE AND EARL OF SUTHER-LAND—To James Benjamin Taylor, Sherfield Manor, Basingstoke,—of 9486 square Yards of ground, bounded on south partly by Public Road from Helmsdale to Kinbrace, and on west by Salscraggie Burn, being part of Earldom and Estate of SUTHERLAND, at SALSCRAGGIE, in STRATH of KILDONAN, in Parish of Kildonan, with right of access

by Private Road on east, and to take Water for said ground and Buildings thereon, and on adjoining ground now held by said James Benjamin Taylor from the Kilpheder Burn, and right to drain said ground and said Buildings into said Salscraggie Burn,-reserving Minerals. Dated Feb. 22, 1906; with Warrant of Registration thereon, on behalf of said Grantee. Presented by Don. Stewart, Register of Sasines.

1906.

6.

ded

the

ERact

зу.),

and

llan

/ith

nce

of 6.

,— ,— IS-ID,

ant ted

CR-

tel, ast

ora,

ER-

erv-

gis-

by

)N,

on

or

nd, on

on

)SS, at 23,

of

of

y, 312 ot od ed

of

**S**-

h

Lib. 36, 62.

(No. 2) Mar. 16. 1906. 10---11. 15 Feu Ch. by CROMARTIE, DUKE AND EARL OF SUTHER-LAND-To James Matheson, Chemist, Golspie,-of 583 square Yards of ground, bounded on south by MAIN STREET, being part of Entailed Earldom and Estate of SUTHERLAND, in Village and Parish of GOLSPIE,— reserving Minerals. Dated Feb. 22, 1906; with Warrant of Registration thereon, on behalf of said Grantee. Presented by Don. Stewart, Register of Sasines. Lib. 36. 69.

(No. 1) Mar. 22, 1906. 10-11. 16 Not. Instrument, Trustee of decased HUGH MATHESON, Blacksmith, Bonar Bridge,—of Piece of Building ground and others described in Feu Ch. to Alexander Stuart Black, recorded in this Register 16th Mar. 1876, at BONAR BRIDGE, in Parish of Creich;—on Gen. Trust Disp. and Settl., dated 2nd Apr. 1902, by said Hugh Matheson; and another Writ; with Warrant of Registration thereon, on behalf of said Trustee. Presented by Don. Stewart, Register of Sasines. Lib. 36. 75.

17 (No. 1) Mar. 26. 1906. 10-11. Assig. by ARCHIBALD ARGO, Solicitor and County Clerk, Golspie-To James Murray, Grieve, sometime at Crakaig Loth, now residing in Gower Street, Brora,-of Bond (dated 4th, and recorded in this Register 8th Aug. 1904) for £400, by George Ross, Hotelkeeper, Helmsdale,—and also (I.) 854 square Yards of ground, bounded on south west by DUN-ROBIN STREET and on west by Public Road to Kildonan; (II.) 1114 square Yards of ground, bounded on south and south west partly by a Lane and partly by said Public Road and on east and north east by said Public Road; (III.) Piece of ground, bounded on north by and extending 158 Feet 2 inches along Sutherland Street and on west by and extending 114 Feet along Public Road from Helmsdale to Kil-donan, being part of subjects [1960 square Yards of ground, bounded on east by Lilleshall Street] described in Feu Ch. to said George Ross, recorded in this Register 26th Nov. 1888, all in Village of HELMSDALE; and (IV.) 21 Acres of land, bounded on south by said last mentioned Public Road, at Kilpheder, with access by Private Road on west, being all parts of Earldom and Estate of SUTHERLAND, in Parish of Kildonan, with Houses, &c. on said whole subjects. Dated Mar. 24, 1906; with Warrant of Registration thereon, on behalf of said Assignee. Presented by Don. Stewart, Register of Sasines.

Lib. 36. 76.

(No. 1) Apr. 10. 1906. 10-11. 18 Deed of Assump. by Trustees of late ALEXANDRINA BEGG or BARCLAY, wife of deceased Thomas Barclay, who resided at Skelbo Castle, containing Disp.—To said Trustees -disburdening of Bond (dated 19th, and recorded in this Register 21st Apr. 1886) for £100, by Alexander Mackay, sometime Cattle Dealer, now Merchant, Bonar Bridger, Piece of ground, bounded on south by Parliamentary Road from Bonar Bridge to Portinleik, in Village of BONAR, being the westmost portion of Piece of ground, part of Estate of SKIBO, in Village of BONARBRIDGE and Parish of Creich. Dated Apr. 11, 1906; with Warrant of Registration thereon, on behalf of said Alexander Mackay. Presented by Don. Stewart, Register of Sasines. Lib. 36. 84.

20 (No. 1) May 4. 1906. 10-11. Assig. by BARBARA MELVILLE or SUTHERLAND, Riverside Cottage, Brora-To Alfred Newton MacAulay, Solicitor, Golspie, to extent of £20, 10s.,-of Bond (dated 13th, and recorded in this Register 20th Jul. 1889) for £30, by deceased Alexander Sutherland, Flesher, Brora, to Trustees of North of Scotland Heritable Investment Company, Inverness,—and also Piece of ground [832 square Yards], being the subjects described in Feu Ch. to said Alexander Sutherland, recorded in this Register 3rd Jul. 1888, in Village of BRORA and Parish of Clyne. Dated Apr. 27, 1906; with Warrant of Registration thereon, on behalf of said Assignee. Presented by Don. Stewart, Register of Sasines.

Lib. 36. 85.

(No. 1) May 16. 1906. 10 - 11Bond for £500, and Disp. in security, by ANDREW ROSS, Kintradwell, Brora-To Trustees of John Dunbar, Merchant, Glasgow, and residing at Holme House, Inverness,-of 2645 square Yards of ground, with CLYNE OLD PUBLIC SCHOOL, &c. thereon, in Parish of Clyne. Dated May 8, 1906; with Warrant of Registration thereon, on behalf of said Grantees. Presented by Don. Stewart, Register of Sasines.

Lib. 36, 87.

22 (No. 1) May 21. 1906. 10-11. Feu Ch. by CROMARTIE, DUKE AND EARL OF SUTHER-LAND-To William Macpherson and Jane Sutherland Macpherson, both of East Brora Muir, Brora, and survivor,-of 1 Acre of ground, bounded on east by Public Road from Brora to Helmsdale, being part of Entailed Earldom and Estate of SUTHERLAND, at NORTH BRORA, in Parish of Clyne, -reserving Minerals. Dated Apr. 11, 1906; with Warrant of Registration thereon, on behalf of said Grantees. Presented by Don. Stewart, Register of Sasines.

Lib. 36. 89.

(No. 1) May 26. 1906. 10-11. Bond for £150, and Disp. in security, by Trustees for MASONIC LODGE ST. DONAN, HELMSDALE, No. 933, holding of Grand Lodge of Scotland-To Donald Suther-land, Proncy House, Helmsdale,-of 368 square Yards of ground, with Hall, &c. thereou, bounded on south by SUTHERLAND STREET, being part of EARLDOM AND ESTATE OF SUTHERLAND, in HELMSDALE and Parish of Kildonnan. Dated Apr. 26 and 27, 1906; with Warrant of Registration thereon, on behalf of said Grantee. Pre-sented by Don. Stewart, Register of Sasines. Lib. 36. 95.

and assumed Trustees,-of Lot of Building ground, bounded on south by and extending 40 Feet along Public Road from Castle of Dornoch to the Receiving House, and on east by a Lane, in Burgh and Parish of DORNOCH. Dated Mar. 10 and 12, 1906; with Warrant of Registration thereon, on behalf of Trustees of said Alexandrina Begg or Barclay. Presented by Don. Stewart, Register of Sasines. Lib. 36. 80.

19 (No. 1) Apr. 19: 1906. 10-11. Disch. by CALEDONIAN BANKING COMPANY, LIMITED,

24 (No. 1) Jun, 1. 1906. 3-4. Feu Ch. by CROMARTIE, DUKE AND EARL OF SUTHER-LAND-To Trustees for Congregation belonging to United Free Church of Scotland, Golspie,-of (I.) 3219 square Yards of ground, No. I on Sketch, bounded on south east by Road from Golspie to the Golf Course, at west end of Village of GOLSPIE, and (II.) 1579 square Yards of ground, No. II on Sketch, bounded on east by Fountain Road, Golspie, being parts of Entailed Earldom and Estate of

]

W.S.

### SUTHERLAND.

SUTHERLAND, in Parish of Golspie,—reserving Minerals. Dated Dec. 21, 1905; with Warrant of Registration thereon, on behalf of said Grantees. Presented by J. M. Balfour, Lib. 36. 100.

(No. 1) Jun. 2. 1906. 10-11. 25Bond for £250, and Disp. in security, by PETER STUART, Distillery Manager, Clynelish, Brora—To Alfred Newton MacAulay, Solicitor, Golspie,-of 2613 square Yards of ground, with Dwelling House known as BUONA VISTA, &c. thereon, bounded on south west by Accommodation Road to Brora Golf Links, being part of Earldom and Estate of SUTHERLAND, at EAST BRORA, in Parish of Clyne. Dated May 30, 1906; with Warrant of Registration thereon, on behalf of said Grantee. Presented by Don. Stewart, Register of Sasines. Lib. 36. 109.

10-11. (No. 1) Jun. 11. 1906. Disp. by DONALD SUTHERLAND, Proncy House, Helmsdale-To William McLeod, Photographer, Helmsdale,-of 555 square Yards of ground, with Buildings thereon, bounded on south west by OLD CAITHNESS ROAD, being part of Earldom and Estate of SUTHERLAND, in Village of HELMSDALE and Parish of Kildonan. Dated Jul. 15, 1905; with Warrant of Registration thereon, on behalf of said Grantee. Presented by Don. Stewart, Register of Sasines. Lib. 36, 111.

(No. 1) Jun. 26, 1906. 10 - 11.27 Assig. and Disch. by surviving Trustee of NORTH OF SCOTLAND HERITABLE INVESTMENT COMPANY, Inverness, with consent of North of Scotland Heritable Investment Company, Limited, Inverness, containing (I.) Assig .- To Caledonian Banking Company, Limited, to extent of £234, 10s. 8d.,—of Bond (dated 20th Aug., and recorded in this Register 12th Sept. 1902) for £250, by Alexander Grant, Butcher, Dornoch,-and also 227 square Yards of ground, with Buildings thereon, bounded on west by BRIDGE STREET, on east by WALLACE STREET and on south by CASTLE STREET, being part of Earldom and Estate of SUTHERLAND, in Burgh and Parish of DORNOCH; and (II.) Disch.,-disburdening, to extent of £15, 9s. 4d., of said Bond,—said subjects. Dated Jun. 14, 1906; with Warrant of Registration thereon, on behalf of said Assignee. Presented by Don. Stewart, Register of Sasines. Lib. 36. 113.

28 (No. 2) Jun. 26. 1906. 2-3. Disp. by ANDREW ROSS, Hotelkeeper, Ulbster Arms Hotel, Halkirk-To Archibald Arrol & Sons, Limited, 24 Coleman Street, London, E.C.,-of 1349 square Yards of ground, bounded on east by Public Road or Street leading to Fishertown of Brora, being part of Earldom and Estate of SUTHERLAND, in Village of BRORA and Parish of Clyne. Dated Jun. 25, 1906; with Warrant of Registration thereon, on behalf of said Grantee. Presented by James Oswald, S.S.C.

Lib. 36, 115.

on behalf of said Grantee. Presented by Don. Stewart, Register of Sasines.

Lib. 36. 117.

1906.

30 (No. 1) Jul. 7. 1906. 10-11. Not. Instrument, ALEXANDER SUTHERLAND, Draper, Brora,-of House Property at BRORA, described as 12,280 square Feet of ground, bounded on east by Parliamentary Road from Brora to Helmsdale, being part of Earldom and Estate of SUTHERLAND, in Parish of Clyne; - on Extract Will, dated 30th Aug. 1904, and registered in Books of Council and Session 4th Apr. 1906, by late William Sutherland, retired Merchant, Brora; and another Writ; with Warrant of Registration thereon, on behalf of said Alexander Sutherland. Presented by Don. Stewart, Register of Sasines.

Lib. 36. 119.

31 (No. 1) Jul. 10. 1906. 10-11. Disp. by CALEDONIAN BANKING COMPANY, LIMITED, Inverness-To James Chisholm residing at Quarters,-of 441 Poles of ground, with Dwelling House thereon, bounded ou west by Public Road from Bonar Bridge to Migdale, being part of Estate of SKIBO, at QUARTERS, in Parish of Creich. Dated Jul. 7, 1906; with Warrant of Registration thereon, on behalf of said Grantee. Presented by Don. Stewart, Register of Sasines.

Lib. 36. 121.

(No. 1) Jul. 18, 1906. 10-11.  $\mathbf{32}$ Bond for £600, by ANDREW ROSS, Hotelkeeper, Ulbster Arms Hotel, Halkirk, and Disp. in security by him, and his wife HENRIETTA REID MUNRO or ROSS—To Hugh Douglas, Little Dalcross, Croy,-of 893 square Yards of ground, with Buildings thereon, bounded on south west by GOWER STREET, on north west and north partly by Public Road from Loth to Golspie and on north east by a Public Lane, being part of Earldom and Estate of SUTHER-LAND, in Village of BRORA and Parish of Clyne. Dated and ratified Jul. 12, 1906; with Warrant of Registration thereon, on behalf of said Grantee. Presented by Don. Stewart, Register of Sasines. Lib. 36. 123.

10-11. (No. 1) Jul. 26. 1906. Feu Ch. by CROMARTIE, DUKE AND EARL OF SUTHER-LAND-To Ann Tully or Grant, East Brora, Brora, widow, in liferent only, and Janet Grant, Bridge Street, Dornoch, in fee,-of (I.) 772 square Yards of ground, bounded on south by SHOEMAKER STREET, on east by a Lane, on north by a back Road and on west by a Passage, and (II.) 837 square Yards of ground, bounded on north by said Street, being parts of Entailed EARLDOM and ESTATE of SUTHER-LAND, at EAST BRORA, in Parish of Clyne,-reserving Minerals. Dated Apr. 11, 1906; with Warrant of Registration thereon, on behalf of said Grantees. Presented by Thomas Curran, Register of Sasines.

Lib. 36. 126.

10-11. (No. 1) Jul. 5. 1906. Disp. by ROBERT ROBERTSON HILL residing at Navidale, Kildonan, with consent of Hugh Polson, Merchant and Shoemaker, Helmsdale—To Jemima Ross or Polson, wife of said Hugh Polson,—of Piece of ground, bounded on west by and extending 40 Feet 6 inches along STAFFORD STREET, HELMSDALE, and on south by and extending 80 Feet along DUNROBIN STREET, with Dwelling House and Shop thereon, being part of the subjects [1660 square Yards of ground described in Feu Ch. to said Granter, recorded in this Register 29th Aug. 1890, in Parish of Kildonan. Dated Jun. 11 and 15, 1906; with Warrant of Registration thereon,

-34 (No. 1) Jul. 31, 1906. 10-11 Not. Instrument, Trustees of deceased JAMES MURRAY, Grieve, residing in Gower Street, Brora,-of Bond (dated 4th, and recorded in this Register 8th Aug. 1904) for £400, by George Ross, Hotelkeeper, Helmsdale, to Archibald Argo, -over (I.) 854 square Yards of ground, bounded on south west by DUNROBIN STREET and on west by Public Road to Kildonan; (II.) 1114 square Yards of ground, bounded on south and south west partly by a Lane and partly by said Public Road and on east and north east by said Public Road; (III.) Piece of ground, bounded on north by and extending 158 Feet 2 inches along Sutherland Street and on west by and extending 114 Feet along Public Road from Helmsdale

to Kildonan, being part of subjects [1960 square Yards of ground, bounded on east by Lilleshall Street] described in Feu Ch. to said George Ross, recorded in this Register 26th Nov. 1888, all in Village of HELMSDALE; and (IV.) 21 Acres of land, bounded on south by said last mentioned Public Road, at Kilpheder, with access by Private Road on west, with Houses, &c. on said whole subjects, being parts of Earldom and Estate of SUTHERLAND, in Parish of Kil-donan;—on Extract Gen. Trust Disp. and Settl. and Codicil, dated 22nd Jan. and 26th Feb., and recorded in Books of Council and Session 12th Apr. 1906, by said James Murray; with Warrant of Registration thereon, on behalf of said Trus-tees. Presented by Thomas Curran, Register of Sasines.

Lib. 36. 132.

10—11. 35 (No. 1) Aug. 17. 1906. Bond for £500, and Disp. in security, by GRACE ROSS MACLEOD, Postmistress, Tongue—To North of Scotland Heritable Investment Company, Limited, Inverness,—of 1155 square Yards of ground, with Buildings thereou, bounded on east by Public Road and on north by a Lane, in Village of TONGUE. Dated Sept. 18, 1905; with War-rant of Registration thereon, on behalf of said Grantee. Presented by R. Barron, Register of Sasines. Lib. 36. 137.

36 (No. 2) Aug. 17. 1906. 10-11. Feu Ch. by CROMARTIE, DUKE AND EARL OF SUTHER-LAND-To School Board of Parish of Farr,-of (I.) 2420 square Yards of ground, bounded on north east by Upper Public Road through Portskerra and on south east by a Roadway or Cattle Pass, at PORTSKERRA, and (II.) 15121 square Yards of ground, bounded on north east by Public Road from Tongue to Thurso, at Melvich, being part of Entailed Earldom and Estate of SUTHERLAND, in Parish of Farr,-reserving Minerals. Dated Jul. 17, 1906; with Warrant of Registration thereon, on behalf of said Grantee. Presented by R. Barron, Register of Sasines. Lib. 36. 140.

37 (No. 1) Aug. 20. 1906. 10—11. Feu Ch. by CROMARTIE, DUKE AND EARL OF SUTHER. LAND-To John Mackenzie, Baker, Pittentrail, Rogart,-of 926 square Yards of ground, bounded on north by Public Road from Golspie to Lairg and on east by Public Road to Rogart Railway Station, being part of Entailed Earldom and Estate of SUTHERLAND, at PITTENTRAIL, in Parish of Rogart,-reserving Minerals. Dated Jun. 29, 1906; with Warrant of Registration thereon, on behalf of said Grantee. Presented by Don. Stewart, Register of Sasines.

Lib. 36. 146.

(No. 1) Aug. 27. 1906. 10-11. Disp. by Trustees of deceased ALEXANDRINA BEGG or BARCLAY, wife of deceased Thomas Barclay, who resided at Skelbo Castle-7'o David Ross 4 Haymarket Terrace, Register of Sasines. Edinburgh,-of Lot of Building ground, bounded on south by and extending 40 Feet along Public Road from Castle of Dornoch to the Receiving House, and on east by a Lane, in Burgh and Parish of DORNOCH. Dated May 22, 23 and 29, 1906; with Warrant of Registration thereon, on behalf of said Grantee. Presented by Don. Stewart, (No. 1) Oct. 23. 1906. 43 10 - 11. Register of Sasines. Feu Ch. by CROMARTIE, DUKE AND EARL OF SUTHER-Lib. 36, 152, LAND-To Town and County Bank, Limited,-of 1263 square Yards of ground, bounded on west by Public Road from Golspie to Helmsdale and on north by a Roadway from the Railway Station to said Public Road, being part of EARLDOM and ESTATE of SUTHERLAND, in Village of BRORA and Parish of Clyne,-reserving Minerals. Dated (No. 1) Sept. 5. 1906. 39 10 - 11. Oct. 9, 1906; with Warrant of Registration thereon, on Feu Ch. by CROMARTIE, DUKE AND EARL OF SUTHER-LAND-To Alexander M. Gordon, Carpenter, Helmsdale,behalf of said Grantee. Presented by Don. Stewart, Register of Sasines. of 1550 square Yards of ground, bounded on south by OLD Lib. 36. 178. 2

CAITHNESS ROAD, being part of entailed Earldom and Estate of SUTHERLAND, in Village of HELMSDALE and Parish of Kildonan,-reserving Minerals. Dated Aug. 18, 1906; with Warrant of Registration thereon, on behalf of said Grantee. Presented by Don. Stewart, Register of Sasines.

Lib. 36. 155.

40 (No. 1) Sept. 12. 1906. 12-1. Feu Ch. by CROMARTIE, DUKE AND EARL OF SUTHER-LAND—To County Council of Sutherland, as Local Authority for said County,—of  $1\frac{1}{2}$  Acre of ground on which is to be erected an Infectious Diseases Hospital for said County, being part of Entailed Earldom and Estate of SUTHER-LAND, at CAMBUSAVIE, in Parish of Dornoch, with right of access from Public Road by a Road 9 Feet wide, right to take Water for the Buildings from a Spring in The Dukes Wood, and right of Wayleave for a Sewage Pipe to the Sea below Cambusayie,—reserving Minerals. Dated Sept. 5, 1906; with Warrant of Registration thereon, on behalf of said Grantee. Presented by Don. Stewart, Register of Sasines. Lib, 36, 161.

41 (No. 1) Sept. 15. 1906. 10-11. Feu Ch. by CROMARTIE, DUKE AND EARL OF SUTHER-LAND-To Kirk Session of Parish of Clyne, as Trustees for Church and Parish of Clyne, and Congregation thereof,—of 2420 square Yards of ground, bounded on east by Public Road from Brora to Helmsdale and on north by SHOE-MAKER STREET, being part of Entailed Earldom and Estate of SUTHERLAND, at NORTH BRORA, in Parish of Clyne,-reserving Minerals. Dated Aug. 27, 1906; with Warrant of Registration thereon, for preservation as well as for publication, on behalf of said Grantees. Presented by A. Blake, Writer, Edinburgh. Lib. 36, 168.

42 (No. 1) Oct. 5. 1906. 10-11. Disp. by JAMES WATSON & COMPANY, LIMITED, Dundee, and GUILD & COMPANY, Brewers, Inverness, with consent of and by GEORGE MCLEOD TEWSLEY residing at Baikies Temperance Hotel, 222 Buchanan Street, Glasgow, heir-at-law of George MacLeod Tewsley, who resided at Eagle Hotel, Dornoch, and his widow EDITH ISOBEL DOWEY or TEWSLEY residing at Eagle Hotel foresaid—*To* said James Watson & Company, Limited, and James Lyon Guild, Brewer, Inverness, as Trustee for his said Firm of Guild & Company,-of (I.) Piece of ground whereon the EAGLE INN is erected [bounded on south by and extending 45 Feet along CASTLE STREET] and Lot of ground to north of said Inn, and (II.) 888 square Yards of ground, with Buildings thereon, bounded on north by Castle Street, being the Pieces of ground described in Feu Ch. to Williamina Munro or Gunn, recorded in this Register 30th Jun. 1896, being parts of Earldom and Estate of SUTHERLAND, in Burgh and Parish of Dornoch. Dated Sept. 7, 19, 20 and 22, 1906; with Warrant of Registration thereon, on behalf of said James Watson & Company, Limited, and James Lyon Guild, as Trustee foresaid. Presented by Don. Stewart,

Lib. 36, 175.

**1906**.

44 (No. 1) Nov. 6. 1906. 10 - 11. Bond for £400 (besides £1 yearly for Premium of Insurance), and Disp. in security, by GEORGE MACDONALD, retired Merchant, formerly Crofter, Lower Lairg, Lairg-To Donald Sutherland, Proncy House, Helmsdale,—of lands and others extending to 10 Acres 2 roods 32 poles, with Buildings thereon, being the lands and others described in Disp, to said Granter, recorded in this Register 11th Jan. 1896, in Township of LOWER LAIRG. Dated Nov. 1, 1906; with Warrant of Registration thereon, on behalf of said Grantee. Presented by Don. Stewart, Register of Sasines. Lib. 36, 185.

45 (No. 1) Nov. 12. 1906. 11-12. Disch. by Trustees of deceased ROBERT FINLAYSON, Drysalter, who resided at 17 Cluny Gardens, Edinburgh,disburdening of Bond (dated 8th, and recorded in this Register 15th May 1899) for £800, by David M°Queen, Wine Merchant, sometime 6 now 9 and 11 Hanover Street, Edinburgh, and Cork Manufacturer, sometime 1 Wellington Place, now 3, 5 and 7 Elbe Street, Leith, -30 Poles of ground, Lot 8 on Feuing Plan, with STRATHNAVER HOUSE thereon, bounded on south and west by new Roads, being part of Estate of BALLOAN, in Parish of Dornoch. Dated Oct. 29 and 30, 1906; with Warrant of Registration thereon, on behalf of said David McQueen. Presented by Richard A. Spaven, Writer, Edinburgh. Lib. 36. 187.

(No. 2) Nov. 12, 1906. 46 Assig. by Trustees of deceased GEORGE GRANVILLE WILLIAM SUTHERLAND LEVESON GOWER, DUKE AND EARL OF SUTHERLAND, with consent of Cromartie Sutherland Leveson Gower, Duke and Earl of Sutherland-To Trustees of late Collingwood Lindsay Wood of Freeland, to extent of £10,000,—of Bond (dated 14th and 23rd Feb., and recorded in this Register 1st Mar. 1895) for £70,841, 1s. 3d., by said Cromartie Sutherland Leveson Gower, Duke and Earl of Sutherland,-and also the Earldom and Estate of SUTHERLAND, in Counties of Sutherland and Ross and Cromarty (formerly Counties of Sutherland and Ross) as described in Disp. and Deed of Entail, recorded in this Register (Counties of Sutherland and Ross) 5th Nov. 1878, and in which said lands and others are declared to be designed and known by said name (under exceptions). Dated Nov. 9, 1906; with Warrant of Registration thereon, on behalf of said Assignees. Presented by John G. Robertson, Writer, Edinburgh. (See Ross AND CROMARTY.) Lib. 36. 189.

(No. 1) Nov. 13. 1906. 10 - 1147 Disch by Mar. Con. Trustees of deceased THOMAS PEIR-SON FRANK, Farmer, Kirbymoorside, Yorkshire, and JANE SHEPHERD or FRANK, *— disburdening*, to extent of £50, of Bond (dated 24th, and recorded in this Register 27th Nov. 1885) for £400, by Hugh Fraser Campbell, sometime English Master in Grammar School, Aberdeen, now Advocate, Aberdeen, to Trustees of Alexander Hector,-the subjects in Burgh of DORNOCH, described in Not. Instrument of said Hugh Fraser Campbell, recorded in this Register 25th Nov. 1885 [see Minute No. 170, 25th Nov. 1885]. Dated Nov. 9 and 10, 1906; with Warrant of Registration thereon, on

English Master in Grammar School, Aberdeen, to Trustees of Alexander Hector,-and also (I.) principal Dwelling House, with Offices attached, and enclosed Garden ground, bounded on east by the Street or Lane leading from High Street to the Manse and on south by a Lane, which Tenement of land and Houses comprises an Area of 1 Rood 5 poles 3 yards 1 foot, and (II.) Piece of ground, with Dwelling House, &c. thereon, and Garden attached, containing in all 29 Poles 25 yards, bounded on east by a Lane leading towards the Manse, and on north by Public Street or Road, being part of Tenement of Houses and Gardens, all in Burgh and Parish of DORNOCH. Dated Nov. 9 and 10, 1906; with Warrant of Registration thereon, on behalf of said Assignees. Presented by Don. Stewart, Register of Sasines. Lib. 37. 3.

(No. 1) Nov. 19. 1906. 49 10-11. Assig. by CALEDONIAN BANKING COMPANY, LIMITED, with consent of and by WILLIAM MUNRO, Builder and Mason, Dornoch—To Isabella Munro or Angus, wife of Alexander Angus, M.A., North View, Smirthwaite Street, Wakefield,-of Lease (dated 27th Aug. and 6th Sept. 1869, and recorded in this Register 9th Jul. 1896) by George Granville William Sutherland Leveson Gower, Duke and Earl of Sutherland,—of Lot of ground, bounded on north by and measuring 107 Feet on Road from Dornoch to Meikle Ferry and on east by and measuring 124 Feet on a Roadway, being part of Estate and Earldom of SUTHERLAND, in Burgh and Parish of DORNOCH. Dated Nov. 13 and 14, 1906; with Warrant of Registration thereon, on behalf of said Assignee. Presented by Don. Stewart, Register of Sasines.

Lib. 37. 8.

(No. 1) Nov. 24. 1906. 50 10 - 11. Bond for Cash Credit of £250 by ANGUS MACKENZIE, Merchant, the Stores, Lochinver, and others, and Disp. in security by said Angus Mackenzie-To Town and County Bank, Limited,-of 2837 square Yards of ground, with Buildings thereon, bounded on south west partly by a Passage and on north west by Public Road, being parts of Earldom and Estate of SUTHERLAND, at FEULIN, LOCHINVER, in Parish of Assynt (under exception). Dated Nov. 20, 1906; with Warrant of Registration thereon, on behalf of said Grantee. Presented by Don. Stewart, Register of Sasines.

Lib. 37. 11.

(No. 1) Dec. 8. 1906. 10-11. Assig. by ARCHIBALD ARGO, Solicitor, Golspie-To Alexander Mackay, Road Contractor, Golspie,-of Lease (dated 18th and 26th, and recorded in this Register 31st Jan. 1883) by George Granville William Sutherland Leveson Gower, Duke and Earl of Sutherland,-of 3060 square Feet of ground, bounded on south by Road from Main Street to Free Church, being part of Earldom and Estate of SUTHERLAND, in Village and Parish of GOLSPIE. Dated Dec. 6, 1906; with Warrant of Registration thereon, on behalf of said Assignee. Presented by Don. Stewart, Register of Sasines.

Lib. 37, 16.

1906.

Dihu То Li the the

19

behalf of said Hugh Fraser Campbell. Presented by Don. Stewart, Register of Sasines. Lib. 36. 195.

(No. 1) Nov. 15. 1906. 10 - 11.Assig. by Mar. Con. Trustees of deceased THOMAS PEIR-SON FRANK, sometime Farmer, Kirbymoorside, Yorkshire, and JANE SHEPHERD or FRANK-To Trustees of deceased Jane Arbuthnot or Allardyce of 12 Arundel Gardens, Nottinghill, London, widow, to extent of £350,of Bond (dated 24th, and recorded in this Register 27th Nov. 1885) for £400, by Hugh Fraser Campbell, sometime

52 (No. 1) Dec. 27. 1906. 10-11. Not. Instrument, JOHN HUGH MACBETH residing at Alma House, Newport, Fife,-of Lease (dated 20th May and 10th Jul. 1879, and recorded in this Register 15th May 1880) by deceased George Granville William Sutherland Leveson Gower, Duke and Earl of Sutherland,-of 6750 square Feet of ground, bounded on north by Public Road from Dornoch to Meikle Ferry, being part of Earldom and Estate of SUTHERLAND, in Burgh and Parish of DOR-NOCH;—on Decr. of Gen. Serv., dated 20th and recorded in Chancery 21st Nov. 1906 of said John Hugh MacBeth, as heir of his father John MacBeth, Sergeant Instructor of Volunteers, Dornoch; with Warrant of Registration thereon, on behalf of said John Hugh MacBeth. Presented by Don. Stewart, Register of Sasines. Lib. 37. 18.

### 1906.

### SUTHERLAND.

53 (No. 1) Dec. 31. 1906. 2-3. Disp. by HENRIETTA REID MUNRO or ROSS and her husband ANDREW ROSS, Ulbster Arms Hotel, Halkirk-To William Douglas, Agent of Town and County Bank, Limited, Inverness, and John Munro Middleton, Solicitor there, jointly,-of 893 square Yards of ground, with Buildings thereon, bounded on south west by GOWER STREET, on

north west and north partly by Public Road from Loth to Golspie and on north east by a Public Lane, being part of Earldom and Estate of SUTHERLAND, in Village of BRORA and Parish of Clyne. Dated 21st and 22nd, and ratified 22nd Dec. 1906; with Warrant of Registration thereon, on behalf of said Grantees. Presented by Alex. Ross, S.S.C., Edinburgh. Lib. 37. 19.

Lib. 37. 19.

ŝ;

EDINBURGH : PRINTED BY NEILL & COMPANY, LIMITED, FOR HIS MAJESTY'S STATIONERY OFFICE.

# INDEX OF PERSONS.

### SUTHERLAND.

1907.

#### ALLARDICE

DRISCOLL COCK—

Georgiana Amy, or Murray, 31

Isabella, or Woodward, 33 COLLIE-Georgina Helen Sutherland, or Mac-BLAIR-Isabella, or M<sup>c</sup>Pherson, 38 BRIDGEFORD— George, 71 George, Trustee of, 71 BRITISH LINEN BANK — BRITISH LINEN COMPANY, 85, 86 BRUCE Gregor, 10 CONNON— Alexander Grant, 15 A William, 15 COX (see COCK) CREICH-BRUCE-Minister and Heritors of Parish of, George, 18, 31 39 ALLARDICE-Parish of, 39 Jane, or Arbuthnot, Trustees of, 79 ALLARDYCE (see ALLARDICE) ARBUTHNOT— CUTHBERT-Jane, or Macpherson, 88 Jane, or Allardyce, Trustees of, 79

С

В	CALEDONIAN BANKING COMPANY —CALEDONIAN BANKING COMPANY LINUTE 14 66 67	1
BANK OF SCOTLAND (see under SCOTLAND) BANNERMAN— Jessie, or M <sup>c</sup> Leod, 39 John, 69 Thomas Gunn, 49, 50 BARROW—	COMPANY, LIMITED, 14, 66, 67, 72, 81, 83 CAMPBELL— Alexander, 72 Duncan, 68, 72 Hugh Fraser, 57, 79 CAMPBELL— D. & A., 68, 72 CLARK— Anne, or Munro, 27 John, 8, 9	DEMI A G DORN M DOUG H W DRISC
Dorothea Mary, 2	John, Trustees of, 8, 9, 11, 26	

BELL---

George, 41

DEMPSTER— Adam, 10 George, 8, 9, 88 DORNOCH— Magistrates and Town Council of, 53 DOUGLAS— Hugh, 34 William, 35 DRISCOLL— Thomas, 80

and the second state of the second state of the

D

<b>2</b>	FARR	SUTHERLAND.	M°KENZIE 1907.
		HALIFAX AND HUDDERSFIELD UNION BANKING COMPANY, LIMITED, 74	KID— Harriet Hamilton, 19, 20 KYDD (see KID)
		HALL— Henrietta Philippina, or Grant, 22 Henrietta Philippina, or Grant, Trustees of, 22 HECTOR—	
	${f F}$	Alexander, Trustees of, 79 HENDERSON— Wilhelmina, or Gunn, 24, 51 HIGHLAND RAILWAY COMPANY, 13, 23	
	hurch of Scotland, 78	HILL— Robert Robertson, 44	L
ORBES— John, 5 John, 7 ORSYTH- Andrey	55, 75 Frustees of, 55, 75 —		LINDSAY Mary, or Myron, 80
Isabella RASER	a, or Mackay, 73	T	LOYAL LODGES OF ODDFELLOWS (see under ODDFELLOWS)
FARR,			
		INVERNESS INVESTMENT AND PERMANENT BUILDING SO-	
	~	CIETY, 63	$\mathbf{MAC} \ (\mathbf{see} \ \mathbf{M}^{\mathbf{c}})$
	G		$\mathbf{M}^{\mathrm{c}}$
IBSON	s, 27	J	MºBEATH-
HLCHRIS Margan RANT— Ann, on		U	John, 21 John Hugh, 17, 21 M°BETH (see M°BEATH) M°CRAE—
Ann, or Christi Donald Donald Henrie	r Tully, Executor of, 62, 65 na, or Murray, 1	JEANS James, 19, 20 JOHNSTON C. Montague, 5, 6 Montague Joseph Charles Somerset,	Donald, 60 Mary, or Tait, 59 William Tait, 59 M°CROSTIE— James, 25 James, Executors of, 25
John, 6 Mary A RAY— Sarah,	of, 22 51, 83, 84 Anne, or Mackay, 54 or M°Intosh, 57	5, 6 Montague Joseph Charles Somersat, Trustees of, 5, 6 Victoria Louise, or Stewart, 5, 6 Victoria Louise, or Stewart, Trustees	M°DONALD— Angus, 12 Annie, 37 George, 49, 52 Isabella, or MacPherson, 12
	Frustees of, 51 mina, or Henderson, 24, 51	of, 5, 6 Victoria Louise Montague, or Stewart (see Victoria Louise, or Stewart) JOHNSTONE (see JOHNSTON)	M°GILLIVRAY— George, 36, 37, 38, 40 M°GREGOR— Georgina Helen Sutherland, or Collie, 10
			M°INTOSH— Ellen, 57 George, 57 Sarab or Grav. 57

HADWEN-Adele Louise, or Rougemont, 74 Charlotte Amy, or Maxwell, 74 George Arthur, Trustee of, 74 HADWEN-Adele Louise, or Rougemont, 74 Charlotte Amy, or Maxwell, 74 George Arthur, Trustee of, 74 HADWEN-Adele Louise, or Rougemont, 74 Catherine, 43 John, 16 John, Executors of, 16, 43 HADWEN-Adele Louise, or Rougemont, 74 Catherine, 43 John, 16 John, Executors of, 16, 43 HADWEN-Adele Louise, or Rougemont, 74 Catherine, 43 John, 16 John, Executors of, 16, 43 HADWEN-Angus, 55, 75 John, 45 Mary Anne, or Grant, 54 Robert, 85, 86, 87 Roderick, 61, 63 Thomas, 48, 56 Mary Anne, or Grant, 54 Robert, 85, 86, 87 Roderick, 61, 63 Thomas, 48, 56 Mary Anne, or Grant, 54 Robert, 85, 86, 87 Roderick, 61, 63 Thomas, 48, 56 Mary Anne, or Grant, 54 Robert, 85, 75 John, 45 Murdoch Wemyss Grant, 45

<b>1907.</b> M°LEAN	SUTHERLAND.	SUTHERLAND 3
M°LEAN Charles, Trustees of, 50 M°LEOD Alice, 39 Annie, 39 Annie, or M°Pherson, 39 Jane, or Mackay, 39 Jessie, or Bannerman, 39 Marion, 39 William, 89 M°PHERSON Angus, 12 Annie, or M°Leod, 39 Catherine, or Martin, 12 Isabella, or Blair, 38 Isabella, or MacDonald, 12 Jane, 12, 88 Jane, or Cuthbert, 88 John, Trustees of, 12 Margaret, 12 William, 12 M°RAE (see M°CRAE) M°ROSTY (see M°CROSTIE) M°TAVISH Patrick Duncan, 27	MURRAY Catherine, 1 Christina, or Grant, 1 Donald, 1 Donald William Murray, 85, 86, 87 Elizabeth, 1 Georgiana Amy, or Cox, 31 Grant, 85, 86 Janet, 1 Janetus, 85, 86 John, 1, 69 Margaret, 1 William, 86 MURRAY & COMPANY, 85, 86 MYRON Mary, or Lindsay, 80 NeILL Benjamin, 7 NORTH OF SCOTLAND HERITABLE INVESTMENT COMPANY, 47 NORTH OF SCOTLAND HERITABLE ( INVESTMENT COMPANY, 47	R RITCHIE— Robert Lamont, 42, 46 ROSS— Alexander, 41 Audrew, 32, 33, 34, 35, 85, 87 George, 12 Helen, 89 Henrietta Reid, or Munro, 32, 33, 34, 35 James, 24 James, Trustee of, 24 Jane, 89 Jemima, or Polson, 44 John Alexander, 89 Marion, or Matheson, 77 Norman, 88 William, 89 ROUGEMONT— Adele Louise, or Hadwen, 74 ROWAND— Andrew, 76
) M		S
	Ο	SANDERSON— John, 36 SANDISON (see SANDERSON)
MARTIN— Catherine, or Macpherson, 12 George Washington, 12 MASONIC LODGE, ST GILBERT, GRAND LODGE OF SCOTLAN 42, 46 MATHESON— John, 77 Marion, or Ross, 77 MAXWELL— Charlotte Amy, or Hadwen, 74 MELVILLE— David Gordon, 59, 62, 65 John, 59, 62, 65	OF ID, ODDFELLOWS— Loyal St Barr's Lodge of National Independent Order of, 42, 46	SCOTLAND— Bank of, 66, 67, 68, 82, 84 SMITH— Annie, or Mackay, 61, 63 Elsie Bruce, or Munro, 41 STANDARD PROPERTY INVEST MENT COMPANY, LIMITED, 32 56 STEWART— James, Trustees of, 5, 6 Victoria Louise, or Johnstone Montague Johnstone, 5, 6 Victoria Louise, or Johnstone
MIDDLETON- John Munro, 35 MONRO- Anne, or Clark, 27 Elsie Bruce, or Smith, 41 Euphemia Macdonald, 28, 29, 30 George, 26, 27, 28, 29, 30 Henrietta Reid, or Ross, 32, 33, 35 Mary Ann, Trustees for, 28, 29, 3	30	Montague Johnstone, Trustees of 5, 6 STOBIE Charles, 3 SUTHERLAND Donald, 43, 51, 52, 75 William, 70 SUTHERLAND Cromartie, Duke and Earl of, 2, 7 10, 13, 14, 17, 18, 21, 23, 48, 53
Robert, 11, 12, 28, 29, 30 Robert, Trustees of, 12	POLSON Hugh, 44 Jemima, or Ross, 44	60, 64, 70, 73, 76, 77, 78 Cromartie, Sutherland Leveson Gower, Duke and Earl of, 5, 6 George Granville William Suther land Leveson Gower, Duke and Earl of, 17, 59, 62, 65, 83, 84

ì

ý,

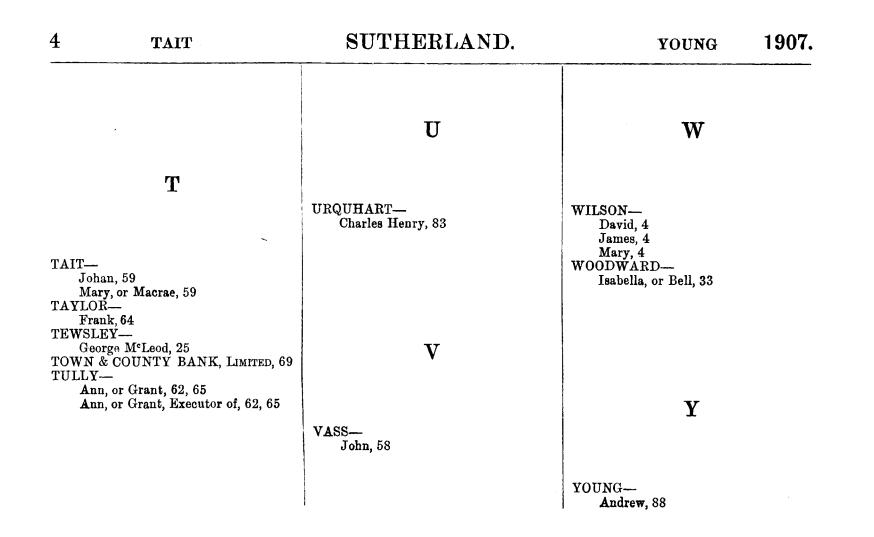
. 1

:1

٦

in the

10 S 1000





## INDEX OF PLACES.

## SUTHERLAND.

1907.

٠

BADCALL

/

GOLSPIE

Cathedral Street, 66, 83, 84 Clyne-— Parish of, Subjects in, 15 Clynehill, 15 Β  $\mathbf{E}$ Clynelish Road, 3 Croft Madoch—Croftmaidoch (see Bishop-field) Eagle Inn, 25 Badcall, 60 Balblair, 74 Bettyhill, 78 East (see under respective final or proper names) Embo, 2, 14 Bishopfield, 23, 71, 76 Bonar-Bonar Bridge, 8, 9, 11, 12, 26, 27, 28, 29, 30, 36, 37, 38, 40, 67, 88 D Brora-- Harbour of, Subjects near, 10 \_ Loth, Road from, to, 13 Roads and Streets with proper  $\mathbf{F}$ \_ names (see under initial letters) Subjects in or about, 59, 62, 65, Dornoch--

85, 86 Brora to Helmsdale, Road from, 15	<ul> <li>Littletown of, 61, 63</li> <li>Meikle Ferry, Road to, from, 17, 21</li> <li>Roads and Streets with proper names (see under initial letters)</li> <li>Subjects in or about Town or Parish of, 41, 42, 46, 71, 79</li> <li>Dunrobin Street, 16, 39, 43, 44</li> </ul>	Feulin, 55, 75
С		G
Caithness Road Old, 51, 89 Castle Street, 22, 25, 57		Golspie— — Kirkton to Little Ferry, Road from, 13 1

<b>2</b>	GOLSPIE	SUTHERLAND.	WELL STREET 1907.
— R — Si	-continued oads and Streets with prope names (see under initial letter ubjects in or about, 13, 69, 77 treet, 32, 33, 34, 35, 87 l, 15, 80	M M	S
	Ē	Mackaill, 74 Main Street, 1, 4 Mosshill, 86 Mound Station, Subjects in or about, 13 Mound Street, 25	St Gilbert—Gilbert's Street, 19, 20, 22, 73 Shore Street (see Harbour Street) Skibo, 12, 36, 37, 38, 40, 67, 74, 88 Spinningdale, 58 Stafford Street, 44, 70 Stoer, 54 Sutherland, 2, 5, 6, 7, 10, 13, 14, 17, 18, 21, 23, 48, 53, 64, 70, 73, 76, 77, 78, 21, 22
Helmsda — E — R — S	Street, 16, 24, 43 le— ast, 51, 81, 82 coads and Streets with prop names (see under initial letter ubjects in or about, 89 reet, 53, 57	er s) O	77, 78, 81, 82 — Roads and Streets with proper names (see under initial letters) Sutherland Street, 31, 39, 47, 48, 56, 70
		Old (see under respective final or proper names)	
	K		Т
Kildonai — S	n trath of, 64	Р	Tigh-an-ab, 64 Tongue Road, 8, 9, 11, 26, 27, 28, 29, 30 Tordarroch, 57 Trentham Street, 24
		Pittentrail, 68, 72	
	L		
Lilleshal Litchfiel	ower, 49, 50, 52 l Street, 31 d Street, 16, 43	${f R}$	W
Lo <b>c</b> hinve Lower (	er, 45 see under respective final proper names)	or Reay, 60	Well Street, 61, 63

.

.

### SUTHERLAND.

1907.

1 (No. 1) Jan. 2. 1907. 10-11. Not. Instrument, CHRISTINA GRANT or MURRAY, widow of Donald Murray, Carpenter and Coachbuilder, Golspie, residing in Golspie, in liferent, and JOHN MURRAY, Carpenter, Golspie, DONALD MURRAY, Apprentice Draper, Golspie, CATHERINE MURRAY residing in Golspie, JANET MURRAY residing at 6 Cobden Road, Mayfield, Edinburgh, ELIZABETH MURRAY residing in Golspie, and MARGARET MURRAY residing at 13 South Learmonth Gardens, Edinburgh, equally, in fee,-of 770 square Yards of ground, bounded on north by MAIN STREET, on east by small Burn known as Altnatagart and on south by the Sea Shore, being part of Earldom and Estate of SUTHERLAND, in Village and Parish of Golspie;-on Extract Settl. (containing Gen. Couvey.). dated 2nd Oct. 1905, and registered in Books of Council and Session 15th Dec. 1906, by said first mentioned Donald Murray; and another Writ; with Warrant of Registration thereon, on behalf of said Christina Grant or Murray, John Murray, said second mentioned Donald Murray, said Catherine Murray, Janet Murray, Elizabeth Murray and Margaret Murray. Presented by Don. Stewart, Register of Sasines.

Lib. 37. 21.

1

2 (No. 1) Jan. 21. 1907. 10-11. Feu Ch. by CROMARTIE, DUKE AND EARL OF SUTHER-LAND-To Dorothea Mary Barrow, Northfield, Dornoch,of 1575 square Yards of ground on which a Cottage Hospital has been erected, being part of Earldom and Estate of SUTHERLAND, in Village of EMBO and Parish of Dornoch, -reserving Minerals. Dated Dec. 22, 1906; with Warrant of Registration thereon, on behalf of said Grantee. Presented by Don. Stewart, Register of Sasines. Lib. 37. 23. rant of Registration thereon, on behalf of said George M°Kay. Presented by A. H. C. Lamb, Writer, Edinburgh.

LAD. 37. 29.

4 (No. 1) Jan. 28. 1907. 10-11. Disch. by MARY WILSON residing in Golspie,—disburdening of Bond (dated 21st, and recorded in this Register 25th Oct. 1902) for £143, by James Wilson and David Wilson, Bakers and Grocers, Golspie,—(I.) 280 square Yards of ground, bounded on north west by MAIN STREET of Village of GOLSPIE and on south west by a Public Lane to the Shore, and (II.) 596 square Yards of ground, bounded on north west by said Street, on north east by a Road or Lane, on south east by the Sea Shore and on south west partly by said I subjects, and partly by said Public Lane, being parts of Earldom and Estate of SUTHERLAND, in Parish of Golspie. Dated Jan. 24, 1907; with Warrant of Registration thereon, on behalf of said James Wilson and David Wilson. Presented by Don. Stewart, Register of Sasines.

Lib. 37. 31,

5 (No. 1) Feb. 13. 1907. 10-11. Assig. by Trustees of JAMES STEWART, Iron Tube Manufacturer, Glasgow and Coatbridge, with consent of Victoria Louise Stewart now Johnstone (or Montague Johnstone) and Montague Joseph Charles Somerset Johnstone (subscribing C. Montague Johnstone). Lieut., Royal Scots Grevs, presently stationed at Piershill Barracks, Edinburgh-To Mar. Con. Trustees of said Montague Joseph Charles Somerset Johnstone and Victoria Louise Stewart, to extent of £2500,-of Bond (dated 13th, and recorded in this Register 18th Feb. 1895) for £25,000, by Cromartie Sutherland Leveson Gower, Duke and Earl of Sutherland,-and also Earldom and Estate of SUTHERLAND, in Counties of Sutherland and Ross and Cromarty (formerly Counties of Sutherland and Ross) as described in Disp. and Deed of Entail by George Granville William Sutherland Leveson Gower, Duke and Earl of Sutherland, recorded in this Register (Counties of Sutherland and Ross) 5th Nov. 1878, and in which said lands and others are declared to be designed and known by said name (under exceptions). Dated Jan. 28 and 29 and Feb. 7, 1907; with Warrant of Registration thereon, on behalf of said

3 (No. 1) Jan. 23. 1907. 12-1. Disch. by Rev. CHARLES STOBIE, Minister of Quoad Sacra Parish of Whalsay and Skerries, Shetland,—disburdening of Bond (dated 13th Jun., and recorded in this Register 18th Jul. 1895) for £150, by George M<sup>c</sup>Kay, Schoolmaster, residing at Skerries, Whalsay, Shetland,—711 square Yards of ground, bounded on south by CLYNELISH ROAD, BRORA, being part of Earldom and Estate of SUTHER-LAND, in Parish of Clyne. Dated Jan. 16, 1907; with WarAssignees. Presented by Don. Stewart, Register of Sasines. (See Ross and Cromarty.) Lib. 37. 32.

6 (No. 2) Feb. 13. 1907. 10-11. Assig. by Trustees of JAMES STEWART, Iron Tube Manufacturer, Glasgow and Coatbridge, with consent of Victoria Louise Stewart now Johnstone (or Montague Johnstone), and Montague Joseph Charles Somerset Johnstone (subscribing C. Montague Johnstone), Lieut., Royal Scots Greys, presently stationed at Piershill Barracks, Edinburgh-To Mar. Con. Trustees of said Montague Joseph Charles Somerset Johnstone and Victoria Louise Stewart,-of Bond (dated 14th, and recorded in this Register 17th May 1897) for £8000, by Cromartie Sutherland Leveson Gower, Duke and Earl of Sutherland,and also the lands and others in the immediately preceding Minute. Dated Jan. 28 and 29 and Feb. 7, 1907; with Warrant of Registration thereon, on behalf of said Assignees. Presented by Don. Stewart, Register of Sasines. (See Ross AND CROMARTY.) Lib. 37. 40.

7 (No. 3) Feb. 13. 1907. 10-11. Feu Ch. by CROMARTIE, DUKE AND EARL OF SUTHER-LAND-To Benjamin Neill, Surfaceman, Lairg,-of 1270 square Yards of ground, bounded on south west by Public Brod form the Pointer of the the Ville Road from the Railway Station to the Village, being part of Entailed Earldom and Estate of SUTHERLAND, at LAIRG, in Parish of Lairg,—reserving Minerals. Dated Jan. 3, 1907; with Warrant of Registration thereon, on behalf of said Grantee. Presented by Don. Stewart, Register of Sasines.

Lib. 37, 48.

8 (No. 1) Feb. 14. 1907. 10-11. Feu Con., containing Feu Disp. by GEORGE DEMPSTER of Skibo-To John Clark, Saddler, Bonar Bridge,-of Lot of ground, measuring 28 Feet in front by 108 Feet back, bounded on south by TONGUE ROAD and on west by mutual Lane or Passage, in Village of BONAR BRIDGE and Parish of Creech [Creich]. Dated Feb. 25 and Mar. 3, 1862; with Warrant of Registration thereon, of said Feu Con. and of relative Not. Instrument, on behalf of Trustees of deceased John Clark, Merchant, residing at Bonar Bridge. Presented by Don. Stewart, Register of Sasines. Lib. 37, 54.

(No. 2) Feb. 14. 1907. 10 - 11. Not. Instrument, Trustees of deceased JOHN CLARK, Merchant, residing at Bonar Bridge,-of the subjects in the immediately preceding Minute ;- on the Feu Con. in said Minute; and Extract Gen. Trust Disp. and Settl., dated 8th Jul., and registered in Sheriff Court Books of Sutherland, &c. 10th Oct. 1889, by him; with Docquet and Warrant of Registration on behalf of said Trustees, both written thereon. Presented by Don. Stewart, Register of Sasines. Lib. 37. 56.

(No. 1) Feb. 28. 1907. 10-11. Feu Ch. by CROMARTIÉ, DUKE AND EARL OF SUTHER-LAND, with consent of Georgina Helen Sutherland Mac-Gregor or Collie, 254 Holborn Street, Aberdeen-To Adam Dempster, Fisherman, Brora,—of 2486 square Yards of ground, bounded on east or front by Public Road from Fishertown of Brora to Public Road from Golspie to Helmsdale, being part of Entailed Earldom and Estate of SUTHERLAND, near HARBOUR of BRORA, in Parish of Clyne,—reserving Minerals. Dated Jan. 3 and 15, 1907; with Warrant of Registration thereon, on behalf of said Grantee. Presented by Don. Stewart, Register of Sasines. Lib. 37. 58.

residing at Bonar Bridge-To Robert Munro residing at Bonar Bridge,—of (I.) Lot of ground measuring 28 Feet in front by 108 Feet back, bounded on south by TONGUE ROAD and on west by mutual Lane or Passage 6 Feet wide, in Village of BONAR BRIDGE and Parish of Creich, and (II.) Piece of ground, bounded on north by mutual Lane or Passage 6 Feet wide, at Bonar Bridge. Dated Feb. 19, 21 and 23, 1907; with Warrant of Registration thereon, on behalf of said Grantee. Presented by Don. Stewart, Register of Sasines.

Lib. 37. 66.

12(No. 1) Mar. 13. 1907. 10—11. Not. Instrument, Trustees of deceased ROBERT MUNRO, Writer, Averon Bank, Alness,—of 30 Poles of ground, with Houses, &c. thereon, bounded on north by Road to Portnalick, on east by a small Burn and on south by Kyle of Sutherland, being part of lands and Estate of SKIBO, in Village of BONAR BRIDGE;—on Disp., dated 28th Mar., 4th May and 10th and 30th Jun. 1887, by Angus Macpherson, Sales-man, 39 Pembroke Street, Glasgow, Commissioner for Catherine Macpherson or Martin, and her husband George Washington Martin residing at 43 Griswold Street, City of Detroit Michigan Commissioner for Isabella Machberson or Detroit, Michigan, Commissioner for Isabella Macpherson or Macdonald and her husband Angus Macdonald of the Township of Greenwood, Wexford County, Michigan, Trustees of late John Macpherson, Farmer, Maikel, William Macpherson, Carpenter, Bonar Bridge, and Margaret Macpherson and Jane Macpherson, both residing at Maikel, to George Ross, Mason, Bridgend of Alness; Disp., dated 8th Oct. 1887, by said George Ross, to said Robert Munro; and Extract Gen. Trust Disp. and Settl., dated 22nd Apr. 1902, and recorded in Books of Council and Session 19th Nov. 1906, by said Robert Munro; with Warrant of Registration thereon, on behalf of said first mentioned Trustees. Presented by Don. Stewart, Register of Sasines.

Lab. 37. 68.

13 (No. 1) Mar. 14. 1907. 10-11. Feu Ch. by CROMARTIE, DUKE AND EARL OF SUTHER-LAND-To Highland Railway Company,-of (I.) (1) 1000 Acre of ground above the MOUND STATION, and (2) 125 Acre of land, bounded on north east by Road from Kirkton to the Little Ferry and on north west by the Highland Railway at Kirkton Level Crossing, in Parish of Golspie, and (II.) 3 Pieces of ground extending to  $\frac{340}{1000}$  Acre behind Brora Railway Station and Siding, bounded as follows, viz., (1) rectangular Piece of ground, bounded on east by Highland Railway and on west by Public Road from Brora to Loth, (2) irregularly shaped Piece of ground, bounded on east by ground feued to said Grantee, and (3) semi-circular Piece of ground, bounded on south by Road to Brora Railway Station, in Parish of Clyne, being all parts of Entailed Earldom and Estate of SUTHERLAND,—reserving Minerals. Dated Mar. 4, 1907; with Warrant of Registration thereon, on behalf of said Grantee. Presented by Don. Stewart, Register of Sasines. Lib. 37. 71.

14 (No. 1) Mar. 18. 1907. 10-11. Feu Ch. by CROMARTIE, DUKE AND EARL OF SUTHERLAND-To Caledonian Banking Company, Limited, ---of 1554 square Yards of ground, bounded on east partly by a Lane, being part of entailed Earldom and Estate of SUTHERLAND, in Village of EMBO and Parish of Dornoch,

(No. 1) Mar. 2. 1907. 10-11. 11 Disp. by Trustees of deceased JOHN CLARK, Merchant,

-reserving Minerals. Dated Mar. 4, 1907; with Warrant of Registration thereon, on behalf of said Grantee. Presented by Don. Stewart, Register of Sasines. Lib. 37, 78.

15 (No. 1) Apr. 4. 1907. 10-11. Extract Decr. of Sp. Serv. by Sheriff-Substitute of Suther-land, &c.-Of ALEXANDER GRANT CONNON, Merchant, Rogart, as heir of his brother William Connon, Crofter, Greenhill, Brora,-in lands and others at GREENHILL, BRORA, being Croft or Holding sometime occupied by Isabella Mackay, extending to 4 Acres 1 rood 7 poles, and part of 1907.

### SUTHERLAND.

Croft or Holding occupied by Widow Hugh Sutherland, extending to 1 Acre 2 roods 38 poles, said lands and others consisting of 3 detached Pieces, viz., (1) Piece of land (including said portion of Widow Hugh Sutherland's Croft or Hold-ing), bounded on south east by Public Road from Brora to Helmsdale (under exception of Road through Achrimsdale and lands and others pertaining thereto), (2) Piece of land, with Buildings thereon, bounded on north west by and extending 103 Feet 3 inches along said Public Road, and (3) Piece of land to south of Highland Railway, with servitude or Piece of land to south of Highland Kailway, with servitude or right sometime attached to the portion of said subjects formerly occupied by Isabella Mackay of common Grazing on the Clynehill, marked "common Grazing" and on the Links marked "Links Grazing," respectively on Plan, and servitude or right sometime attached to the portion of said subjects occupied by Widow Hugh Sutherland of common Grazing on said Links marked "Links Grazings" on Plan, all in Parish of Clyne. Dated Feb. 26, and recorded in Chancery Mar. 5, 1907; with Warrant of Registration thereon, on behalf of said Alexander Grant Connon. Presented by Don. Stewart, Register of Sasines.

Lib. 37. 85.

16 (No. 2) Apr. 4. 1907. 10-11. Not. Instrument, Executors of JOHN KENNEDY, retired Fishery Officer (formerly Fish Curer), Helmsdale,-of 1333 square Yards of ground, with Buildings thereon, bounded on south east or front by SHORE or HARBOUR STREET, on west by LITCHFIELD STREET and on north by a con-tinuation of DUNROBIN STREET, in Village of HELMS-DALE and Parish of Kildonan;—on Extract Last Will and Testament, dated 30th Jun. 1904, and with relative Instructions, registered in Sheriff Court Books of Sutherland 10th Jun. 1905, by said John Kennedy; and another Writ; with Warrant of Registration thereon, on behalf of said Executors. Presented by Don. Stewart, Register of Sasines.

Lib. 37. 88.

17 (No. 1) Apr. 11. 1907. 10-11. Ren. by JOHN HUGH MACBETH residing at Alma House, Newport, Fife—In favor of Cromartie, Duke and Earl of Sutherland,—of Lease (dated 20th May and 10th Jul. 1879, and recorded in this Register 15th May 1880) by late George Granville William Sutherland Leveson Gower, Duke and Earl of Sutherland,-of 6750 square Feet of ground, bounded on north by Public Road from Dornoch to Meikle Ferry, being part of Earldom and Estate of SUTHERLAND, in Burgh and Parish of DORNOCH. Dated Mar. 21, 1907; with Warrant of Registration thereon, on behalf of said Cromartie, Duke and Earl of Sutherland. Presented by Don. Stewart, Register of Sasines. Lib. 37. 89.

18 (No. 2) Apr. 11. 1907. 10—11. Feu Ch. by CROMARTIE, DUKE AND EARL OF SUTHER-LAND—To George Bruce, Baker, Helmsdale,—of 400 square Yards of ground, on west side of Highland Railway close to Kinbrace Railway Station Level Crossing, being part of Entailed Earldom and Estate of SUTHERLAND, in Parish of Kildonan,—reserving Minerals. Dated Mar. 27, 1907; with Warrant of Begigtration thereon on behalf of said with Warrant of Registration thereon, on behalf of said Grantee. Presented by Don. Stewart, Register of Sasines.

Labourer, 13 Muirtown Street, Inverness. Presented by J. Robertson, Register of Sasines.

Lib. 37, 97.

(No. 2) Apr. 16, 1907. 10 - 1120 Disp. (in virtue of powers of sale in Bond, dated 14th, and recorded in this Register 16th May 1904, for £240, by Alexander Moore of Acharrie, Creich, Butcher, afterwards Dairy-man, Dornoch) by HARRIET HAMILTON KYDD, 232 Darnley Street, Pollokshields, Glasgow, with consent of Trus-tee on Estates of said Alexander Moore—To James Jeans, Labourer, 13 Muirtown Street, Inverness,—of the subjects in the immediately preceding Minute. Dated Apr. 11 and 15, 1907; with Warrant of Registration thereon, on behalf of said Grantee. Presented by J. Robertson, Register of Sasines.

Lib. 37. 98.

21 (No. 1) Apr. 23, 1907. 10-11. Feu Ch. by CROMARTIE, DUKE AND EARL OF SUTHER-LAND—To John Hugh Macbeth residing at Alma House, Newport, Fife,—of the following subjects being those con-tained in Lease to John Macbeth, recorded in this Register 15th May 1880, viz, 781 square Yards of ground, bounded on north by Public Road from Meikle Ferry to Dornoch and on south by a Lane, being part of Entailed Earldom and Estate of SUTHERLAND, in Burgh and Parish of DOR-NOCH,-reserving Minerals. Dated Mar. 27, 1907; with Warrant of Registration thereon, on behalf of said Grantee. Warrant of Registration mercel, or Presented by Don. Stewart, Register of Sasines. Lib. 37. 101.

22 (No. 1) Apr. 29. 1907. 10-11. Not. Instrument, Mar. Con. Trustees of deceased Rev. DONALD GRANT, D.D., Minister of Parish of Dornoch, and HENRIETTA PHILIPPINA HALL now GRANT,of Bond (dated 8th, and recorded in this Register 19th Dec. 1903) for £400, by William Gunn Moore, Tailor and Clothier, Dornoch, to said Donald Grant,-over 387 square Yards of pornoch, to said Donald Grant,—over 387 square Fards of ground, with Buildings thereon, bounded on south by CASTLE STREET and on north by ST. GILBERT'S STREET, being part of Earldom and Estate of SUTHER-LAND, in Burgh and Parish of DORNOCH;—on Extract Ante-Nupt. Mar. Con., dated 9th and 12th Feb., and regis-tered in Books of Council and Session 4th Apr. 1889, between reid spourses containing Gen Convey, by said Donald Grant. said spouses, containing Gen. Convey., by said Donald Grant; and Extract Deed of Assump. and Gen. Convey., dated 24th and 26th Nov., and, with Minute of Acceptance, registered in Books of Council and Session 4th Dec. 1906; with Warrant of Registration thereon, on behalf of said Trustees. Presented by Don. Stewart, Register of Sasines. Lib. 37. 106.

23 (No. 1) May 2. 1907. 10-11. Feu Ch. by CROMARTIE, DUKE AND EARL OF SUTHER-LAND-To Highland Railway Company,-of  $1\frac{1}{100}$  Acre of ground, bounded on south east by ground feued to said Grantee and on north east by a Road, being part of Entailed Earlier and Extense of SUTHERLAND at PISHOPFIED Earldom and Estate of SUTHERLAND, at BISHOPFIELD, DORNOCH, in Parish of Dornoch, — reserving Minerals. Dated Apr. 20, 1907; with Warrant of Registration thereon,

Lib. 37, 91.

on behalf of said Grantee. Presented by Don. Stewart, Register of Sasines. Lib. 37. 110.

Street, Pollokshields, Glasgow, -disburdening of Bond (dated 14th, and recorded in this Register 16th May 1904) for £240. by Alexander Moore of Acharrie, Creich, Butcher, afterwards Dairyman, Dornoch,—Lot of ground [364 square Yards] in ST. GILBERT STREET, described in Feu Ch. to Donald Mackay, recorded in this Register 20th Feb. 1902, in Burgh and Parish of DORNOCH. Dated Apr. 11, 1907; with Warrant of Registration thereon, on behalf of James Jeans,

(No. 1) May 7. 1907. 24 2-3. Disp. by JAMES ROSS, lately Distiller and Farmer, Pollo, Delny, with consent of Trustee under Trust Deed by him, and of John Gunn, Royal Hotel, Tain-To Wilhelmina Henderson or Gunn residing in Royal Hotel, Tain, wife of said John Gunn,-of (I.) Lot of ground, bounded on south by and extending 49 Feet 3 inches along SHORE STREET, on west by and extending 140 Feet 7 inches along TRENT-HAM STREET, and on north by and extending 49 Feet 6

29

inches along MOUND STREET, and (II.) Lot of ground, bounded on south by and extending 50 Feet 5 inches along Shore Street, on west by said I subjects, and on north by and extending 49 Feet 6 inches along Mound Street, being parts of Earldom and Estate of SUTHERLAND, all in Shore or HARBOUR STREET, HELMSDALE, and Parish of Kildonnan. Dated Aug. 1, 6 and 7, 1906; with Warrant of Registration thereon, on behalf of said Grantee residing in Glenaldie House, Tain, now widow of said John Gunn. Presented by John Jack, Writer, Edinburgh.

Lib. 37. 116.

25(No. 1) May 8. 1907. 10-11. Not. Instrument, Executors of JAMES MACROSTY of Lillysleaf, Solicitor and Banker, Crieff, to extent of £700,of Bond (dated 16th, and recorded in this Register 19th May 1898) for £1000, by George McLeod Tewsley residing at Hayling Island, South Hants,—over (I.) Piece of ground wherein the EAGLE INN is erected, bounded on south by and extending 45 Feet along CASTLE STREET, on west by a Passage and on east by and extending 28 Feet 6 inches along a Roadway and Lot of ground to north of said Inn, and bounded on east partly by a Roadway, and (II.) 888 square Yards of ground, bounded on north by Castle Street and on east by Road to Lonemore Links, being parts of Earl-dom and Estate of SUTHERLAND, in Burgh and Parish of DORNOCH ;--- on Extract Deed of Settlement, dated 4th Mar. 1893, and registered in Books of Council and Session 26th Sept. 1906, by said James MacRosty; with Warrant of Registration thereon, on behalf of said Executors. Presented by Don. Stewart, Register of Sasines.

Lib. 37. 120.

26

(No. 1) May 9. 1907. 10—11. Disch. by Trustees of deceased JOHN CLARK, Merchant, residing at Bonar Bridge,—*disburdening* of (1) Bond (dated 28th Jun., and recorded in this Register 5th Aug. 1895) for £250, and (2) Bond (dated 10th, and recorded in this Register 18th May 1898) for £120, both by George Munro, Draper, Bonar Bridge,—(I.) 14 Falls 27 ells 6 feet of ground, bounded on south by TONGUE ROAD, (II.) 16 Falls 1 ell 7 feet of ground, bounded on south by Tongue Road; (III.) 16 Falls 1 ell 7 feet of ground, bounded on south by Tongue Road and on west by Lot feued to James Mackay; and (IV.) 37 Falls 10 ells 2 feet of ground sometime occupied as Garden ground, bounded on north by Wall along Tongue Road and on south by Wall along Kyle of Sutherland, all in Village of BONAR and Parish of Creich, with Dwelling Houses, &c. thereon. Dated Mar. 26, 28 and 29, 1907; with Warrant of Registration thereon, on behalf of said George Munro. Presented by Don. Stewart, Register of Sasines.

Lib. 37. 123.

27 (No. 2) May 9. 1907. 10-11. Disch. by PATRICK DUNCAN MACTAVISH and THOMAS GIBSON, Solicitors, Inverness,—disburdening of Bond (dated 10th, and recorded in this Register 23rd May 1909) for George Muy Markapt and Darper 1898) for £80, by George Munro, Merchant and Draper, Bonar Bridge, to Anne Clark or Munro,—the subjects in the immediately preceding Minute. Dated Apr. 26, 1907; with Warrant of Registration thereon, on behalf of said George Munro. Presented by Don. Stewart, Register of Sasines.

(No. 4) May 9. 1907. 10-11. Bond for £100, and Disp. in security, by GEORGE MUNRO, Draper, Bonar Bridge — To Trustees for his daughter Mary Ann Munro residing with him, — of the Warrant of Registration thereon, on behalf of said Grantees.

Lib. 87. 133.

(No. 5) May 9. 1907. 30 10-11 Bond for £100, and Disp. in security, by GEORGE MUNRO, Draper, Bonar Bridge—To his daughter Euphemia Macdonald Munro residing with him,—of the subjects in the four immediately preceding Minutes,—under declaration as to ranking. Dated Mar. 26, 1907; with Warrant of Registra-tion thereon, on behalf of said Grantee. Presented by Don. Stewart, Register of Sasines.

Presented by Don. Stewart, Register of Sasines.

Lib. 37. 137.

(No. 1) May 15. 1907. 31 10 - 11. Bond for £100, and Disp. in security, by GEORGE BRUCE, Baker and Grocer, Helmsdale-To Georgiana Amy Cox or Murray, widow, residing at The Beeches, 5 Queen Street, Nairn,-of Piece of ground, bounded on south east by and extending 100 Feet along LILLESHALL STREET, HELMS-DALE, and on north east by and extending 46 Feet along SUTHERLAND STREET, with Buildings thereon, being part of Earldom and Estate of SUTHERLAND, in Parish of Kildonan. Dated May 7, 1907; with Warrant of Registration thereon, on behalf of said Grantee. Presented by Don. Stewart, Register of Sasines.

Lib. 37, 141.

32 (No. 2) May 15. 1907. 1-2. Bond for £2000, and Disp. in security, by ANDREW ROSS, Hotelkeeper, formerly of Ulbster Arms Hotel, Halkirk, now residing in Gower Street, Brora, and his wife HENRIETTA REID MUNRO or ROSS-To Standard partly by Public Road from Loth to Golspie and on north east by a Public Lane, being part of Earldom and Estate of SUTHERLAND, in Village of BRORA and Parish of Clyne. Dated May 10, 1907; with Warrant of Registration thereon, on behalf of said Grantee. Presented by Lewis Ockrent, Writer, Edinburgh.

Lib. 37. 143.

33 (No. 1) May 16. 1907. 10-11. Disch. by ISABELLA WOODWARD or BELL, widow, residing at Blythefield, Old Edinburgh Road, Inverness,-disburdening of Bond (dated 2nd, and recorded in this Register 14th Jan. 1905) for £600, by Andrew Ross, Hotelkeeper, Ulbster Arms Hotel, Halkirk, and his wife Henrietta Reid Munro or Ross, -893 square Yards of ground, bounded on south west by GOWER STREET on north west and north partly by Public Road from Loth to Golspie and on north east by a Public Lane, being part of Earldom and Estate of SUTHERLAND, in Village of BRORA and Parish of Clyne. Dated May 9, 1907; with Warrant of Registration thereon, on behalf of said Henrietta Reid Munro or Ross and Andrew Ross. Presented by Don. Stewart, Register of Sasines.

Lib. 87, 126.

(No. 3) May 9, 1907. 28 10 - 11Bond for £100, and Disp. in security, by GEORGE MUNRO, Draper, Bonar Bridge-To Robert Munro, Assistant C.E., Inverness,---of the subjects in the two immediately preceding Minutes,-declaring that said Bond and the Bonds in the two immediately succeeding Minutes shall rank pari pasu. Dated Mar. 26, 1907; with Warrant of Registration thereon, on behalf of said Grantee. Presented by Don. Stewart, Register of Sasines. Lib. 37. 129.

Lib. 37. 146.

b

(No. 2) May 16. 1907. 10 - 11.  $\mathbf{34}$ Disch. by HUGH DOUGLAS, Little Dalcross, Croy,-disburdening of Bond (dated 12th, and recorded in this Register 18th Jul. 1906) for £600, by Andrew Ross, Hotelkeeper, Ulbster Arms Hotel, Halkirk, and his wife Henrietta Reid Munro or Ross,-the subjects in the immediately preceding Minute. Dated May 13, 1907; with Warrant of Registration thereon, on behalf of said Henrietta Reid Munro or Ross and Andrew Ross. Presented by Don. Stewart, Register of Sasines

Lib. 37. 147.

35 (No. 3) May 16. 1907. 10-11. Disp. by WILLIAM DOUGLAS, Agent of Town and County Bank, Limited, Inverness, and JOHN MUNRO MIDDLE-TON, Solicitor there-To Henrietta Reid Munro or Ross and her husband Andrew Ross, Ulbster Arms Hotel, Halkirk, -of the subjects in the two immediately preceding Minutes, with Buildings thereon. Dated Apr. 15 and May 14, 1907; with Warrant of Registration thereon, on behalf of said Grantees. Presented by Don. Stewart, Register of Sasines.

Lib. 37. 149.

36 (No. 1) May 17. 1907. 10-11. Disch. by JOHN SANDISON, Solicitor, Tain, - disburdening of Bond (dated 25th Dec. 1891, and recorded in this Register 13th Jan. 1892) for £130, by deceased George Macgillivray, Shoemaker, sometime in Bonar Bridge, then in Huntly,-Lot of ground, with Dwelling Houses, &c. thereon, part of Estate of SKIBO, in Village of BONAR BRIDGE, being the subjects described in Feu Disp. to Donald Munro, recorded in Register of Sasines for Sutherlandshire, &c. 14th Jul. 1868, in Parish of Creich (under exception). Dated Apr. 19, 1907; with Warrant of Registration thereon, on behalf of George Macgillivray residing at Commercial Temperance Hotel, 63 High Street, Dunfermline. Presented by Don. Stewart, Register of Sasines. Lib. 37, 151.

37 (No. 2) May 17. 1907. 10-11. Disch. by ANNIE MACDONALD, Broadstone House, Inverness,-disburdening of Bond (dated 11th, and recorded in this Register 12th Nov. 1898) for £175, by deceased George Macgillivray, Shoemaker, Bonar Bridge,—the subjects in the immediately preceding Minute. Dated May 14, 1907; with Warrant of Registration thereon, on behalf of George Macgillivray residing at Commercial Temperance Hotel, 63 High Street, Dunfermline. Presented by Don. Stewart, Register of Sasines.

Lib. 37. 152.

38 (No. 3) May 17. 1907. 10-11. Disp. by GEORGE MACGILLIVRAY residing at Commercial Temperance Hotel, 63 High Street, Dunfermline-To Isabella Blair or McPherson, wife of John McPherson, Hotel Keeper, Bridge Hotel, Bonar Bridge, -of the subjects in the two immediately preceding Minutes. Dated May 13, 1907; with Warrant of Registration thereon, on behalf of said Grantee. Presented by Don. Stewart, Register of Sasines.

Lib. 37. 153.

#### (No. 1) May 20. 1907. 10-11. Disch. by Trustees for MINISTER AND HERITORS OF

40 (No. 1) May 21, 1907. 10-11. Extract Decr. of Sp. Serv. by Sheriff-Substitute of Suther-land, &c.-Of GEORGE MACGILLIVRAY residing at Commercial Temperance Hotel, 63 High Street, Dunfermline, as heir of his father George Macgillivray, Shoemaker, Huntly, latterly residing at Commercial Temperance Hotel aforesaid, -in Lot of ground [on north side of Parliamentary Road through the Village towards Portinlick], with Dwelling Houses, &c. thereon, described in Feu Disp. to Donald Munro, recorded in Register of Sasines for Sutherlandshire, &c. 14th Jul. 1868, being part of Estate of SKIBO, in Village of BONAR BRIDGE and Parish of Creich (under exception). Dated 7th, and recorded in Chancery 9th May 1907; with Warrant of Registration thereon, on behalf of said first mentioned George Macgillivray. Presented by Don. Stewart, Register of Sasines.

Lib. 37. 156.

41 (No. 1) May 25. 1907. 10-11. Assig. by GEORGE BELL, sometime Jeweller, Dornoch, now residing there-To Alexander Ross, Carpenter, Rhivaig, Parish of Dornoch,-of Bond (dated 5th, and recorded in this Register 18th Aug. 1902) for, inter alia, £200, by Elsie Bruce Smith or Munro, widow, Balvraid, Dornoch,-and also 2420 square Yards of ground, with Dwelling House, &c. thereon, bounded on north east by Public Road from Dornoch to the Mound, being part of Earldom and Estate of SUTHER-LAND, in Burgh and Parish of DORNOCH. Dated May 13, 1907; with Warrant of Registration thereon, on behalf of said Assignee. Presented by Don. Stewart, Register of Sasines.

Lib. 37. 158.

42 (No. 2) May 25. 1907. 10-11. Assig. by Trustees of LOYAL ST. BARR'S LODGE NO. 1155 OF NATIONAL INDEPENDENT ORDER OF ODD-FELLOWS-To Trustees for Masonic Lodge, St. Gilbert, Dornoch, No. 790 holding of Grand Lodge of Scotland, for the Special Benevolent Fund of Masonic Lodge, St. Gilbert, to extent of £125,-of Bond (dated 27th Jun., and recorded in this Register 4th Jul. 1898) for £200, by Trustees for said Masonic Lodge, St. Gilbert, to Robert Lamont Ritchie,-and also 601 square Yards of ground, with Hall, &c. thereon, bounded on north partly by Public Street and partly by a Footpath, on west partly by Public Street and on east by the Dornoch Burn, being part of Earldom and Estate of SUTHERLAND, in Burgh and Parish of DORNOCH. Dated May 13 and 14, 1907; with Warrant of Registration thereon, on behalf of said Assignees. Presented by Don. Stewart, Register of Sasines. Lib. 37. 160.

43 (No. 1) May 29. 1907. 10-11. Disp. by Executors of JOHN KENNEDY, retired Fishery Officer, Helmsdale, with consent of Catherine Kennedy residing at Belmellie Cottage, Turiff-To Donald Sutherland, Sergeant-Major, R.E. (retired), residing at Proncy House, Helmsdale,—of 1333 square Yards of ground, with Buildings thereon, bounded on south east or front by SHORE or HARBOUR STREET, on west by LITCHFIELD STREET and on north by a continuation of DUNROBIN STREET, in Village of HELMSDALE and Parish of Kildonan. Dated May 13 and 17, 1907; with Warrant of Registration thereon,

PARISH OF CREICH to whom a sum was bequeathed by late MARGARET GILCHRIST of Ospisdale for benefit of said Parish,-disburdening of Bond (dated 1st, and recorded in this Register 18th Nov. 1897) for £300, by late Jane Mackay or McLeod residing in Helmsdale, widow, and Marion M<sup>c</sup>Leod, Annie M<sup>c</sup>Leod, Alice M<sup>c</sup>Leod, all residing in Helmsdale, and Jessie McLeod or Bannerman, wife of George Bannerman, Baker, Helmsdale, - 1066 square Yards of ground, with Buildings thereon, bounded on south by DUN-ROBIN STREET, on west by a Lane and on north by SUTHERLAND STREET, in HELMSDALE. Dated May 15 and 16, 1907; with Warrant of Registration thereon, on behalf of said Marion McLeod, Annie McLeod or McPherson, wife of Murdo MoPherson, Shoemaker, Helmsdale, and said Alice McLeod and Jessie McLeod or Bannerman. Presented by Don. Stewart, Register of Sasines. Lib. 37, 155.

on behalf of said Grantee. Presented by Don. Stewart, Register of Sasines. Lib. 37. 165.

(No. 1) Jun. 5. 1907. 10-11. 44 Disp. by ROBERT ROBERTSON HILL residing at Naviedale, Kildonan, with consent of Hugh Polson, Merchant and Shoemaker, Helmsdale-To Jemima Ross or Polson, wife of said Hugh Polson,-of Piece of ground, bounded on south by and extending 44 Feet 6 inches along DUNROBIN STREET, HELMSDALE, with Buildings thereon, being part of subjects [1660 square Yards of ground, bounded on west partly by STAFFORD STREET], described in Feu Ch.

2

to said Granter, recorded in this Register 29th Aug. 1890, in Parish of Kildonan,-under reservation of right of access to east Door and north end of Drill Hall by Entry referred to and right to lay Drainage Pipes along said Entry. Dated May 17 and Jun. 1, 1907; with Warrant of Registration thereon, on behalf of said Grantee. Presented by Don. Stewart, Register of Sasines.

Lib. 37. 167.

45 (No. 1) Jun. 6. 1907. 3-4. Disp. by JOHN MACKENZIE, Commercial Traveller, Motherwell-To Murdoch Wemyss Grant Mackenzie, Reporter, Motherwell,-of 675 square Yards of ground, with Buildings thereon, bounded on west by Public Road and on south by a mutual Lane, at LOCHINVER, being part of Earldom and Estate of SUTHERLAND, in Parish of Assynt. Dated May 31, 1907; with Warrant of Registration thereon, on behalf of said Grantee. Presented by Don. Stewart, Register of Sasines. Lib. 37. 170.

(No. 1) Jun. 11. 1907. 10-11. 46 Disch. by Trustees of LOYAL ST. BARR'S LODGE No. 1155 OF NATIONAL INDEPENDENT ORDER OF ODD-FELLOWS,-disburdening, to extent of £25, of Bond (dated 27th Jun., and recorded in this Register 4th Jul. 1898) for £200, by Trustees for Masonic Lodge St. Gilbert, Dornoch, No. 790, holding of Grand Lodge of Scotland, to Robert Lamont Ritchie,—601 square Yards of ground, bounded on north partly by Public Street and partly by a Footpath, on west partly by Public Street and on east by DORNOCH BURN, being part of Earldom and Estate of SUTHERIAND in Public Street and ONE SUTHERLAND, in Burgh and Parish of DORNOCH. Dated May 13 and 14, 1907; with Warrant of Registration thereon, on behalf of Trustees for said Masonic Lodge St. Gilbert. Presented by Don. Stewart, Register of Sasines.

Lib. 37. 172.

47 (No. 1) Jun. 17. 1907. 10-11. Disch. by Trustee of NORTH OF SCOTLAND HERITABLE INVESTMENT COMPANY, INVERNESS, with consent of North of Scotland Heritable Investment Company, Limited, Inverness,—disburdening of Bond (dated 16th Mar., and recorded in this Register 29th Jul. 1899) for £100, by John Mackay, Fisherman, Helmsdale,-the subjects [492 square Yards of ground, bounded on south west by SUTHERLAND STREET, HELMSDALE], described in said Bond. Dated Jun. 6 and 7, 1907; with Warrant of Registration thereon, on behalf of said John Mackay. Presented by Don. Stewart, Register of Sasines.

Lib. 37. 175.

48 (No. 1) Jul. 3. 1907. 10-11. Feu Ch. by CROMARTIE, DUKE AND EARL OF SUTHER-LAND-To Thomas Mackay, Fisherman, Helmsdale,-of 592 square Yards of ground, bounded on south west by SUTHER-LAND STREET, HELMSDALE, being part of Entailed Earldom and Estate of SUTHERLAND, in Parish of Kildonan, -reserving Minerals. Dated Mar. 15, 1907; with Warrant of Registration thereon on behalf of said Grantee

and north of the Buildings disponed. Dated Jul. 3, 1907; with Warrant of Registration thereon, on behalf of said Grantee. Presented by Don. Stewart, Register of Sasines.

Lib. 37. 183.

(No. 2) Jul. 8. 1907. 10-11. Bond for £250, and Disp. in security, by THOMAS GUNN BANNERMAN, Merchant, Lairg-To Trustees of late Charles Maclean, Draper, Golspie,—of the subjects in the immediately preceding Minute. Dated Jul. 5, 1907; with Warrant of Registration thereon, on behalf of said Grantees. Presented by Don. Stewart, Register of Sasines.

Lib. 37. 185.

51 (No. 1) Jul. 10. 1907. 10--11. Disch. by DONALD SUTHERLAND, Proncy House, Helmsdale,-disburdening of Bond (dated 30th Dec. 1901, and recorded in this Register 4th Jan. 1902) for £275, by late John Gunn, Royal Hotel, Tain, and his wife Wilhelmina Henderson or Gunn,-(I.) 870 square Yards of ground [bounded on south by OLD CAITHNESS ROAD], described in Feu Ch. to said spouses, recorded in this Register 17th Aug. 1899, in EAST HELMSDALE and Parish of Kildonan, and (II.) Lot of ground fronting the Old Caithness Road, described in Feu Ch. to Mary Gunn or Cuthbert, recorded in this Register 14th Jan. 1887, at the back of Village of Helms-dale, in Parish of Kildonan. Dated Jul. 4, 1907; with War-rant of Registration thereon, on behalf of Trustees of said John Gunn. Presented Don. Stewart, Register of Sasines.

Lib. 37. 188.

(No. 1) Jul. 17. 1907. 5210 - 11Disch. and Deed of Restriction by DONALD SUTHER-LAND, Proncy House, Helmsdale,-disburdening, to extent of £150, of Bond (dated 1st, and recorded in this Register 6th Nov. 1906) for £400, by George Macdonald, retired Merchant, Lower Lairg, Lairg,—the lands and others [extending to 10 Acres 2 roods 32 poles, in Township of LOWER LAIRG] described in said Bond,—and *disburdening* absolutely of said Bond,—the following part of said lands and others, viz., Piece of land, with Shop, &c. thereon, bounded on south by and extending 45 Feet along Public Road from Lairg to Shinness, in Township of Lower Lairg and Parish of Lairg (under reservation),—and restricting the security for £250, remaining due to lands and others not absolutely disburdened. Dated Jul. 8, 1907; with Warrant of Registration thereon, on behalf of said George Macdonald. Presented by Don. Stewart, Register of Sasines.

Lib. 37. 190.

53 (No. 1) Jul. 22. 1907. 10-11. Feu Ch. by CROMARTIE, DUKE AND EARL OF SUTHER-LAND-To Provost, Magistrates and Councillors of the Royal Burgh of Dornoch,—of 678 square Yards of ground, bounded on south by HIGH STREET, on west by a Lane and on east by Dornoch Burn, being part of Entailed Earldom and Estate of SUTHERLAND, in Burgh and Parish of DORNOCH,-reserving Minerals. Dated Jul. 6, 1907; with Warrant of Registration thereon, on behalf of said

by Don. Stewart, Register of Sasines.

Lib. 37. 177.

Grantees. Presented by Don. Stewart, Register of Sasines.

Lib. 37. 192.

49 (No. 1) Jul. 8. 1907. 10-11. Disp. by GEORGE MACDONALD, Crofter, Lower Lairg, Lairg-To Thomas Gunn Bannerman, Merchant, Lairg,-of Piece of land, with Shop, &c. thereon, bounded on south by and extending 45 Feet along Public Road from Lairg to Shinness, being part of the subjects, No. 4 on Plan, described in Disp. to said Granter, recorded in this Register 11th Jan. 1896, in TOWNSHIP of LOWER LAIRG and Parish of Lairg,reserving to said Granter a right of access over said subjects to and from Shin House by Road or Passage along the east

54 (No. 1) Jul. 29. 1907. 10-11. Not. Instrument, MARY ANNE GRANT or MACKAY, widow of John Mackay, retired Parochial Teacher, Registrar of Births, &c. and Collector of Rates, Stoer, Assynt,-of 1130 square Yards of ground, bounded on west partly by Road leading from Public Road to Stoer Manse and on east by said Public Road, being part of Earldom and Estate of SUTHERLAND, at STOER, in Parish of Assynt;--on Extract Will, dated 18th Mar. 1904, and registered in Sheriff

Court Books of Sutherland 22nd May 1907, by said John Mackay; and another Writ; with Warrant of Registration thereon, on behalf of said Mary Anne Grant or Mackay. Presented by Don. Stewart, Register of Sasines.

Lib. 37. 198.

55

1907.

#### (No. 2) Jul. 29, 1907. 10-11. Trustees of deceased JOHN FORBE

Not. Instrument, Trustees of deceased JOHN FORBES, Draper, Inverness,—of Bond (dated 18th Aug., and recorded in this Register 4th Sept. 1905) for £350, by Angus Mackenzie, Merchant, Lochinver,—over 2837 square Yards of ground, with Buildings thereon, bounded on south west partly by a Passage and on north west by the Public Road, being parts of Earldom and Estate of SUTHERLAND, at FEULIN, LOCHINVER, in Parish of Assynt (under exception);—on Extract Gen. Trust Disp. and Sett!, dated 15th Feb. 1892, and Codicil, registered in Books of Council and Session 16th May 1907, by said John Forbes; with Warrant of Registration thereon, on behalf of said Trustees. Presented by Don. Stewart, Register of Sasines.

Lib. 38. 3.

56 (No. 3) Jul. 29. 1907. 10-11. Bond for Cash Credit of £100, and Disp. in security, by THOMAS MACKAY, Fisherman, Helmsdale - To Standard Property Investment Company, Limited, Edinburgh, - of 592 square Yards of ground, bounded on south west by SUTHERLAND STREET, HELMSDALE, being part of Earldom and Estate of SUTHERLAND, in Parish of Kildonan. Dated Jul. 9, 1907; with Warraut of Registration thereon, on behalf of said Grantee. Presented by Don. Stewart, Register of Sasines.

Lib. 38 7.

57 (No. 1) Aug. 6. 1907. 10-11. Disp. by HUGH FRASER CAMPBELL, Advocate, Aberdeen, with consent of George M<sup>c</sup>Intosh, Farmer, Pitgrudy, Dornoch—To said George M<sup>c</sup>Intosh and his wife Sarah Gray or M<sup>c</sup>Intosh, in liferent allenarly, and their daughter Ellen M<sup>c</sup>Intosh residing at Pitgrudy, Dornoch, in fee,—of Piece of ground, with Dwelling Houses, Shops, Steading, &c. thereon, known as TORDARROCH, bounded on north by and measuring 93 Feet along HIGH STREET now called CASTLE STREET, on east by and measuring 210 Feet along Road or Street from the Cathedral to Manse of Dornoch and on south by a Lane, in Burgh of DORNOCH. Dated May 28 and Jul. 20, 1907; with Warrant of Registration thereon, on behalf of said Grantees. Presented by Will. Florence, Register of Sasines.

Lib. 38. 11.

58 (No. 1) Aug. 13. 1907. 10-11. Disp. by ALEXANDER M<sup>6</sup>KENZIE, Road Contractor, Skelbo by Dornoch-To John Vass, Merchant, Spinningdale, Parish of Creich,-of 20 Falls 2 yards of ground, bounded on south by Parliamentary Road near Village of SPINNING-DALE. Dated Aug. 5, 1907; with Warrant of Registration thereon, on behalf of said Grantee. Presented by Will. Florence, Register of Sasines.

Lib. 38, 13.

55 - 63

30th Nov. 1905) by George Granville William Sutherland Leveson Gower, Duke and Earl of Sutherland,—of Lot of ground, measuring 90 Feet in front and 110 Feet back, with Buildings thereon, bounded on west by Public Road to Helmsdale, being part of Estate and Earldom of SUTHER-LAND, in Burgh of BRORA and Parish of Clyne. Dated Sept. 2, 1907; with Warrant of Registration thereon, on behalf of said Grantees. Presented by Don. Stewart, Register of Sasines.

Lib. 38, 14.

60 (No. 1) Sept. 12. 1907. 10-11. Few Ch. by CROMARTIE, DUKE AND EARL OF SUTHER-LAND-To Donald Macrae, Teacher, Badcall, Inchard by Lairg,-of 1204 square Yards of ground, bounded on south by Public Road from Kinlochbervie to Rhiconich, being part of Entailed Estate and COUNTRY of REAY, at BADCALL, INCHARD, in Parish of Eddrachilles,-reserving Minerals. Dated Aug. 13, 1907; with Warrant of Registration thereon, on behalf of said Grautee. Presented by Don. Stewart, Register of Sasines.

Lib 38, 18,

61 (No. 2) Sept. 12. 1907. 10-11. Disp. by ANNIE SMITH or MACKAY residing at Well Street, Dornoch, and her husband RODERICK MACKAY, Dealer, Dornoch—To John Grant jun., Butcher, Dornoch,—of Lot of land, bounded on south by and extending 42 Feet along WELL STREET and on west by a Lane, with Buildings thereon, being part of Burgh Lands of DORNOCH, in LITTLETOWN of Dornoch and Burgh of DORNOCH. Dated and ratified Sept. 6, 1907; with Warrant of Registration thereon, on behalf of said Grantee. Presented by Don. Stewart, Register of Sasines.

Lib. 38, 24.

(No. 1) Sept. 14. 1907. 10-11.  $\mathbf{62}$ Not. Instrument, Executor of ANN TULLY or GRANT, widow, residing in East Brora, Brora,-of Bond (dated 29th Nov. and 20th Dec. 1905, and recorded in this Register 4th Jan. 1906) for £800, by David Gordon Melville, Chemist, Brora, and John Melville, Brickmaker, Brora,-over (I.) 822 square Yards of ground, with Buildings thereon, bounded on west by Public Road and on south by Road to Brora Railway Station, being part of Earldom and Estate of SUTHER-LAND, in Village of BRORA and Parish of Clyne, and (II.) Lease (dated 2nd and 10th Jun. 1874, and recorded in this Register 30th Nov. 1905) by George Granville William Sutherland Leveson Gower, Duke and Earl of Sutherland,--of Lot of ground, measuring 90 Feet in front and 110 Feet back, with Buildings thereon, bounded on west by Public in Sheriff Court Books of Sutherland 15th May 1907, by said Ann Tully or Grant; and Testament Testamentar of said Ann Tully or Grant, granted by Sheriff of Sutherlandshire on 11th Sept. 1907; with Warrant of Registration thereon, on behalf of said Executor. Presented by Don. Stewart, Register of Sasines.

Lib, 38. 26,

59 (No. 1) Sept. 11. 1907. 10-11. Bond for £1000 by DAVID GORDON MELVILLE, Chemist, Brora, and JOHN MELVILLE, Brickmaker, Brora -To Mary Tait or Macrae, widow, residing at Glaick, Balmacara, Johan Tait, widow, residing at Glaick aforesaid, and William Tait Macrae residing at Benmore, Kilmun by Greenock, and in security (I.) Disp. by said David Gordon Melville, --of 822 square Yards of ground, with Buildings thereon, bounded on west by Public Road and on south by Road to Brora Railway Station, being part of Earldom and Estate of SUTHERLAND, in Village of BRORA and Parish of Clyne; and (II.) Assig. by said John Melville, --of Lease (dated 2nd and 10th Jun. 1874, and recorded in this Register 63 (No. 1) Sept. 17. 1907. 10-11. Disch. by INVERNESS INVESTMENT AND PERMANENT BUILDING SOCIETY,—disburdening of Bond (dated 4th and 6th, and recorded in this Register 16th Dec. 1905) for £50, by Roderick Mackay, Dealer, Dornoch, and his wife Annie Smith or Mackay residing at Well Street, Dornoch,— Lot of land, bounded on south by and extending 42 Feet along WELL STREET and on west by a Lane, with Buildings thereon, being part of Burgh Lands of Dornoch, in LITTLETOWN of Dornoch and Burgh of DORNOCH. Dated Aug. 29, 1907; with Warrant of Registration thereon, on behalf of said Aunie Smith or MacKay. Presented by Don. Stewart, Register of Sasines.

Lib. 38. 29.

64 (No. 1) Sept. 27. 1907. 10-11. Feu Ch. by CROMARTIE, DUKE AND EARL OF SUTHER-LAND-To Frank Taylor, Bucknalls, Watford,-of 3703 square Yards of ground, being part of Eutailed Earldom and Estate of SUTHERLAND, at TIGH-AN-AB, in STRATH of KILDONAN, in Parish of Kildonan, with access by Private Road leading from Public Road near Kildonan Railway Station,-reserving Minerals. Dated Sept. 11, 1907; with Warrant of Registration thereon, on behalf of said Grantee. Presented by Don. Stewart, Register of Sasines.

Lib. 38, 31,

(No. 1) Oct. 3. 1907. 65 10 - 11. Disch. by Executor of ANN TULLY or GRANT, widow of George Gunn Grant, Tailor and Grocer, East Brora, Brora,—disburdening of Bond (dated 29th Nov. and 20th Dec. 1905, and recorded in this Register 4th Jan. 1906) for £800, by David Gordon Melville, Chemist, Brora, and John Melville, Brickmaker, Brora, to said Ann Tully or Grant,—(I.) 822 square Yards of ground, bounded on west by Public Road and on south by Road to Brora Railway Station, in Village of BRORA and Parish of Clyne, and (II.) Lease (dated 2nd and 10th Jun. 1874, and recorded in this Register 30th Nov. 1905) by George Granville William Sutherland Leveson Gower, Duke and Earl of Sutherland,—of Lot of ground, measuring 90 Feet in front and 110 Feet back, bounded on west by Public Road to Helmsdale, being part of Estate and Earldom of SUTHER-LAND, in Burgh of BRORA and Parish of Clyne. Dated Sept. 16, 1907; with Warrant of Registration thereon, on behalf of said David Gordon Melville and John Melville. Presented by Don. Stewart, Register of Sasines.

Lib. 38. 37.

66 (No. 2) Oct. 3. 1907. 3-4. Disp. by CALEDONIAN BANKING COMPANY, LIMITED, and Liquidator thereof—To Governor and Company of Bank of Scotland,—of Lot of ground, bounded on south by and extending 58 Feet 1 inch along CATHEDRAL STREET, on west by and extending 166 Feet along a Road or Lane to Knockinlout and on north by and extending 71 Feet 2 inches along Road to Dog Street, being part of Earldom and Estate of SUTHERLAND, in Burgh and Parish of DORNOCH. Dated Oct. 1, 1907; with Warrant of Registration thereon, on behalf of said Grantee. Presented by Wm. B. Linn, Writer, Edinburgh.

Lib. 38, 40.

67 (No. 3) Oct. 3. 1907. 3-4. Disp. by CALEDONIAN BANKING COMPANY, LIMITED (formerly CALEDONIAN BANKING COMPANY), and Liquidator thereof—To Governor and Company of Bank of Scotland,—of 1 Acre of ground, on part of which a Bank Office and Dwelling House, &c. have been erected, bounded on north by the Public Road and on west by Footpath to a Public Well and to the Sea Shore, being part of Estate of SKIBO, in Village of BONAR and Parish of Creech. Dated Oct. 1, 1907; with Warrant of Registration thereon, on behalf of said Grantee. Presented by Win. B. Linn, Writer, Edinburgh. Registration thereon, on behalf of said Grantee. Presented by G. Rubenstein Harkness, Writer, Edinburgh.

Lib. 38. 44.

69 (No. 1) Oct. 9. 1907. 10-11. Disp. by TOWN AND COUNTY BANK, LIMITED, and JOHN MURRAY, Merchant, Golspie—To John Bannerman, Gardener, Lackham, Lacock, Wilts,—of 800 square Yards of ground, on which Buildings have been erected, bounded on north west by the Street, on south east by high water mark and on north east by a Lane, in Village of GOLSPIE. Dated Sept. 26 and 28, 1907; with Warrant of Registration thereon, on behalf of said Grantee. Presented by Don. Stewart, Register of Sasines.

Lib. 38, 48,

70 (No. 1) Oct. 28. 1907. 10-11. Feu Ch. by CROMARTIE, DUKE AND EARL OF SUTHER-LAND-To William Sutherland, Farmer, West Garty, Helmsdale,-of 425 square Yards of ground, bounded on north west by STAFFORD STREET and on north east by SUTHERLAND STREET, being part of Entailed Earldom and Estate of SUTHERLAND, in Village of HELMSDALE and Parish of Kildonan,-reserving Minerals. Dated Sept. 24, 1907; with Warrant of Registration thereou, on behalf of said Grantee. Presented by Don. Stewart, Register of Sasines.

Lib. 38. 50.

71 (No. 1) Oct. 29. 1907. 10-11. Not. Instrument, Trustee of deceased GEORGE BRIDGE-FORD, Inspector of Police, Dornoch, -of 1232 square Yards of ground, being part of Earldom and Estate of SUTHER-LAND, at CROFTMAIDOCH, in Burgh and Parish of DORNOCH; -on Extract Disp. and Settl., dated 22nd Jan. 1904, and Codicil, both recorded in Sheriff Court Books of Sutherland 17th Apr. 1907, by said George Bridgeford; and another Writ; with Warrant of Registration thereon, on behalf of said Trustee. Presented by Don. Stewart, Register of Sasines.

Lib. 38. 55.

72 (No. 2) Oct. 29. 1907. 3-4. Disch. by CALEDONIAN BANKING COMPANY, LIMITED, and Liquidator thereof,—disburdening of Bond (dated 6th, and recorded in this Register 11th Oct. 1897) for a Cash Credit of £400, by Duncan Campbell and Alexander Campbell, Millwrights and Millers, residing at Pittentrail, Rogart, Partners of Firm of D. & A. Campbell, Millwrights, Millers and Woollen Manufacturers, Rogart, and by said Duncan Campbell,—1256 square Yards of ground, with Buildings thereon, bounded on south east by Road from Rogart Railway Station, being part of Earldom and Estate of SUTHER-LAND, at PITTENTRAIL, in Parish of Rogart. Dated Oct. 3, 1907; with Warrant of Registration thereon, on behalf of said Duncan Campbell. Presented by A. P. Young, Writer, Edinburgh.

Lib. 38, 57.

F

R

of

D

F

M

S

Lib. 38. 42.

68 (No. 1) Oct. 7. 1907. 3-4. Bond for Cash Credit of £400, by D. & A. CAMPBELL, Millwrights, Millers and Woollen Manufacturers, Rogart, and DUNCAN CAMPBELL, Millwright and Miller, residing at Pittentrail, Rogart, as sole Partner of said Firm, and as an individual, and *Disp.* in security by said Duncan Campbell—*To* Governor and Company of Bank of Scotland,—of 1256 square Yards of ground, with Buildings thereon, bounded on south east by Road from Rogart Railway Station, being part of Earldom and Estate of SUTHERLAND, at PITTENTRAIL, in Parish of Rogart. Dated Oct. 4, 1907; with Warrant of 73 (No. 1) Oct. 31. 1907. 10—11. Feu Ch. by CROMARTIE, DUKE AND EARL OF SUTHER-LAND—To Andrew Forsyth, 304 Morningside Road, Edinburgh, in liferent, for his liferent allenarly, and his wife Isabella Mackay or Forsyth, in fee,—of 670 square Yards of ground, bounded on the south by ST. GILBERTS STREET, on the west by a common Lane and on the north by a Public Road, being part of the Earldom and Estate of SUTHER-LAND, in Burgh and Parish of DORNOCH,—reserving Minerals. Dated Jun. 3 and 12, 1907; with Warrant of Registration thereon, on behalf of said Grantees. Presented by Don. Stewart, Register of Sasines.

Lib. 38. 59.

74 (No. 1) Nov. 11. 1907. 10-11. Disp. by surviving Trustee of deceased GEORGE ARTHUR HADWEN of Staveley Bank, Halifax, Silk Spinner, (Charlotte Amy Maxwell or Hadwen, wife of said George Arthur Hadwen, being now deceased)—To The Halifax and Huddersfield Union Banking Company, Limited, having their principal Office in Halifax,—of the lands and Estate of BALBLAIR, being the 9 Penny lands of MACKAILL, including portion called Balblair, in Earldom of Sutherland, and small portion of the lands and Barony of Skibo, to the east of said lands of Mackaill and Balblair, all in Parish of Creich, with Teinds (under exception),-under burden of the liferent of Adele Louise Rougemont or Hadwen, widow of Sidney Hadwen of Balblair, and a Bond in her favor for £313. Dated Oct. 23, 1907; with Warrant of Registra-tion thereon, on behalf of said Banking Company. Presented by Don. Stewart, Register of Sasines.

Lib. 38. 64.

75 (No. 1) Nov. 14. 1907. 10-11. Assig. by Trustees of deceased JOHN FORBES, Draper, Inverness-To Donald Sutherland, Proncy House, Helmsdale, -of Bond (dated 18th Aug., and recorded in this Register 4th Sept. 1905) for £350, by Angus Mackenzie, Merchant, Lochinver, to said John Forbes,—and also subjects at FEULIN, LOCHINVER, being the subjects described in said Bond [wherein are described 2837 square Yards of ground, with Buildings thereon, being part of the Earldom and Estate of SUTHERLAND, in Parish of Assynt, under exception]. Dated Nov. 9 and 11, 1907; with Warrant of Registration thereon, on behalf of said Assignee. Presented by Don. Stewart, Register of Sasines.

Lib. 38. 70.

76 (No. 1) Nov. 20. 1907. 10-11. Feu Ch. by CROMARTIE, DUKE AND EARL OF SUTHER-LAND—To Dr. Andrew Rowand, 18 Barns Street, Ayr,— of  $1\frac{47}{100}$  Acre of ground, at BISHOPFIELD or CROFT MADOCH, DORNOCH, bounded on the south east by a Feuing Road, being part of the Entailed Earldom and Estate of SUTHERLAND, in Parish of Dornoch, — reserving Minerals. Dated Oct. 25, 1907; with Warrant of Registra-tion thereon, on behalf of said Grantee. Presented by Don. Stewart, Register of Sasines.

Lib. 38. 73.

77 (No. 2) Nov. 20. 1907. 10-11 Feu Ch. by CROMARTIE, DUKE AND EARL OF SUTHER-LAND—To John Matheson, Postman, Golspie, and his wife Marion Ross or Matheson, and survivor,—of 770 square Yards of ground near Golspie Railway Station, bounded on the south east by Public Road from Golspie to the Littleferry, being part of the Entailed Earldom and Estate of SUTHER-LAND, in Parish of Golspie,—reserving Minerals. Dated Oct. 25, 1907; with Warrant of Registration thereon, on behalf of said Grantees. Presented by Don. Stewart, Register of Sasines.

Lib. 38. 79.

3

78 (No. 3) Nov. 20. 1907. 2-3. Feu Ch. by CROMARTIE, DUKE AND EARL OF SUTHER-

ALLARDYCE of 12 Arundel Gardens, Nottinghill, London, widow,-disburdening, to the extent of £350, of Bond (dated 24th, and recorded in this Register 27th Nov. 1885) for £400, by Hugh Fraser Campbell, sometime residing in Dornoch, now Advocate, Aberdeen, to Trustees of Alexander Hector,— (I.) principal Dwelling House, bounded on the east by the Street or Lane leading from the High Street to the Manse [which Tenement of land and Houses comprises an Area of 1 Rood 5 poles 3 yards 1 foot], and (II.) Piece of ground, with Dwelling House, &c. thereon, and Garden attached, in Burgh of Dornoch [containing in all 29 Poles 25 yards], bounded on the east by a Lane leading towards the Manse, and on the north by the Public Street or Road [all in Parish of DORNOCH], all as described in said Bond. Dated Nov. 8, 9 and 13, 1907; with Warrant of Registration thereon, on behalf of said Hugh Fraser Campbell. Presented by Don. Stewart, Register of Sasines.

Lib. 38, 93.

80 (No. 1) Nov. 26. 1907. 10-11. Disp. by MARY LINDSAY or MYRON residing at 2 Camp-side Crescent, Langside, Glasgow, widow -To Thomas Driscoll, Coachman, Kintradwell, Clyne, of (I.) 2 Roods 314 poles of land, with Buildings thereou, to the south east of the Public Road from Brora to Helmsdale, and (II.) 1 Rood 111 poles of land, to the south east of the Highland Railway, all at GREENHILL, BRORA, in Parish of Clyne. Dated Nov. 13, 1907; with Warrant of Registration thereon, on behalf of said Grantee. Presented by Don. Stewart, Register of Sasines.

Lib. 38. 97.

81 (No. 1) Nov. 27. 1907. 3-4. Disp. by THE CALEDONIAN BANKING COMPANY, LIMITED, and Liquidator thereot—To Alexander Fraser, Baker, Helmsdale,—of 1200 square Yards of ground, bounded on the south by a Road, being part of the Earldom and Estate of SUTHERLAND, at EAST HELMSDALE, in Parish of Kildonan. Dated Nov. 18, 1907; with Warrant of Registration thereon, on behalf of said Grantee. Presented by Wm. B. Linn, Writer, Edinburgh.

Lib. 38, 99.

82 (No. 2) Nov. 27. 1907. Bond of Credit for £200, and Disp. in security, by ALEX-ANDER FRASER, Baker, Helmsdale—To The Governor and Company of the Bank of Scotland,—of the subjects in the immediately preceding Minute. Dated Nov. 23, 1907; with Warrant of Registration thereon, on behalf of said Grantees. Presented by Wm. B. Linn, Writer, Edinburgh.

Lib. 38. 101.

83 (No. 1) Dec. 9. 1907. 2-3. Assig. by THE CALEDONIAN BANKING COMPANY, LIMITED, and the Liquidator thereof, with consent of Charles Henry Urquhart, Agent at Dornoch, formerly of said Com-pany and now of the Bank of Scotland-To John Grant, Butcher, Dornoch,—of Lease (dated 5th and 16th Sept. 1887, and recorded in this Register 23rd Jul. 1900) by George Granville William Sutherland Leveson Gower, Duke and Earl of Sutherland, to said John Grant,-of a longitudinal Piece of ground, with irregular shaped Piece of ground at the back thereof, extending said Piece of ground leased to 255 square Yards, bounded on the south and west by Streets, on the north partly by a Passage Way and on the east by CATHEDRAL STREET, being part of the Earldom and Estate of SUTHERLAND, in Royal Burgh and Parish of DORNOCH. Dated Nov. 22 and 23, 1907; with Warrant of Registration thereon, on behalf of said Assignee. Presented by A. B. Campbell, Writer, Edinburgh.

LAND — To Trustees for the Congregation [in Parish of Farr] belonging and adhering to the Body of Christians called the Free Church of Scotland,-of 3858 square Yards of ground, at BETTYHILL, bounded on the south by the Public Road to Thurso and on the east partly by a Township Road to Rhianchaitel, being part of the Entailed Earldom and Estate of SUTHERLAND, in Parish of Farr,-reserving Minerals. Dated Oct. 18, 1907; with Warrant of Registration thereon, on behalf of said Grantees. Presented by Jas. Galloway, Writer, Edinburgh. Lib. 38. 85.

Lib. 38, 105.

79 (No. 1) Nov. 23, 1907. 10-11. Disch. by Trustees of the deceased JANE ARBUTHNOT or

84 (No. 2) Dec. 9. 1907. 2-3. Bond of Credit for £700, and Assig. in security, by JOHN GRANT, Butcher, Dornoch—To the Governor and Company of the Bank of Scotland,-of the Lease specified in the immediately preceding Minute. Dated Dec. 6, 1907; with Warrant of Registration thereon, on behalf of said Governor and Company. Presented by A. B. Campbell, Writer, Edinburgh. Lib. 38. 107.

(No. 1) Dec. 18. 1907. 85 Bond for a Cash Credit of £170, by MURRAY & COM-PANY, Quarrymasters and Builders, Brora, and GRANT MURRAY (sometime jun.), JANETUS MURRAY and DONALD WILLIAM MURRAY, Builders, Brora, as Partners of said Company, and as individuals, and ROBERT MACKAY, Merchant, Brora, and ANDREW ROSS, Farmer, Kintradwell, Brora, and Disp. in security by said Grant Murray and Donald William Murray—To The British Linen Bank,-of 642 square Yards of ground, with Buildings thereon, in Village of BRORA, bounded on the north east by a Street or Road, on the north west by a Road leading out of Gower Street to Brora Bridge and on the south west by a Road, being part of the Earldom and Estate of SUTHER-LAND, in Parish of Clyne. Dated Nov. 4, 6, 26 and 27 and Dec. 6, 1907; with Warrant of Registration thereon, on behalf of said Bank. Presented by John A. Robertson, Writer, Edinburgh.

Lib. 38. 111.

86 (No.1) Dec. 20. 1907. 10 - 11.Disch. by Commissioner for THE BRITISH LINEN BANK (formerly known as THE BRITISH LINEN COMPANY),disburdening of Bond of Credit (dated 22nd, 24th, 26th and 30th Apr., and recorded in this Register 5th May 1902) for £200, by Murray & Company, Quarry Masters and Builders, Brora, and Grant Murray, Joiner and Builder, Donald William Murray, Joiner, William Murray, Mason, Janetus Murray, Joiner, and the now deceased Robert Mackay, Mason, all of Brora, then the individual Partners of said Firm or Company of Murray & Company, and Donald Mackay, Mason and Crofter, West Clyne, Brora, and Robert Mackay, Mason chant, Brora,—(I.) 1366 square Yards of ground at MOSS-HILL, BRORA, bounded on the west by the Road to CLYNE-LISH QUARRY and on the north by the Road to the Poorhouses, and (II.) 642 square Yards of ground, in the Village of Brora, bounded on the north east by a Street or Road, on the north west by a Road leading out of Gower Street to Brora Bridge and on the south west by a Road, being all parts of the Earldom and Estate of SUTHERLAND, in Parish of Clyne. Dated Dec. 14, 1907; with Warrant of Registration thereon, on behalf of said Grant Murray, Donald William Murray, William Murray, Janetus Murray as individuals, and as Trustees for said Firm or Company, and said Donald

Mackay and Robert Mackay. Presented by Don. Stewart, Register of Sasines. Lib. 38. 118.

(No. 2) Dec. 20. 1907. 10-11. 87 Disp. by DONALD WILLIAM MURRAY, Joiner, Brora-To Robert Mackay, Merchant, Brora, and Andrew Ross, Farmer, Kintradwell, Brora, jointly,---of Piece of ground in GOWER STREET, BRORA, on which a Dwelling House, &c. have been erected, bounded on the south by and extending 36 Feet 6 inches along Gower Street and on the north by and extending 29 Feet along a back Road or Street, in Parish of Clyne, being the west portion of the subjects [688 square Yards] described in Feu Ch. to Alexander Reid, recorded in this Register 18th Jan. 1887. Dated Nov. 18, 1907; with Warrant of Registration thereon, on behalf of said Robert Mackay and Andrew Ross. Presented by Don. Stewart, Register of Sasines. Lib. 38. 121.

(No. 1) Dec. 23. 1907. 10-11. 88 Not. Instrument, NORMAN ROSS, Carpenter, Gledfield, Ardgay,—of Lot of ground on which a Dwelling House has been erected in BONAR BRIDGE, bounded on the south by and extending 50 Feet along the Parliamentary Road, being part of the Estate of SKIBO, in Parish of Creich;--on Feu Con., dated 30th Aug. and 6th Sept. 1852, containing Feu Disp. by George Dempster of Skibo, heir of entail in possession of said Estate, to Andrew Young residing at Invershin, Parish of Creich; Assig., dated 30th Dec. 1864, by said Andrew Young, to Jane Macpherson or Cuthbert, wife of William Cuthbert, Farmer, Balblair, Parish of Creich, whom failing, to Jane Macpherson, daughter of John Macpherson residing at Makell, Parish of Creich; and Disp., dated 3rd Apr. 1903, by said Jane Macpherson; with Warrant of Registration thereon, on behalf of said Norman Ross. Presented by Don. Stewart, Register of Sasines Lib. 38, 123.

(No. 1) Dec. 27. 1907. 10 - 11.Bond for £100, and Disp. in security, by WILLIAM MCLEOD, Photographer, Helmsdale-To William Ross, John Alexander Ross, Helen Ross and Jane Ross, General Merchants there,—of 555 square Yards of ground, with Build-ings thereon, in Village of HELMSDALE, bounded on the south west by the OLD CAITHNESS ROAD, being part of the Earldom and Estate of SUTHERLAND, in Parish of Kildonan. Dated Dec. 26, 1907; with Warrant of Registration thereon, on behalf of said Grantees. Presented by Don. Stewart, Register of Sasines. Lib. 38. 126.

EDINBURGH : PRINTED BY NEILL & COMPANY, LIMITED, FOR HIS MAJESTY'S STATIONERY OFFICE.

# REGISTER OF SASINES.

## INDEX OF PERSONS.

## SUTHERLAND.

1908.

٠

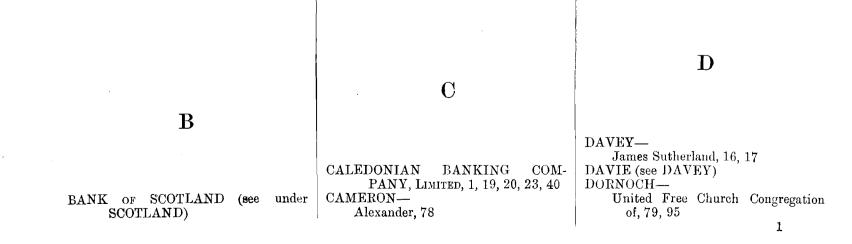
ADAMSON

Α

DORNOCH

ADAMSON— William, 58, 76 William, Executors of, 58, 76 ALTNAHARRA FREE CHURCH OF SCOTLAND CONGREGATION, 52 ALTNAHARRA UNITED FREE CHURCH OF SCOTLAND CONGREGATION, 52 ARGO— Archibald, 68 ASSYNT— United Free Church Congregation of, 59, 60 BANNERMAN-Thomas Gunn, 74, 75 Thomas Gunn, Trustee of, 75 BARCLAY-Alice Evelyn, or Giles, 39 BEST-John, 65, 66 John, Trustees of, 65, 66 BLACK Jessie, or Ross, 50 walter, 50 BONE-David Boyd, 92 BRAGGINS-George Frederick, 21 BRORA-Episcopal Church Congregation at, 84BRUCE George, 44 Robert Thomas Hamilton, Trustees of, 93, 94, 95

CAMERON—continued Catherine Jane Herkis Mackie, 78 James David, 87 Kate Jean, 28 CAMPBELL\_\_\_ Alexander, 9 David Roy, 9 James, 8, 9 William, 8 CAMPBELL & SONS, 9 CHRISTIE-Jeannie, or Thomson, 17 COOPER-Agnes Ann, or Paterson, 70 COUPER (see COOPER) COX-Georgiana Amy, or Murray, 80 CUTHBERT-Mary, or Gunn, 37



2 DOUGLAS	SUTHERLAND.	MCANDREW 1908.
DOUGLAS William, 6 DOWEY Edith Isobel, or Tewsley, 64	GU1LD & COMPANY, 54, 64 GUN— George, 37, 38, 85, 86, 96 George, Trustee of, 55, 56 John, 37 Joseph, 75 Mary, or Cuthbert, 37 Wilhelmina (see Williamina) Williamina, or Henderson, 37, 38 GUNN (see GUN)	JENKINS Frederick Lewis Vernon, Trustees for, 78
$\mathbf{F}$		K
	П	
FORBES John, 61 Mary, or Mackay, 72 FRASER Donald Ross, 96 Elizabeth, or Paterson, 48 John, 48 FREE CHURCH of SCOTLAND - Commissioners under the Churches (Scotland) Act, 1905, 32, 52	H HACON Ernest Hoel, 24 Harold Edward, 24 William Llewellyn, 24 HALL Edmund James, 21 HALLADALE United Free Church Congregation of, 81 HELMSDALE United Free Church Congregation of, 83 HENDERSON George, 30 Wilhelmina (see Williamina) Williamina, or Gunn, 37, 38 HUNTER Thomas Murray, 50	KEIR Isabella, or Ross, 50 James Forbes, 50 KER Susan Harriet Innes, or Suttie, Lady, Trustees of, 34, 35 KINLOCHBERVIE Free Church Congregation, 32 United Free Church Congregation 32
		L
GIBSON Agnes Mary, 89 Alexander, 4 Elizabeth, or Wilson, 4 Jessie Halliday, 89 GILCHRIST Donald, 29 Mary, or Mackay, 29 GILES Alice Evelyn, or Barclay, 39 Godfrey Douglas, 39 GILMORE William Ewing, 5 GILMOUR (see GILMORE) GOLSPIE Young Men's Christian Association, 80 GORDON	I INVERNESS INVESTMENT & PER- MANENT BUILDING SO- CIETY, 10	LEGAL & GENERAL LIFE ASSUR- ANCE SOCIETY, 91
Eleanor Julian, 91 Mary Charlotte, 91 Mary Charlotte, Executrix of 91		MAC (see M <sup>c</sup> )

.

.

Mary Charlotte, Executrix of, 91 GRANT—		
Alexander, 20		
Donald, 27		
George, 7		M <sup>c</sup>
Helen, or Mackenzie, 27	т	
John, 7	J	
William, 87		
GRAY—		
William, 55, 56		
William, Trustee of, $55$ , $56$ , $62$		M°ALLAN—
GUILD—	JAMES WATSON & COMPANY	Georgina Leslie, 36
James Lyon, 54, 64	. LIMITED (see WATSON & COM-	M°ANDREW-
James Lyon, Trustee of, 54, 64	PANY, LIMITED, James)	John, Trustees of, 78
		l

1908. M°AULAY	SUTHERLAND.	sword 3
M°AULAY—	MURRAY-	ROSS
Alfred Newton, 14, 51	Alexander, 71	Alexander, 44
I°CRAE—	Andrina, 22	Andrew, 6, 77
Donald, 18	Donald, 3	Annie, 47
M°EWAN—	Georgiana Amy, or Cox, 80	Christina, 47
Elizabeth Gardiner, 18	Hugh, 3, 5	Donald, 13, 14, 50, 51
Jane, 18	Jane, 22	Donald James, 26
I°EWEN (see M°EWAN)	Neil, 71 William 22	Elizabeth, or MacLeod, 50 Henrietta Reid, or Munro, 6
IºINTOSH— Christina Jane, 62	William, 22 Williamina, or Mackay, 22	Isabella, or Keir, 50
1°KAY—	Williamina, or Distoracy, 20	Jessie, or Black, 50
Catherine, or Munro, 41		John, 1, 2, 47, 50
Charles, 58, 76		
George Grant, 3		
Hector, 72		
Hector Munro, 94	<u>!</u>	
John, 25, 28, 53		
John Munro, 41 Marris on Fouber 72		
Mary, or Forbes, 72 Mary, or Gilchrist, 29		
Williamina, or Murray, 22		
[°KENZIE—		
Alexander, 88, 92		
Hector John, 11, 12	N	
Helen, or Grant, 27		
James Clark, 12		
Margaret, 33, 72, 73		S
Homas, 33, 73 I°LAY—		
George, 13	NORTH OF SCOTLAND HERITABLE	
I <sup>c</sup> LEAN—	INVESTMENT COMPANY, 20	
Charles, Trustees of, 74	NORTH OF SCOTLAND AND TOWN AND	
Donald, 36	COUNTY BANK, LIMITED, 51	SANGSTER_
I <sup>c</sup> LEAY (see M <sup>c</sup> LAY)		Robert Barclay, 87
I°LEOD—		SCOTLAND- Bapt of 2 10 20 22 40
Annie, or Sinclair, 88 Christina, or Reid, 57		Bank of, 2, 19, 20, 23, 40 SCOURIE—
Elizabeth, or Ross, 50		United Free Church Congregation
George, 50	•	of, 82
Harriet Sutherland, or Sword, 57		SINCLAÍR—
James, 49		Annie, or MacLeod, 88
I <sup>c</sup> RAE (see M <sup>c</sup> CRAE)		John, 88
		STANDARD PROPERTY INVEST-
		MENT COMPANY, LIMITED, 11,
		16, 33, 73 STEWART—
		James, Trustees of, 66
	P	STRATHY & HALLADALE—
		United Free Church Congregation
		SUTHERLAND-
	PATERSON_	James " Davie," 16, 17
	Agnes Ann, or Couper, 70	John, 93 SUTHERLAND—
	Elizabeth, or Fraser, 48	Cromartie, Duke and Earl of, 25, 26,
	James, 43, 46	27, 29, 30, 31, 45, 49, 57, 59, 60,
	James, Trustees of, 43, 46, 48, 61, 69	67, 77, 79, 81, 82, 83, 84, 89, 90
$\mathbf{M}$	William, 69, 70	Cromartie Sutherland Leveson Gower,
<u>▲1≖</u>		Duke and Earl of, 34, 35, 42, 65, 66
		George Granville William Sutherland
		Leveson Gower, Duke and Earl of,
		15, 26 George Granville William Sutherland
AATHESON—		George Granville William Sutherland Leveson Gower, Duke and Earl
Donald, 91		of, Trustees of, 35
Duncan, 45		SUTTIE—
George, 10		James Grant, Sir, Trustees of, 34, 35
AIDDLETON—		Susan Harriet Grant (see Susan
John Munro, 6		Harriet Innes, or Ker)
MONRO—		Susan Harriet Innes, or Ker, Lady,
Barbara Anne. 63		Trustees of 34 35

MONRO— Barbara Anne, 63 Barbara Anne, Trustees of, 63 Catherine, or Mackay, 41 Daniel Murray, Trustee of, 53 Hector, 15 Henrietta Reid, or Ross, 6 Isabella, or Rose, 15 Jane Marion, 36 John, 26 Thomas, 15 MUNRO (see Monro) MURDOCH— John, 42 John, Trustees of, 42

•

REID— Christina, or M<sup>c</sup>Leod, 57 ROGART— Heritors of Parish of, 45 Parish Council of Parish of, 45 ROSE— Isabella, or Munro, 15

R

Susan Harriet Innes, or Ker, Lady, Trustees of, 34, 35 SWEET---James Leslie, 24 SWORD---Harriet Sutherland, or McLeod, 57

4	TEWSLEY	SUTHERLAND.	wilson 1908.
`			
	${ m T}$	U	W
Geo THOMI Jea	th Isobel, or Dowey, 64 orge M <sup>e</sup> Leod, 64 PSON nnie, or Christie, 17	UNITED FREE CHURCH OF SCOT- LAND- - Commissioners under the Churches (Scotland) Act, 1905, 32, 52 URQUHART-	WATSON & COMPANY, LIMITED – James, 54, 64 WILSON— David, 4 Elizabeth, or Gibson 4 Jamos 4
TONGU Un TOWN	SON (see THOMPSON) UE ited Free Church Congregation, 31 & COUNTY BANK, LIMITED, 7, 14, 51	Charles Henry, 1, 23	James, 4

Ac Al Al

Bac Bac Bal Bet

# REGISTER OF SASINES.

## INDEX OF PLACES.

## SUTHERLAND.

## 1908.

ACHANY

)8.

DUNROBIN STREET

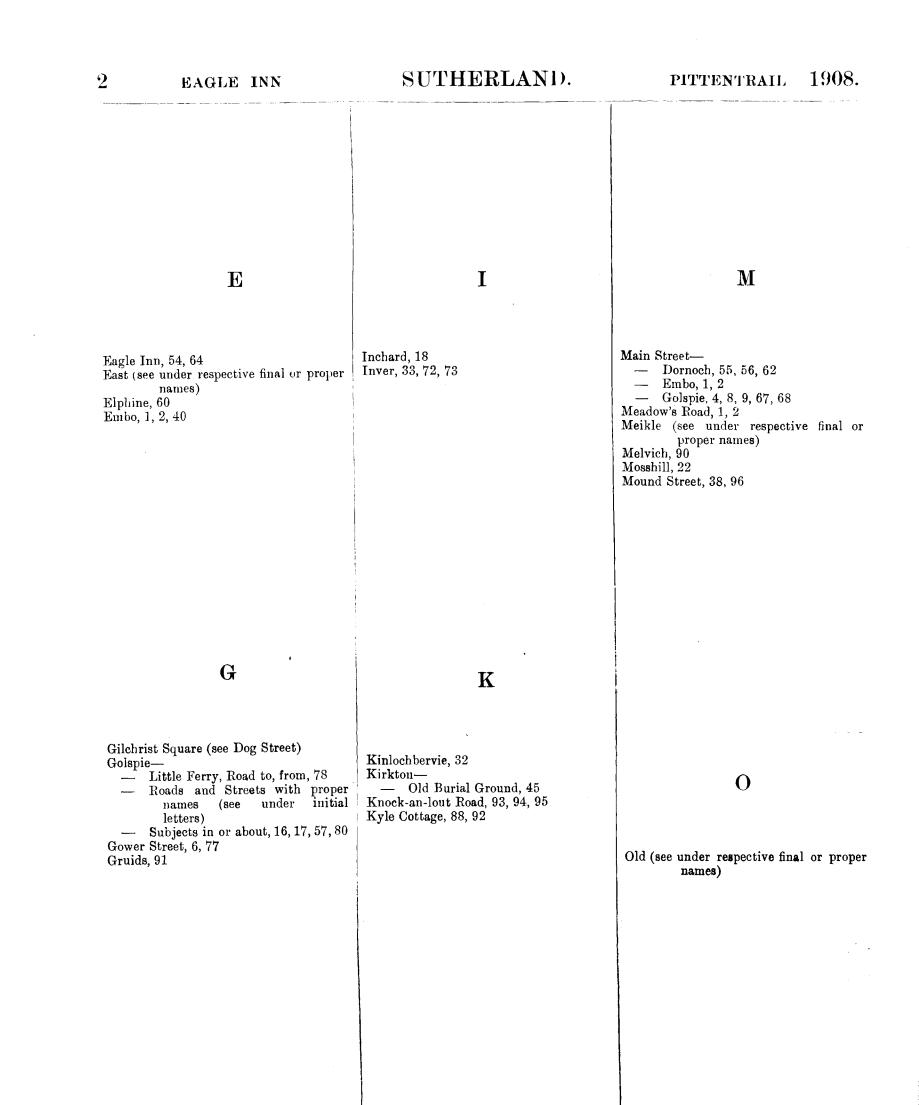
Bonar Bridge, 88, 92 Bridge Street, 19, 20 Brora, 27 Clynelish Quarry, Road to, 22 East, 25, 28, 39, 84 Helmsdale, Road to, from, 25, 27, 28, 47, 50 Roads and Streets with proper names (see under initial letters) Α Subjects in or about, 7, 22, 29, 47, 50 D Achany, 91 Altas, Meikle, 3, 5 Altnaharra—Aultnaharra, 52 Dog Street, 36 Dornoch-Meikle Ferry, Road to, from, 15, 23, 79 \_\_\_\_  $\mathbf{C}$ Mound, Road to, from, 93 - Roads and Streets with proper names (see under initial letters)

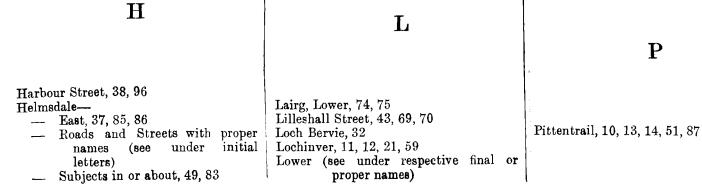
Badcall, 18 Badfluich, 3, 5 Balloan, 36, 98, 94, 95 Bettyhill, 30

В

Caithness Road, Old, 37, 85, 86 Castle Street, 19, 20, 54, 64, 71 Clashmore, 53 Corry, 10, 13, 14, 51 Craigton, 81  Subjects in or about, 23, 24, 41, 63, 79, 89, 93
 Dunrobin Street, 43, 46, 48, 61, 69, 70

1






,

٩.

к.




or

\*\*

þper

1.1.1



## REGISTER OF SASINES.

## SUTHERLAND.

## 1908.

1 (No. 1) Jan. 6. 1908. 3-4. Disp. by THE CALEDONIAN BANKING COMPANY, LIMITED, and the Liquidator thereof, with consent of Charles Henry Urquhart, Banker, Dornoch—To John Ross, Merchant there,—of (I.) 1892 square Yards of ground, bounded on the north by the MEADOW'S ROAD and on the east and south by Back Road to Lonemore Links, being part of the Earldom and Estate of SUTHERLAND, in Royal Burgh and Parish of DORNOCH, and (II.) (1) 742 square Yards of ground, near the Village of Embo, bounded on the north west by the Cart Tract from Embo to Dornoch, and (2) 375 square Yards of ground, in Village of Embo, bounded on the south by the Main Street and on the west by the Road from Embo to Coul. Dated Dec. 23 and 24, 1907; with Warrant of Registration thereon, on behalf of said Grantee. Presented by John Fraser, Writer, Edinburgh.

Lib. 38. 128.

### 2 (No. 2) Jan. 6. 1908. 3-4. Bond of Credit for £300, and Disp. in security, by JOHN ROSS, Merchant, Dornoch-To the Governor and Company of the Bank of Scotland,--of the subjects in the immediately preceding Minute. Dated Dec. 23, 1907; with Warrant of Registration thereon, on behalf of said Governor and Company. Presented by John Fraser, Writer, Edinburgh.

Lib. 38, 131,

(No. 1) Jan. 16. 1908. 12 - 1. Not. Instrument, HUGH MURRAY residing at Badfluich, Rosehall,-of (I.) 17<sup>1</sup>/<sub>2</sub> Acres, Lot 2 of Plan at BADFLUICH, bounded on the north and west by the District Road from Invernauld Pier to the Lairg Road and on the south partly by the District Road through the Altas Lots, and (II.) 4 Acres of Moss or Peat land, No. 5 of the Moss or Peat Lots set aside for the Rosehall Feuars at or above Meikle Altas, being all parts of the lands of ROSEHALL, in Parish of Creich,-reserving Minerals, &c. ;- on Feu Con., dated 27th Dec. 1871, between George Grant Mackay of Rosehall and Oban, and Donald Murray, Blacksmith, Badfluich aforesaid; and Extract Decr. of Gen. Serv., dated 28th, and recorded in Chancery, and extracted 30th Dec. 1907, of said Hugh Murray as heir of his father said Donald Murray; with Warrant of Registration thereon, on behalf of said Hugh Murray. Presented by A. Scott jun., Writer, Edinburgh.

4 (No. 1) Jan. 24. 1908. 10-11. Disch. by ELIZABETH WILSON or GIBSON, with consent of and by her husband ALEXANDER GIBSON, Saddler, 31 Claremont Terrace, Edinburgh,-disburdening of Bond (dated 21st, and recorded in this Register 25th Oct. 1902) for £143, by James Wilson and David Wilson, Bakers and Grocers, Golspie,-(I.) 280 square Yards of ground, bounded on the north west by the MAIN STREET of GOLSPIE and on the south west by a Public Lane from said Street to the Shore, and (II.) 596 square Yards of ground, bounded on the north west by said Street and on the south east by the Sea Shore, being parts of the Earldom and Estate of SUTHERLAND, in Parish of Golspie. Dated Jan. 17, 1908; with Warrant of Registration thereon, on behalf of said James Wilson and David Wilson. Presented by Don. Stewart, Register of Sasines.

Lib. 38, 139.

5 (No. 1) Jan. 27. 1908. 11-12. Disp. (containing express Clause of Resig. ad rem.) by HUGH MURRAY residing at Badfluich, Rosehall-To William Ewing Gilmour of Glencassley,-of (I.) 17½ Acres, Lot 2 of Plan, at BADFLUICH, bounded on the north and west by the District Road from Invernandd Pier to the Lairg Road and on the south partly by the District Road through the Altas Lots, and (II.) 4 Acres of Moss or Peat land, No. 5 of the Moss or Peat Lots set aside for the Rosehall Feuars, at or above MEIKLE ALTAS, being all parts of the lands of ROSEHALL, in Parish of Creich. Dated Jan. 21, 1908; with Warrant of Registration thereon, on behalf of said Grantee. Presented by S. S. Jerdan, Writer, Edinburgh.

Lib. 38, 136.

1

Lib. 88, 141,

(No. 1) Jan. 30. 1908. 10-11. 6 Disp. by HENRIETTA REID MUNRO or ROSS, with consent of and by her husband ANDREW ROSS, Ulbster Arms Hotel, Halkirk-To William Douglas, Agent of the Town and County Bank, Limited, Inverness, and John Muuro Middleton, Solicitor there, jointly,-of 893 square Yards of ground, with Buildings thereon, in Village of BRORA, bounded on the south west by GOWER STREET and on the north west and north partly by the Public Road from Loth to Golspie, being part of the Earldom and Estate of SUTHERLAND, in Parish of Clyne. Dated and ratified Jan. 24, 1908; with Warrant of

Registration thereon, on behalf of said Grantees. Presented by Don. Stewart, Register of Sasines.

Lib 38, 143.

7 (No. 1) Feb. 1. 1908. 10-11. Disp. by THE TOWN AND COUNTY BANK, LIMITED, with consent of George Grant, Slater, Brora-To John Grant, Slater there,—of 741 square Yards of ground, with Buildings thereon, in the Village of BRORA, bounded on the north or front by the Public Road, being part of the Earldom and Estate of SUTHERLAND, in Parish of Clyne. Dated Jan. 25 and 29, 1908; with Warrant of Registration thereon, on behalf of said Grantee. Presented by Don. Stewart, Register of Sasines.

Lib. 38. 145,

8 (No. 1) Feb. 5. 1908. 10-11. Not. Instrument, JAMES CAMPBELL, Cycle Factor, Golspie,-of (I.) 326 square Yards of ground [with Buildings thereon], bounded on the north by the MAIN STREET of GOLSPIE, on the west by a Road to the Sea Shore and on the south by the Sea Shore, and (II.) 466 square Yards of ground, on which a Dwelling House, &c. have been erected, bounded on the south east by said Street, being all parts of the Earldom and Estate of SUTHERLAND, in Parish of Golspie;—on Extract Decr. of Gen. Serv., dated 17th, and recorded in Chancery 20th Dec. 1907, of said James Campbell, as heir of his father William Campbell, Blacksmith, Golspie; and other Writs; with Warrant of Registration thereon, on behalf of said James Campbell. Presented by Don. Stewart, Register of Sasines. Lib. 38. 147.

9 (No. 2) Feb. 5. 1908. 10-11. Disp. by JAMES CAMPBELL, Cycle Factor, Golspie-To himself and Alexander Campbell and David Roy Campbell, Cycle Factors, Golspie, the Partners of the Firm of Campbell and Sons, Blacksmiths and Cycle Factors, Golspie, as Trustees for said Firm and the Partners thereof,—of the subjects in the immediately preceding Minute. Dated Feb. 1, 1908; with Warrant of Registration thereon, on behalf of said Grantees. Presented by Don. Stewart, Register of Sasines.

Lib. 38. 149.

10 (No. 1) Feb. 27. 1908. 10-11. Disch. by THE INVERNESS INVESTMENT AND PER-MANENT BUILDING SOCIETY (in consideration of £150 paid),—disburdening of Bond (dated 31st Oct., and recorded in this Register 5th Nov. 1902) [for £150], by George Matheson, Kinauld, Rogart,-555 square Yards of ground, with Buildings thereon, at PITTENTRAIL, ROGART, bounded on the south west by the Public Road from Pittentrail to Golspie, formerly part of the Farm of CORRY, in Parish of Rogart. Dated Apr. 3, 1906; with Warrant of Registration thereon, on behalf of said George Matheson. Presented by Don. Stewart, Register of Sasines. Lib. 38. 151.

(No. 2) Feb. 28, 1908. 10-11. Disp. by HECTOR JOHN MACKENZIE residing at Glendarroch, Badidarroch, Lochinver-To James Clark Mackenzie, Merchant, Lochinver,-of 120 square Yards of ground, with Buildings thereon, on the north west side of the Public Road passing through the Village of LOCHINVER, being part of the Earldom and Estate of SUTHERLAND, in Parish of Assynt. Dated Jan. 9, 1908; with Warrant of Registration thereon, on behalf of said Grantee. Presented by Don. Stewart, Register of Sasines.

Lib. 38, 154,

(No. 3) Feb. 28. 1908. 10—11. Disp. by GEORGE MCLEAY, Solicitor, Tain-To Donald Ross, Jeweller, Golspie,-of 555 square Yards of ground, at PITTENTRAIL, ROGART, bounded on the south west by the Public Road from Pittentrail to Golspie, being formerly part of the Farm of CORRY, in Parish of Rogart. Duted Feb. 21, 1906; with Warrant of Registration thereon, on behalf of said Grantee. Presented by Don. Stewart, Register of Sasines.

Lib. 38, 155,

(No. 4) Feb. 28. 1908. 14 10-11. Disp. by DONALD ROSS, Jeweller, Golspie—To Alfred Newton Macaulay, Agent of the Town and County Bank, Limited, Golspie, for behoof of said Bank,—of the subjects in the immediately preceding Minute. Dated Feb. 24, 1908; with Warrant of Registration thereon, on behalf of said Grantee. Presented by Don. Stewart, Register of Sasines.

Lib. 38. 156.

(No. 1) Mar. 3. 1908. 10 - 11. Not. Instrument, ISABELLA ROSE or MUNRO, wife of Andrew Munro residing at Hilton, Embo,-of Lease (dated 7th, and 22nd Nov. 1861, and recorded in Register of Sasines for Sutherlandshire, &c. 1st Apr. 1868) by George Granville William Sutherland Leveson Gower, Duke and Earl of Sutherland, to Thomas Munro,-of Lot of Building ground, measuring 65 Feet along the Public Road from Dornoch to Meikle Ferry, and 77 Feet backwards, and bounded on the north by said Public Road, and on the west by the Road to Sandycroft and Links, in Burgh and Parish of DORNOCH, forming part of the Entailed Estate and Earldom of SUTHERLAND;—on Disp. and Settl., dated 20th Jun. 1898, and Codicil thereto, both registered in Books of Council and Session 20th Feb. 1908, by Hector Munro, Crofter, Hilton, Embo, sometime designed Tenant at Embo; and other Write; with Warrant of Bagistration thereon on behalf other Writs; with Warrant of Registration thereon, on behalf of said Isabella Rose or Munro. Presented by Don. Stewart, Register of Sasines.

Lib. 38. 158.

(No. 1) Mar. 9. 1908. 10 - 11Disch. by THE STANDARD PROPERTY INVESTMENT COMPANY, LIMITED, Edinburgh,-disburdening of Bond (dated 7th, and recorded in this Register 8th Jul. 1902) for £75, by James Sutherland "Davie," Fisherman, sometime residing in Golspie, now in Portsoy, -579 square Yards of ground, with Buildings thereon in Villege of GOUSPIE ground, with Buildings thereon, in Village of GOLSPIE [bounded on the front or south east by the line of a proposed new Street], being part of the Earldom and Estate of SUTHERLAND, in Parish of Golspie. Dated Mar. 5, 1908; with Warrant of Registration thereon, on behalf of said James Sutherland "Davie." Presented by Don. Stewart, Register of Sasines. Lib. 38. 160.

D M H

OC

tł  $\mathbf{g}_1$ 

ъc

โล

tł

b

al

P

R

b

N

8

of

Pı

L

1908.

(No. 1) Feb. 28. 1908. 10-11. 11 Disch. by THE STANDARD PROPERTY INVESTMENT COMPANY, LIMITED, Edinburgh,-disburdening of Bond (dated 2nd, and recorded in this Register 5th Nov. 1896) for £120, by Hector John Mackenzie residing at Glendarroch, Badidarroch, Lochinver,-the subjects and others at LOCH-INVER, described in said Bond [wherein are described 120 square Yards of ground, with Buildings thereon, on the north west side of the Public Road passing through the Village of Lochinver, being part of the Earldom and Estate of SUTHER-LAND, in Parish of Assynt]. Dated Jan. 3, 1908; with Warrant of Registration thereon, on behalf of said Hector John Mackenzie. Presented by Don. Stewart, Register of Sasines. Lib. 38. 153.

(No. 2) Mar. 9, 1908. 17 10-11. Bond for £80, and Disp. in security, by JAMES SUTHER-LAND "DAVIE," Fisherman, sometime residing in Golspie

#### 1908.

10-11. ng at Glenk Mackenzie, ground, with Public Road being part of in Parish of Registration d by Don.

. 38, 154,

10—11. -To Donald of ground, at ath west by ng formerly yart. Dated thereon, on rt, Register . 38. 155.

10—11. —To Alfred punty Bank, subjects in b. 24, 1908; alf of said Sasines. 38. 156.

10-11. RO, wife of e (dated 7th, Sasines for e Granville nd Earl of ing ground, Dornoch to aded on the the Road to DORNOCH, Earldom of 20th Jun. ts of Council tro, Crofter, Embo; and on, on behalf on. Stewart,

. **3**8. 158.

10-11. ESTMENT ng of Bond al. 1902) for n, sometime re Yards of GOLSPIE f a proposed Estate of Iar. 5, 1908; half of said on. Stewart, ). 38. 160.

#### 1908.

now in Portsoy—To Jeannie Thomson or Christie, widow, residing at the Neuk, Glassaugh, Parish of Fordyce,—of 579 square Yards of ground, with Buildings thereon, in Village of GOLSPIE, bounded on the front or south east by the line of a proposed new Street, being part of the Earldom and Estate of SUTHERLAND, in Parish of Golspie. Dated Mar. 3, 1908; with Warrant of Registration thereon, on behalf of said Grantee. Presented by Don. Stewart, Register of Sasines. Lib. 38. 161.

18 (No. 1) Mar. 13. 1908. 10-11. Bond by DONALD MACRAE, Teacher, Badcall, Inchard by Lairg—To Elizabeth Gardiner M°Ewen residing in Aberuthven, for £100, and To Jane M°Ewen, also residing there, for £100, and Disp. in security,—of 1204 square Yards of ground, at BADCALL, INCHARD, bounded on the south by the Public Road from Kinlochbervie to Rhiconich, being part of the Estate and COUNTRY of REAY, in Parish of Eddrachilles. Dated Mar. 4, 1908; with Warrant of Registration thereon, on behalf of said Grantees. Presented by Don. Stewart, Register of Sasines. Lib. 38, 163.

19 (No. 1) Mar. 17. 1908. 3-4. Disp. by the CALEDONIAN BANKING COMPANY, LIMITED, and the Liquidator thereof—To the Governor and Company of the Bank of Scotland,—of 227 square Yards of ground, bounded on the west by BRIDGE STREET, on the east by WALLACE STREET and on the south by CASTLE STREET, being part of the Earldom and Estate of SUTHER-LAND, in Burgh and Parish of DORNOCH. Dated Mar. 13, 1908; with Warrant of Registration thereon, on behalf of said Governor and Company of the Bank of Scotland. Presented by John Fraser, Writer, Edinburgh.

Lib. 38. 166.

20 (No. 2) Mar. 17. 1908. 3-4. Assig. by the CALEDONIAN BANKING COMPANY, LIMITED, and the Liquidator thereof—To the Governor and Company of the Bank of Scotland,—of, to the extent of £234, 10s. 8d. remaining due, Bond (dated 20th Aug., and recorded in this Register 12th Sept. 1902) for £250, by Alexander Grant, Butcher, Dornoch, to Trustees of the North of Scotland Heritable Investment Company,—and also the subjects in the immediately preceding Minute, with Buildings thereon. Dated Mar. 13, 1908; with Warrant of Registration thereon, on behalf of said Governor and Company of the Bank of Scotland. Presented by John Fraser, Writer, Edinburgh.

Lib. 38. 168.

21 (No. 1) Mar. 23. 1908. 10-11. Disp. by GEORGE FREDERICK BRAGGINS, Timber Merchant, Banbury, County of Oxford—To Edmund James Hall residing at Clayquhat, Blairgowrie,—of the following contiguous subjects, with Dwelling House, Cottage, &c. thereon, in Village of LOCHINVER, viz., (I.) ½ Acre of ground on the east side of the Public Road from Lochinver to Culag and opposite the Church, (II.) 2350 square Yards of land, bounded on the west by the Public Road leading from the Village to Culag, and (III.) 300 square Yards of ground, being all parts of the Earldom and Estate of SUTHERLAND, in Parish of Assynt. Dated Mar. 14, 1908; with Warrant of Registration thereon, on behalf of said Grantee. Presented by Don. Stewart, Register of Sasines. Lib. 38. 170. residing at Mosshill, Brora, widow of William Murray, Mason there (otherwise designed Mason, Clyne, Brora), in liferent, and JANE MURRAY and ANDRINA MURRAY residing at Mosshill aforesaid, daughters of said William Murray, equally, in fee,—of 1366 square Yards of ground at MOSSHILL, BRORA, bounded on the west by the Road to CLYNE-LISH QUARRY and on the north by the Road to the Poorhouses, being part of the Earldom and Estate of SUTHER-LAND, in Parish of Clyne;—on Settlement, dated 5th Aug. 1907, by said William Murray; and another Writ; with Warrant of Registration thereon, on behalf of said Williamina Mackay or Murray, Jane Murray and Andrina Murray. Presented by Don. Stewart, Register of Sasines.

Lib. 38. 173,

23 (No. 2) Mar. 26. 1908. 2-3. Disp. by the CALEDONIAN BANKING COMPANY, LIMITED, and the Liquidator thereof, with consent of Charles Henry Urquhart, Bank Agent, Dornoch—To the Governor and Company of the Bank of Scotland,—of 1465 square Yards of land, in Burgh of DORNOCH, bounded on the front or north by the Public Road from Dornoch to Meikle Ferry, being part of the Earldom and Estate of SUTHER-LAND, in Parish of Dornoch. Dated Mar. 19 and 20, 1908; with Warrant of Registration thereon, on behalf of said Governor and Company of the Bank of Scotland. Presented by Ernest G. Reekie, Writer, Edinburgh.

Lib. 38. 175.

24 (No. 1) Mar. 28. 1908. 11-12. Bond for £925, and Disp. in security, by WILLIAM LLEWELLYN HACON of Oversteps, Dornoch—To said William Llewellyn Hacon and Harold Edward Hacon of Worton Grove, Steeple Aston, County of Oxford, Ernest Hoel Hacon of Hayne Corfe near Taunton, County of Somerset, and James Leslie Sweet of 2 Bedford Row, County of London, and the survivors or survivor,—of 2 Pieces of ground, with Buildings thereon, at DORNOCH, viz., (I.) 2½ Acres, bounded on the south east by a proposed new Road, and (II.) 2610 square Yards, bounded on the south east by a new Road [being parts of the Earldom and Estate of SUTHER-LAND, in Parish of Dornoch]. Dated Mar. 25, 1908; with Warrant of Registration thereon, on behalf of said Grantees. Presented by Charles P. Dow, Writer, Edinburgh.

Lib. 38. 177.

25 (No. 1) Apr. 15. 1908. 10-11. Feu Ch. by CROMARTIE, DUKE AND EARL OF SUTHER-LAND, K.G.—To John Mackay, Merchant, Brora,—of 1265 square Yards of ground, at EAST BRORA, bounded on the east by the Public Road from Brora to Helmsdale, being part of the Earldom and Estate of SUTHERLAND, in Parish of Clyne,—reserving Minerals. Dated Apr. 7, 1908; with Warrant of Registration thereon, on behalf of said Grantee. Presented by Don. Stewart, Register of Sasines.

<sup>2</sup> Lib, 38, 181.

26 (No. 1) Apr. 20. 1908. 10-11. Feu Ch. by CROMARTIE, DUKE AND EARL OF SUTHER-LAND—To Donald James Ross, Golf Professioual, formerly of Dornoch, now of Moore Country Golf Club, Pine Hurst, North Carolina, United States of America, sometime designed Carpenter, Dornoch,—of the following subjects, being the subjects let by George Granville William Sutherland Leveson Gower, Duke and Earl of Sutherland, to John Munro, Lotter, Embo, by Lease, dated 27th Aug. and 6th Sept., and recorded in this Register 20th Dec. 1869, which Lease said Donald James Ross claims right to, and has renounced as from Whitsunday 1908, viz., 292 square Yards of ground, in Burgh of DORNOCH, bounded on the south west by ST. GILBERTS STREET, being part of the Entailed Earldom and Estate of SUTHERLAND, in Parish of Dornoch,—reserving Minerals. Dated Mar. 31, 1908; with Warrant of Registration thereon,

10-11. SUTHERin Golspie

#### 22 (No. 1) Mar. 26. 1908. 10-11. Not. Instrument, WILLIAMINA MACKAY or MURRAY

on behalf of said Grantee. Presented by A. Mowat, Register of Sasines. Lib. 38, 187.

27 (No. 1) Apr. 21. 1908. 10-11. Feu Ch. by CROMARTIE, DUKE AND EARL OF SUTHER-LAND-To Donald Grant, Weaver, Brora, and his wife Helen Mackenzie or Grant, and survivor,-of 1030 square Yards of ground, whereon a Dwelling House, &c. have been erected, in Village of BRORA, bounded on the west by the Public Road from Brora to Helmedale, being part of the Entailed Earldom and Estate of SUTHERLAND, in Parish of Clyne, -reserving Minerals. Dated Mar. 31, 1908; with Warrant of Registration thereon, on behalf of said Grantees. Presented by A. Mowat, Register of Sasines.

Lib. 38. 192,

SUTHERLAND.

(No. 1) Apr. 24. 1908. 2810 - 11Bond for £400 (besides £2 yearly for Premium of Insurance), and Disp. in security, by JOHN MACKAY, Merchant, Brora -To Kate Jean Cameron, Kirkton, Golspie,-of 1265 square Yards of ground, with Buildings thereon, at EAST BRORA, bounded on the east by the Public Road from Brora to Helmsdale, being part of the Earldom and Estate of SUTHER-LAND, in Parish of Clyne. Dated Apr. 18, 1908; containing Clause of Direction; with Warrant of Registration thereon, on behalf of said Grantee. Presented by A. Mowat, Register of Sasines.

Lib. 38. 197.

29 (No. 1) May 4. 1908. 10-11. Feu Ch. by CROMARTIE, DUKE AND EARL OF SUTHER-LAND-To Donald Gilchrist residing in Brora, and his wife Mary Mackay or Gilchrist, and survivor,-of 1067 square Yards of ground, in Village of BRORA, bounded on the south by the Public Road from Golspie to Helmsdale, being part of the Entailed Earldom and Estate of SUTHERLAND, in Parish of Clyne,-reserving Minerals. Dated Apr. 23, 1908: with Warrant of Registration thereon, on behalf of said Grantees. Presented by Don. Stewart, Register of Sasines.

Lib. 39. 3.

(No. 2) May 4. 1908. 30 10-11. Feu Ch. by CROMARTIE, DUKE AND EARL OF SUTHER-LAND, K.G.—To George Henderson, Carpenter, Bettyhill— of 1229 square Yards of ground, at BETTYHILL, bounded on the east by Public Road from Bettyhill towards the Free Church, being part of the Entailed Earldom and Estate of SUTHERLAND, in Parish of Farr,—reserving Minerals. Dated Apr. 23, 1908; with Warrant of Registration thereon, on behalf of said Grantee. Presented by Don. Stewart, Register of Sasines.

Lib. 39. 8.

31 (No. 1) May 5. 1908. 3-4. Feu Ch. by CROMARTIE, DUKE AND EARL OF SUTHER-LAND, K.G.-To Trustees for the United Free Church ngue,—of 3783 square Yards of ground, Т STRATH TONGUE, bounded on the south west partly by the Public Road leading to the United Free Church, being part of the Entailed Estate and Country of REAY, in Parish of Tongue,-reserving access to subjects to the north west of those disponed by a Roadway 15 Feet wide from said Public Road, and also reserving Minerals. Dated Mar. 27, 1908; with Warrant of Registration thereon, on behalf of said Grantees. Presented by G. D. Cowan, Writer, Edinburgh. Lib. 39. 14.

(Scotland) Act, 1905, empowered to allocate the Property therein referred to between the FREE CHURCH OF SCOT-LAND and the UNITED FREE CHURCH OF SCOTLAND, inter alia, transferring—To Trustees for the Kinlochbervie, United Free Church of Scotland Congregation, the following Property which was vested in or held by or for behoof of Kinlochbervie Free Church of Scotland Congregation, viz. :---(I.) 1 Acre  $27\frac{1}{2}$  poles of ground at KINLOCHBERVIE on the east side of LOCH BERVIE, and (II.) Piece of ground [25 square Yards], at the south or south east corner of the before mentioned Piece of ground, in Parish of Eddrachillis, being the subjects described in Feu Ch. to Trustees for the Free Church Congregation of Kinlochbervie, recorded in this Register 19th Dec. 1899 [see Minute No. 82, 19th Dec. 1899], with the Church and Manse or Dwelling House and Hall, &c. thereon. Dated Apr. 25, 1908; with Schedule annexed; with Warrant of Registration thereon, on behalf of said first mentioned Trustees. Presented by G. D. Cowan, Writer, Edinburgh.

Lib. 39, 21,

(No. 1) May 14. 1908. 11 - 12. Disch. by The STANDARD PROPERTY INVESTMENT COMPANY, LIMITED, Edinburgh,-disburdening of (1) Bond (dated 19th, and recorded in this Register 22nd Apr. 1889) for £400, and (2) Bond (dated and recorded in this Register 12th Jul. 1904) for £200, both by Thomas Mackenzie, sometime Merchant and Postmaster, Lochinver, who afterwards resided at 35 Scotland Street, Edinburgh, and Margaret Mackenzie residing at 22 London Street, Edinburgh, now his widow,-inter alia, 2420 square Yards of ground, to the north of the Road from Lochinver Bridge to Badi-darroch, at INVER [being part of the Earldom and Estate of SUTHERLAND], in Parish of Assynt. Dated May 9, 1908; with Warrant of Registration thereon, on behalf of said Margaret Mackenzie. Presented by John Cameron, Writer, Edinburgh.

Lib. 39. 28.

[The Writ in the immediately preceding Minute is engrossed at length in the 106th Book of the Division of this Register applicable to the County of Ross and Cromarty, commencing on folio 17 .]

34 (No. 1) May 15. 1908. 3-4. Assig. by CROMARTIE SUTHERLAND LEVESON GOWER, DUKE AND EARL OF SUTHERLAND, K.G.-To Mar. Con. Trustees of James Grant Suttie (alterwards Sir James Grant Suttie of Prestongrange and Balgonie, Bart.), now deceased, and Lady Susan Harriet Innes Ker (now Lady Susan Harriet Grant Suttie),-of, to the extent of £15,842, 17s. 6d., Bond (dated 20th, and recorded in this Register 31st Jan. 1906) for £72,659, 13s. 4d., by said Duke and Earl of Sutherland, as heir of entail in possession of the Earldom and Estate of Sutherland,-and also the EARLDOM and ESTATE of SUTHERLAND, in the Counties of Sutherland and Ross and Cromarty (formerly in the Counties of Sutherland and Ross), as described in Disp. and Deed of Entail by George Granville William Sutherland Leveson Gower, Duke and Earl of Sutherland, recorded in this Register (Counties of Sutherland and Ross) 5th Nov. 1878, and in which said lands and others are declared to be designed and

 $\mathbf{32}$ (No. 1) May 12, 1908. 3-4. Order of Allocation by Commissioners under The Churches known by said name (under exceptions). Dated Apr. 23, 1908; with Warrant of Registration thereon, on behalf of said Assignees. Presented by Thos. Leadbetter, Writer, Edinburgh. (See Ross AND CROMARTY.) Lib. 39. 28.

(No. 2) May 15. 1908. 3-4.35 Assig. by Trustees of the late GEORGE GRANVILLE WILLIAM SUTHERLAND LEVESON GOWER, DUKE AND EARL OF SUTHERLAND, K.G. - To Mar. Con. Trustees of James Grant Suttie (afterwards Sir James Grant Suttie of Prestongrange and Balgonie, Bart.), now deceased, and Lady Susan Harriet Innes Ker (now Lady Susan Harriet

#### 1908.

the Property )H OF SCOT-SCOTLAND, Kinlochbervie, the following for behoof of gation, viz. :---**IBERVIE** on ece of ground corner of the Eddrachillis, ustees for the corded in this th Dec. 1899], use and Hall, dule annexed ; sehalf of said Cowan, Writer,

Lib. 39. 21.

11-12. NVESTMENT ening of (1) tter 22nd Apr. corded in this Thomas Mac-Lochinver, who Edinburgh, and eet, Edinburgh, rds of ground, ridge to Badin and Estate of 1 May 9, 1908; behalf of said ameron, Writer,

Lib. 39. 28.

g Minute is encof the Division County of Ross 17]

LEVESON LAND, K.G. ttie (afterwards and Balgonie, riet Innes Ker , to the extent recorded in this l., by said Duke ossession of the the EARLDOM nties of Sutherhe Counties of . and Deed of erland Leveson in this Register v. 1878, and in be designed and Dated Apr. 23,

#### **19**08.

#### SUTHERLAND.

Grant Suttie),—of, to the extent of £4157, 2s. 6d., Bond (dated 14th and 23rd Feb., and recorded in this Register 1st Mar. 1895) for £70,841, 1s. 3d., by Cromartie Sutherland Leveson Gower, Duke and Earl of Sutherland, as heir of entail in possession of the Earldom and Estate of Sutherland, —and also the Earldom and Estate of SUTHERLAND, in the Counties of Sutherland and Ross and Cromarty (formerly in the Counties of Sutherland and Ross), as described in Disp. and Deed of Entail by said George Granville William Sutherland Leveson Gower, Duke and Earl of Sutherland, recorded in this Register (Counties of Sutherland and Ross) 5th Nov. 1878, and in which said lands and others are declared to be designed and known by said name (under exceptions). Dated Apr. 23 and 24, 1908; with Warrant of Registration thereon, on behalf of said Assignees. Presented by Thos. Leadbetter, Writer, Edinburgb. (See ROSS AND CROMARTY.)

Lib. 39. 36.

36 (No. 1) May 16. 1908. 10-11. Assig. by JANE MARION MUNRO of Castle Street, Dornoch-To Georgina Leslie M°Allan, Teacher, Public School, Dornoch,-of Bond (dated 29th, and recorded in this Register 30th May 1905) for £250, by Donald M°Lean, Builder, Dornoch,-and also  $407\frac{1}{2}$  square Yards of ground, with Dwelling Houses, &c. thereon, bounded on the south by DOG STREET or GILCHRIST SQUARE, DORNOCH, being part of 860 square Yards of ground, sometime part of the Estate of BALLOAN, in Parish of Dornoch,-under burden of access by a Roadway and Footpath. Dated May 14, 1908; with Warrant of Registration thereon, on behalf of said Assignee. Presented by Don. Stewart, Register of Sasines.

Lib. 39. 44.

(No. 1) May 20. 1908. 10-11. Not. Instrument, GEORGE GUNN, Glenaldie, Tain,-of (I.) the following subjects in which the late Williamina Henderson or Gunn, wife of John Gunn of Aldie, Tain, otherwise designed Royal Hotel, Tain (who survived Mary Gunn or Cuthbert), was infeft viz, Lot of ground, which in the Minute after referred to is declared to be in area 556 square Yards, fronting the OLD CAITHNESS ROAD, at the back of the Village of HELMSDALE, and bounded on the south and south west by said Road and on the west and north west partly by a Road leading from said Old Caithness Road, with Buildings thereon, all as delineated on Sketch on the margin of Feu Ch. to said Mary Gunn or Cuthbert, recorded in this Register 14th Jan. 1887, and to which Feu Ch. is annexed a Minute by Cromartie, Duke and Earl of Sutherland, recorded in this Register 17th Jan. 1902, and (II.) the following subjects in which said Williamina Henderson or Gunn (who survived said John Gunn) was infeft, viz., 870 square Yards of ground in East Heimsdale, bounded on the south or front by the Old Caithness Road, being all parts of the Earldom and Estate of SUTHERLAND, in Parish of Kildonan ;- on Extract Holograph Will (containing a Gen. Convey.), dated 15th Nov., and registered in Books of Council and Session 17th Dec. 1907, by said Williamina Henderson or Gunn; and other Writs; with Warrant of Registration thereon, on behalf of said George Gnun. Presented by Don. Stewart, Register of Sasines.

Lib. 39. 46.

2

Wilhelmina) Henderson or Gunn, widow of John Gunn, sometime of Aldie, Tain, thereafter of the Royal Hotel, Tain; and another Writ; with Warrant of Registration thereon, on behalf of said George Gunn. Presented by Don. Stewart, Register of Sasines.

Lib 39. 49.

39 (No. 1) Jun. 2. 1908. 2-3. Disp. by GODFREY DOUGLAS GILES, Artist, Douglas Lodge, Newmarket—To his wife Alice Evelyn Barclay or Giles residing there,—of a Lot of ground [2422 square Yards] at EAST BRORA [bounded on the south west by the Accommodation Road to Brora Golf Links and on the south enst by proposed Road], being part of the Earldom and Estate of SUTHERLAND, in Parish of Clyne, described in Feu Ch. to said Granter, recorded in this Register 17th Aug. 1903. Dated Jun. 1, 1908; with Warrant of Registration thereon, on behalf of said Grantee. Presented by Campbell McGregor, Writer, Edinburgh.

Lib. 39. 51.

40 (No. 1) Jun. 16. 1908. 2-3. Disp. by THE CALEDONIAN BANKING COMPANY, LIMITED, and the Liquidator thereof—To the Governor and Company of the Bank of Scotland,—of 1554 square Yards of ground, in Village of EMBO, bounded on the east partly by a Lane, being part of the Earldom and Estate of SUTHER-LAND, in Parish of Dornoch. Dated Jun. 9, 1908; with Warrant of Registration thereon, on behalf of said Governor and Company of the Bank of Scotland. Presented by William Geddes, Writer, Edinburgh.

Lib. 39. 52.

41 (No. 1) Jun. 24. 1908. 2-3. Extract Decr. of Sp. Serv. by Sheriff of Chancery-Of JOHN MUNRO MACKAY, pupil son of John Mackay residing at 25 Lutton Place, Edinburgh, as heir of his mother Catherine Munro or Mackay, spouse of said John Mackay,-in 935 square Yards of ground, bounded on the south by a proposed new Road, being part of the Earldom and Estate of SUTHER-LAND, in Burgh and Parish of DORNOCH. Dated 5th, and recorded in Chancery 8th May 1908; with Warrant of Registration thereon, on behalf of said John Munro Mackay. Presented by William Barnet, Writer, Edinburgh.

Lib. 39. 55.

42 (No. 1) Jul. 8. 1908. 1-2. Not. Instrument, Trustees of the late JOHN MURDOCH, who resided at the Edinburgh Hydropathic Establishment, Craiglockhart,-of Bond (dated 27th, and recorded in this Register 29th May 1899) for £10,000, by Cromartie Sutherland Leveson Gower. Duke and Earl of Sutherland, to said John Murdoch,-over the EARLDOM and ESTATE of SUTHERLAND, in Counties of Sutherland and Ross and Cromarty (formerly in Counties of Sutherland and Ross), described in Disp. and Deed of Entail by George Granville William Sutherland Leveson Gower, Duke and Earl of Sutherland, recorded in this Register 5th Nov. 1878, and in which said lands and others are declared to be designed and known by said name (under exceptions);-on Extract Deed of Assump. and Gen. Convey., dated 25th and 30th Mar and 26th May, and registered in Books of Council and Session 6th Jun. 1908; with Warrant of Registration thereon, on behalf of said Trustees. Presented by John W. More, Writer, Edinburgh. (See Ross and CROMARTY.) Lib. 39. 56.

on, on behalf of Ibetter, Writer,

Lib, 39. 28.

3-4. GRANVILLE OWER, DUKE ar. Con. Trustees es Grant Suttie v deceased, and Susan Harriet

(No. 2) May 20. 1908. 10 - 11. 38 Not. Instrument, GEORGE GUNN, Glenaldie, Tain,-of 2 contiguous Lots of ground in SHORE or HARBOUR STREET, HELMSDALE, viz., (I.) Lot of ground, bounded on the south by and extending 49 Feet 3 inches along Shore Street, on the west by and extending 140 Feet 7 inches along TRENTHAM STREET and on the north by and extending 49 Feet 6 inches along MOUND STREET, and (II.) Lot of ground, bounded on the south by and extending 50 Feet 5 inches along Shore Street, and on the north by and extending 49 Feet 6 inches along Mound Street, being both parts of the Earldom and Estate of SUTHERLAND, in Parish of Kildonan ;- on Extract Holograph Will (containing a Gen. Convey.), dated 15th Nov., and registered in Books of Council and Session 17th Dec. 1907, by Williamina (or

43 (No. 1) Jul. 14. 1908. 10-11. Not Instrument, Trustees of the deceased JAMES PATER-SON, Druggist and General Merchant, Helmsdale,-of 4000

61 (No. 1) Oct. 8. 1908. 10-11. Disp. by Trustees of the deceased JAMES PATERSON, Druggist and General Merchant, Helmsdale.—To John Forbes, retired Postman, Dunrobin Street, Helmsdale.—of the following 2 Pieces of ground, with Buildings thereon, in Village of HELMSDALE, viz., (I.) 1460 square Yards, bounded on the south west by the east end of DUNROBIN STREET and on the north east by the extension of SUTHERLAND STREET, and (II.) 2766 square Yards, bounded on the south west by the extension of Sutherland Street, being parts of the Earldom and Estate of SUTHERLAND, in Parish of Kildonan. Dated Sept. 26, 28 and 30, 1908; with Warrant of Registration thereon, on behalf of said Grautee. Presented by Don. Stewart, Register of Sasines.

Lib. 39. 128.

62 (No. 1) Oct. 10. 1908. 12-1. Disp. by Trustee of the deceased WILLIAM GRAY residing at Poles near Dornoch—To Christina Jane MeIntosh residing at Pitgrudy,—of a Tenement or House in Burgh of DORNOCH [bounded on the east by the Street or Vennel leading from north to south and at the south by a part of the Church Yard of Dornoch now forming the MAIN STREET, in Parish of Dornoch], being the subjects described in Disp. to said William Gray (therein designed Innkeeper, at Poles aforesaid), recorded in this Register 22nd Sept. 1908. Dated Sept. 29, 1908; with Warrant of Registration thereon, on behalf of said Christina Jane MeIntosh. Presented by Don. Stewart, Register of Sasines.

Lib. 39. 131.

63 (No. 1) Oct. 13. 1908. 10-11. Not. Instrument, Trustees of the deceased BARBARA ANNE MUNRO residing in Dornoch,—of Tenement and Yard now divided into two parts, on the east side of the Public Street of DORNOCH, and bounded on the north by the Churchyard and Street, on the east by the River or Burn and on the south by the new Road or Street leading to the River, in Parish of Dornoch;—on Extract Gen. Trust Disp. and Settl., dated 9th Jan. 1890, and registered in Books of Council and Session 7th May 1904, by said Barbara Anne Munro; Extract Deed of Assump. (containing a Gen. Convey.), dated 24th, and registered in Books of Council and Session 25th Sept. 1908; and another Writ; with Warrant of Registration thereon, on behalf of said Trustees. Presented by Don. Stewart, Register of Sasines.

Lib. 39. 132.

64 (No. 1) Oct. 14. 1908. 2-3. Disp. by Trustee under Trust Disp. by GUILD & COM-PANY, Brewers, Thornbush Brewery, Inverness, and JAMES LYON GUILD, Brewer there, as sole Partner of said Firm, and as an individual, with consent of and by (1) said James Lyon Guild, as an individual, or as a Partner of or Trustee of said Firm, (2) GEORGE MCLEOD TEWSLEY residing at 99 Garngadhill, Townhead, Glasgow, son and heir-at-law of the deceased George McLeod Tewsley, who resided at the Eagle Hotel, Dornoch, and (3) EDITH ISOBEL DOWEY or TEWSLEY, widow of said George McLeod Tewsley, and residing at the Eagle Hotel foresaid-To James Watson and Company, Limited, Dundee, - of 1 pro indiviso of (I.) Piece of ground whereon the EAGLE INN is erected, bounded on the south by and extending 45 Feet along CASTLE STREET, and on the east by and extending 28 Feet 6 inches along a Roadway, and Lot of ground to the north of said Inn, and bounded on the east partly by a Roadway, and (II.) 888 square Yards of ground, bounded on the north by Castle Street and on the east by the Road to Lonemore Links, being parts of the Earldom and Estate of SUTHERLAND, in Burgh and Parish of DORNOCH. Dated Sept. 16, 17 and 25, 1908; with Warrant of Registration thereon, on behalf of said James Watson & Company, Limited, Presented by John B. Henderson, Writer, Edinburgh.

(No. 1) Oct. 15. 1908, 65 3-4. Not. Instrument, Trustees of the deceased JOHN BEST, Contractor, who resided at Warriston House, Edinburgh,-of Bond (dated 6th, and recorded in this Register 11th Nov. 1902) for £16,000, by Cromartie Sutherland Leveson Gower, Duke and Earl of Sutherland, K.G., heir of entail in possession of the Earldom and Estate of Sutherland,—over the EARL-DOM and ESTATE of SUTHERLAND, in the Counties of Sutherland and Ross and Cromarty (formerly in the Counties of Sutherland and Ross), as described in Disp. and Deed of Entail by George Granville William Sutherland Leveson Gower, Duke and Earl of Sutherland, K.G., recorded in this Register 5th Nov. 1878, and in which said lands and others are declared to be designed and known by said name of the Earldom and Estate of Sutherland (under exceptions);-on Extract Gen. Trust Disp. and Settl., dated 9th Nov. 1907, and registered in Books of Council and Session 4th Jul. 1908, by said John Best; with Warrant of Registration thereon, on behalf of said Trustees. Presented by J. A. Watson, Writer, Edinburgh. (See Ross AND CROMARTY.)

Lab. 39, 138.

tS

N

1

0

(

(No. 2) Oct. 15. 1908. 3-4. 66 Not. Instrument, Trustees of the deceased JOHN BEST, Contractor, who resided at Warriston House, Edinburgh,-of, to extent of £10,000, Bond (dated 1st, and recorded in this Register 16th May 1896) for £18,000, by Cromartie Sutherland Leveson Gower, Duke and Earl of Sutherland, heir of entail in possession of the Earldom and Estate of Sutherland, to Trustees of James Stewart,-over the Earldom and Estate of SUTHERLAND, in the Counties of Sutherland and Ross and Cromarty (formerly in the Counties of Sutherland and Ross), as described in Disp. and Deed of Entail by George Granville William Sutherland Leveson Gower, Duke and Earl of Sutherland, K.G., recorded in this Register 5th Nov. 1878, and in which said lands and others are declared to be designed and known by said name of the Earldom and Estate of Sutherland (under exceptions);—on Extract Gen. Trust Disp. and Settl., dated 9th Nov. 1907, and registered in Books of Council and Session 4th Jul. 1908, by said John Best; with Warrant of Registration thereon, on behalf of said Trustees. Presented by J. A. Watson, Writer, Edinburgh. (See Ross and CROMARTY.)

Lib. 39. 145.

67 (No. 1) Oct. 17. 1908. 10—11. Feu Ch. by CROMARTIE, DUKE AND EARL OF SUTHER-LAND, K.G.—To Lachlan Gordon, Labourer, Golspie,—of 417  $_{10}$  Yards of ground, on which a Dwelling House, &c. have been erected, in Village of GOLSPIE, bounded on the south east by the MAIN STREET of said Village, heing part of the Entailed Earldom and Estate of SUTHERLAND, in Parish of Golspie,—reserving Minerals. Dated Oct. 7, 1908; with Warrant of Registration thereon, on behalf of said Grantee. Presented by Don. Stewart, Register of Sasines.

Lib, 39. 155.

68 (No. 2) Oct. 17. 1908. 10-11. Disp. by LACHLAN GORDON, Labourer, Golspie-To Archibald Argo, Solicitor and County Clerk there,-of the subjects in the immediately preceding Minute. Dated Oct. 15, 1908; with Warrant of Registration thereon, on behalf of said Grantee. Presented by Don. Stewart, Register of Sasines.

**190**8.

Lib. 39. 161.

69 (No. 1) Oct. 24. 1908. 10-11. Disp. by Trustees of the deceased JAMES PATERSON, Druggist and General Merchant, Helmsdale—To his son William Paterson, Merchant, residing there,—of 4000 square feet of ground, with the Business Premises consisting of Shop, Store and others and Dwelling House, &c. thereon, bounded on the south by DUNROBIN STREET and on the east by

Lib. 39. 134.

LILLESHALL STREET, HELMSDALE, forming part of the Earldom and Estate of SUTHERLAND, in Parish of Kildonan. Dated Jul. 30 and 31, 1908; with Warrant of Registration thereon, on behalf of said Grantee. Presented by Don. Stewart, Register of Sasines.

Lib. 39. 162.

70 (No. 1) Oct. 26. 1908. 10-11. Bond for £250, and Disp. in security, by WILLIAM PATER-SON, Merchant, Helmsdale—To Agnes Ann Paterson or Couper, wife of Adam Couper, Fishcurer there,—of 4000 square Feet of ground, with Buildings thereon, bounded on the south by DUNROBIN STREET and on the east by LILLESHALL STREET, HELMSDALE, forming part of the Earldom and Estate of SUTHERLAND, in Parish of Kildonan. Dated Oct 21, 1908; with Warrant of Registration thereon, on behalf of said Grantee. Presented by Don. Stewart, Register of Sasines. Lib. 39. 165.

71 (No. 1) Nov. 5. 1908. 10-11. Extract Decr. of Sp. Serv. by Sheriff-Substitute of Ross and Cromarty and Sutherland—Of ALEXANDER MURRAY, Baker and General Merchant, Dornoch, as heir of his father Neil Murray, Baker there,—in 435 square Yards of ground, with Buildings thereon, bounded on the south or front by CASTLE STREET, DORNOCH, being part of the Earldom and Estate of SUTHERLAND, in Parish of Dornoch. Dated 13th, and recorded in Chaucery 22nd Oct. 1908; with Warrant of Registration thereon, on behalf of said Alexander Murray. Presented by Don. Stewart, Register of Sasines.

Lib. 39, 168,

72 (No. 1) Nov. 12. 1908. 11-12. Disp. by MARGARET MACKENZIE residing at 22 London Street, Edinburgh, widow of Thomas Mackenzie, sometime Merchant and Postmaster, Lochinver, with consent of Hector Mackay, Hotelkeeper, Buurannoch Hotel, Kiuloch-Rannoch, Perthshire—To Mary Forbes or Mackay, wife of said Hector Mackay,-of 2420 square Yards of ground, with Buildings thereon, at INVER to the north of the Road from Lochinver Bridge to Badidarroch, being part of the Earldom and Estate of SUTHERLAND, in Parish of Assynt. Dated Nov. 3 and 5, 1908; with Warraut of Registration thereon, on behalf of said Grantee. Presented by John Cameron, Solicitor, Edinburgh.

Lib. **39, 169.** 

(No. 2) Nov. 12. 1908. 11-12. Disch. and Deed of Restriction by THE STANDARD PROPERTY INVESTMENT COMPANY, LIMITED, having their registered Office in Edinburgh,-inter alia, disburdening of Bond (dated 18th Apr., and recorded in this Register 16th May 1901) for £400, by Thomas Mackenzie, formerly Merchant and Postmaster, Lochinver, afterwards residing at 35 Scotland Street, Edinburgh, and Margaret Mackenzie residing at 22 London Street, Edinburgh, now his widow,-Lot of ground to the north of the Road from Lochinver Bridge to Badidarroch, at INVER, in Parish of 78 Assynt, being the subjects described in Feu Ch. to said Margaret Mackenzie, recorded in this Register 3rd Jul. 1888. Dated Nov. 3, 1908; with Warrant of Registration thereon, on behalf of said Margaret Mackenzie. Presented by John Cameron, Solicitor, Edinburgh. Lib. 39. 172.

(No. 1) Nov. 16. 1908. 10-11. Disch. by Trustees of the late CHARLES MACLEAN Draper, Golspie,-disburdening of Bond (dated 5th, and recorded in this Register 8th Jul. 1907) for £250, by Thomas Gunu Bannerman, sometime Commercial Traveller, 35 Waverley Gardens, Glasgow, thereafter Merchant, Lairg, now residing in Glasgow,-Piece of land, with Shop, &c. thereon, bounded on south by and extending 45 Feet along Public Road from Lairg to Shinness, being part of the subjects, No. 4 on Plan, described in Disp. to George Macdonald, recorded in this Register 11th Jan. 1896, in TOWNSHIP of LOWER LAIRG and Parish of Lairg,-under reservation of a right of access over said subjects to and from Shin House by Road or Passage along the east and north of the Buildings referred to. Dated Nov. 11, 1908; with Warrant of Registration thereon, on behalf of said Thomas Gunn Bannerman. Presented by Don. Stewart, Register of Sasines.

Lib. 39. 173.

75 (No. 2) Nov. 16. 1908. 10-11. Disp. by THOMAS GUNN BANNERMAN, sometime Commercial Traveller, 35 Waverley Gardens, Glasgow, thereafter Merchant, Lairg, now residing in Glasgow, with consent of and by Trustee for his Creditors—To Joseph Gunn, Baker, Lairg,—of the subjects in the immediately preceding Minute. Dated Nov. 10, 1908; with Warrant of Registration thereon, on behalf of said Grantee. Presented by Don. Stewart, Register of Sasines.

Lib. 39. 175.

76 (No. 1) Nov. 21. 1908. 10-11. Disch. by Executors of WILLIAM ADAMSON, Retired Merchant, Westpark, Pulteneytown, Wick, — disburdening of Bond (dated 9th, and recorded in this Register 28th Dec. 1899) for £300, by Charles Mackay, Postmaster and Merchant, Talmine, Tongue, to said William Adamson, —1200 square Yards of ground, and subjects thereon, at TALMINE, bounded on the south or front by the new Road to Talmine Harbour, being the Lot of ground described in Feu Ch. to said Charles Mackay, recorded in this Register 11th Nov. 1898. Dated Nov. 14 and 16, 1908; with Warrant of Registration thereon, on behalf of said Charles Mackay. Presented by Don. Stewart, Register of Sasines.

Lib. 39. 177.

77 (No. 1) Nov. 23. 1908. 10-11. Feu Ch. by CROMARTIE, DUKE AND EARL OF SUTHER-LAND, K.G.—To Andrew Ross, Hotelkeeper, Brora,—of 1555 square Yards of ground, bounded on the north east by GOWER STREET, BRORA, being part of the Entailed Earldom and Estate of SUTHERLAND, in Parish of Clyne, —reserving Minerals. Dated Oct. 7, 1908; with Warrant of Registration thereon, on behalf of said Grantee. Presented by Don. Stewart, Register of Sasines. Lib. 39. 179.

1908.

bwer, ssion LRLes of nties ed of teson this thers f the

08.

EST,

"—of

Nov.

-on

1907,

1908,

reon,

itson,

38.

⊾4. EST, -of, this therir of land, state Ross and orge and Nov. o be state rust d in

rgh. 45.

John

said

— of puth t of , in 08; said

ER-

55.

-To

 $\mathbf{the}$ 

)ct.

f of

əf

51.

١Ň,

on

are

o**p** 

led by [The Writ in the immediately preceding Minute is engrossed at length in the 4999th Book of the Division of this Register applicable to the County of Ediuburgh, commencing on folio 83.] Assig. by Trustees of the deceased JOHN MCANDREW, sometime District Superintendent of Police, Amritzur, Punjaub, India, afterwards residing at Inverness—To Catherine Jane Herkis Mackie Cameron, Kirkton, Golspie,—of Bond (dated 20th, and recorded in this Register 23rd Apr. 1889) for £200, by the deceased Alexander Cameron, Flesher and Farmer, Drummuie, Golspie, to Trustees for Frederick Lewis Vernon Jenkins,—and also 674 square Yards of ground, with Buildings thereon, bounded on the south east by the Public Road from Golspie to the Little Ferry, being part of the Earldom and Estate of SUTHERLAND, in Parish of Golspie. Dated Nov. 17, 1908; with Warrant of Registration thereon, on behalf of said Assignee. Presented by Don. Stewart, Register of Sasines. Lib. 39, 185.

3

79 (No. 1) Nov. 24. 1908. 10-11. Feu Ch. by CROMARTIE, DUKE AND EARL OF SUTHER-LAND, K.G .- To Trustees for the United Free Church Congregation of Dornoch,—of 1525 square Yards of ground, in Royal Burgh of DORNOCH, bounded on the north and north east by the Public Road from Evelix to Dornoch and on the south east by the Road from the Meikle Ferry to Dornoch, being part of the Entailed Earldom and Estate of SUTHER-LAND,-reserving Minerals. Dated Aug. 31, 1908; with Warrant of Registration thereon, on behalf of said Grantees. Presented by Don. Stewart, Register of Sasines.

Lib. 39. 189.

(No. 1) Nov. 30. 1908. 80 10-11. Disch. by GEORGIANA AMY COX or MURRAY, widow, residing at The Beeches, 5 Queen Street, Nairn,-disburdening of Bond (dated 22nd and 24th, and recorded in this Register 25th Jul. 1901) for £250, by Trustees for the Young Mens Christian Association, Golspie,-519 square Yards of ground, in Village of GOLSPIE, bounded on the front or south east by the Village Street, being part of the Earldom and Estate of SUTHERLAND, in Parish of Golspie. Dated Nov. 6, 1908; with Warrant of Registration thereon, on behalf of Trustees for said Association. Presented by Don, Stewart, Register of Sasines.

Lib. 39, 196.

(No. 1) Dec. 1. 1908. 81 3 - 4Feu Ch. by CROMARTIE, DUKE AND EARL OF SUTHER-LAND, K.G.—To Trustees for the United Free Church Congregation of Halladale,—of 2420 square Yards of ground at CRAIGTON, bounded on the west or south west by the County Road from Melvich to Forsinard, being part of the Entailed Earldom and Estate of SUTHERLAND, in Parish of Farr,-reserving Minerals. Dated Jun. 15, 1908; with Warrant of Registration thereon, on behalf of said Grantees. Presented by Alex. R. Findlater, Writer, Edinburgh.

Lib. 40. 3.

82 (No. 2) Dec. 1. 1908. 3-4. Feu Ch. by CROMARTIE, DUKE AND EARL OF SUTHER-LAND, K.G.-To Trustees for the United Free Church Congregation of Scourie,-of (I.) 1446 square Yards of ground at SCOURIEMORE, bounded on the north by the Teachers Park, with access from the Public Road from Badcall to Scourie, and (II.) 750 square Yards of ground, at Scouriemore, bounded on the east by said Public Road, being parts of the Entailed Estate and Country of REAY, in Parish of Eddrachilles, with right to Water by a Pipe from a Spring and to form a Reservoir at said Spring, and with right of Wayleave for a Sewage Pipe,-reserving Minerals. Dated Sept. 3, 1908; with Warrant of Registration thereon, on behalf of said Grantees. Presented by Alex. R. Findlater, Writer, Edinburgh.

Lib. 40. 10,

(No. 3) Dec. 1, 1908. 3-4Fgu Ch. by CROMARTIE, DUKE AND EARL OF SUTHER-LAND, K.G.-To Trustees for the United Free Church Congregation of Helmsdale,-of 4232 square Yards of ground, at HELMSDALE, bounded on the west by the Public Road from Golspie to Helmsdale and on the south west partly by a Road, being part of the Earldom and Estate of SUTHERLAND, in Parish, of Kildonan, with right of Wayleave for a Sewage Pipe from said ground to the River Helmsdale,-reserving Minerals. Dated Jul. 22, 1908; with Warrant of Registration thereon, on behalf of said Grantees. Presented by Alex. R. Findlater, Writer, Edinburgh.

LAND, K.G.—To Trustees for the Congregation at Brora of the Episcopal Church in Scotland,—of 675 square Yards of ground, at EAST BRORA, bounded on the north west by the Public Road from Golspie to Helmsdale, being part of the Entailed Earldom and Estate of SUTHERLAND, in Parish of Clyne,-reserving Minerals. Dated Jun. 20, 1908; with Warrant of Registration thereon, on behalf of said Grantees. Presented by Don. Stewart, Register of Sasines. Lib. 40. 27.

(No. 1) Dec. 8. 1908. 10 - 11. Disp. by GEORGE GUNN, Glenaldie, Tain-To George Gunn, Flesher, Helmsdale, of subjects, with Buildings thereon, at EAST HELMSDALE, bounded on the south by the OLD CAITHNESS ROAD and on the west and north west partly by a Road, being the whole subjects described in Not. Instrument in favor of said Granter, recorded in this Register 20th May 1908 [see Minute No. 37, 20th May 1908]. Dated Nov. 30, 1908; with Warrant of Registration thereon, on behalf of said Grantee. Presented by Don. Stewart, Register of Sasines.

Lib. 40. 34.

86 (No. 2) Dec. 8. 1908. 10-11. Bond for £325, and Disp. in security, by GEORGE GUNN, Flesher, Helmsdale-To George Gunn of Glenaldie, Tain,of the subjects in the immediately preceding Minute. Dated Nov. 27, 1908; with Warrant of Registration thereon, on behalf of said Grantee. Presented by Don. Stewart, Register of Sasines. Lib. 40, 36.

(No. 3) Dec. 8, 1908. 10 - 11.Disp. by WILLIAM GRANT, Merchant, Pittentrail, Rogart (formerly of Station House there)-To Robert Barclay Sangster, Farmer, Rovie, Rogart, and James David Cameron, Farmer, Kirkton, Golspie,—of 777 square Yards of ground, with Buildings thereon, at PITTENTRAIL, and to the north of the Public Road from Lairg to Golspie, forming part of the Earldom and Estate of SUTHERLAND, in Parish of Rogart. Dated Dec. 1, 1908; with Warrant of Registration thereon, on behalf of said Grantees. Presented by Don. Stewart, Register of Sasines. Lib. 40. 38

(No. 1) Dec. 9. 1908. 10-11. Disp. by ANNIE MACLEOD or SINCLAIR, with consent of and by her husband the Rev. JOHN SINCLAIR, Free Church Minister, Latheron, Caithness-To Alexander Mackenzie, Officer of Inland Revenue, residing at Craigard, Bonar Bridge,—of Piece of Building ground, with KYLE COTTAGE, &c. thereon, at BONAR BRIDGE, bounded on the south by the Little Burn, being part of the Estate and Barony of SKIBO and others, in Parish of Creich. Dated and ratified Nov. 21, 1908; with Warrant of Registration thereon, on behalf of said Grantee. Presented by Don. Stewart, Register of Sasines.

Lib 40. 40.

### 190

90

Feu LAN greg grou Publ Enta Paris with

Gran

91

Not. at B MA of, t this Mat Esta Soci and othe Ente 18th decla and May **2**5th Juli trati Exe burg

> 92 Bon MA Crai resid of I BON bein in P Regi by I

93 Feu HA resid Grai Joh

**190**8.

Lib. 40, 20,

(No. 1) Dec. 2. 1908. 10-11. 84 Feu Ch. by CROMARTIE, DUKE AND EARL OF SUTHER-

89 (No. 2) Dec. 9. 1908. 11 - 12. Feu Ch. by CROMARTIE, DUKE AND EARL OF SUTHER-LAND, K.G.-To Jessie Halliday Gibson and Agnes Mary Gibson, Ben Oran, Dornoch, and the survivor,-of 3633 square Yards of ground, bounded on the south east by a new Road and on the north west by a proposed new Road, being part of the Entailed EARLDOM and Estate of SUTHER-LAND, in Burgh and Parish of DORNOCH,-reserving Minerals. Dated Oct. 7, 1908; with Warrant of Registration thereon, on behalf of said Grantees. Presented by Vivian Mackie, Writer, Edinburgh. Lib. 40. 42.

90 (No. 1) Dec. 10. 1908. 3-4. Feu Ch. by CROMARTIE, DUKE AND EARL OF SUTHER-LAND, K.G.—To Trustees for the United Free Church Congregation of Strathy and Halladale,—of 177 square Yards of ground, at MELVICH, bounded on the south west by the Public Road from Tongue to Thurso, being part of the Entailed EARLDOM and Estate of SUTHERLAND, in Parish of Farr,—reserving Minerals. Dated Jun. 15, 1908; with Warrant of Registration thereon, on behalf of said Grantees. Presented by G. D. Cowan, Writer, Edinburgh.

Lib. 40. 49.

91 (No. 1) Dec. 12. 1908. 11 - 12. Not. Instrument, ELEÁNOR JULIAN GOVAN residing at Blalowan, Cupar, Executrix nominate duly confirmed of MARY CHARLOTTE GOVAN, sometime residing there,of, to the extent of £8250, Bond (dated 14th, and recorded in this Register 21st Sept. 1894) for £16,500, by Donald Matheson residing at 46 Harcourt Terrace, London, to the Estate Trustees of the Legal and General Life Assurance Society,-over, inter alia, the lands and Estate of ACHANY, and lands, Estate and Barony of GRUIDS, all with lands and others in County of Ross or Cromarty, described in Deed of Entail to said Donald Matheson, recorded in this Register 18th Feb. 1885, and in which said lands and others are declared to be designed and known by said names of Achany and Gruids;-on Extract Gen. Disp. and Settl., dated 30th May 1879, and registered in Books of Council and Session 25th Aug. 1908, by said Mary Charlotte Govan and Eleanor Julian Govan; and other Writs; with Warrant of Regis-tration thereon, on behalf of said Eleanor Julian Govan, as Executrix foresaid. Presented by A. Blake, Writer, Edinburgh. Lib. 40. 57.

> [The Writ in the immediately preceding Minute is engrossed at length in the 40th Book of the Division of this Register applicable to the County of Ross and Cromarty, commencing on folio 183 .]

92 (No 1) Dec. 17. 1908. 10-11 Bond for £300, and Disp. in security, by ALEXANDER MACKENZIE, Officer of Inland Revenue, residing at Craigard, Bonar Bridge-To David Boyd Bone, Engineer, residing at 28 Pollok Street, Southside, Glasgow, of Piece of Building ground, with Kyle Cottage, &c. thereon, at BONAR BRIDGE, bounded on the south by the Little Burn, being part of the Estate and Barony of SKIBO and others, in Parish of Creich. Dated Dec. 3, 1908; with Warrant of Registration thereon, on behalf of said Grantee. Presented by Don. Stewart, Register of Sasines. Idb. 40. 57.

93 (No. 1) Dec. 21. 1908. 10–11. Feu Ch. by Trustees of the deceased ROBERT THOMAS HAMILTON BRUCE, Merchant, Glasgow, who formerly resided at 2 Lennox Street, Edinburgh, and latterly at Grange, Dornoch, with consent of an assumed Trustee—To John Sutherland, Inspector of Poor, Dornoch,—of (I.)  $\frac{1}{12}$  Acre of ground, bounded on the south by land already feued to said Grantee, and (II.)  $\frac{1}{6}$  Acre of ground, bounded on the north by Knock-an-lout Road and on the south west by a Public Road from the Mound to Dornoch, forming parts of the Estate of BALLOAN, in Burgh and Parish of DORNOCH,—reserving Minerals. Dated Dec. 8 and 9, 1908; with Warrant of Registration thereon, on behalf of said Grantee. Presented by Don. Stewart, Register of Sasines.

Lib. 40.60

94 (No. 1) Dec. 28. 1908. 10-11. Feu Ch. by Trustees of the late ROBERT THOMAS HAMILTON BRUCE, Merchant, Glasgow, who resided formerly at 2 Lennox Street, Edinburgh, and latterly at Grange, Dornoch, with consent of an assumed Trustee-To Hector Munro Mackay, Solicitor, Town Clerk of Dornoch, and residing there,-of 1 Acre of ground, bounded on the north by KNOCK-AN-LOUT ROAD, being part of the Estate of BALLOAN, in Burgh and Parish of DORNOCH,--reserving Minerals. Dated Dec. 8 and 9, 1908; with Warrant of Registration thereon, on behalf of said Grantee. Presented by Don. Stewart, Register of Sasines.

Lib. 40. 66.

(No. 1) Dec. 29. 1908. 95 12 - 1Feu Ch. by Trustees of the deceased ROBERT THOMAS HAMILTÓN BRUCE, Merchant, Glasgow, who formerly resided at 2 Lennox Street, Edinburgh, and latterly at Grange, Dornoch, with consent of an assumed Trustee-To Trustees for the United Free Church Congregation of Dornoch,-of (I.) 1711 square Yards of ground, bounded on the south by KNOCK-AN-LOUT ROAD, and (II.) Strip of 780 square Yards of ground to the south of said first mentioned subjects, and bounded on the north by said Road and on the south by a Public Road from the Mound to Dornoch, being both parts of the Estate of BALLOAN, in Burgh and Parish of DORNOCH,-reserving Minerals. Dated Dec. 8 and 9, 1908; with Warrant of Registration thereon, on behalf of said Grantees. Presented by Don. Stewart, Register of Sasines.

Lib 40. 71.

96 (No. 1) Dec. 30. 1908. 10-11. Disp. by GEORGE GUNN, Glenaldie, Tain-To Donald Ross Fraser, Fishcurer, Helmsdale, -of 2 contiguous Lots of ground, with Buildings thereon, in SHORE or HARBOUR STREET, HELMSDALE, viz., (I.) Lot of ground, bounded on the south by and extending 49 Feet 3 inches along Shore Street, on the west by and extending 140 Feet 7 inches along TRENTHAM STREET and on the north by and extending 49 Feet 6 inches along MOUND STREET, and (II.) Lot of ground, bounded on the south by and extending 50 Feet 5 inches along Shore Street, and on the north by and extending 49 Feet 6 inches along Mound Street, being both part of the Earldom and Estate of Sutherland, in Parish of Kildonan. Dated Dec. 21, 1908; with Warrant of Registration thereon, on behalf of said Grantee. Presented by Don. Stewart, Register of Sasines.

#### Lib. 40. 80

EDINBURGH: PRINTED BY NEILL & COMPANY, LIMITED, FOR HIS MAJESTY'S STATIONERY OFFICE.

# REGISTER OF SASINES.

## INDEX OF PERSONS.

## SUTHERLAND.

## 1909.

EDDRACHILLIS ALLAN D Α С DORNOCH FREE CHURCH CONGRE-ALLAN-Ann, or Mackay, 26 GATION, 61 DOUGLAS-CAMERON-ANDERSON-Hugh, 12 Kate Jean, 103 William Wemyss, 57 DUNBAR-CAMPBELL\_ ARGO-John, Trustee of, 102 Archibald, 37 Williamina, or MacKay, 1 DURNESS FREE CHURCH CONGRE-CARNEGIE-ASSYNT-Free Church of, 93, 94, 95 GATION, 29 Andrew, 76, 77 Louise, or Whitfield, 76, 77 DURNESS UNITED FREE CHURCH CHISHOLM-CONGREGATION, 29 Catherine Jane, or Murray, 60

CHURCHES (SCOTLAND) ACT, 1905 Commissioners under (see under FREE CHURCH OF SCOTLAND and UNITED FREE CHURCH OF SCOTLAND, Commissioners

under The Churches (Scotland) Act, 1905) Β CLARKE- $\mathbf{E}$ Margaret, 50, 65 CLYNE-School Board of Parish of, 7, 43 United Free Church Congregation BANK OF SCOTLAND (see under of, 44 CLYNE FREE CHURCH CONGREGA-SCOTLAND) EDDRACHILLIS FREE CHURCH TION, BRORA, 51 CONGREGATION, 96 BARCLAY\_ COUPER-Alice Evelyn, or Giles, 42 Adam Mackay, 33 BELL--George, 33 George, 1 John Cormack, 33 John, 104 COUPER & COY.-BRORA-Clyne Free Church Congregation at, George, 33 COX-51BRUCE-Georgiana - Georgina Amy, or Murray, 38, 69, 70 George, 69 Robert Thomas Hamilton, Trustees CREICH FREE CHURCH CONGRE-GATION, 56 of, 8 BURD-CUNNINGHAM-John, 101 Peter, 18 1

	2 FARR	SUTHERLAND.	<b>MILLER</b> 1909.	1909
	·	HENDERSON		MONR Eu Ge Jes
		HILL— Robert Robertson, 41 HUNTER—		Ma Ma Ro
	${f F}$	Thomas Murray, 10, 42		MORA Ed
			$\mathbf{MAC} \ (\mathbf{see} \ \mathbf{M}^{c})$	Ge
	FARR Benefice of Parish of, 30 Heritors of Parish of, 30		M <sup>c</sup>	MUNR MURD Ja MURR
	Minister of Parish of, 30 United Free Church Congregation of, 28	I		Ca Ca
	FORBES Christina Margaret, 90		M°AULAY— Alfred Newton, 2, 64, 101	Ca Ge
	Isabella, 90 John, 89, 90 William, Trustee of, 104	INNES— Alexander, 20, 21	M°BETH— John Hugh, 20 M°DONALD—	Isa Ja
	FORSYTH Andrew, 99	INVERNESS INVESTMENT AND PERMANENT BUILDING SO-	Alexander, 110 M°INTOSH	
	Isabella, or Mackay, 99 FRASER— Christopher, 91	CIETY, 80	George, 21 Margaret, or Mackenzie, 63 M°KAY—	
	Constance Gertrude Leveson Gower, 91		Ann, or Allan, 26 Ann, or Wilson, 16	
	Dolina, 91 Elizabeth, 46 Emily Ann, 91		Donald, 14 Isabella, or Forsyth, 99 James, 110	
	Isabella, or Macleod, 24, 25 Katie, 91	J	John, 99 Margaret, 11	•
	Robert, 24 Robert James, 39, 46 William, 25		Robert, 80 Williamina, or Campbell, 1 MACKAY & YOUNG, 99	NATI
	FREE CHURCH OF SCOTLAND, 93, 94, 95, 96, 97		M°KENZIE Alexander, 104	NATI
	Commissioners under The Churches (Scotland) Act, 1905, 29, 51, 52, 53, 54, 55, 56, 61, 62, 67, 94, 95,	James, 40	Angus, 45 Donald, 114 John, 15, 71	NORT
	96, 97 FREE GARDENERS FRIENDLY	· Robert Ross, 68	Margaret, or Macintosh, 63 Murdoch Wemyss Grant, 71	NORI
	SOC1ETY— Highland Heath Lodge of Aberdeen District of Ancient, 105		M <sup>c</sup> LAREN— John, 92 M <sup>c</sup> LEAN—	
	District of Ancient, 100		Charles, Trustees of, 36, 69, 70 Donald, 5, 36, 37, 38, <b>3</b> 9, 79	
			McLEOD Colin, 49 Isabella, or Fraser, 24, 25	
		K	M <sup>o</sup> PHERSON- Alexander, 102	
	$\mathbf{G}$			
		KEITH-		ows
	GAIR-	Peter, 4 KENNEDY— George Rainy, 27		L
	Robert, 112 William, 112, 113	KILDONĂN FŘEE CHURCH CON- GREGATION, KINBRACE, 53		
	GILES Alice Evelyn, or Barclay, 42 Godfrey Douglas, 42	KINBRACE— Kildonan Free Church Congregation at, 53	M	
•	GOLSPIE School Board of, 59			
	GOVAN— Douglas Moncrieff, 57 Eleanor Julian, 57		MAIN— George, 109	• •
	Mary Charlotte, Executor of, 57 GRANT—		MARSTON Florence Mary, or Matheson, 75	DIDI
	Annie, or Souter, 9 John, 9 GUNN—	$\mathbf{L}$	MARTIN Donald, 76, 77 Euphemia, or Ross, 100	PIRI POL
	Davidina, or Little, 41		Martin, 76, 77, 100 MATHESON—	
		LAIDLAW-	Donald, 2, 57, 64, 75 Duncan, 34, 35 Florence Mary, or Marston, 75	
		Elizabeth, 11 LAIRG FREE CHURCH CONGREGA-	John Sandison, 98 MELDRUM—	
	Н	TION, 54 LEGAL AND GENERAL LIFE ASSUR- ANCE SOCIETY, 57	Charles Bayne, 57 MELNESS United Free Church Congregation	
		LITTLE Davidina, or Gunn, 41	of, 22 MENZIES—	
	" H "—	LOCKHART— Catherine, or Murray, 89 Catherine, or Murray, Trustees, of	Alan Lockhart, 57 MIDDLETON	2 5
	John Ross, 13 HELMSDALE FREE CHURCH CON-	Catherine, or Murray, Trustees of, 89,90 LONDON, CITY AND MIDLAND	MILLER— Hugh, 57	•
	GREGATION, 55	BANK, LIMITED, 71	Mary, or Scott, 90	

1909. MONRO

#### SUTHERLAND.

3

SUTHERLAND—continued MONRO-Euphemia Macdonald, 105 SutherlandCromartie Leveson Gower, Duke and Earl of, Trus-George, 105 Jean Marion, 8 tees for, 72, 73, 106, 107 Mary Ann, 105 Mary Ann, Trustees for, 105 George Granville William Suther-land Leveson Gower, Duke and Robert, 78, 105 Earl of, 26, 93, 94, 110, 111 George Granville William Suther-MORAY-R land Leveson Gower, Duke and Edmund Archibald Stuart, Earl of, Earl of, Trustees of, 86, 87, 116, Trustees of, 35 George Philip Stuart, Earl of, Trus-117tees of, 34 MUNRO (see MONRO) MURDOCH— REID-James Perry Buchanan, 63 James, 43 ROBINSON-MURRAY-Catherine, or Lockhart, 89 Marion, or Taylor, 66 ROGART-Catherine, or Lockhart, Trustees of, United Free Church Congregation of, 89,90 Т Catherine Jane, or Chisholm, 60 23, 74 ROGART FREE CHURCH CONGRE-Georgiana-Georgina Amy, or Cox, 38, 69, 70 GATION, 62, 74 ROSE-Isabella, or Sutherland, 60 James, Trustees of, 37 James Munro, 70 ROSEHALL-TALLACH----United Free Church Congregation Andrew, 26 of, 3 TAYLOR-ROSEHALL FREE CHURCH CON-GREGATION, 67 Frank, 48 Frank, Trustees of, 48, 66 ROSS Marion, or Robinson, 66 Alexander Hugh, 41 TONGUE-Andrew, 12, 17, 102 Angus, Trustees of, 47 Presbytery of, 30 TOWN AND COUNTY BANK, LIMITED N Charles Henry Augustus Frederick (see NORTH OF SCOTLAND AND TOWN AND COUNTY BANK, Lockhart, Sir, 3 Elsie, 81 LIMITED) TURNER-Euphemia, or Martin, 100 Joseph Harling, 5, 36, 37, 38, 39, 79 George, 5, 36, 37, 38, 39, 79 NATIONAL BANK OF SCOTLAND, Jemima, or Polson, 103 LIMITED, 34, 35 NORTH OF SCOTLAND HERITABLE John, 40, 47, 81 John, "H," 13 INVESTMENT COMPANY, William, 78, 81 LIMITED, 65, 98 ROYAL DORNOCH GOLF CLUB, 27, NORTH OF SCOTLAND AND TOWN 68 AND COUNTY BANK, LIMITED, 26, 31, 32, 45 U UNITED FREE CHURCH OF SCOT-LAND-Commissioners under The Churches 0  $\mathbf{S}$ (Scotland) Act, 1905, 29, 51, 52, 53, 54, 55, 56, 61, 62, 67, 94, 95, 96, 97 SCOTLAND-OWSTON-Loe Marguerite, or Serjeantson, 58 Bank of, 13, 47 SCOTT-Mary, or Miller, 90 SERJEANTSON-Loe Marguerite, or Owston, 58 W SHEPHERDS FRIENDLY SOCIETY-P City of Aberdeen District of Loyal Örder of Ancient, 109 SINCLAIR-Hugh, 111 WATSON-SOUTAR\_\_\_\_ Alexander, 6 Annie, or Grant, 9 Alice, or Wilson, 6 SOUTER (see SOUTAR)

PIRIE-Angus, 15 POLSON-Hugh, 103 Jemima, or Ross, 103 John Alexander, 16

George Granville Sutherland Leve-Louise, or Carnegie, 76, 77 son Gower, Marquess of, 86, 87, WILSON-116, 117Alice, or Watson, 6 George Granville Sutherland Leve-Ann, or Mackay, 16 David, 6 son Gower, Marquess of, Trustees for, 86, 87 James, 6 STOER FREE CHURCH CONGREGA-TION, 52 STRATHY AND HALLADALE FREE CHURCH CONGREGATION, 97 SUTHERLAND-Hector, 108 Isabella, or Murray, 60 John, 110 SUTHERLAND-Cromartie, Duke and Earl of, 7, 10, 14, 18, 22, 23, 28, 44, 49, 50, 58, 59, 91, 96, 108, 114, 115 Cromartie Sutherland Leveson Gower, Duke and Earl of, 30, 72, YOUNG-73, 82, 83, 84, 85, 86, 87, 88, 106, Charles, 99 107, 116, 117

STAFFORD-

John, 19

Y

WHITFIELD-

# REGISTER OF SASINES.

## INDEX OF PLACES.

## SUTHERLAND.

## 1909.

ABERSCROSS

Alschourmore, 84, 88

BRORA

A	Auchinchanter, 82, 88 Auchincloich, 82, 88 Auchincolas, 82, 88 Auchindavet, 82, 88 Auchindeans, 82, 88 Auchindrew, 82, 88 Auchindrew, 82, 88 Auchinduick, 82, 88 Auchintreasurer, 82, 88 Auchinteasurer, 82, 88 Auchlyne, 82, 88	Balblair, 82, 88 — Meikle, 82, 88 Balchraggan, 82, 88 Ballangwell, 82, 88 Balligill, 82, 88 Balloan, 8, 61, 82, 88 Balnagown, 3 Balnahyglash, 82, 88 Balnakale, 82, 88 Balnakale, 82, 88
	Auchmelvich, 82, 88	Balnakill, 84, 88 Balnamuliale 84, 88
	Auchmore, 82, 88 Auchnacarnan, 82, 88	Balnamulick, 84, 88 Balnivalensh, 82, 88
	Auchnacarnoch, 82, 88	Baloan (see Balloan)
Aberscross—	Auchnatoul, 82, 88	Balvraid, 82, 88
— Easter and Wester, 82, 88	Auchosnich, 82, 88	Bettyhill, 4
Achany, 34, 35, 57	Auchvaich, 82, 88	Bighouse, 82, 88
Achdaales, 82, 88	Auldabreck, 82, 88	Bishopfield, 82, 88
Acheilidh, 115	Auldieport—Auldiport, 82, 88	Bishops Moss, 82, 88
— Burn, 115	Auldimuln, 82, 88	Bishops Ward, 82, 88
Achladuick, 82, 88	Auldinnie, 84, 88	Blackstones, 82, 88
Achnacalzie, 82, 88	Auldneachie, 82, 88	Blairish, 82, 88
Achnagart, Easter, 82, 88	Aultan Roy, 82, 88	Bonar-Bonar Bridge, 63, 78, 81, 105,
Achondrigill, 82, 88	Aurngarrow, Water of, 82, 88	109, 112, 113
Achoristomnue, 82, 88	Ausdale, 82, 88	Borg, Little and Meikle, 82, 88
Achowcamscaig, 82, 88	Avelicks, 82, 88	Borgiemore, 82, 84, 88
Achowness, 82, 88	Avongarrone, Water of, Salmon Fishings	Borlie, 84, 88
Airdraw—Airdrow, 82, 88	on, 84, 88	Boroly, 84, 88
Alehouse Croft, 82, 88		Borrolie, 82, 88
Alimoil, 82, 88		Bowside, 82, 88 Breaklich 82, 88
Alschourbeg, 84, 88		Bracklich, 82, 88

Andneachie, 82, 88 Ardachy, 82, 88 Ardalles, 82, 88 Ardbeg, 82, 84, 88 Ardmore, 84, 88 Ardurness, 82, 84, 88 --- Salmon Fishings of, 82, 84, 88 Ardvair, 82, 88 Argyle Street, 80 Armadale, 82, 88 - Braulmiln of, 82, 88 Arnaboll, 82, 84, 88 Arnadaill, 82, 88 Assin-Assint, 82, 88 Assintbeg, 82, 88 Assynt, Church and Manse, &c. of the Parish of, 88 Astlairbeg, 82, 88 Astlairmore, 82, 88 Auchachinal, 82, 88 Auchgormeliet, 82, 88

Back Street, 26 Badanloch to Kinbrace Railway Station, Road from, 53 Baddandow, 82, 88 Baddinadamph, 82, 88 Baddinafaud, 82, 88 Baddy, 82, 88 Badenacrubaig, 82, 88 Badercowie, 82, 88 Baderlowie, 82, 88

В

Braerathy, 82, 88 Braymart, 82, 88 Bridge Yeard, 82, 88 Bronach, 82, 88 Brora-East, 42, 43, 44, 58 Lands of, 82, 88 Links of, 51 Lower, 108 North, 7 Roads and Streets with proper ----names (see under initial letters) Subjects in or about, 10, 31, 51 \_\_\_\_

1

Braegrudie, 82, 88

 $\mathbf{2}$ 

SUTHERLAND.

### 1909.

Inver B

Inveran, Inverbro Inverkir Invernav Invershi

- V

Ishumai Island S Islandgo

Kauldea Kealdal Keanloo Keanloo Keanloo Kearloc Kearvag Kenowi Kenysie Keoldal Kiegarn Kildon Kilfedd Kilfedd

Kilgarr Killical Kilmac Kilmal

Kiln C Kilnab Kilphe Kinbra Kings Kinica Kinloc Kinnie Kirkab Kirkbo Kirkto Kirrie Knock Knock Knock Knock Knock Knock Knock Kulze Kynal Kyndl

			Ę
Cainy, 82, 88 Caithness Road, Old, 98 Caldabacklie, 84, 88 Caldstroam, 84, 88 Caldstroam, 84, 88 Cambusavie, 82, 88 Cambusmore, 82, 88 Cambusmore, 82, 88 Canasby's (Rector or Dean of) Crofts, 82, 88 Captain's Park, 82, 88 Carnamannoch, 82, 88 Carnamannoch, 82, 88 Carnamannoch, 82, 88 Carnochy, 82, 88 Carnochy, 82, 88 Carrockmair, 82, 88 Carrockmair, 82, 88 Carrockmair, 82, 88 Castle Pronsie, 82, 88 Castle Street, 1, 104, 114 Cattach, 82, 88 Charterfield, 82, 88 Clashnore, 82, 88 Clashneshie, 82, 88 Clashneshie, 82, 88 Clashneshir, 82, 88 Cluchulagach, 82, 88 Cluchulagach, 82, 88	Dalnalaine, 82, 88 Dalnamain, 82, 88 Dalness, 82, 88 Dalred, 82, 88 Dalvait, 82, 88 Dalvait, 82, 88 Davochfyne, 82, 88 Delrit, 82, 88 Diriemore, Forest of, 82, 84, 88 Dispolly, 82, 88 Dog Street, 82, 88 Dornoch— — Littletown of, 9 — Loanmore—Lonemore of, 82, 88 — Miln of, 82, 88 — Palace of, 82, 88 — Palace of, 82, 88 — Palace of, 82, 88 — Roads and Streets with proper names (see under initial letters) — Subjects in or about, 20, 21, 27, 60, 61, 68, 82, 88 — Town and City of, 82, 88 Douchally, 82, 88 Douchally, 82, 88 Drumbeg, 52 Drumcleiff, 82, 88 Drumbeg, 52 Drumleiff, 82, 88 Drumpach, 82, 88 Drumswardalen, 82, 88 Durundevan, 82, 88	G Gairsaig, 82, 88 Galdwall, 82, 84, 88 Galdwell, 82, 88 Galdwell, 82, 88 Gallowhill, 82, 88 Garnrone, Water of, Salmon Fishings on, 84, 88 Gartymore, 50, 65 Garwald, 82, 88 Gavell, 84, 88 Gerrongarve, 84, 88 Glenlerach, 82, 88 Glenshin—Glenshinn, 82, 88 — Wood of, 82, 88 Golspie— — Roads and Streets with proper names (see under initial letters) — Subjects in or about, 32, 59 Golspietour, 82, 88 Gover Street, 12, 16, 17, 51 Granatche, 82, 88 Grube, Little and Meikle, 82, 88 Grube, Little and Meikle, 82, 88 Grudie, 82, 88 Grudie, 82, 88	
Clybrick, 82, 88 Clyne, 82, 88, 102 — Kirktown and Milntown of, 82, 88 Clyne Hill Grazings, 88 Clyne Old Public School, 102 Clynes, Manse and Crofts, Parsonage of, 82, 88 Clynleish, 82, 88 Coringill, 82, 88 Corkall, 82, 88 Coull, 82, 88 Craigie, 82, 88 Cranugacle, 84, 88 Crangillicle, 84, 88 Creechblair, 82, 88 Crockgrass, 82, 88 Crockgrass, 82, 88 Croft Calloch, 82, 88 Croft Culloch, 82, 88 Croft Loan, 82, 88 Croft Matdock, 82, 88 Croft Neil, 82, 88 Croftheil, 82, 88 Croftheil, 82, 88 Croftheil, 82, 88 Croftheil, 82, 88 Croftheil, 82, 88 Croftheil, 82, 88 Croftnacalloch, 82, 88 Cromald, 82, 88 Crora, Salmon Fishings of, 82, 88 Crossbell, 84, 88	E Eallutter, 82, 88 East—Easter (see under respective final or proper names) Easurick, 82, 88 Edderachilles, 84 Edderdawchoillis, 82, 88 Eddrachilles, 88 Edrachalda, 82, 88 Eliginara, 82, 88 Eliginara, 82, 88 Ellanchrona, Island of, 82, 88 Ellanchrona, Island of, 82, 88 Ellanreaich, 82, 88 Elphin, 82, 88 Embo, 13, 47, 82, 88 Ernoch, 82, 88 Ernoch, 82, 88 Evacharoy, 82, 88 Evacharoy, 82, 88	H Halladale, 82, 88 Hallowdale, Lower, 82, 88 Handa, Island of, 84, 88 Handchoirie, 84, 88 Handcolme, 84, 88 Handcolme, 84, 88 Handroyan, 84, 88 Handroyan, 84, 88 Handryer, 84, 88 Handryer, 84, 88 Harvieston, 11 Havesh, 84, 88 Helmsdale— — Harbour of, 88 — Lands of, 82, 88 — Roads and Streets with proper names (see under initial letters) — Subjects in or about, 36, 37, 38, 39, 46, 50, 55, 65 High Street— — Dornoch, 82, 88, 104	

Cubaig, 82, 88 Culacks, 82, 88 Culkein, 82, 88 Cullin, 82, 88 Cullin, 82, 88 Culrain Fishings, 82, 88

Croya, 82, 88

 $\mathbf{D}$ 

Dalchallum, 82, 88 Daldibagg, 82, 88 Dalkeapach, 84, 88 Dalmore, 82, 88

Farr, 30, 82, 88 Fenziedailles, 84, 88 Feulin, 45, 89, 90 Fillin, 82, 88 Finald, 82, 88 Forret, 84, 88 Forseis, 82, 88 Forsinain, 82, 88 Forsinaird, 82, 88 Fraskill, 84, 88 Fraskill, 84, 88 Fries, 82, 88

 $\mathbf{F}$ 

Embo, 47

Inchnadamph, 82, 88 Inver, 49

Ι

Lairg, Lairg, Langy Langv Laxfo

Leadb Loudi

#### **1909**. INVER

SUTHERLAND.

3

Lilleshall Street, 36, 37, 38, 39, 46, 69, Inver Baddidarroch - Inverbadidaroch, **9**8 82, 88 Linsetcroy, 82, 88 Inveran, 82, 88 Linsetmore, 82, 88 Inverbrora, 82, 88 Little (see under respective final or Inverkirkhag, 82, 88 proper names) Invernaver, 82, 88 Invershin-Invershinn, 76, 77, 82, 88, Loanaclack, 82, 88 Р Loanbaddinadamph, 82, 88 100Loane, 84, 88 - Water of, Salmon Fishing of, 82, Lochbainick, 82, 88 88 Ishumait, 82, 88 Lochbamich, 82, 88 Island Spurian, 82, 88 Lochinever (see Lochinver) Lochinver, 18, 45, 49, 71, 89, 90, 92, 95 Islandgoul, 82, 88 Pipers Garden, 82, 88 Lochnaver, 82, 88 Pitfuir, 82, 88 Lonemore, 82, 88 Pitfure, 23 Lower (see under respective final or Pitgrudie, 82, 88 proper names) Pittentrail, 15, 82, 88 Poole, 82, 88 Portnacoulter, Ferritoun of, 82, 88 Portskerra, 82, 88 Poulheargan, 82, 88 K Pronsie, 82, 88 - Nether, 82, 88 Pronsiecroy, 82, 88 Pronsienain, 82, 88 Provost Manson's House, 82, 88 Putenarb, 82, 88 Kauldeale, 82, 88 Μ Kealdale, 84, 88 Keanlochbeg, 82, 84, 88 Keanlochbervie, 84, 88 Keanlochmore, 82, 84, 88 Kearloch, 82, 88 Kearvag, 84, 88 Kenowie, 82, 88 Main Street (see High Street) Kenyside, 82, 88 Makell, Fishing of, 82, 88 Keoldale, 84, 88  $\mathbf{R}$ Malvaich, 82, 88 Kiegarry (see Kilgarry) Kildonan, 82, 88 Martins Croft, 82, 88 Meikle (see under respective final or - Strath of, 5, 36, 37, 38, 48, 66, 79 proper names) Meluess, 82, 84, 88 Kilfedder, 82, 88 Kilfedderbeg, 82, 88 Melvich, 111 Kilgarry, 82, 88 Rearquhar, 82, 88 Melvick, 82, 88 Reay, 22, 29, 72, 82, 84, 85, 86, 88, 96, 107, 110, 114, 115, 116 Killicallumkill—Killicalumkill, 82, 88 Menfantea, 82, 88 Kilmachalmacks, Salmon Fishings of, 82, Michaelwells, 82, 88 Rebigill (see Ribigill) Regoboil, 82, 88 88 Middle (see under respective final or Kilmallie, 82, 88 proper names) Milntown, 82, 88 Monadaill, 82, 88 Kiln Croft, 82, 88 Releyden, 84, 88 Kilnabraren, 82, 88 Rhianchait, 52 Kilpheder, 5, 36, 37, 38, 79 Rhianchaitel, 28 Moriness, 82, 88 Kinbrace, 11 Rhiandoggie, 62, 74 Morrich, 82, 88 Rhyne, 82, 88 Ribigill, 72, 82, 84, 88, 107 Kings Street, 82, 88 Mussal, 84, 88 Kinicauld, 82, 88 Kinloch, 82, 88 Riefinnach, 82, 88 Kinniesaide, 84, 88 Riencreich, 82, 88 Kirkaboll, 84, 88 Rientrade, 82, 88 Kirkboll, 82, 88 Rilony, 82, 88 Kirkton-Kirktown, 82, 88 Rispyne, 84, 88 Rogart, Little, 82, 88 Kirrienamain, 82, 88 Knock-An-Lout-Road, 8 Rogartmore, 82, 88 Knockan, 82, 88 Rosehall, 67 Knockarthur, 82, 88 Royiswall, 82, 88 Knockfyn, 82, 88 N Knockineach, 82, 88 Knockmeach, 82, 88 Knocknamoine, 82, 88 Kulzean, 82, 88 Kynald—Kynnald, 82, 88 Kyndbrash, 82, 88 Nedd, 82, 88 Nether (see under respective final or S proper names)

North (see under respective final or

0

names)

Oldinuie, 82, 88

Oldlanguart, 84, 88

proper names)

Lairg, 14, 19, 54 Lairg, Ferry of, 54 Langwall, 82, 88 Langwell, 82, 88 Laxford, Water of, Salmon Fishing of, 82,88 Leadbeg—Leadbegg, 82, 88 Leadie, 82, 88 Leadmore, 82, 88 Leattie, 82, 88 Letter Loyall, 82, 88 Letter Windie, 82, 88 Lettermore, 84, 88

 $\mathbf{L}$ 

St. Gilbert Street, 40, 99, 104, 114 Sanda, 82, 88 Sandgayes, 84, 88 Sandwatt, 82, 88 — Water of, 82, 88 Sandwood, 84, 88 Sandy Croft, 82, 88 Sangoemore, 29 Saxford-Saxfurd, 84, 88 Saygill, 82, 88 Sayne, 82, 88 Scoriebeg, 88 Scorlumy, 84, 88 Scourie, 96, 110 Scouriemore, 88 Scrabister-Scrabuster, 82, 84, 88 Old (see under respective final or proper Shear, 82, 88 Shellach, 82, 88 Shinn, Water of, Salmon Fishing of, 82, 88 Oykell, Kyle of, Salmon Fishing of, 82, 88

#### 4 SHORE STREET

SUTHERLAND.

#### WESTFIELD 1909.

Shore Street, 24, 25, 33 Siberscross, 82, 88 Skail, 82, 88 Sutherland—continued Trentham Street, 33 Kyle of, Salmon Fishings in, 82, Tribegs, 82, 88 Triemoir, 82, 88 88 Skelbo, 82, 88 — Easter and Middle, 82, 88 Roads and Streets with proper names (see under initial letters) Trontailbeg, 82, 88 Trontaills, 82, 88 Skelpick, 82, 88 Loth to Brora, Road from, 44 Trontailmore, 82, 88 Trumpack, 82, 88 Skelpick Farm, 30 Sutherland Street, 5, 36, 37, 38, 39, 46, Tubegs, 82, 88 Tuimore, 82, 88 Skerra, 84, 88 69 Swyisgill, 82, 88 Sydra, 82, 88 Skerray, 82, 88 Skibo, 56, 76, 77, 82, 88, 109, 112, Tyklyb, 82, 88 113 Syre, 82, 88 Wester, 82, 88 Sythera, 82, 88 Skibo Dowcot, 82, 88 Skibo Mains, 82, 88 Slamaness, 84, 88 Slaness, 82, 84, 88 Spurian Island, 82, 88 Sputtie, 82, 88 Stafford Street, 24, 25, 103 Station Road, 2, 64, 75, 101 U Stoer, 88  $\mathbf{T}$ Stoir, 82, 88 Strathbeg, 84, 88 Strathbrora, 82, 88 Strathhaladale-Strathhalladale, 82, 88 Ulbonny, 82, 88 Strathie-Strathy, 82, 88 Ullestie, 82, 88 - Salmon Fishing on Water of, 82, Tacklyne, 82, 88 Unlapoll-Unlapool, 82, 88 Talmine, 22 Terragavich—Terragavish, 82, 84, 88 88 Uppat, 82, 88 Strathmelness, 84, 88 Strathorsdaill, 82, 88 Terrorefullock, 82, 88 Strathsteven, 82, 88 Thoirsdale, 82, 88 Tigh-an-ab, 48, 66 Tongue, 82, 84, 88 Strathtongue, 84, 88 Strathy, 97 Tongue Road, 78, 81, 105 Torboll, Little and Meikle, 82, 88 Strathyhead, 82, 88 Stronchrubie-Stronechrubie, 82, 88 Strone, 82, 88 Torbreck, 82, 88 Sutherland, 4, 5, 7, 10, 11, 13, 14, 15, 18, 19, 20, 21, 23, 27, 28, 44, 49, 50, 52, 53, 58, 59, 70, 73, 82, 83, 87, 88, 91, 92, 93, 94, 95, 97, 106, 108, 111, 114, 115, 117 W Tore, 82, 88 Tornachinan, 82, 88 Torranascry, 82, 88 Torrantarrow, 84, 88 Torrisdale, 82, 84, 88 — Green of, 82, 88 Dornoch to Meikle Ferry, Road Well Street, 9 Toulheargan, 82, 88 from, 61 Wester (see under respective final or Golspie to Brora, Road from, 32 Toung, 82, 88 proper names) Townwer, 82, 88, Westfield, 82, 88 Kildonan, Road to, 36, 37, 38, 39

1 Disy ina Ale: squa boun and Dec. beha of S

> 2 Disp Alfr Yard the bein Pari Reg by 1

3 Feu AU gov gat on

bei



## REGISTER OF SASINES.

### SUTHERLAND:

## 1909.

1

1 (No. 1) Jan. 8. 1909. 10-11. Disp. by GEORGE BELL residing in Dornoch-To Williamina MacKay or Campbell, Postmistress, Dornoch, wife of Alexander Campbell, Commission Agent there, of 630 square Yards of ground, with Dwelling House, &c. thereon, bounded on the south by CASTLE STREET, DORNOCH, and on the east by Dornoch Burn, being part of the Earldom and Estate of SUTHERLAND, in Parish of Dornoch. Dated Dec. 21, 1908; with Warrant of Registration thereon, on behalf of said Grantee. Presented by Don. Stewart, Register of Sasines. Lib. 40. 82.

2 (No. 1) Jan. 12. 1909. 10—11. Disp. by DONALD MATHESON, Printer, Golspie—To Alfred Newton Macaulay, Solicitor there,—of 671 square Yards of ground, with Buildings thereon, in and bounded on the north east or front by the STATION ROAD, GOLSPIE, being part of the Earldom and Estate of SUTHERLAND, in Parish of Golspie. Dated Jan. 9, 1909; with Warrant of Registration thereon, on behalf of said Grantee. Presented by Don. Stewart, Register of Sasines. Lib. 40. 84.

3 (No. 1) Jan. 15. 1909. 12-1. Feu Ch. by Commissioner for Sir CHARLES HENRY AUGUSTUS FREDERICK LOCKHART ROSS of Balnagown, Bart.—To Trustees for the United Free Church Congregation of Rosehall,—of 2 Roods 17 poles 15<sup>3</sup>/<sub>4</sub> yards of ground, on the west side of the County Road from Lairg to Strathoykel, being part of the lands and Barony of BALNAGOWN, in Parish of Creich, with right to convey Water from the Sheep Farm of Invercassley and to construct a Sewage Tank, &c. Dated Dec. 24, 1908; with Warrant of Registration thereon, on behalf of said Grantees. Presented by W. Macmeikan, Writer, Edinburgh. Lib. 40. 86 1909; with Warrant of Registration thereon, on behalf of said Grantee. Presented by Don. Stewart, Register of Sasines.

Lib. 40. 92.

[The Writ in the immediately preceding Minute is engrossed at length in the 127th Book of the Division of this Register applicable to the County of Caithness, commencing on folio 115.]

5 (No. 1) Jan. 22. 1909. 10—11. Disp. by GEORGE ROSS, Hotelkeeper, Helmsdale—To Donald M<sup>c</sup>Lean, Factor, Golspie, and Joseph Harling Turner, Factor, Portland Estate Office, Kilmarnock,—of (I.) 854 square Yards of ground, bounded on the south west by DUN-ROBIN STREET and on the west by the Public Road to Kildonan; (II.) 1114 square Yards of ground, bounded on the south and south west partly by a Lane and partly by said Public Road and on the east and north east by said l'ublic Road; (III.) Piece of ground, bounded on the north by and extending 158 Feet 2 inches along Sutherland Street and on west by and extending 114 Feet along the Public Road from Helmsdale to Kildonan, being part of subjects [1960 square Yards of ground] described in Feu Ch. to said George Ross, recorded in this Register 26th Nov. 1888, all in Village of HELMSDALE; and (IV.) 2½ Acres of land, at Kilpheder, in the Strath of Kildonan, bounded on the south by said last mentioned Public Road, with access by a Private Road on west side, with Buildings on said whole subjects, being parts of the Earldom and Estate of SUTHERLAND, in Parish of Kildonan. Dated Dec. 19, 1908; with Warrant of Registration thereon, on behalf of said Grantees. Presented by Don. Stewart, Register of Sasines.

Lib. 40. 92.

4 (No. 1) Jan. 16. 1909. 12—1. Bond for £200, and Disp. in security, by GEORGE HENDER-SON, Carpenter, residing sometime at Blackpark, Halkirk, thereafter at Boston, United States of America, and presently at Bettyhill—To Peter Keith, Solicitor, Thurso,—of, inter alia, 1229 square Yards of ground, with Houses, &c. thereon, at BETTY-HILL, bounded on the east by the Public Road from Bettyhill towards the Free Church, being part of the Earldom and Estate of SUTHERLAND, in Parish of Farr. Dated Jan. 12, 6 (No. 1) Jan. 23. 1909. 10-11. Disch. by ALICE WILSON or WATSON, with consent of and by her husband ALEXANDER WATSON jun., Painter, Golspie,—disburdening of Bond (dated 21st, and recorded in this Register 25th Oct. 1902) for £143, by James Wilson and David Wilson, Bakers and Grocers, Golspie,—(I.) 280 square Yards of ground, bounded on the north west by the MAIN STREET of GOLSPIE and on the south west by a Public Lane from said Street to the Shore, and (II.) 596 square Yards of ground, bounded on the north west by said Street and on the south east by the Sea Shore, being parts of the Earldom and Estate of SUTHERLAND, in Parish of Golspie. Dated Jan. 20, 1909; with Warrant of Registration thereon, on behalf of said James Wilson and David Wilson. Presented by Don. Stewart, Register of Sasines. Lib. 40. 97.

7 (No. 1) Jan. 25. 1909. 10-11. Feu Ch. by CROMARTIE, DUKE AND EARL OF SUTHER-

LAND, K.G.-To The School Board of the Parish of Clyne,of 1200 square Yards of ground at NORTH BRORA, bounded on the east or front by the Public Road from Brora to Helmsdale, being part of the Entailed EARLDOM and ESTATE of SUTHERLAND, in Parish of Clyne,—reserving Minerals. Dated Oct. 7, 1908; with Warrant of Registration thereon, on behalf of said School Board. Presented by Don. Stewart, Register of Sasines. Lib. 40. 99

8 (No. 1) Feb. 5. 1909. 10-11. Feu Ch. by Trustees of the deceased ROBERT THOMAS HAMILTON BRUCE, Merchant, Glasgow, who formerly resided at 2 Lennox Street, Edinburgh, and latterly at Grange, Dornoch, with consent of an assumed Trustee—To Jean Marion Munro residing at Castle Street, Dornoch,—of (I.) 1266 square Yards of ground, bounded on the south by KNOCK-AN-LOUT-ROAD, and (II.) 933 square Yards of ground to the south of said first mentioned subjects, and bounded on the north by said Road and on the south by a Public Road from the Mound to Dornoch, being both parts of the Estate of BALLOAN, in Burgh and Parish of DORNOCH, -reserving Minerals. Dated Jan. 26 and 27, 1909; with Warrant of Registration thereon, on behalf of said Jean Marion Munro, Benoran, Dornoch. Presented by Don. Stewart, Register of Sasines.

Lib. 40. 105.

SUTHERLAND.

9 (No. 1) Feb. 8. 1909. 10-11. Disp. by JOHN GRANT jun., Butcher, Dornoch-To Annie Souter or Grant, wife of William Grant, Teacher, Dalhalvaig, Parish of Farr,-of Lot of land, with Buildings thereon, in LITTLETOWN of DORNOCH, bounded on the south by and extending 42 Feet along WELL STREET, being part of the Burgh Lands of Dornoch. Dated Jan. 18, 1909; with Warrant of Registration thereon, on behalf of said Grantee. Presented by Don. Stewart, Register of Sasines.

Lib. 40. 112.

10 (No. 2) Feb. 8. 1909. 10-11. Feu Ch. by CROMARTIE, DUKE AND EARL OF SUTHER-LAND, K.G .- To Thomas Murray Hunter, Woollen Manufacturer, Brora,-of 217 square Yards of ground, in Village of BRORA, bounded on the east by Property belonging to said Grantee, being part of the EARLDOM and ESTATE of SUTHERLAND, in Parish of Clyne,—reserving Minerals. Dated Jan. 15, 1909; with Warrant of Registration thereon, on behalf of said Grantee. Presented by Don. Stewart, Register of Sasines.

Lib. 40. 114.

11 (No. 1) Feb. 10. 1909. 10-11. Not. Instrument, MARGARET MACKAY, Bridge-end, Kinbrace,-of 7331 square Yards of ground, at HARVIESTON, KINBRACE, bounded on the south west by the Public Road from Kinbrace to Badanloch, being part of the Earldom and Estate of SUTHERLAND, in Parish of Kildonan;—on Will (containing a Gen. Convey.), dated 5th Jun. 1903, of Elizabeth Laidlaw residing at Harvieston, Kinbrace, therein described as of Bridge-end there; and another Writ; with Warrant of Registration thereon, on behalf of said Margaret Mackay. Presented by Don. Stewart, Register of Sasines.

1909.

EMBO, bounded on the east partly by a Lane, being part of the Earldom and Estate of SUTHERLAND, in Parish of Dornoch. Dated Feb. 20, 1909; with Warrant of Registration thereon, on behalf of said Grantee. Presented by Don. Stewart, Register of Sasines. Lib. 40. 124.

14 (No. 1) Feb. 26. 1909. 10-11. Feu Ch. by CROMARTIE, DUKE AND EARL OF SUTHER-LAND, K.G.-To Donald Mackay, Milinclarin, Lairg,-of 1090 square Yards of ground, in LAIRG VILLAGE, bounded on the south by the Public Road from Lairg to Rogart, being part of the Earldom and Estate of SUTHERLAND, in Parish of Lairg,-reserving Minerals. Dated Oct. 7, 1908; with Warrant of Registration thereon, on behalf of said Grantee. Presented by Don. Stewart, Register of Sasines.

Lib. 40. 126.

15 (No. 2) Feb. 26. 1909. 10-11. Bond for £464, 6s. 6d., and Disp. in security by JOHN MACKENZIE, Baker, Pittentrail, Rogart-To Angus Pirie, Birch Cottage, Rogart,—of 926 square Yards of ground, with Buildings thereon, at PITTENTRAIL, bounded on the north by the Public Road from Golspie to Lairg and on the east by the Public Road to Rogart Railway Station, being part of the Earldom and Estate of SUTHERLAND, in Parish of Rogart. Dated Feb. 24, 1909; with Warrant of Registration thereon, on behalf of said Grantee. Presented by Don. Stewart, Register of Sasines. Lib. 40, 131.

16 (No. 1) Mar. 3. 1909. 10-11. Disp. by JOHN ALEXANDER POLSON, General Merchant, Bonar Bridge—To Ann Mackay or Wilson, Baker, Brora, widow,—of 565 square Yards of ground, with Buildings thereon, bounded on the front or north by GOWER STREET, BRORA, and on the south and east by Roads, being part of the Earldom and Estate of SUTHERLAND, in Parish of Clyne. Dated Feb. 15, 1909; with Warrant of Registration thereon, on behalf of said Grantee. Presented by Don. Stewart, Register of Sasines. Lib. 40. 134

17 (No. 1) Mar. 11. 1909. 10-11. Disp. by ANDREW ROSS, Hotelkeeper, Brora-To John Munro Middleton, Solicitor, Inverness,-of 1555 square Yards of ground, with Buildings thereon, bounded on the north east by GOWER STREET, BRORA, being part of the Earldom and Estate of SUTHERLAND, in Parish of Clyne. Dated Mar. 5, 1909; with Warrant of Registration thereon, on behalf of said Grantee. Presented by Don. Stewart, Register of Sasines. Lib 40 135 Lib. 40. 135.

18 (No. 2) Mar. 11. 1909. 10-11. Feu Ch. by CROMARTIE, DUKE AND EARL OF SUTHER-LAND, K.G.-To Peter Burd, Teliapara, Itakhola Post Office, Assam, Bengal Railway, Sylhet, India,—of 1 Acre 3 roods 27 poles of ground at LOCHINVER, being part of the Entailed Earldom and Estate of SUTHERLAND, in Parish of Assynt, with right of access to said ground from Lochinver to Glencanisp Lodge Road,—reserving Minerals. Dated Jan. 15, 1909; with Warrant of Registration thereon, on behalf 1909.

Alma Ho -To Ale Yards of 1 of DORN from the and Estat Mar. 17, on behal Register (

21 Bond for INNES, Pitgrudy, ceding M Registrati by Don. S

> 22 Feu Ch. 1 LAND, K gregation TALMIN the Melno Country o Dated Oc on behalf Writer, E

23 Feu Ch. l LAND, F gregation FURE, b Rogart to SUTHER the Water lay Pipes and the g &c.,--rese rant of R sented by

> 24 Not. Inst ing in H there,extendin (II.) Lot 591 Feet occupied Street, I of the E Kildonar dated 26 of Suth Fraser; thereon, sented b

(No. 1) Feb. 23. 1909. 10-11. 12 Bond for £350, and Disp. in security, by ANDREW ROSS, Hotelkeeper, Brora—To Hugh Douglas, Farmer, Little Dal-cross, Croy,—of 1555 square Yards of ground, with Buildings thereon, bounded on the north east by GOWER STREET, BRORA, being part of the Earldom and Estate of SUTHER-LAND, in Parish of Clyne. Dated Feb. 9 1909; with Warrant of Registration thereon, on behalf of said Grantee. Presented by Don. Stewart, Register of Sasines. Lib. 40. 122.

(No. 1) Feb. 24. 1909. 10-11. 13 Disp. by THE GOVERNOR AND COMPANY OF THE BANK OF SCOTLAND-To John Ross "H," Fisherman, Embo Village, Dornoch,-of 1554 square Yards of ground, in Village of of said Grantee. Presented by Don. Stewart, Register of Sasines. Lib. 40. 137.

25 Disp. b Robert William immedia Dated on beh Register

(No. 1) Mar. 15. 1909. 10 - 11. 19 Bond for £50, and Disp. in security, by JOHN WATSON, retired Merchant and Postmaster, Lairg-To John Munro Middleton, Solicitor, Inverness, —of 500 square Yards of ground, with Buildings thereon, in Village of LAIRG, bounded on the north by the Public Road from Lairg to Rogart, and on the east partly by an Occupation Road to Builnatobernich, being part of the Earldom and Estate of SUTHERLAND, in Parish of Lairg. Dated Mar. 9, 1909; with Warrant of Registration thereon, on behalf of said Grantee. Presented by Don. Stewart, Register of Sasines. Lib. 40. 143.

(No. 1) Mar. 27. 1909. 10 - 11.  $\mathbf{20}$ Disp. by JOHN HUGH MACBETH residing sometime at

26 Assig. the Lie TALLA and rea Town a 25th O by Geo Duke a

Alma House, Newport, Fife, now at Duncraig, Wormit-on-Tay -To Alexander Innes, Painter, Dornoch, of 781 square Yards of ground, with Dwelling House, &c. thereon, in Burgh of DORNOCH, bounded on the north by the Public Road from the Meikle Ferry to Dornoch, being part of the Earldom and Estate of SUTHERLAND, in Parish of Dornoch. Dated Mar. 17, 1909; with Warrant of Registration thereon, on behalf of said Grantee. Presented by Don. Stewart, Register of Sasines. Lib. 40. 146.

21 (No. 2) Mar. 27. 1909. 10—11. Bond for £220, and Disp. in security, by ALEXANDER INNES, Painter, Dornoch—To George McIntosh, Farmer, Pitgrudy, Dornoch,—of the subjects in the immediately pre-ceding Minute. Dated Mar. 18, 1909; with Warrant of Registration thereon, on behalf of said Grantee. Presented by Don. Stewart, Register of Sasines. Lib. 40. 147.

22 (No. 1) Mar. 30. 1909 2-3. Feu Ch. by CROMARTIE, DUKE AND EARL OF SUTHER-LAND, K.G.-To Trustees for the United Free Church Congregation of Melness,—of 2423 square Yards of ground at TALMINE, bounded on the west by the County Road through the Melness District, being part of the Entailed Estate and Country of REAY, in Parish of Tongue,-reserving Minerals. Dated Oct. 7, 1908; with Warrant of Registration thereon, on behalf of said Grantees. Presented by William S. Ross, Writer, Edinburgh. Lib. 40. 150.

23 (No. 2) Mar. 30. 1909. 2—3. Feu Ch. by CROMARTIE, DUKE AND EARL OF SUTHER-LAND, K.G.—To Trustees for the United Free Church Congregation of Rogart,—of 2971 square Yards of ground at PIT-FURE, bounded on the south east by the Public Road from Rogart to Lairg, being part of the Earldom and Estate of SUTHERLAND, in Parish of Rogart, with right of use of the Water arising from a Spring on the Hillside and right to lay Pipes through the ground intervening between said Spring and the ground disponed, and with power to erect a Reservoir, &c., —reserving Minerals. Dated Jan. 4, 1909; with Warrant of Registration thereon, on behalf of said Grantees. Pre-sented by William S. Ross, Writer, Edinburgh. Lib. 40. 158.

24 (No. 1) Mar. 31. 1909. 10-11. Not. Instrument, ISABELLA MACLEOD or FRASER residing in Helmsdale, widow of Robert Fraser, retired Fishcurer, there,—of (I.) Lot of Building ground on the west side of and extending 58 Feet along STAFFORD STREET, HELMSDALE, (II.) Lot of Building ground on the east side of and extending 59½ Feet along said Street, and (III.) Lot of Building ground councid as a Council You hound on the south by Shore occupied as a Curing Yard, bounded on the south by Shore Street, Helmsdale, along which it extends 50 Feet, being part of the Earldom and Estate of SUTHERLAND, in Parish of Kildonan;—on Extract Settl. (containing a Gen. Convey.), dated 26th Jan. 1907, and registered in Sheriff Court Books of Sutherland at Dornoch 1st Mar. 1907, by said Robert Fraser; and another Writ; with Warrant of Registration thereon, on behalf of said Isabella Macleod or Fraser. Presented by Don. Stewart, Register of Sasines.

Lib. 40. 166.

2504 square Feet of building ground, bounded on the south by the Public Street and on the north by the Back Street, form-ing part of the Estate and Earldom of SUTHERLAND, in Royal Burgh and Parish of DORNOCH. Dated Mar. 24 and 29, 1909; with Warrant of Registration thereon, on behalf of said North of Scotland and Town and County Bank (Limited). Presented by Don. Stewart, Register of Sasines. Lib. 40. 170.

27 (No. 1) Apr. 12. 1909. 10-11. Feu Ch. by GEORGE RAINY KENNEDY residing at Links House, Dornoch—To Trustees for the Royal Dornoch Golf Club,—of 321 square Yards of ground, in Burgh of DORNOCH, on the north side of the Roadway leading from Dornoch to the Shore, being part of the subjects contained in Feu Ch. to the Rev. George Rainy Kennedy, recorded in this Register 2nd Feb. 1885 [see Minute No. 140, 2nd Feb. 1885]. Dated Mar. 26, 1909; with Warrant of Registration thereon, on behalf of said Trustees. Presented by Don. Stewart, Register of Sasines. Lib. 40. 173.

28 (No. 2) Apr. 12. 1909. 3-4. Feu Ch. by CROMARTIE, DUKE AND EARL OF SUTHER-LAND, K.G.—To Trustees for the United Free Church Congregation of Farr,-of the following 2 Pieces of ground at RHIANCHAITEL, viz., (I.) 3100 square Yards, bounded on the south by the Public Road from Naver Boil House, and (II.) 2420 square Yards, bounded on the south by the Public Road to Thurso, being parts of the Earldom and Estate of SUTHERLAND, in Parish of Farr, with right to use the Water arising from a Spring on the Hill, and right to lay Pipes through the ground intervening between said Spring and the ground second disponed, and with power to sink a Well, &c.,-reserving Minerals. Dated Mar. 29, 1909; with Warrant of Registration thereon, on behalf of said Grantees. Presented by William S. Ross, Writer, Edinburgh.

Lib. 40. 178.

29 (No. 3) Apr. 12. 1909. Order of Allocation by Commissioners under The Churches (Scotland) Act, 1905, empowered to allocate the Property therein referred to between the FREE CHURCH OF SCOT-LAND and the UNITED FREE CHURCH OF SCOTLAND, inter alia, transferring-To Trustees for the Durness United Free Church of Scotland Congregation, the following Property which was vested in or held by or for behoof of Durness Free Church of Scotland Congregation, viz.:--Piece of ground [1 Acre 1 rood 8 poles], with the Church, Manse and Hall, &c. thereon, at SANGOEMORE, being part of the Estate and Country of REAY, in Parish of Durness, being the subjects described in Feu Ch. to Trustees for the Free Church Congregation of Durness, recorded in this Register 18th May 1900. Dated Mar. 16, 1909; with Schedule annexed; with Warrant of Registration thereon, on behalf of said first mentioned Trustees. Presented by G. D. Cowan, Writer, Edinburgh. Lib. 40. 188.

(No. 1) Apr. 17. 1909. 11 - 12Minute of Agreement and Convey. between the MINISTER OF THE PARISH OF FARR, with consent of the Presbytery of Tongue and the Heritors of said Parish, and said Presby-tery for themselves, and as representing the Benefice of the Parish of Farr, and the future Ministers of said Parish, on the first part, and CROMARTIE SUTHERLAND LEVESON GOWER, DUKE AND EARL OF SUTHERLAND, heir of entail in possession of the Earldom and Estate of Sutherland including the lands after mentioned, on the second part; containing Convey. by said Minister, with consent foresaid, and said Presbytery for themselves and on behalf of the future Ministers of said Parish-To said Duke and Earl of Sutherland,-of the servitude or right of Pasturage or grazing therein mentioned possessed by the Minister of said Parish on the lands of SKELPICK FARM, forming part of the lands and Barony of FARR, in Parish of Farr,-under real burden of the annual payment of £25 by said Duke and Earl of Sutherland, and his successors in said lands of Skelpick Farm, to said Minister of said Parish of Farr. Dated Jan. 19, Feb. 26 and Mar. 20, 1909; with two Warrants of Registration thereon, for preservation as well as for publication, one on behalf of said Minister of the Parish of Farr, and the other on behalf of said Duke and Earl of Sutherland. Presented by Thos. Leadbetter, Writer, Edinburgh. Lib. 40. 194.

25 (No. 2) Mar. 31. 1909. 10-11. Disp. by ISABELLA MACLEOD or FRASER, widow of Robert Fraser, retired Fishcurer, Helmsdale-To her son William Fraser, Coal Merchant there,-of the subjects in the immediately preceding Minute, with Buildings thereon. Dated Feb. 11, 1909; with Warrant of Registration thereon, on behalf of said Grantee. Presented by Don. Stewart, Register of Sasines. Lib. 40. 168.

(No. 3) Mar. 31. 1909. 10-11. 26Assig. by THE TOWN AND COUNTY BANK, LIMITED, and the Liquidator thereof, with consent of and by ANDREW TALLACH, sometime Merchant, Dornoch, now Missionary, and residing at Lochinver—To The North of Scotland and Town and County Bank, Limited,-of Lease (dated 23rd and 25th Oct. 1877, and recorded in this Register 10th Feb. 1879) by George Granville William Sutherland Leveson Gower, Duke and Earl of Sutherland, to Ann Allan or Mackay,---of

31 (No. 1) Apr. 27. 1909. 10-11. Disp. by THE TOWN AND COUNTY BANK, LIMITED, and

the Liquidator thereof-To the North of Scotland and Town and County Bank, Limited, --of 1263 square Yards of ground, in Village of BRORA, bounded on the west by the Public Road from Golspie to Helmsdale and on the north by a Roadway from the Railway Station to said Public Road, being part of the Earldom and Estate of SUTHERLAND, in Parish of Clyne. Dated Apr. 20, 1909; with Warrant of Registration thereon, on behalf of said North of Scotland and Town and County Bank, Limited. Presented by J. Urquhart, Register of Sasines.

Lib. 41. 3.

32 (No. 2) Apr. 27. 1909. 10—11. Disp. by THE TOWN AND COUNTY BANK, LIMITED, and the Liquidator thereof -To the North of Scotland and Town and County Bank, Limited, —of the following subjects at GOLSPIE, viz., the subjects in Parish of Golspie, described in Feu Ch. to said Town and County Bank, Limited, recorded in this Register 7th Nov. 1895 [wherein are described 1 Acre 1 rood 16 poles of Building ground and Garden on the west side of the Public Road from Golspie to Brora, being parts of the Earldom and Estate of SUTHERLAND]. Dated Apr. 20, 1909; with Warrant of Registration thereon, on behalf of said North of Scotland and Town and County Bank, Limited. Presented by J. Urquhart, Register of Sasines. Lib. 41. 5.

33 (No. 1) May 14. 1909. 10-11. Disp. by GEORGE COUPER, Fishcurer, Helmsdale-To Adam Mackay Couper, John Cormack Couper and George Couper jun., Partners of the Firm of George Couper & Coy., Fishcurers and Shipowners, Helmsdale, as Trustees for said Firm and Partners thereof,--of 2 Lots of Building ground [fronting SHORE STREET, viz., 788 square Yards and 1112 square Yards], with Buildings thereon, in Village of HELMSDALE, being the subjects described in Feu Ch. to said Granter, recorded in this Register 3rd Aug. 1886 [see Minute No. 21, 3rd Aug. 1886]. Dated Apr. 20, 1909; with Warrant of Registration thereon, on behalf of said Grantees. Presented by Don. Stewart, Register of Sasines.

Lib. 41. 7.

34 (No. 1) May 15. 1909. 11-12. Assig. by The NATIONAL BANK of SCOTLAND, LIMITED -To Trustees of the deceased George Philip Stuart, Earl of Moray, -of, to the extent of £30,000, Bond (dated 28th Jan., and recorded in this Register 7th Feb. 1905) for £33,000, by Duncan Matheson of Achany and The Lews, residing at Lewis Castle, Stornoway,—and also, inter alia, the lands and Estate of ACHANY, and the lands, Estate and Barony of GRUIDS, all as described in Deed of Entail by Trustees of Sir James Matheson, recorded 18th Feb. 1885, and in which Deed of Entail said lands and others are declared to be designed and known by said names. Dated May 10, 1909; with Warrant of Registration thereon, on behalf of said Assignees. Presented by Edward Robbie, Writer, Edinburgh.

Lib. 41. 8.

[The Writ in the immediately preceding Minute is engrossed at length in the 111th Book of the Division of this Register applicable to the County of Ross and Cromarty, commencing on folio 149 .]

35 (No. 2) May 15. 1909. 11-12. Assig. by THE NATIONAL BANK OF SCOTLAND, LIMITED

1909.

to Kildonan; (II.) 1114 square Yards of ground, bounded on the south and south west partly by a Lane and partly by said Public Road and on the east and north east by said Public Road; (III.) Piece of ground, bounded on the north by and extending 158 Feet 2 inches along Sutherland Street and on the west by and extending 114 Feet along the Public Road from Helmsdale to Kildonan, being part of the subjects [1960 square Yards of ground, bounded on the east by Lilleshall Street] described in Feu Ch. to said George Ross, recorded in this Register 26th Nov. 1888, all in Village of HELMSDALE; and (IV.) 21 Acres of land, at Kilpheder, in the Strath of Kildonan, bounded on south by said last mentioned Public Road, with access by a Private Road, being all parts of the Earldom and Estate of SUTHERLAND, in Parish of Kildonan. Dated May 12 and 13, 1909; with Warrant of Registration thereon, on behalf of Donald McLean, Factor, Golspie, and Joseph Harling Turner, Factor, Portland Estate Office, Kilmarnock. Presented by Don. Stewart, Register of Sasines. Lib. 41. 9.

(No. 2) May 17. 1909. 3710 - 11. Disch. by Trustees of the deceased JAMES MURRAY, Grieve, sometime at Crakaig, Loth, thereafter residing in Gower Street, Brora (in consideration of £400 paid),-disburdening of Bond (dated 4th, and recorded in this Register 8th Aug. 1904) [for £400], by George Ross, Hotelkeeper, Helmsdale, to Archibald Argo,—the subjects in the immediately preceding Minute. Dated May 11 and 12, 1909; with Warrant of Registration thereon, on behalf of Donald McLean, Factor, Golspie, and Joseph Harling Turner, Factor, Portland Estate Office, Kilmarnock. Presented by Don. Stewart, Register of Sasines. Lib. 41. 13.

38 (No. 3) May 17. 1909. 10-11. Disch. by GEORGIANA AMY COX or MURRAY, widow, residing at The Beeches, 5 Queen Street, Nairn,-disburdening of Bond (dated 20th, and recorded in this Register 22nd Jun. 1905) for £100, by George Ross, Hotelkeeper, Helmsdale,--the subjects in the two immediately preceding Minutes. Dated May 3, 1909; with Warrant of Registration thereon, on behalf of Donald M<sup>c</sup>Lean, Factor, Golspie, and Joseph Harling Turner, Factor, Portland Estate Office, Kilmarnock. Presented by Don. Stewart, Register of Sasines.

Lib. 41. 17.

39 (No. 4) May 17. 1909. 10-11. Disp. by DONALD MCLEAN, Factor, Golspie, and JOSEPH HARLING TURNER, Factor, Portland Estate Office, Kilmarnock, with consent of George Ross, Hotelkeeper, Helmsdale-To Robert James Fraser, Ludgate House, Alloa,-of (I.) 854 square Yards of ground, bounded on the south west by DUN-ROBIN STREET and on the west by the Public Road to Kildonan, (II.) 1114 square Yards of ground, bounded on the south and south west partly by a Lane and partly by said Public Road and on the east and north east by said Public Road, and (III.) Piece of ground, bounded on the north by and extending 158 Feet 2 inches along Sutherland Street and on the west by and extending 114 Feet along the Public Road from Helmsdale to Kildonan, being part of subjects [1960 square Yards of ground, bounded on the east by Lilles-hall Street], described in Feu Ch. to said George Ross, recorded in this Register 26th Nov. 1888, all in Village of HELMS-DALE, with Buildings on said subjects, being parts of the Earldom and Estate of SUTHERLAND, in Parish of Kil-donan. Dated May 8, 12 and 14, 1909; with Warrant of Registration thereon, on behalf of said Robert James Fraser. Presented by Don. Stewart, Register of Sasines.

Lib. 41, 20.

1909.

another,-STREET. said Bond with Buil Dated A<sub>I</sub> on behall Register o

 $\mathbf{42}$ Bond for Douglas L ALICE E by him--of 2422 s EAST BE modation by propos SUTHER with Wa Grantee.

43Disp. by T - To Jan  $\frac{393}{1000}$  Acr BRORA, from Bron 17 and 20 behalf of of Sasines

44 Feu Ch. b LAND, I Congregat at EAST on the so 17 poles 2 from Loth Estate of Minerals. thereon, Cowan, W

45 Bond of C Bond afte The Store and Town by said A with Buil on the sou by Public SUTHER 1418 squ COUNTY consent o of Scotlar Credit B 24th No kenzie an and 27, behalf of Limited.

-To Trustees of Edmund Archibald Stuart, Earl of Moray, of, to the extent of £3000, the Bond specified in the immediately preceding Minute,—and also, inter alia, the lands and others in said Minute. Dated May 10, 1909; with Warrant of Registration thereon, on behalf of said Assignees. Presented by Edward Robbie, Writer, Edinburgh. Lib. 41. 9.

> [The Writ in the immediately preceding Minute is engrossed at length in the 111th Book of the Division of this Register applicable to the County of Ross and Cromarty, commencing on folio 152.]

-36 (No. 1) May 17. 1909. 10-11. Disch. by Trustees of the late CHARLES MACLEAN, Draper, Golspie (in consideration of £1100 paid),-disburdening of Bond (dated 4th, and recorded in this Register 8th Aug. 1904) [for £1100], by George Ross, Hotelkeeper, Helmsdale,-(I.) 854 square Yards of ground, bounded on the south west by DUNROBIN STREET and on the west by the Public Road

(No. 1) May 18. 1909. **3**-**4**.  $\mathbf{40}$ Disp. by JAMES JEANS, Labourer, sometime of 13 Muirton Street, Inverness, presently residing in Saint Gilbert Street, Dornoch—To John Ross, Grieve, Achfrish Farm, Shinness by Lairg,-of Lot of ground [364 square Yards], in SAINT GILBERT STREET, DORNOCH, described in Feu Ch. to Donald Mackay, recorded in this Register 20th Feb. 1902, in Parish of Dornoch. Dated May 17, 1909; with Warrant of Registration thereon, on behalf of said John Ross. Presented by Don. Stewart, Register of Sasines.

Lib. 41. 24.

(No. 1) May 20. 1909. 10—11. 41 Assig. by ROBERT ROBERTSON HILL, Naviedale, Helmsdale-To Davidina Gunn or Little, wife of Donald Little, Butcher, Helmsdale,-of Bond (dated 5th, and recorded in this Register 18th Jul. 1905) for £210, by Alexander Hugh Ross, Carpenter, residing at Dunrobin Street, Helmsdale, and

46 **Bond** for FRASER of Ludgat Hotel, He thereon, in of ground and on th square Y west part the east a of ground 2 inches extending Kildonan bounded dom and Dated Ma another,—and also subjects and others in DUNROBIN STREET, HELMSDALE, being the subjects described in said Bond [wherein are described 431 square Yards of ground, with Buildings thereon, bounded on the north by said Street]. Dated Apr. 29 1909; with Warrant of Registration thereon, on behalf of said Assignee. Presented by Don. Stewart, Register of Sasines. Lib. 41. 25.

42 (No. 1) May 27. 1909. 10-11. Bond for £200, by GODFREY DOUGLAS GILES, Artist, Douglas Lodge, Newmarket, and Disp. in security by his wife ALICE EVELYN BARCLAY or GILES, with consent of and by him-To Thomas Murray Hunter, Manufacturer, Brora,of 2422 square Yards of ground, with Buildings thereon, at EAST BRORA, bounded on the south west by the Accommodation Road to Brora Golf Links and on the south east by proposed Road, being part of the Earldom and Estate of SUTHERLAND, in Parish of Clyne. Dated May 22, 1909; with Warrant of Registration thereon, on behalf of said Grantee. Presented by Don. Stewart, Register of Sasines.

Lib. 41. 26.

43 (No. 2) May 27. 1909. 10-11. Disp. by THE SCHOOL BOARD OF THE PARISH OF CLYNE - To James Reid, Grieve, West Shinness, Lairg, - of  $\frac{39.3}{10000}$  Acre of ground, with Buildings thereon, at EAST BRORA, BRORA, bounded on the north by the Public Road from Brora to Helmsdale, in Parish of Clyne. Dated May 17 and 20, 1909; with Warrant of Registration thereon, on behalf of said Grantee. Presented by Don. Stewart, Register of Sasines. Lib. 41. 29.

44 (No. 3) May 27. 1909. 3-4. Feu Ch. by CROMARTIE, DUKE AND EARL OF SUTHER-LAND, K.G.-To Trustees for the United Free Church Congregation of Clyne,—of the following 2 Pieces of ground at EAST BRORA, viz., (I.) 1 Rood 10 poles 21 yards, bounded on the south and east by Feuing Roads, and (II.) 1 Rood 17 poles 253 yards, bounded on the west by the Public Road from Leth to Branch being ports of the Entailed Earldow and from Loth to Brora, being parts of the Entailed Earldom and Estate of SUTHERLAND, in Parish of Clyne,—reserving Minerals. Dated Jan. 15, 1909; with Warrant of Registration thereon, on behalf of said Grantees. Presented by G. D. Cowan, Writer, Edinburgh. Lib. 41. 31.

45 (No. 1) May 29. 1909. 10-11. Bond of Corrob. for £250 (being the sum in the Cash Credit Bond after mentioned) by ANGUS MACKENZIE, Merchant, The Stores, Lochinver, and others-To The North of Scotland and Town and County Bank, Limited, and in security, (I.) Disp. by said Angus Mackenzie,-of 2837 square Yards of ground, with Buildings thereon, at FEULIN, LOCHINVER, bounded on the south west partly by a Passage and on the north west by Public Road, being part of the Earldom and Estate of SUTHERLAND, in Parish of Assynt (under exception of 1418 square Yards);—and (II.) Assig. by THE TOWN AND COUNTY BANK, LIMITED, and the Liquidator thereof, with consent of said Angus Mackenzie and others-To said North of Scotland and Town and County Bank, Limited,-of Cash Credit Bond (dated 20th, and recorded in this Register 24th Nov. 1906) for said £250, by said Angus Mac-kenzie and others,—and also said subjects. Dated May 11 and 27, 1909; with Warrant of Registration thereon, on behalf of said North of Scotland and Town and County Bank Limited. Presented by Don. Stewart, Register of Sasines.

on behalf of said Grantee. Presented by Don. Stewart, Register of Sasines. Lib. 41. 47.

47 (No. 1) May 31. 1909. 10-11. Disp. by JOHN ROSS, Merchant, Dornoch, with consent of the Governor and Company of the Bank of Scotland (to the effect of disburdening the subjects after mentioned, of Bond of Credit, dated 23rd Dec. 1907, and recorded in this Register 6th Jan. 1909, for £300, by said John Ross)—To Trustees of the deceased Angus Ross, Merchant, Embo Village, Dornoch,—of 375 square Yards of ground, in Village of EMBO, bounded on the south by the Main Street and on the west by the Road from Embo to Coull, in Parish of Dornoch. Dated May 27 and 29, 1909; with Warrant of Registration thereon, on behalf of said Grantees. Presented by Don. Stewart, Register of Sasines. Lib. 41. 51.

(No. 1) Jun. 10. 1909. 48 10 - 11. Not. Instrument, Trustees of the deceased FRANK TAYLOR of Bucknalls near Watford, County of Herts,-of 3703 square Yards of ground, at TIGH-AN-AB, in STRATH of KIL-DONAN, being part of the Entailed Earldom and Estate of SUTHERLAND, in Parish of Kildonan, with access by a Private Road leading from the Public Road near Kildonan Railway Station ;—on Probate, dated 5th Feb. 1909, obtained in H.M. High Court of Justice of the Last Will of said Frank Taylor, with Codicil thereto, both dated 5th Jan. 1901; and another Writ; with Warrant of Registration thereon, on behalf of said Trustees. Presented by Don. Stewart, Register of Sasines. Lib. 41. 53.

49 (No. 1) Jun. 12. 1909, 10-11. Feu Ch. by CROMARTIE, DUKE AND EARL OF SUTHER-LAND, K.G.—To Colin MacLeod, Shoemaker, Lochinver,—of 2 Roods 37 poles of ground, at INVER near LOCHINVER, bounded on the south east by the Public Road from Lochinver to Lairg, being part of the Entailed Earldom and Estate of SUTHERLAND, in Parish of Assynt,—reserving Minerals. Dated Apr. 8, 1909; with Warrant of Registration thereon, on behalf of said Grantee. Presented by Don. Stewart, Register of Sasines. Lib. 41. 55.

50 (No. 1) Jun. 16. 1909. 10-11. Feu Ch. by CROMARTIE, DUKE AND EARL OF SUTHER. LAND, K.G.—To Margaret Clarke, Gartymore House, Helms-dale,—of 748 square Yards of ground, at GARTYMORE, HELMSDALE, bounded on the south east by the Public Road through Gartymore and on the southwest partly by a Township Road, being part of the Earldom and Estate of SUTHERLAND, in Parish of Kildonan, – reserving Minerals. Dated Apr. 1, 1909; with Warrant of Registration thereon, on behalf of said Grantee. Presented by Don. Stewart, Register of Sasines. Lib. 41. 61.

(No. 1) Jun. 26. 1909. 11-12. Order of Allocation by Commissioners under The Churches (Scotland) Act, 1905, empowered to allocate the Property therein referred to between the FREE CHURCH of SCOT-LAND and the UNITED FREE CHURCH OF SCOTLAND, inter alia, allocating-To The Free Church of Scotland for behoof of the Congregation of said Church at Brora, known as the Clyne Free Church Congregation, the following Property which was vested in or held by or for behoof of said Congregation, viz.:—Lot of ground [23,300 square Feet], with Church and Manse, &c. thereon, in Village of BRORA, being the subjects described in Feu Ch. to Trustees for said Congregation, recorded in this Register 28th Jun. 1887 [see Minute No. 63, 28th Jun. 1887]. Dated Jun. 2, 1909; with Division I of *Schedule* annexed; with Warrant of Registration thereon, on behalf of said Free Church of Scotland for behoof foresaid. Presented by Wm. Smith, Writer, Edinburgh. Lib. 41. 66.

Lib. 41. 39.

46 (No. 2) May 29. 1909. 10-11. Bond for £2000 and Disp. in security, by ROBERT JAMES FRASER, Hotelkeeper, Commercial Hotel, Helmsdale, formerly of Ludgate House, Alloa-To Elizabeth Fraser, Belgrave Arms Hotel, Helmsdale,—of the following subjects, with Buildings thereon, in Village of HELMSDALE, viz., (I.) 854 square Yards of ground, bounded on the south west by DUNROBIN STREET and on the west by the Public Road to Kildonan, (II.) 1114 square Yards of ground, bounded on the south and south west partly by a Lane and partly by said Public Road and on the east and north east by said Public Road, and (III.) Piece of ground, bounded on the north by and extending 158 Feet 2 inches along Sutherland Street and on the west by and extending 114 Feet along the Public Road from Helmsdale to Kildonan, being part of subjects [1960 square Yards of ground, bounded on the east by Lilleshall Street], parts of the Earldom and Estate of SUTHERLAND, in Parish of Kildonan. Dated May 25, 1909; with Warrant of Registration thereon,

52(No. 2) Jun. 26. 1909. 11-12. Order of Allocation by Commissioners under The Churches (Scotland) Act, 1905, empowered to allocate the Property therein referred to between the FREE CHURCH OF SCOT-LAND and the UNITED FREE CHURCH OF SCOTLAND, inter alia, allocating-To the Free Church of Scotland for behoof of the Stoer Free Church Congregation, the following

2

Property which was vested in or held by or for behoof of said Congregation, viz. :- 2 Pieces of ground, the one with Church and Manse &c. thereon, at RHIANCHAIT, and the other with Church, &c. thereon, at DRUMBEG, in Parish of Assynt, being the subjects described in Feu Ch. to Trustees for the Congregation worshipping in the Free Churches at Stoer and Drumbeg, called the Stoer Congregation of the Free Church, recorded in this Register 19th Dec. 1899 [see Minute No. 83, 19th Dec. 1899]. Dated May 17, 1909; with Division I of Schedule annexed; with Warrant of Registration thereon, on behalf of the Free Church of Scotland for behoof foresaid. Presented by Wm. Smith, Writer, Edinburgh.

Lib. 41. 71.

(No. 3) Jun. 26, 1909. 5311 - 12.Order of Allocation by Commissioners under The Churches (Scotland) Act, 1905, empowered to allocate the Property therein referred to between the FREE CHURCH or SCOT-LAND and the UNITED FREE CHURCH OF SCOTLAND, inter alia, allocating-To the Free Church of Scotland for behoof of the Congregation of said Church at Kinbrace, known as the Kildonan Free Church Congregation, the following Property which was vested in or held by or for behoof of said Congregation, viz.:-Piece of ground [8700 square Feet], with Church, &c. thereon [on the west side of the Public Road from Badanloch to Kinbrace Railway Station, forming part of the Earldom and Estate of SUTHERLAND], in Parish of Kildonan, being the subjects described in Feu Ch. to Trustees for said Congregation, recorded in this Register 28th Mar. 1883. Dated May 17, 1909; with Schedule annexed; with Warrant of Registration thereon, on behalf of the Free Church of Scotland for behoof foresaid. Presented by Wm. Smith, Writer, Edinburgh. Lib. 41. 75.

(No. 1) Jun. 30. 1909. 12 - 1.  $\mathbf{54}$ Order of Allocation by Commissioners under The Churches (Scotland) Act, 1905, empowered to allocate the Property therein referred to between the FREE CHURCH or SCOT-LAND and the UNITED FREE CHURCH OF SCOTLAND, inter alia, allocating—To the Free Church of Scotland for behoof of the Lairg Free Church Congregation the following Property which was vested in or held by or for behoof of said Congregation, viz. :-- 1 Acre of ground, with Church and Manse, &c. thereon, in LAIRG [bounded on the east by a narrow Stripe between the Wall of said ground and the County Road to the Ferry of Lairg, being part of the land and Estate of GRUIDS near the FERRY of Lairg, in Parish of Lairg], being the subjects described in Sasine of Trustees for the Congregation of the Free Church of Scotland worshipping in Lairg, recorded in General Register of Sasines 5th Aug. 1856. Dated Mar. 16, 1909; with Division I of Schedule annexed; with Warrant of Registration thereon, on behalf of said Free Church of Scotland for behoof foresaid. Presented by Wm. Smith, Writer, Edinburgh. Lib. 41. 80.

55(No. 2) Jun. 30. 1909. 12-1.Order of Allocation by Commissioners under The Churches (Scotland) Act, 1905, empowered to allocate the Property therein referred to between the FREE CHURCH of SCOT-LAND and the UNITED FREE CHURCH OF SCOTLAND, inter alia, allocating-To the Free Church of Scotland for behoof of the Helmsdale Free Church Congregation the following Property which was vested in or held by or for behoof of said Congregation, viz. --Piece of ground [6640 square Yards], with Church and Manse and School Houses and School-masters Houses, &c. thereon, at HELMSDALE, in Parish of Kildonan, being the subjects described in Feu. Ch. to Trustees for said Congregation, recorded in this Register

Congregation, recorded in General Register of Sasines 2nd Dec. 1863 [wherein are described (1) 1 Acre of ground, bounded on the west by the County Statute Labour Road from Bonar Bridge to the Mound and on the south by the Road leading from said Labour Road to the Mill of Migdale (under burden of Feu Disp.), and (2) land adjoining said first mentioned subjects, bounded at the north by the Burn of Migdale, at the south partly by the Road leading to the Mill of Migdale from said Labour Road and at the west partly by said Labour Road, which subjects are to be united into one Property and will then be bounded at the north by and measuring 132 Yards along said Burn, at the south by and measuring 248 Yards along the Road leading from said Labour Road to the Mill of Migdale and at the west by said Labour Road (being a Road from Bonar Bridge to the Mound) for the space of 143 Yards], including the *dominium directum* and dominium utile of said subjects; - and (II.) Piece of land [bounded at the north by and measuring 51 Yards along the Burn of Migdale and at the south west by and measuring 80 Yards along the Statute Labour Road from Bonar to the Mound of Fleet], also part of said Estate of Skibo, in said Parish, being the subjects described in Disp. to said last mentioned Trustees, recorded in said Register 19th Jan. 1865, including the dominium directum and dominium utile of said subjects. Dated Mar. 16, 1909; with Division I of Schedule annexed; with Warrant of Registration thereon, on behalf of said Free Church of Scotland for behoof foresaid. Presented by Wm. Smith, Writer, Edinburgh.

Lib. 41. 88.

57 (No. 1) Jul. 5. 1909. 2-3. Assig. by ELEANOR JULIAN GOVAN residing at Blalowan, Cupar, as Executrix of MARY CHARLOTTE GOVAN, who resided there, and as an individual-To Douglas Moncrieff Govan residing at 13 Ettrick Road, Edinburgh, William Wemyss Anderson residing at Barnshot, Colinton, Alan Lockhart Menzies, W.S., Edinburgh, Charles Bayne Meldrum of Balmungo, St. Andrews, and Hugh Miller, W.S., 2 York Place, Edinburgh, and the survivors and survivor of them, of Bond (dated 14th, and recorded in this Register 21st Sept. 1894) for £16,500, by Donald Matheson residing at 46 Harcourt Terrace, London, to the Estate Trustees of the Legal and General Life Assurance Society,-and also, inter alia, the lands and Estate of ACHANY, and lands, Estate and Barony of GRUIDS, all with lands and others in County of Ross or Cromarty, described in Deed of Entail to said Donald Matheson, recorded in this Register 18th Feb. 1885, and in which said lands and others are declared to be designed and known by said names of Achany and Gruids. Dated Jun. 29, 1909; with Warrant of Registration thereon, on behalf of said Assignees. Presented by R. Bryson, Writer, Edinburgh.

Lib. 41. 92.

[The Writ in the immediately preceding Minute is en-grossed at length in the 113th Book of the Division of this Register applicable to the County of Ross and Cromarty, commencing on folio 92 .]

58 (No. 1) Jul. 9. 1909. 10-11. Feu Ch. by CROMARTIE, DUKE AND EARL OF SUTHER-LAND, K.G.-To Loe Marguerite Owston or Serjeantson, wife of Lovelace Serjeantson, Brora,—of 2347 square Yards of ground at EAST BRORA, BRORA, bounded on the south east partly by ground feued to Elizabeth Buckley or Serjeantson, being part of the entailed Earldom and Estate of SUTHERLAND, in Parish of Clyne, — reserving Minerals. Dated Jun. 16, 1909; with Warrant of Registration thereon, on behalf of said Grantee. Presented by Don. Stewart, Register of Sasines.

Lib. 41. 93.

1909.

777 sque in Burg! ing fror Earldom Dated J on behal of Sasin

61 Order of (Scotland therein 1 LAND a inter ali behoof of ing Prop said Con 141 yar [bounded the Shor subjects Church Sutherla: [4194 в on the Meikle Sutherla described recorded ground, west by 38 Feet forming Burgh Ch. to Register Schedule behalf of Presente

> Order of (Scotlan therein LAND inter al behoof c ing Proj of said Yards], DOGGI the nort the Ear Rogart, for Rog Register Division thereon, foresaid.

 $\mathbf{62}$ 

63 Disp. b residing Murdocl Edinbur House, west or

11th Nov. 1890 [see Minute No. 257, 11th Nov. 1890]. Dated May 17, 1909; with Division I of Schedule annexed; with Warrant of Registration thereon, on behalf of said Free Church of Scotland for behoof foresaid. Presented by Wm. Smith, Writer, Edinburgh. Lib. 41. 83.

56 (No. 3) Jun. 30. 1909. 12 - 1. Order of Allocation by Commissioners under the Churches (Scotland) Act, 1905, empowered to allocate the Property therein referred to between the FREE CHURCH OF SCOT-LAND and the UNITED FREE CHURCH OF SCOTLAND, inter alia, allocating-To the Free Church of Scotland for behoof of the Creich Free Church Congregation, the following Property which was vested in or held by or for behoof of said Congregation, viz. :--(I.) 2 Pieces of land, with Church, Manse, Schoolhouse and Schoolmaster's Dwelling House, &c. thereon, being parts of the Estate of SKIBO, in Parish of Creich, being the subjects described in Disp. to Trustees for the Congregation worshipping at Culnarah known as the Creich Free Church

(No. 1) Jul. 10. 1909. 10-11. 59 Feu Ch. by CROMARTIÉ, DUKE AND EARL OF SUTHER-LAND, K.G.-To The School Board of the Parish of Golspie, -of 2 Acres 1 rood of ground to the west of the Public School and grounds attached thereto at GOLSPIE, being part of the entailed Earldom and Estate of SUTHERLAND, in Parish of Golspie, with right of access at the west side on foot by a Path from the Public Road along the north side of Golspie,-reserving Minerals. Dated Jun. 16, 1909; with Warrant of Registration thereon, on behalf of said School Board. Presented by Don. Stewart, Register of Sasines. Lib. 41. 99.

(No. 1) Jul. 12. 1909. 60 10---11. Disp. by ISABELLA SUTHERLAND or MURRAY, widow, sometime Saddler, Clashmore, Dornoch, now residing at Skibo, Dornoch-To her daughter Catherine Jane Murray or Chisholm, wife of John Chisholm, Coachman, Skibo aforesaid,-of the Esta Jul. 9, behalf o of Sasin

64 Disp. b Golspie-Perth,-ings the of Gols tion the Mastert

65 Bond fo

777 square Yards of ground, with Dwelling House, &c. thereon, in Burgh of DORNOCH, bounded on the east by a Road leading from the Main Street to Sandycroft, being part of the Earldom and Estate of SUTHERLAND, in Parish of Dornoch. Dated Jun. 23, 1909; with Warrant of Registration thereon, on behalf of said Grantee. Presented by Don. Stewart, Register of Sasines.

Lib. 41, 105.

3-4.

61

(No. 1) Jul. 15. 1909.

Order of Allocation by Commissioners under the Churches (Scotland) Act, 1905, empowered to allocate the Property therein referred to between the FREE CHURCH OF SCOT-LAND and the UNITED FREE CHURCH OF SCOTLAND, inter alia, allocating-To the Free Church of Scotland for behoof of the Dornoch Free Church Congregation, the following Property which was vested in or held by or for behoof of said Congregation, viz. :--(I.) Piece of ground [1 Rood 30 poles 14½ yards], with Church and School House, &c. thereon [bounded on the west by the Street or Road leading towards the Shore], in Burgh and Parish of DORNOCH, being the subjects described in Feu Ch. to Trustees for Dornoch Free Church Congregation, recorded in Register of Sasines for Sutherlandshire, &c. 29th Nov. 1858, (II.) Piece of ground [4194 square Yards], with Manse, &c. thereon [bounded on the north by the Public Road from Dornoch to the Meikle Ferry, being part of the Earldom and Estate of Sutherland], in said Burgh and Parish, being the subjects described in Feu Ch. to Trustees for said Congregation, recorded in this Register 4th May 1895, and (III.) Piece of ground, with Teachers House, &c. thereon [bounded on the west by the Road to Little Town, along which it extends 38 Feet 6 inches, and on the south by the Road to the Links, forming part of the lands and Estate of Balloan], in said Burgh and Parish, being the subjects described in Feu Ch. to Trustees for said Congregation, recorded in this Register 12th Apr. 1882. Dated May 17, 1909; with Schedule annexed; with Warrant of Registration thereon, on behalf of said Free Church of Scotland, for behoof foresaid. Presented by Wm. Smith, Writer, Edinburgh. Lib. 41. 107.

62 (No. 2) Jul. 15. 1909. 3-4. Order of Allocation by Commissioners under The Churches (Scotland) Act, 1905, empowered to allocate the Property therein referred to between the FREE CHURCH OF SCOT-LAND and the UNITED FREE CHURCH OF SCOTLAND, inter alia, allocating-To the Free Church of Scotland for behoof of the Rogart Free Church Congregation, the following Property which was vested in or held by or for behoof of said Congregation, viz:-Lot of ground [2520 square Yards], with Church and Manse, &c. thereon, at RHIAN-DOGGIE [on the east side of Pitfure Burn, and bounded on the north by a Public Roadway 9 Feet wide, forming part of the Earldom and Estate of SUTHERLAND], in Parish of Rogart, being the subjects described in Feu Ch. to Trustees for Rogart Free Church Congregation, recorded in this Register 22nd Jun. 1888. Dated Jun. 30, 1909; with Division I of Schedule annexed; with Warrant of Registration thereon, on behalf of said Free Church of Scotland, for behoof foresaid. Presented by Wm. Smith, Writer, Edinburgh.

Lib. 41. 112.

63 (No. 1) Jul. 19. 1909. 10-11. Disp. by MARGARET MACKENZIE or MACINTOSH residing in Edinburgh, widow—To James Perry Buchanan Murdoch, Commissionaire, residing at 29 St. Andrew Square, Edinburgh,—of Piece of Building ground, with Dwelling House, &c. thereon, at BONAR BRIDGE, bounded on the west or front by a vacant space 26 Feet wide, being part of the Estate and Barony of SKIBO, in Parish of Creich. Dated

61-70

CLARKE, Gartymore House, Helmsdale-To the North of Scotland Heritable Investment Company, Limited, 15 Lombard Street, Inverness,-of 748 square Yards of ground, with Buildings thereon, at GARTYMORE, HELMSDALE, bounded on the south east by the Public Road through Gartymore and on the southwest partly by a Township Road, being part of the Earldom and Estate of SUTHERLAND, in Parish of Kildonan. Dated Jun. 11, 1909; with Warrant of Registra-tion thereon, on behalf of said Company. Presented by Don. Stewart, Register of Sasines. Lib. 41. 120.

(No. 1) Jul. 22. 1909. 10 - 11. Disp. by Trustees of the deceased FRANK TAYLOR of Bucknalls near Watford, County of Herts—To his widow Marion Robinson or Taylor residing at Bucknalls aforesaid,of 3703 square Yards of ground, with Buildings thereou, at TIGH-AN-AB, in STRATH of KILDONAN, being part of the Earldom and Estate of SUTHERLAND, in Parish of Kildonan, with access by a Private Road leading from the Public Road near Kildonan Railway Station. Dated Jun. 21 and 22, 1909; with Warrant of Registration thereon, on behalf of said Grantee. Presented by Don. Stewart, Register of Sasines. Lib. 41. 123.

(No. 1) Jul. 28. 1909. Order of Allocation by Commissioners under The Churches (Scotland) Act, 1905, empowered to allocate the Property therein referred to between the FREE CHURCH OF SCOTLAND and the UNITED FREE CHURCH OF SCOT-LAND, inter alia, allocating-To the Free Church of Scotland-for behoof of the Rosehall Free Church Congregation, the following Property which was vested in or held by or for behoof of said Congregation, viz. :- inter alia, 12 Acres 9 poles 9 yards of ground, with Church, Manse, School and Schoolmasters House, &c. thereon, [bounded from east to north by the Public Road from Invernauld Bridge to Casley Bridge], being part of the lands and Estate of ROSEHALL, in Parish of Creich, being the subjects described in Sasine of Trustees for said Congregation, recorded in General Register of Sasines 2nd Jul. 1846. Dated May 17, 1909; with Schedule annexed; with Warrant of Registration thereon, on behalf of said Free Church of Scotland, for behoof foresaid. Presented by Wm. Smith, Writer, Edinburgh. (See Ross AND CROMARTY.) Lib. 41. 125.

(No. 1) Aug. 2. 1909. 68 10 - 11. Bond for £400, and Disp. in security, by Trustees for the ROYAL DORNOCH GOLF CLUB—To Robert Ross Johnstone, Druggist, Dornoch,—of 321 square Yards of ground, in Burgh of DORNOCH, on the north side of the Roadway leading from Dornoch to the Shore, being part of the subjects contained in Feu Ch. to George Rainy Kennedy, recorded 2nd Feb. 1885. Dated Jul. 24 and 30, 1909; with Warrant of Registration thereon, on behalf of said Grantee. Presented by J. Urquhart, Register of Sasines. Lib. 41. 130. Lib. 41. 130.

69 (No. 2) Aug. 2. 1909. 10-11. Assig. by GEORGIANA AMY COX or MURRAY, widow, residing at The Beeches, 5 Queen Street, Nairn-To Trustees of the late Charles MacLean, Draper, Golspie,-of (I.) Bond (dated 16th, and recorded in this Register 23rd Feb. 1904) for £150, and (II.) Bond (dated 7th, and recorded in this Register 15th May 1907) for £100, both by George Bruce, Baker and Grocer, Helmsdale,—and also Piece of ground, with Buildings thereon, bounded on the south east by and extending 100 Feet along LILLESHALL STREET, HELMS-DALE, and on the north east by and extending 46 Feet along SUTHERLAND STREET, being part of the Earldom and Estate of SUTHERLAND, in Parish of Kildonan. Dated Jul. 12, 1909; with Warrant of Registration thereon, on behalf of said Assignees. Presented by J. Urquhart, Register of Sasines. Lib. 41. 133.

Jul. 9, 1909; with Warrant of Registration thereon, on behalf of said Grantee. Presented by Don. Stewart, Register of Sasines. Lib. 41. 116.

(No. 2) Jul. 19, 1909. 2 - 364 Disp. by ALFRED NEWTON MACAULAY, Solicitor, Golspie-To Donald Matheson, Printer there, now residing in Perth,-of a Plot of ground [671 square Yards], with Buildings thereon, in the STATION ROAD, GOLSPIE, in Parish of Golspie. Dated Jul. 15, 1909; with Warrant of Registration thereon, on behalf of said Grantee. Presented by Andrew Masterton, Writer, Edinburgh. Lib. 41. 118.

(No. 1) Jul. 20. 1909. 10-11. 65 Bond for £200, and Disp. in security, by MARGARET

70(No. 3) Aug. 2. 1909. 10-11. Assig. by GEORGIANA AMY COX or MURRAY, widow, residing sometime at United Free Church Manse, Brora, and presently at The Beeches, 5 Queen Street, Nairn-To Trustees of the late Charles MacLean, Draper, Golspie,-of Bond (dated 3rd, and recorded in this Register 5th Dec. 1900) for £175, by James Munro Rose, Sanitary Inspector, Brora,and also 8177 square Feet of ground, with Buildings thereon, on the north side of the Road from Brora Bridge to the Colliery, forming part of the Earldom and Estate of SUTHER-LAND, in Parish of Clyne. Dated Jul. 12, 1909; with

Fishing of the Cobles of and on the Kyle of Oykell, with power of erecting Cruives in and on said Water, &c., with the Corff House of said Salmon Fishing, and the Corn Mill on the ground of the lands of Invershinn, with the Dam and Water draughts thereof from the Water of Shinn or otherwise, Miller's Houses and Yards of same, with that Croft or particate of land called the Alehouse Croft, &c., with heritable attolerance of Feal and Divot, Earth and Stone on the ground of said lands of Invershinn for repairstone on the ground of said lands of Inversimin for repair-ing said Mill, &c.; lands and Barony or reputed Barony of Assint or Assin, comprehending Towns, lands and others, viz., Glenlerach, Nedd, Drumpach, Culkein, Sayne, Unlapool, Cromald, Auldneachie, Elphin, Knockan, Leadbegg and Miln thereof, Leadmore, Riencreich, Stronchrubie, Douchlash, Drumswardalen, Knockmeach, Inverkirkhag, Culacks, Fillin, Luyer, Baddidamoch, Aindrow, Toubrook, Assinther, Leach Inver Baddidarroch, Airdrow, Torbreck, Assintbeg, Lochbainick, Auchmelvich, Clashmore, Bracklich, Oldinnie and the Islands of Ellandura and Ellanchrona pertaining thereto, Stoir, Cleschtoll, Clashneshir and Miln of same, Auchnacarnan, Ardvair, Rientrade, Auchmore, with Triemoir and Toulheargan as Pendicles thereof, Cullin, Camore, Tribegs, Inchnadamph and Edrachalda and Miln of same, and Milns, Miln lands, Salmon and other Fishings as well in Salt as in Fresh Waters, Bays, Harbours, &c. of said ancient or reputed Barony of Assint or Assin, in Parish of Assint, with Teinds, Towns and lands of Kilnabraren, Carrol and Killicallumkill, with Milns, Mill lands, Fishings, &c., in Earldom of Sutherland and Parish of Clyne, Town and lands of Leattie, with Fishings, &c. in Earldom of Sutherland and Parish of Rogart, Town and Mains of Uppat, Manor Place thereof, and Pendicles thereto belonging called Strathsteven and Sputtie, with the Miln thereof, Miln lands, &c., in Earldom of Sutherland and Parish of Golspie, the 2 Davach lands of Embo, with Mills, Fishings, Boats, Fisheries, Fish Towns, &c., lands of Hilltown and Auchintreasurer, &c., in Parish of Dornoch, parts of the Estate of Skibo, viz., the 3 Penny land of Langwell, &c., in Earldon of Sutherland,-also, inter alia, so far as in the County of Sutherland, the Salmon Fishings in the Kyle of Sutherland, known as the Culrain Fishings, being the Salmon Fishings on said Kyle of Sutherland on the south side thereof from a point opposite the influx of the Water of Casley on the west to the east march of the Estate of Culrain on the east and on the north side of said Kyle from the influx of the Water of Casley on the west to the eastern boundary of the old Aldertree Shot on the east, in Parishes of Kincardine and Creich. with Teinds, as said Salmon Fishings are otherwise described as the Salmon Fishings of Kilmachalmacks on the Kyle of Oykell on both sides of same, and the Salmon Fishings pertaining to the Town and lands of Rilony commonly called Easter Achnagart, and the Salmon Fishings on the Kyle of Oykell formerly pertaining to the lands and Estate of Culrain (under exception and reservation); also all Mines of Gold, Silver and Lead within the Earldom and Estate of Sutherland, and Lordship and County of Reay, belonging to said Duke and Earl, which Earldom and Estate of Sutherland comprises (1) the Earldom of Sutherland, and lands of said Earldom, with the Castle of Dunrobin, and the Burgh of Barony and Regality of Inverbrora and others, being the lands described in Decr. of Sp. Serv. of George Granville William Sutherland Leveson Gower, Duke and Earl of Sutherland, recorded in General Register of Sasines 20th Dec. 1861, (2) the lands of Bighouse, Trontailmore and Trontailbeg and others, being the lands and subjects described in Sasine of said last mentioned Duke and Earl, recorded in said Register 23rd Sept. 1862, (3) the lands and Barony of Assint, lands of Little Torboll and others, being the lands and subjects described in Writ of Cl. Con. in favor of said last mentioned Duke and Earl, recorded in said Register 15th Oct. 1862, and (4) the lands and Barony of Farr, the lands of Strathy and Armadale and others, being the lands and subjects described in Sasine of said last mentioned Duke and Earl, recorded in said Register 3rd Oct. 1862, and which Lordship, Estate and County of Reay comprises the Towns and lands of Rebigill, Keanlochmore, Keanlochbeg, Eriboll, the Forrest of Diriemore and the lands of Tongue and others, being the lands and subjects described in Disp. and Deed of Entail in favor of said last mentioned Duke and Earl, registered in said Register 20th Dec. 1861; Tenement of land, Kiln and Yard adjacent thereto, in Burgh of Dornoch, in the north east part thereof, bounded betwixt the Kirkvard at the south and the common Vennels at the north and east; Tenement of land, Yard and Pertinents thereof, bounded on the east with the River of Dornoch and on the north by a Vennel that comes to the Ford of said Burn or River, in Burgh and Parish of Dornoch; Croft of land called Goose Croft consisting of a Bolls sowing (and in warrandice Croft of land called Kiln Croft consisting of 2 Bolls sowing), in Burgh of Dornoch; Croft of land called Croft Peddie, consisting of 6 Firlots sowing, in Burgh of Dornoch and Parochine thereof; principal Dwelling House in Dornoch, Kiln and Yard with Crofts of land, viz., Croft of land called Croft Loan in Baloan, consisting of 3 Firlots sowing of Bear and another Croft of land be-east the Town of Dornoch in Bishopfield, called Croft Calloch, consisting of other 3 Firlots sowing but redeemable said Croft Loan; Croft Calloch, House, Kiln and Yard as therein mentioned; Tenement of Houses consisting of 4 Houses whereof 2 Houses are fronting the High Street and Church Yard and extend 87 Feet in length, and the other 2 Houses with a Stable attached

1909.

fronting Dog Street running from the Cross of Dornoch to the north, with Garden ground behind said Houses, extending 170 Feet in length along Dog Street, and bounded on the south by said High Street and Church Yard, on the west by Dog Street and on the north by a Street or Road leading to the Burn or Water of Dornoch, all in Burgh and Parish of Dornoch, and which subjects are described in Decr. of Adjud. referred to as Tenement of Houses, Yard, Kiln and Byre, with a new House, which Tenement runs from the easter side of said Street from the Cross and has the Cross and Church Yard to the south, Tenement of land with Garden adjacent thereto on which Tenement of land a Dwelling House was erected, bounded at the south by the Church Yard and at the north by the Vennel leading from the North Street to the Water of Dornoch, in Burgh of Dornoch and Earldom of Sutherland; part or Pendicle of the lands and Barony of Skibo, to the west of the Glebe and close to the Town of Dornoch called Sandy Croft or Captain's Park, with the Pasture or waste ground attached thereto, being its share of the Commonty of Lonemore of Dornoch, Lot No. 17 of the Loanmore of Dornoch, intersected by the Public Road from Dornoch to the Meikle Ferry, being the allotment of Moss assigned to the Estate of Skelbo in right of the lands of Cuthill by Decr. of Division of the Loanmore of Dornoch, and lands of Bishopfield adjacent to the Burgh of Dornoch, and to the east thereof, all in Parish of Dornoch; small Croft of land and Garden and 2 Dwelling Houses thereto adjoining, which Garden and Houses are in the east end of the Burgh of Dornoch, bounded at the west by the Street leading to the Shore and close to the River of Dornoch; Piece of land called Kilncroft to the north west of the Town of Dornoch, and which Garden, Houses and Croft of land are described as Tenement or Dwelling House and Yard at the back thereof, at the east end of the Burgh of Dornoch, opposite the Little Bridge of said Burgh, Croft of land called Croftmore, in Burgh of Dornoch; Piece of land known by the name of Croftkeil, to the north west of the Town of Dornoch, and bounded at the south by the Road from Dornoch towards Pronsie, with the Houses and Garden belonging to said Piece of ground or Croft, close to and on the west side of the River of Dornoch; Piece of land called Martins Croft, with Houses thereto belonging on the east side of the Burgh of Dornoch, said Croft being bounded on the east by the Links of Dornoch; and another small Croft of the Sowing of about 2 Pecks following Martins Croft, close to said Links of Dornoch which bounds it on the north and east, and the Houses which follow said two last mentioned Crofts are bounded at the west by the Street from the Bridge to the Shore of Dornoch, all said lands, Houses, Gardens and others before mentionedlying nigh to and within the Burgh of Dornoch, liberties thereof and Parish of Dornoch, with proportion of common Pasturage in part of the Lonemore of Dornoch still undivided; Croft of lands called Croft Neil, at the west part of Dornoch, and two Crofts of land, one called Croft Culloch having the Links of Dornoch at the east, and the other called Croft Mattoch, having the King's Commongate at the east, in Burgh of Dornoch and Parish thereof; Tenement or Manse and Yards in the west end of the Burgh of Dornoch, having at the south the Kings Street, with Croft of land of 6 Bolls pay called Croftnacalloch on the west end of the Burgh of Dornoch, being part of the Dean of Caithness lands, and commonly called the Parsonage of Clynes Manse and Crofts, in Parish of Dornoch; Crofts and Platts of land of old consisting of 2 Bolls pay bear Sowing, and Teinds, called the Rector or Dean of Canasby's Crofts, and now called the lands and Place of Westfield, with Houses, Barns, Byres, &c., in Earldom of Sutherland and Parish of Dornoch; Croft of land consisting of 2 Bolls pay, in Territories of Burgh of Dornoch; Tenement, Office Houses and Yards, in Burgh of Dornoch, on the north side of the Churchyard, with proportional part of the Commonty of Lonemore; new Tenement of land, with Houses, Barns, Byres, &c., on the south east part of the Burgh of Dornoch, and bounded on the north, south and west parts by the Commongate or High Road; Kiln Tenement and Yard, and Piece of Garden ground called the Pipers Garden. all on the east side of the Public Street of Dornoch, and now bounded on the north by the Churchyard and Street, on

by the of De forme House House the M Venne both t by the and th  $\mathbf{Dwell}$ adjoin and Ya or Ros at the House from t Burgh Garret Dorno Tenem ward o ing the of the princi belong Dwelli said ha to nor 42 Yai in Bur thereor Stable the top Dwelli by the Garde to the  $\mathbf{Cross}$ 6 Firld to the end ru about 140 Fe by the Road of the Ri Larech sisting of Do leading Yard d  $\mathbf{from}$ Laroch before House  $\mathbf{south}$ therein at one House leading Dorno School Main S and Pa thereo said s Yard a parts t at the parts ( thereo: bound the sou Dorno bound Churc Passag

the east by the River or Burn, on the south by the Koad leading from the Street to the River and on the west by the Public Street, in Burgh and Parish of Dornoch; Tenement of land, with Garden adjoining, bounded at the east by a Vennel or Street and at the north by the Vennel, leading from the east by the Gate leading to the Castle Close, in Burgh of Dornoch and Earldom of Sutherland (under exception); House or Tenement of land, bounded at the north by the Broken Kirk of Dornoch, and at the west by the common Causeway, in Burgh and Parish of Dornoch; Tenement or half Tenement of land, large House, Garden or Yard and Barn at the back thereof, with small House at the end of same, &c., in Burgh of Dornoch; Piece of ground, with Houses thereon, being 2 Dwelling Houses and 2 Shops lying contiguous in Royal Burgh of Dornoch, and bounded on the east partly by the common Road leading from south to north and on the south by the Street or Highway, formerly the Public Road through said Burgh, with Teinds; Laroch of House, measuring 64 Feet in length, &c., in Burgh of Dornoch, and half of vacant ground at the back and to the north thereof, bounded at the west by the small Vennel leading from the Main Street towards the School House of Dornoch, and at the south

Ĩ.

#### Churcl Passag Suther of Cou Aug. 1 tion a tioned Edinbu

83 Duplic in Pet GOWI alia, aj Aug. 1 in the as the and ex

of Dornoch, in Burgh of Dornoch; Tenement consisting formerly of 2 small Dwelling Houses, and now of a Dwelling House on the eastern part thereof, and the Laroch of another House, bounded at the south by the Road or Street leading to the Manse and Shore of Dornoch, at the east by the Street or Vennel which leads from the Public Street and Kirk Yard to both the Castle Close and Manse of Dornoch, and at the north by the Public Street through the Town betwixt said Tenement and the Kirk of Dornoch, in Burgh and Parish of Dornoch; Dwelling House, and another Dwelling House attached and adjoining thereto at the west, with Barns, Byres, Stables, &c. and Yard thereto belonging, bounded at the north by the Street or Road passing by and immediately close to the Church Yard, at the south by the Vennel leading close by the north side Houses of the Castle Close and on the west by the Street from the Church Yard to the Manse and Shore of Dornoch, in Burgh and Parish of Dornoch; House of two Stories and Garrets, on the south side of the Church, in Royal Burgh of Dornoch, with Teinds; half of principal Dwelling House or Tenement of land, with half of Yard immediately to the eastward of said House, said half or part of the Yard comprehend. ing the half of that portion of Garden ground lying to the east of the little House or Tenement at the north end of said principal Dwelling House, with the half of the Midden Place belonging to said principal Dwelling House, said principal Dwelling House extending  $12\frac{1}{2}$  Yards from south to north and said half of the Yard extending 151 Yards in length from south to north, and said Yard and Tenement of land lying in breadth 42 Yards, and bounded at the south by the Kings High Road, in Burgh and Parish of Dornoch; Tenement of land and Houses thereon, described as a Tenement of land, ruinous House or Stable, Garden, &c., bounded at the north by the High Road at the top of the Garden Dykes, in Burgh of Dornoch; principal Dwelling House, in Burgh of Dornoch, bounded to the south by the Tolbooth and old Schoolhouse of said Burgh; and Garden at the back of said principal Dwelling House, bounded to the east by the High Street running to the north from the Cross of Dornoch, Croft of land called Croftooland, being 6 Firlots running east and west, the east end thereof running to the High Road from Dornoch to Achlean and the wester end running to the High Road leading to Balloan, in and about said Burgh of Dornoch; House and Garden extending 140 Feet in length from north to south, bounded on the north by the Church Yard and Street and on the south by the new Road or Street leading from the west through the Burgh to the River or Burn, in Burgh of Dornoch and Parish thereof; Larcch of House on which a Dwelling House was built, consisting of 47 Feet in length, &c., at the west end of the Burgh of Dornoch, and bounded at the north by the back Vennel leading from the Main Street at the west towards the Church Yard of Dornoch, and at the south by the High Street leading from the west to said Church Yard, in Burgh of Dornoch; Laroch of a Byre immediately at the east end of the House before mentioned measuring 21 Feet in length eastward, with House thereon; Laroch of House immediately opposite the south side of said Byre, with privilege of Midden Place, as therein mentioned, and House on which a Barn and Stable at one time stood, measuring in length 32 Feet, said Larochs, Houses, &c. being bounded at the west by the small Vennel leading from the Main Street towards the Schoolhouse of Dornoch, at the north by the Street or Vennel leading by the Schoolhouse into the Churchyard and at the south by the Main Street leading from the west into said Burgh, in Burgh and Parish of Dornoch; Tenement of land, with Houses, &c. thereon, bounded at the east by the Burn of Dornoch, or as said subjects are described as Tenement of land, Kiln and Yard adjacent thereto, in Burgh of Dornoch in the north east parts thereof, and bounded betwixt the Kirkyard of Dornoch at the south and the common Vennel at the north and east parts (under exception of 2 Dwelling Houses at the north end thereof); Laroch of House and Spot of ground adjoining, bounded at the east by the Water or River of Dornoch, and at the south by a Vennel leading to said Water, in Burgh of Dornoch; and Tenement of House and Garden adjoining, bounded at the east by a Vennel leading down from the Church Yard of Dornoch, and at the north by the Street or Passage to the south, in Burgh of Dornoch and Earldom of Sutherland (under exceptions). Dated 4th, and with the Decr. of Court relative thereto, recorded in Register of Entails 30th Aug. 1909; with Warrant of Registration thereon, for preservation as well as for publication, on behalf of said first mentioned Duke and Earl. Presented by J. A. Watson, Writer, Edinburgh. (See Ross AND CROMARTY.) Lib. 41. 169.

by the High Street leading into the Burgh and Church Yard

thereon, on behalf of said Duke and Earl. Presented by J. A-Watson, Writer, Edinburgh. (See Ross AND CROMARTY.) Lib. 42. 3.

84 (No. 3) Sept. 8. 1909. 2-3. Instrument of Disentail by CROMARTIE SUTHERLAND LEVESON GOWER, DUKE AND EARL OF SUTHERLAND, K.G.,-of the lands, Milns, Fishings, Teinds and others comprehending and constituting the Estate and Country of REAY (with the exception of the Barony of Farr), in the County of Sutherland or in the County of Caithness, viz., the Town and lands of RIBIGILL, Miln and Miln lands thereof, Keanlochmore, Keanlochbeg, Mussal, Dalkeapach, Handryer, Arnaboll and Salmon Fishings on the Water of Drietary, Hunlourn, Miln and Miln lands, Eriboll, Strathbeg, Handchoirie, Houp and Salmon Fishings thereof, Forest and Forest lands of Diriemore and Forest Towns of Auldinnie and Loane, and Salmon Fishings thereof on the Water of Garnrone, Ardbeg, Ardmore, Keanlochbervie, Alschourbeg, Alschourmore, Caru-manoch, Sandwood, Kearvag, Havesh, Keoldale and Salmon Fishings in Water of Duirness and Cruives thereof, Crangillicle, Borlie, Slamaness, Balnakill, Forret, Gavell, Crossbell, Balnamulick, Sandgayes, Handhoan, Rispyne, Fraskill, Strathmelness, Melness, Milns and Miln lands of same, Handgyle, Scorlumy, Strathtongue, Caldabacklie, Tongue, Miln and Miln lauds thereof, Kirkaboll, Scrabuster, Kinniesaide, Releyden, Oldlanguart, Torrantarrow, Lettermore, Borgiemore, Torrisdale, Skerra, Handroyan and Handcolme, lands of Edderachilles, with Pertinents thereof, viz., lands of Fenziedailles, Saxfurd or Saxford, with Salmon Fishings of same, Scoriebeg, Scouriemore, Caldstroam and Island of Handa, Teinds of the lands and Barony of Ardurness, viz., of the lands of Galdwall, Kealdale, Cramugacle, Gerrongarve, Terragavich, Carumanoch, Boroly, Slaness, and Salmon Fishings on the Water of Avongaronne and Sandwood, and Salmon Fishings on the Water of Ardurness and Fishing of Cruives thereof, with the Miln. &c. of same and of the Island of Hoa and other Islands there, with Seaports of the lands and others before mentioned, and all other Fishings of same as well in Fresh as Salt Waters, and lands of Sandwood, Alschourbeg and Alschourmore, with Milns, Fishings, &c. (under exception of parts thereof, described in Instrument of Disentail by said Duke and Earl, recorded in this Register 8th Jun. 1900). Dated 4th, and, with the Decr. of Court relative thereto, recorded in Register of Entails 30th Aug. 1909; with Warrant of Registration thereon, for preservation as well as for publication, on behalf of said Duke and Earl. Presented by J. A. Watson, Writer, Edinburgh. (See CAITHNESS.) Lib. 42. 7.

85 (No. 4) Sept. 8. 1909. 2—3. Duplicate Extract Decr. by The Lords of Council and Session, in Petition of CROMARTIE SUTHERLAND LEVESON GOWER, DUKE AND EARL OF SUTHERLAND, K.G., inter alia, approving of the Instrument of Disentail by him, dated 4th Aug. 1909, of the Estate and Country of REAY, in County of Sutherland (so far as the same has not already been disentailed). Dated 26th, and extracted 30th Aug. 1909; with Warrant of Registration thereon, on behalf of said Duke and Earl. Presented by J. A Watson, Writer, Edinburgh. (See CAITHNESS.) Lib. 42, 10.

86 (No. 1) Sept. 10. 1909. 1-2. Assig. by Trustees for GEORGE GRANVILLE SUTHER-LAND LEVESON GOWER, MARQUESS of STAFFORD, residing at Dunrobin Castle, Golspie, eldest son of Cromartie Sutherland Leveson Gower, Duke and Earl of Sutherland—*To* said George Granville Sutherland Leveson Gower, Marquess of Stafford,—of Bond (dated 14th Feb., and recorded in this Register 1st Mar. 1895) for £30,526, 1s. 3d., by said Duke and Earl, to Trustees of George Granville William Sutherland Leveson Gower, Duke and Earl of Sutherland,—and also the lands, Milns, Fishings, Teinds and others, comprehending and constituting the whole Estate and Country of REAY (under exceptions). Dated Aug. 31 and Sept. 8 and 9, 1909; with Warrant of Registration thereon, on behalf of said Assignee. Presented by Thos. Leadbetter, Writer, Edinburgh. (See CAITHNESS.) Lib. 42. 15.

83 (No. 2) Sept. 8. 1909. 2—3. Duplicate Extract Deer. by The Lords of Council and Session in Petition of CROMARTIE SUTHERLAND LEVESON GOWER, DUKE AND EARL OF SUTHERLAND, K.G.,—inter alia, approving of Instrument of Disentail by him, dated 4th Aug. 1909, of The EARLDOM and Estate of SUTHERLAND, in the Counties of Sutherland and Ross and Cromarty (so far as the same has not already been disentailed). Dated 26th, and extracted 30th Aug. 1909; with Warrant of Registration 87 (No. 2) Sept. 10. 1909. 1-2. Assig. by Trustees for GEORGE GRANVILLE SUTHER-LAND LEVESON GOWER, commonly called the MAR-QUESS OF STAFFORD, residing at Dunrobin Castle, Golspie, eldest son of Cromartie Sutherland Leveson Gower, Duke and Earl of Sutherland—*To* said George Granville Sutherland Leveson Gower, Marquess of Stafford,—of, to the extent of £56,683, 18s. 9d., Bond (dated 14th and 23rd Feb., and recorded in this Register 1st Mar. 1895) for £70,841, 1s. 3d., by said Duke and Earl, to Trustees of George Granville William Sutherland Leveson Gower, Duke and Earl of Sutherland,-and also the Earldom and Estate of SUTHERLAND, in Counties of Sutherland and Ross and Cromarty (formerly in Counties of Sutherland and Ross) as described in Disp. and Deed of Entail by said last mentioned Duke and Earl, recorded in the Division of this Register applicable to the Counties of Sutherland and Ross 5th Nov. 1878, and in which said lands and others were declared to be designed and known by said name of the Earldom and Estate of Sutherland (under exceptions). Dated Aug. 31 and Sept. 8 and 9, 1909; with Warrant of Regis-tration thereon, on behalf of said Assignee. Presented by Thos. Leadbetter, Writer, Edinburgh. (See Ross AND CROMARTY). Lib. 42. 21.

88 (No. 1) Sept. 16. 1909. 3-4. Disp. and Deed of Entail by CROMARTIE SUTHERLAND LEVESON GOWER, DUKE AND EARL OF SUTHERLAND, K.G.—To himself,—of (Primo) the Title, Honour and Dignity of EARL OF SUTHERLAND and THE EARLDOM OF SUTHERLAND, and lands of said Earldom, with the Castle of DUNROBIN, and Milns, Salmon and other Fishings in Salt and Fresh Waters, and Teinds, 1 Davoch of land of Knockfyn, Davoch of land of Fries, Davoch of land of Swyisgill, Davoch of land of Kyndbrash, 2 Davochs of land of Kildonan, 2 Davochs of land of Dwrieboile, Davoch of land of Balnivalensh, and Davoch of land of Helmsdale, with the Pendicles called Achdaales, lands and Barony of Farr with the Waters and Salmon Fishings thereof, lands of Armadale and Strathie with the Waters and Salmon Fishings of same, Kenowie, Kynald, Golspietour, Dalred, Cattach, Bronach, Killicalumkill, Davoch Lochnaver, Davoch Ereboll, 2 Penny land of Strone, the Island of Sanda, viz., 3 Penny land in same Island of Croya, extend-ing to a 2 Penny land, lands of Melness and Houp with the Waters and Salmon Fishings thereof, Galdwell, Balnakale, Skelpick, Monadaill, Meikle Grube, Little Grube, Syre, Carnochy, Invernaver, Thoirsdale, with the Waters and Salmon Fishings of same, Meikle Borg, Little Borg, Kirkboll, Toung, Scrabister, Kenyside, Kinloch, Edderdawchoillis, the Water of Thoirsdale with Salmon Fishings of same, Achow-ness, Clybrick, Langwall, Royiswall, Saygill, Arnadaill, Skerray, Letter Loyall, Letter Windie, Shear, Arnaboll, Hundland, Strathorsdaill, Island of . . . . . , the Milus of Toung, Farr and Kynnald, with Milns, Salmon and other Fishings in Salt and Fresh Waters, and Teinds, all united to said Earldon of Sutherland, and all united in one free Regality, with the Burgh of Barony and Regality of Inverbrora, lands and Baronies of Ardurness, comprehending Town and lands of Galdwall, Kauldeale, Granatche, Borrolie, Slaness, Astlairmore, Astlairbeg, Sandwatt, Terragavish, Carnamannoch, Carngarrow with the Waters of Aurngarrow and Sandwatt, with Salmon Fishings, Milus and Alehouse thereof, the Island of Hoa and other Islands there, with Havening Places in the lands and Islands before mentioned, Salmon Fishing of the Water of Laxford, Salmon Fishings of Ardurness and Crora and Cruive Fishing thereof, with the Fishings of the same as well in Salt as Fresh Waters, and Teinds of said lands, with Milns, &c. thereof, lands of Kilmallie, Kirkton, with the Pendicles thereof called Achnacalzie and Crofts thereof, with Teinds, lands of Skibo Mains, with the Pendicles called Braymart, the east part of Skibo Dowcot, lands and Alehouse thereof, lands of Wester Skibo, lands of Ullestie, Ardalles, Auchvaich, with the Pendicles called Auchgormeliet and Auchincolas, lands of Sythera, with the Croft called Tyklyb, lands of Davochfyne, Drundevan, Ferritoun of Portnacoulter, with the Boat and Passage thereof, the Miln of Skibo, and Miln-lands, Crofts and Alehouse of same, the Palace of Dornoch, with the Crofts, Acres and Tenements thereof. Town and City of Dornoch, with Houses, Yards, Acres, &c. thereof, the Ward called the Bishops Ward and lands called Ernoch, with the Moss called Bishops Moss and all other Mosses pertaining to the Bishoprick of Caithness, with the Miln of Dornoch and Miln Crofts thereof. &c., lands of Rogartmore, with Miln, Miln lands, Alehouse, &c., lands of Skail and Regoboil, with Teinds, &c., in Diocese of Caithness; lands called Charterfield otherwise Auchinchanter, in Barony of Skibo and Dornoch, and Town and lands of Auchindeans, and half Town and lands of Clyne, Kirktown, with Teinds, in Deanry and Diocese of Caithness; lands and Barony or reputed Barony of Assint or Assin, comprehending the Towns, lands and others after mentioned, viz., Glenlerach, Nedd, Trumpack, Culkein, Ulbonny, Unlapoll, Cromald, Andneachie, Elphin, Knockan, Leadbeg and Miln thereof, Leadmore, Riencreich, Stronchrubie, Douchlash, Drumswardalen, Knockineach, Inverkirkhag, Culacks, Fillin, Inverbadidaroch, Airdraw, Torbreck, Assintbeg, Lochbamich, Auchineloich, Clashmore, Bracklich, Oldinnie and Islands of Ellandura and Ellanchrona belonging to same, Stoir, Clachtoll, Clashneshie and Mill thereof. Auchnacarnoch, Ardvair, Rientrade, Auchmore, with Tuimore and Poulheargan, being Pendicles of same, Cullin, Camore, two Tubegs, Inchnadamph and Edrachalda, and Miln thereof, and Mills, Miln lands, &c. of same, and Salmon and other Fishings in Salt or Fresh Waters, Creeks, Havens, Harbours, &c. of said old and reputed Barony of Assint, in Parish of Assint, with Teinds; Town and lands of Sydra, and Miln Town

thereof, Davochfyne, Shealings and Grazings of same, in Earldom of Sutherland and Parochines of Dornoch and Rogart; Town and lands of Drumdivan, in Parish of Dornoch; half Davoch lands of Auldabreck, in Parish of Lairg; Town and lands of Auchlyne, Town and lands of Tacklyne, the Manor Houses, Yeard and Croft of the Dean of Caithness, in Burgh of Dornoch; Tenement of land, with Yeard and Kiln in Dornoch, and Town and lands of Rhyne, in Parish of Rogart, and Teinds, &c.; Town and lands of Rogartmore, with Miln thereof and Miln lands, Salmon and other Fishings, &c. of same, in Earldom of Sutherland and Parish of Rogart, lands of Little Torboll, Auchachinal, Easurick, Terrorefullock, Achladuick, &c.; lands of Michaelwells, Croftinigiduck, and other lands and Crofts in and about the Town of Dornoch belonging to the Estate of Little Torboll, and lands of Dalmore, &c., in Parish of Dornoch, with Teinds, lands and Estate of Clyne, comprehending Towns and lands of Clynleish, Drumnacroy, Ardachy, Dalchallum, Brora, on the east side of the Water thereof, Kirktown of Clyne, and Milntown of Clyne, Miln of Clyne, with Miln lands, &c., and lands of Auchindavet, in Parishes of Clyne and Kildonan, 1 Davoch land of Kilfedderbeg in Strathbrora, with the Shealings thereof called Putenarb, Kulzean, Tornachinan, &c., in Parish of Clyne, Town and lands of Pitgrudie, &c., in Parish of Dornoch, and that Croft of land called Croft Maddock to the east of the Town of Dornoch, with the Gallowhill north thereof; large Dwelling House or Tenement of Houses called Provost Manson's House, with Office Houses and Gardens belonging thereto, other Houses near same, and a Yeard called the Bridge Yeard, in Burgh of Dornoch, &c., with Teinds; lands of Cambusavie, with the Pertinents thereof, called Cambusmore and Blackstones. in Parish of Dornoch, Town, lands and Barony of Skelbo, with the Castle, Tower, Fortalice or Manor Place of Skelbo, with the Mains, Mills, Mill lands, &c. thereof, Town and lands of Easter Skelbo, Town and lands of Coull, Eallutter, Crockgrass, Middle Skelbo, Auchindrew, Cubaig and Balvraid; Towns and lands of Grudie, Pitgrudie, Braegrudie, Craigie, Carrockmair, Kirrienamain, Langwell, Wester Aberscross, Easter Abercross, Meikle Torboll, and Mill, Mill lands, &c. thereof, Little Torboll, Dalnamain and Brae thereof, Auchinduick, Invershinn, Meikle Balblair, and Towns and lands of Avelicks, Mill, Mill lands, &c. thereof; Towns and lands of Pronsie, Castle Pronsie, Pronsiecroy and Pronsienain, Nether Pronsie, Kinicauld; Town and lands of Blairish, and Mill thereof; Town and lands of Siberscross; Town and lands of Alimoil, Little Rogart, Knockarthur, Moriness, Morrich, Pittentrail, Pitfuir, Blairish, Leadie, Cainy and Kilfedder, Rearquhar, Auchosnich and Ausdale, Auchincloich, Meikle Balblair and Balchraggan, with Mills, Mill lands, Fishings, &c., in Parishes of Dornoch, Golspy, Clyne, Creech, Kildonan and Rogart, and the Towns, lands and Barony of Farr, comprehending the Towns and lands of Armadale and Strathie, with the Salmon Fishings thereof, as said Towns, lands and Fishings are described as the Town and lands of Strathie, with the Grazings of Menlantea, Baddandow, Kearloch, Strathy, Kearloch, Shellach, Torranascry, Baddy and Loanaclack, with the Salmon Fishing on the Water of Strathy, Balblair, Gairsaig, Strathyhead, Auldimuln, Balligill, Milntown, with the Miln thereof, Dalvait, Daldibagg and Miln thereof, Town and lands of Daltine, Bowside, Ballangwell, Braerathy, Town and lands of Armadale, with the Pendicles of Ishumait and Auldiport, Braulmiln of Armadale, and Salmon Fishings thereof, Town and lands of Portskerra, Halladale, with the Salmon Fishing and Miln thereof, with the Harbours and Fishings of said lands, &c., all in Parishes of Farr and Reay; Strathhaladale, comprehending the lands of Galdwall, Balnahyglash, with the Salmon Fishings of same, or as said lands of Stathhaladale are described as the lands of Lower Hallowdale, with the Salmon Fishings of same, said lands comprehending the lands of Kirktown, Achondrigill, lands of Achowcamscaig, Melvick, Tore, Townwer, Golval, Corkall, Evachmore, Dispolly, Coringill, Island Spurian, Cluchulagach, Kiegarry [Kilgarry], Evacharoy, &c., in Diocese of Caithness, Barony of Strathnaver and Parish of Reay, with Teinds; lands of Bronach, Delrit and Cattach, in Diocese of Caithness and Sutherland. the Penny land of Ardbeg, being part of the Barony of Farr, in Barony of Farr; those Grazings part of the Estate of Reay, being parts of the lands of Torrisdale, Borgiemore and others. in Parish of Tongue, including the Grazings of Islandgoul, the Green of Torrisdale, the west side of Drumcleiff, Baddinadamph, Aultan Roy, Eliginara and part of Poole, and also including the Grazings of Knocknamoine, Achoristomnue, Baddinafaud, Badinacrubaig, Dalness, Auchnatoule, Dalnalaine, Ellanreaich, Ellananune, Loanbaddinadamph and Malvaich; the lands of Bighouse, the two Trontaills, viz., Trontailmore and Trontailbegg, and lands of Forseis, viz., Forsinain and Forsinaird, with Mill lands, Milns, Salmon Fishings, &c., in Strathhalladale, in Diocese of Caithness and Parish of Reay; Towns and lands of Linsetcroy and Linsetmore; Town and lands of Douchally; Town and lands of Inveran, &c., and the Wood of Glenshin, with Mills, Fishings, &c., in Parish of Creech; or as said lands are described as Town and lands of Inveran, and Mill of same, &c., and Pertinents of said lands, viz., Glenshinn, with the Woods thereof, Garwald and Finald, Town and lands of Linset-croy and Linsetmore, and Woods thereof, with the Pendicle called Douchally, and lands and Grazings of Creechmore, with Mills, Mill lands, Salmon Fishings, &c.,

Silve and and (I.) with Rega in D Leve Gen Bigh land Duk  $\mathbf{the}$ othe Con said of F the tion or as said lands and others are otherways described in more recent Charters, &c. thereof, as Town and lands of Creechmore, Creechblair, Riefinnach and Badercowie or Baderlowie, Carris or Camis, with the Woods and Pasture of Leadmore and Shealing of Torbreck, &c., comprehending portion of land allotted to said lands by Decr. in process of Division of Commonty; or as said whole lands and others are described as Town and lands of Creechblair, Riefinnach, Badercowie or Baderlowie and Carris, and Wood and Pasture of Leadmore and Shealing of Torbreck, with Fishings, &c., and Teinds; half of the Salmon Fishing and Water of Shinn, with a fourth part of the Salmon Fishing on the Linn of same; the Salmon Fishing of half of the Water of Shinn and of the Linn of same; the Salmon Fishing of the Coble of and on the Kyle of Oykell, with half of the Water and of the Linn of same, and of the Coble Fishing on said Kyle, with the Corff Houses thereof; fourth part of the Salmon Fishings of the Linn of the Water of Shinn, with said fourth part of said Linn, in Parish of Creech, which Fishings or part thereof were more anciently described and known by the name of the Salmon Fishing of the Water of Invershinn and Linn thereof, with the Fishing of Makell on the Water of Oykell, and which Fishings are now described as the Salmon Fishing on the Water and Linn of Shinn and Miln of Invershinn, &c.; or as said whole Fishings and others are described in Disp. referred to as the Salmon Fishings of and on the Water and River of Shinn and of and on the Lynn of said Water, with said Lynn, and the Salmon Fishing of the Cobles of and on the Kyle of Oykell, with power of erecting Cruives in and on said Water, &c., with the Corff House of said Salmon Fishing, and the Corn Mill on the ground of the lands of Invershinn, with the Dam and Water draughts thereof from the Water of Shinn or otherwise, Miller's Houses and Yards of same, with that Croft or particate of land called the Alehouse Croft, &c., with heritable attolerance of Feal and Divot, Earth and Stone on the ground of said lands of Invershinn for repairing said Mill, &c.; lands and Barony or reputed Barony of Assint or Assin, comprehending Towns, lands and others, viz., Glenlerach, Nedd, Drumpach, Culkein, Sayne, Unlapool, Cromald, Auldneachie, Elphin, Knockan, Leadbegg and Miln thereof, Leadmore, Riencreich, Stronchrubie, Douchlash, Drumswardalen, Knockmeach, Inverkirkhag, Culacks, Fillin, Inver Baddidarroch, Airdrow, Torbreck, Assintbeg, Loch-bainick, Auchmelvich, Clashmore, Bracklich, Oldinnie and the Islands of Ellandura and Ellanchrona pertaining thereto, Stoir, Cleschtoll, Clashneshir and Miln of same, Auchnacarnan, Ardvair, Rientrade, Auchmore, with Triemoir and Toulheargan as Pendicles thereof, Cullin, Camore, two Tribegs, Inchnadamph and Edrachalda and Miln of same, and Milns, Miln lands, Salmon and other Fishings as well in Salt as in Fresh Waters, Bays, Harbours, &c. of said ancient or reputed Barony of Assint or Assin, in Parish of Assint, with Teinds, Towns and lands of Kilnabraren, Carrol and Killicallumkill, with Milns, Mill lands, Fishings, &c., in Earldom of Sutherland and Parish of Clyne, Town and lands of Leattie, with Fishings, &c. in Earldom of Sutherland and Parish of Rogart, Town and Mains of Uppat, Manor Place thereof, and Pendicles thereto belonging called Strathsteven and Sputtie, with the Miln thereof, Miln lands, &c., in Earldom of Sutherland and Parish of Golspie, the 2 Davach lands of Embo, with Mills, Fishings, Boats, Fisheries, Fish Towns, &c., lands of Hilltown and Auchintreasurer, &c., in Parish of Dornoch, parts of the Estate of Skibo, viz., the 3 Penny land of Langwell, &c., in Earldom of Sutherland,—and so far as in the County of Sutherland, the Salmon Fishings in the Kyle of Sutherland, known as the Culrain Fishings, being the Salmon Fishings on said Kyle of Sutherland on the south side thereof from a point opposite the influx of the Water of Casley on the west to the east march of the Estate of Culrain on the east and on the north side of said Kyle from the influx of the Water of Casley on the west to the eastern boundary of the old Aldertree Shot on the east, in Parishes of Kincardine and Creich, with Teinds, as said Salmon Fishings are otherwise described as the Salmon Fishings of Kilmachalmacks on the Kyle of Oykell on both sides of same, and the Salmon Fishings pertaining to the Town and lands of Rilony commonly called Easter Achnagart, and the Salmon Fishings on the Kyle of Oykell formerly pertaining to the lands and Estate of Culrain (under exception and reservation); also all Mines of Gold, Silver and Lead within the Earldom and Estate of Sutherland, and Lordship and Country of Reay, belonging to said Duke and Earl, which Earldom and Estate of Sutherland comprises (I.) the Earldom of Sutherland, and lands of said Earldom, with the Castle of Dunrobin, and the Burgh of Barony and Regality of Inverbrora and others, being the lands described in Decr. of Sp. Serv. of George Granville William Sutherland Leveson Gower, Duke and Earl of Sutherland, recorded in General Register of Sasines 20th Dec. 1861, (II.) the lands of Bighouse, Trontailmore and Trontailbeg and others, being the lands and subjects described in Sasine of said last mentioned Duke and Earl, recorded in said Register 23rd Sept. 1862, (III.) the lands and Barony of Assint, lands of Little Torboll and others, being the lands and subjects described in Writ of Cl. Con. to said last mentioned Duke and Earl, recorded in said Register 15th Oct. 1862, and (IV.) the lands and Barony of Farr, the lands of Strathy and Armadale and others, being the lands and subjects described in Sasine of said last mentioned Duke and Earl, recorded in said Register 3rd Oct. 1862,

and which Lordship, Estate and Country of Reay comprises the Towns and lands of Rebigill, Keanlochmore, Keanlochbeg, Eriboll, the Forest of Diriemore and the lands of Tongue and others, being the lands and subjects described in Disp. and Deed of Entail in favour of said last mentioned Duke and Earl, registered in said Register 20th Dec. 1861; Tenement of land, Kiln and Yard adjacent thereto, in Burgh of Dornoch, in the north east part thereof, bounded betwixt the Kirkyard at the south and the common Vennels at the north and east; Tenement of land, Yard and Pertinents thereof, bounded on the east with the River of Dornoch and on the north by a Vennel that comes to the Ford of said Burn or River, in Burgh and Parish of Dornoch; Croft of land called Goose Croft consisting of a Bolls sowing (and in warrandice Croft of land called Kiln Croft consisting of 2 Bolls sowing), in Burgh of Dornoch; Croft of land called Croft Peddie, consisting of 6 Firlots sowing, in Burgh of Dornoch and Parochine thereof; principal Dwelling House in Dornoch, Kiln and Yard with Crofts of land, viz., Croft of land called Croft Loan in Baloan, consisting of 3 Firlots sowing of Bear and another Croft of land be-east the Town of Dornoch in Bishopfield, called Croft Calloch, consisting of other 3 Firlots sowing but redeemable said Croft Loan, Croft Calloch, House, Kiln and Yard as therein mentioned; Tenement of Houses consisting of 4 Houses whereof 2 Houses are fronting the High Street and Church Yard and extend 87 Feet in length, and the other 2 Houses with a Stable attached fronting Dog Street running from the Cross of Dornoch to the north, with Garden ground behind said Houses, extending 170 Feet in length along Dog Street, and bounded at the south by said High Street and Church Yard, at the west by Dog Street and at the north by a Street or Road leading to the Burn or Water of Dornoch, all in Burgh and Parish of Dornoch, and which subjects are described in Decr. of Adjud. referred to as Tenement of Houses, Yard, Kiln and Byre, with a new House, which Tenement runs from the easter side of said Street from the Cross and has the Cross and Church Yard to the south, Tenement of land with Garden adjacent thereto, on which Tenement of land a Dwelling House was erected, bounded at the south by the Church Yard and at the north by the Vennel leading from the North Street to the Water of Dornoch, in Burgh of Dornoch and Earldom of Sutherland; part or Pendicle of the lands and Barony of Skibo, to the west of the Glebe and close to the Town of Dornoch called Sandy Croft or Captain's Park, with the Pasture or waste ground attached thereto, being its share of the Commonty of Lonemore of Dornoch, Lot No. 17 of the Loanmore of Dornoch, intersected by the Public Road from Dornoch to the Meikle Ferry, being the allotment of Moss assigned to the Estate of Skelbo in right of the lands of Cuthill by Decr. of Division of the Loanmore of Dornoch, and lands of Bishopfield adjacent to the Burgh of Dornoch, and to the east thereof, all in Parish of Dornoch; small Croft of land and Garden and 2 Dwelling Houses thereto adjoining, which Garden and Houses are in the east end of the Burgh of Dornoch, bounded at the west by the Street leading to the Shore and close to the River of Dornoch; Piece of land called Kilncroft to the north west of the Town of Dornoch, and which Garden, Houses and Croft of land are described as Tenement or Dwelling House and Yard at the back thereof, at the east end of the Burgh of Dornoch, opposite the Little Bridge of said Burgh, Croft of land called Croftmore, in Burgh of Dornoch; Piece of land known by the name of Croftkeil, to the north west of the Town of Dornoch, and bounded at the south by the Road from Dornoch towards Pronsie, with the Houses and Garden belonging to said Piece of ground or Croft, close to and on the west side of the River of Dornoch; Piece of land called Martins Croft, with Houses thereto belonging on the east side of the Burgh of Dornoch, said Croft being bounded on the east by the Links of Dornoch; and another small Croft of the Sowing of about 2 Pecks following Martins Croft, close to said Links of Dornoch which bounds it on the north and east, and the Houses which follow said two last mentioned Crofts are bounded at the west by the Street from the Bridge to the Shore of Dornoch, all said lands, Houses, Gardens and others before mentioned lying nigh to and within the Burgh of Dornoch, liberties thereof and Parish of Dornoch, with proportion of common Pasturage in part of the Lonemore of Dornoch still undivided; Croft of lands called Croft Neil, at the west part of Dornoch, and two Crofts of land, one called Croft Culloch having the Links of Dornoch at the east, and the other called Croft Mattoch, having the King's Commongate at the east, in Burgh of Dornoch and Parish thereof; Tenement or Manse and Yards in the west end of the Burgh of Dornoch, having at the south the Kings Street, with Croft of land of 6 Bolls pay called Croftnacalloch on the west end of the Burgh of Dornoch, being part of the Dean of Caithness lands, and commonly called the Parsonage of Clynes Manse and Crofts, in Parish of Dornoch; Crofts and Platts of land of old consisting of 2 Bolls pay bear Sowing, and Teinds, called the Rector or Dean of Canasby's Crofts, and now called the lands and Place of Westfield, with Houses, Barns, Byres, &c., in Earldom of Sutherland and Parish of Dornoch; Croft of land consisting of 2 Bolls pay, in Territories of Burgh of Dornoch; Tenement, Office Houses and Yards, in Burgh of Dornoch, on the north side of the Churchyard, with proportional part of the Commonty of Lonemore; new Tenement of land, with Houses, Barns, Byres, &c., on the south east part of the

Burgh of Dornoch, and bounded on the north, south and west by the Commongate or High Road; Kiln Tenement and Yard, and Piece of Garden ground called the Pipers Garden, all on the east side of the Public Street of Dornoch, and now bounded on the north by the Churchyard and Street, on the east by the River or Burn, on the south by the Road leading from the Street to the River and on the west by the Public Street, in Burgh and Parish of Dornoch; Tenement of land, with Garden adjoining, bounded at the east by a Vennel or Street and at the north by the Vennel leading from the east by the Gate leading to the Castle Close, in Burgh of Dornoch and Earldom of Sutherland,-under exception of the following parts disponed to William Munro, viz., Tenement and Yard divided into two, on the east side of the Public Street of Dornoch, bounded at the north by the Church Yard and Street, on the east by the River or Burn and on the south by the new Road or Street leading to the River, also House or Tenement of land, bounded at the north by the Broken Kirk of Dornoch, and at the west by the common Causeway, in Burgh and Parish of Dornoch; and Tenement or half Tenement of land, large House, Garden or Yard and Barn at the back thereof, with small House at the end of same, &c., in Burgh of Dornoch; Piece of ground, with Houses thereon, being 2 Dwelling Houses and 2 Shops lying contiguous in Royal Burgh of Dornoch, and bounded on the east partly by the common Road leading from south to north and on the south by the Street or Highway, formerly the Public Road through said Burgh, with Teinds; Laroch of House, measuring 64 Feet in length, &c., in Burgh of Dornoch, and half of vacant ground at the back and to the north thereof, bounded at the west by the small Vennel leading from the Main Street towards the School House of Dornoch, and at the south by the High Street leading into the Burgh and Church Yard of Dornoch, in Burgh of Dornoch; Tenement consisting formerly of 2 small Dwelling Houses, and now of a Dwelling House on the eastern part thereof, and the Laroch of another House, bounded at the south by the Road or Street leading to the Manse and Shore of Dornoch, at the east by the Street or Vennel which leads from the Public Street and Kirk Yard to both the Castle Close and Manse of Dornoch, and at the north by the Public Street through the Town betwixt said Tenement and the Kirk of Dornoch, in Burgh and Parish of Dornoch; Dwelling House, and another Dwelling House attached and adjoining thereto at the west, with Barns, Byres, Stables, &c. and Yard thereto belonging, bounded at the north by the Street or Road passing by and immediately close to the Church Yard, at the south by the Vennel leading close by the north side Houses of the Castle Close and on the west by the Street from the Church Yard to the Manse and Shore of Dornoch, in Burgh and Parish of Dornoch; House of two Stories and Garrets, on the south side of the Church, in Royal Burgh of Dornoch, with Teinds; half of principal Dwelling House or Tenement of land, with half of Yard immediately to the eastward of said House, said half or part of the Yard comprehending the half of that portion of Garden ground lying to the east of the little House or Tenement at the north end of said principal Dwelling House, with the half of the Midden Place belonging to said principal Dwelling House, said principal Dwelling House extending 12½ Yards from south to north and said half of the Yard extending 15½ Yards in length from south to north, and said Yard and Tenement of land lying in breadth 42 Yards, and bounded at the south by the Kings High Road, in Burgh and Parish of Dornoch; Tenement of land and Houses thereon, described as a Tenement of land, ruinous House or Stable, Garden, &c., bounded at the north by the High Road at the top of the Garden Dykes, in Burgh of Dornoch; principal Dwelling House, in Burgh of Dornoch, bounded to the south by the Tolbooth and old Schoolhouse of said Burgh; and Garden at the back of said principal Dwelling House, bounded to the east by the High Street running to the north from the Cross of Dornoch, Croft of land called Croftooland, being 6 Firlots running east and west, the east end thereof running to the High Road from Dornoch to Achlean and the wester end running to the High Road leading to Balloan, in and about said Burgh of Dornoch; House and Garden extending 140 Feet in length from north to south, bounded on the north by the Church Yard and Street and on the south by the new Road or Street leading from the west through the Burgh to the River or Burn, in Burgh of Dornoch and Parish thereof; Laroch of House on which a Dwelling House was built, consisting of 47 Feet in length, &c., at the west end of the Burgh of Dornoch, and bounded at the north by the back Vennel leading from the Main Street at the west towards the Church Yard of Dornoch, and at the south by the High Street leading from the west to said Church Yard, in Burgh of Dornoch; Laroch of a Byre immediately at the east end of the House before mentioned measuring 21 Feet in length eastward, with House thereon; Laroch of House immediately opposite the south side of said Byre, with privilege of Midden Place as therein mentioned, and House on which a Barn and Stable at one time stood, measuring in length 32 Feet, said Larochs, Houses, &c. being bounded at the west by the small Vennel leading from the Main Street towards the Schoolhouse of Dornoch, at the north by the Street or Vennel leading by the Schoolhouse into the Churchyard and at the south by the Main Street leading from the west into said Burgh, in Burgh and Parish of Dornoch; Tenement of land, with Houses, &c. thereon, bounded at the east by the Burn of Dornoch, or as

Yard adjacent thereto, in Burgh of Dornoch in the north east parts thereof, and bounded betwixt the Kirkyard of Dornoch at the south and the common Vennel at the north and east parts (under exception of 2 Dwelling Houses at the north and cash thereof); Laroch of House and Spot of ground adjoining, bounded at the east by the Water or River of Dornoch, and at the south by a Vennel leading to said Water, in Burgh of Dornoch; and Tenement of House and Garden adjoining, bounded at the east by a Vennel leading down from the Church Yard of Dornoch, and at the north by the Street or Passage to the south, in Burgh of Dornoch and Earldom of Sutherland; (Secundo) the following lands and others so far as in the County of Sutherland, viz., the lands, Milns, Fishings, Teinds and others comprehending and constituting the whole Estate and Country of REAY (with the exception of the Barony of Farr), viz., the Town and lands of RIBIGILL, Miln and Miln lands thereof, Keanlochmore, Keanlochbeg, Mussal, Dalkeapach, Handryer, Arnaboll and Salmon Fishings on the Water of Drietary, Hunlourn, Miln and Miln lands, Eriboll, Strathbeg, Haudchoirie, Houp and Salmon Fishings thereof, the Forest and Forest lands of Diriemore and Forest Towns of Auldinnie and Loane, and Salmon Fishings thereof on the Water of Garnrone, Ardbeg, Ardmore, Keanlochbervie, Alschourbeg, Alschourmore, Carnmanoch, Sandwood, Kearvag, Havesh, Keoldale and Salmon Fishings in the Water of Duirness and Cruives thereof, Crangillicle, Borlie, Slamaness, Balnakill, Forret, Gavell, Crossbell Balnamulick, Sandgayes, Handhoan, Rispyne, Fraskill, Strath-melness, Melness, Milns and Miln lands of same, Handgyle, Scorlumy, Strathtongue, Caldabacklie, Tongue, Miln and Miln lands thereof, Kirkaboll, Scrabuster, Kinniesaide, Releyden, Oldlanguart, Torrantarrow, Lettermore, Borgiemore, Torris-dale, Skerra, Handroyan and Handcolme, lands of Eddrachilles, with Pertinents thereof, viz., lands of Fenziedailles, Saxfurd or Saxford, with Salmon Fishings of same, Scoriebeg, Scouriemore, Caldstroam and the Island of Handa, with Teinds of the lands and Barony of Ardurness, viz., of the lands of Galdwall, Kealdale, Cramugacle, Gerrongarve, Terragavich, Carumanoch, Boroly, Slaness, and Salmon Fishings on the Water of Avon-garrone and Sandwood, and Salmon Fishings on the Water of Ardurness and the Fishing of Cruives thereof, with Miln, &c. of same, and of the Island of Hoa and other Islands there, with the Seaports of the lands and others before mentioned, and all other Fishings of same as well in Fresh as Salt Waters, and the lands of Sandwood, Alschourbeg and Alschourmore, with Milns, Fishings, &c. (under exceptions); (Tertio) Lots of ground, with Buildings thereon, at Stoer, in Parish of Assynt, being the subjects described in Disp. to said first mentioned Duke and Earl, recorded in this Register 19th Oct. 1896 [see Minute No. 67, 19th Oct. 1896]; (Quarto) (I.) (1) The Church of the Parish of Assynt, at Kirkton, (2) the Manse, Offices and Garden of said Parish of Assynt, at Kirkton, and (3) Field surrounding said Manse, all in Parish of Assynt, being the subjects described in Disp. to said first mentioned Duke and Earl, recorded in this Register 7th Apr. 1898 [see Minute No. 27, 7th Apr. 1898] (under exception of the old Church of the Parish of Assynt), and (II.) portions of the Old Glebe of the Parish of Assynt, described in Decr. of Sale in favour of said first mentioned Duke and Earl, recorded in this Register 23rd Dec. 1895 [see Minute No. 73, 23rd Dec. 1895]; (Quinto) Portion extending to  $1\frac{79}{100}$ Acre of the lands of Clyne and others, known as the "Clyne Hill Grazings," to the north of the lands of Clynelish and Clynekirkton, in Parish of Clyne, described in Disp. to said first mentioned Duke and Earl, recorded in this Register 5th May 1898 [see Minute No. 34, 5th May 1898]; and (Sexto) the Harbour of Helmsdale,-declaring that the whole lands, Baronies and others before mentioned and conveyed or intended to be conveyed (under the exceptions referred to) shall be designed and known in future by the general name of "THE EARLDOM AND ESTATE OF SUTHERLAND AND THE COUNTRY OF REAY,"—reserving power to feu, and under declarations, &c. Dated 2nd, and, with Petition and Interlocutor of Court relative thereto, recorded in the Register of Entails 6th Sept. 1909; with Warrant of Registration thereon, for preservation as well as for publication, on behalf of said Grantee. Presented by J. A. Watson, Writer, Edin-

said subjects are described as Tenement of land, Kiln and

90 Assig MU Glas Gree (ranl and Loch the i said  $\mathbf{rant}$ Pres

91 DispSTÀ EMI thesome nich, Cron Yard the Earl Date Regis by T

92 Not.Stre a H bour Cula LAN dated M°L hous Galle Regi M°L

DupSUT SUT to be Paris be I Scot 21 p west ship SUT 24, 1 and of S Loch Pres

93

94 Not. beho knov

TIO

on C

miss

Doco

Chui

burgh. (See Ross and Cromarty and Caithness.)

89

(No. 1) Oct. 7. 1909.

Not. Instrument, Trustees of the deceased CATHERINE

LOCKHART or MURRAY, who resided at 180 Thomson Street, Glasgow, widow,—of Bond (dated 8th, and recorded in this Register 9th Mar. 1893) for £400, by John Forbes,

Merchant, Lochinver,-over 1418 square Yards of ground at

FEULIN, LOCHINVER, bounded on the north west by the

Public Road, in Parish of Assynt, being part of Piece of ground described in Feu Ch. to said John Forbes, recorded in

this Register 9th Mar. 1893 ;- on Extract Gen. Trust Disp.

and Settl., dated 11th Oct. 1889, and relative Codicils, all registered in Books of Council and Session 3rd Apr. 1909, by

said Catherine Lockhart or Murray; with Warrant of Regis-tration thereon, on behalf of said Trustees. Presented by

Don. Stewart, Register of Sasines.

Lib. 42. 29.

Lib. 42. 93.

10 - 11.

Pres 95Orde

(Scot there LAN inter beho knov follo

of sa

12.3

90 (No. 2) Oct. 7. 1909. 10-11. Assig. by Trustees of the late CATHERINE LOCKHART or MURRAY, who resided at 180 Thomson Street, Dennistoun, Glasgow, widow-To Mary Scott or Miller residing at Greenoakhill, Broomhouse, widow, to the extent of £200, (ranking prior to the remainder), and To Isabella Forbes and Christina Margaret Forbes, both residing at Sea Bank, Lochinver, to the extent of £200,—of the Bond specified in the immediately preceding Minute,—and also the subjects in said Minute. Dated Sept. 28 and Oct. 1, 1909; with Warrant of Registration thereon, on behalf of said Assignees. Presented by Don. Stewart, Register of Sasines.

Lib. 42. 96.

91 (No. 3) Oct. 7. 1909. 2-3. Disp. by KATIE FRASER, DOLINA FRASER, CON-STANCE GERTRUDE LEVESON GOWER FRASER and EMILY ANN FRASER, daughters and heirs portioners of the deceased Christopher Fraser, Pensioner, who resided sometime at Lochinver, Sutherland, and thereafter at Fannich, Lochluichart, County of Ross and Cromarty — To Cromartie, Duke and Earl of Sutherland,—of 1066 square Yards of ground, with Buildings thereon, on the west side of the Public Road from Lochinver to Culag, being part of the Earldom and Estate of SUTHERLAND, in Parish of Assynt. Dated Dec. 29, 1899 and Jan. 5, 1900; with Warrant of Registration thereon, on behalf of said Grantee. Presented by Thos. Leadbetter, Writer, Edinburgh.

Lib. 42, 100.

10 - 11. 92(No. 1) Oct. 18. 1909. Not. Instrument, JOHN MCLAREN, C.A., 150 Leadenhall Street, London, E.C.,-of 1073 square Yards of ground, on which a House, &c. have been erected, in Village of LOCHINVER, bounded on the west by the Public Road from Lochinver to Culag, being part of the Earldom and Estate of SUTHER-LAND, in Parish of Assynt ;---on Extract Decr. of Gen. Serv., dated and recorded in Chancery 12th Jul. 1909, of said John McLaren, as heir to his father John McLaren, sometime Warehouseman, Glasgow, and afterwards residing in Culag, Laigh Gallowflat, Rutherglen; and another Writ; with Warrant of Registration thereon, on behalf of said first mentioned John McLaren. Presented by Don. Stewart, Register of Sasines.

Lib. 42. 102.

93 (No. 1) Oct. 21. 1909. 3-4. Duplicate Lease by GEORGE GRANVILLE WILLIAM SUTHERLAND LEVESON GOWER, DUKE AND EARL OF SUTHERLAND, K.G.-To Trustees of the Place of Worship to be erected on the ground after mentioned for such of the Parishioners of the Parish of Assynt or others as are or may be Members of or in connection with the Free Church of Scotland, for 57 years from Whitsunday 1877,—of 2 Roods 21 poles 18 yards of ground, bounded on the north, south and west by the common Pasturage of the tenants of the Township of Elphine, being part of the Entailed Estate of SUTHERLAND, in Parish of Assynt. Dated Jul. 16, 23 and 24, 1877; with Warrant of Registration thereon, of said Lease and of relative Not, Instrument, on behalf of the Free Church of Scotland for behoof of the Congregation of said Church at Lochinver known as the Assynt Free Church Congregation. Presented by Wm. Smith, Writer, Edinburgh. Lib. 42. 104.

(No. 2) Oct. 21. 1909. 94 3 - 4.Not. Instrument, THE FRÉE CHURCH OF SCOTLAND for behoof of the Congregation of said Church at Lochinver at LOCHINVER, viz., (I.) 625 square Yards, with Church, &c. thereon, and (II.) 4154 square Yards, with Manse, &c. thereon [both bounded on the north by the Public Road from Inver Bridge to Badidarroch, being parts of the Earldom and Estate of SUTHERLAND], in Parish of Assynt, being the subjects described in two Feu Charters to Trustees of said last mentioned Congregation, both recorded in this Register 15th Feb. 1895. Dated May 17, 1909; with Division I of Schedule annexed; with Warrant of Registration thereon, on behalf of said Free Church of Scotland for behoof foresaid. Presented by Wm. Smith, Writer, Edinburgh. Lib. 42, 112,

96 (No. 4) Oct. 21. 1909. 3-4. Order of Allocation by Commissioners under The Churches (Scotland) Act, 1905, empowered to allocate the Property therein referred to between the FREE CHURCH or SCOT-LAND and the UNITED FREE CHURCH OF SCOTLAND, inter alia, allocating-To The Free Church of Scotland for behoof of the Congregation of said Church at Scourie known as the Eddrachillis Free Church Congregation, the following Property which was vested in or held by or for behoof of said Congregation, viz.:-Lease (dated 28th, 29th and 30th Aug. and 19th Sept., and recorded in this Register 20th Nov. 1895) by Cromartie, Duke and Earl of Sutherland, to Trustees for the Congregation in the Scourie District of the Parish of Eddrachillis, belonging and adhering to the Free Church of Scotland known as the Eddrachillis Free Church Congregation,-of 2660 square Yards of ground, with Church and Manse, &c. thereon, at SCOURIE, being part of the Entailed Estate and Country of REAY, in Parish of Eddrachillis. Dated May 17, 1909; with Schedule annexed; with Warrant of Registration thereon, on behalf of the Free Church of Scotland for behoof foresaid. Presented by Wm. Smith, Writer, Edinburgh.

Lib. 42. 117.

3-4

(No. 5) Oct. 21. 1909.

97 Order of Allocation by Commissioners under The Churches (Scotland) Act, 1905, empowered to allocate the Property therein referred to between the FREE CHURCH or SCOT-LAND and the UNITED FREE CHURCH OF SCOTLAND, inter alia, allocating-To The Free Church of Scotland for behoof of the Strathy and Halladale Free Church Congregation, the following Property which was vested in or held by or for behoof of said Congregation, viz :-- Piece of ground [1 Acre 1 rood and 15 poles], with Church and Manse, &c. thereon, at STRATHY [bounded on the south by the Main Road to Melvich, being part of the Estate and Earldom of SUTHERLAND], in the Quoad Sacra Parish of Strathy, described in Feu Ch. to Trustees for the Congregation in the Quoad Sacra Parish of Strathy of The Free Church of Scotland known as the Strathy and Halladale Free Church Congregation, recorded in this Register 26th Apr. 1900. Dated May 17, 1909; with Sub-division second of division I of Schedule annexed; with Warrant of Registration thereon, on behalf of The Free Church of Scotland for behoof foresaid. Presented by Wm. Smith, Writer, Edinburgh.

Lib. 42. 122.

(No. 1) Oct. 23. 1909. 10—11. Bond for £100, and Disp. in security, by JOHN SANDISON MATHESON, Plumber, Helmsdale—To the North of Scotland Heritable Investment Company, Limited, 15 Lombard Street, Inverness,—of 7860 square Feet of ground, bounded on the north by the OLD CAITHNESS ROAD and on the east by LILLESHALL STREET, HELMSDALE, being part

known as THE ASSYNT FREE CHURCH CONGREGA-TION,-of the Lease in the immediately preceding Minute;--on Order of Allocation, dated 17th May 1909, by the Commissioners under The Churches (Scotland) Act, 1905; with Docquet and Warrant of Registration on behalf of The Free Church of Scotland for behoof foresaid, both written thereon. Presented by Wm. Smith, Writer, Edinburgh.

Lib. 42. 110.

(No. 3) Oct. 21. 1909. 953-4.Order of Allocation by Commissioners under The Churches (Scotland) Act, 1905, empowered to allocate the Property therein referred to between the FREE CHURCH OF SCOT-LAND and the UNITED FREE CHURCH OF SCOTLAND, inter alia, allocating-To The Free Church of Scotland for behoof of the Congregation of said Church at Lochinver known as The Assynt Free Church Congregation, the following Property which was vested in or held by or for behoof of said Congregation, viz :- the following Pieces of ground,

of the Earldom and Estate of SUTHERLAND, in Parish of Kildonan. Dated Oct. 15, 1909; with Warrant of Registration thereon, on behalf of said Company. Presented by Don. Stewart, Register of Sasines.

Lib. 42, 127.

(No. 1) Oct. 27. 1909. Bond for £250 by ANDREW FORSYTH residing at 304 Morningside Road, Edinburgh-To Mackay & Young, W.S., Edinburgh, and in security, inter alia, Disp. by ISABELLA MACKAY or FORSYTH and her husband said Andrew Forsyth—To John Mackay, S.S.C., and Charles Young, W.S., both in Edinburgh, as Trustees for their said Firm of Mackay and Young, and survivor,-of 670 square Yards of ground, with Buildings thereon, bounded on the south by ST. GIL-BERT'S STREET, on the west by a common Lane and on the north by a Public Road, being part of the Earldom and Estate of SUTHERLAND, in Burgh of DORNOCH. Dated Oct. 7 and 18, 1909; with Warrant of Registration thereon, on behalf of said Trustees. Presented by W. Barnet, Writer, Edinburgh. Lib. 42. 129.

> [The Writ in the immediately preceding Minute is engrossed at length in the 5120th Book of the Division of this Register applicable to the County of Edinburgh, commencing on folio 11.]

100 (No. 1) Oct. 28. 1909. 10-11. Disp. by MARTIN MARTIN residing sometime at Inveran, Invershin, now at 24 Dundonald Street, Edinburgh-To his mother Euphemia Ross or Martin, widow, Inveran aforesaid, --of 40 Poles of ground, with Buildings thereon, at INVER-SHIN, bounded on the west by the Public Road from Invershin to Bonar Bridge, in Parish of Creich. Dated Oct. 22, 1909; with Warrant of Registration thereon, on behalf of said Grantee. Presented by Don. Stewart, Register of Sasines.

Lib. 42. 130.

101 (No. 1) Nov. 11. 1909. 10-11. Bond for £150, and Disp. in security, by JOHN CUNNING-HAM, Ironmonger, Golspie (otherwise designed Ironmonger, Dingwall)—To Alfred Newton Macaulay, Solicitor, Golspie, --of 915 square Yards of ground, with Buildings thereon, bounded on the north east by STATION ROAD, GOLSPIE, being part of the Earldom and Estate of SUTHERLAND, in Parish of Golspie. Dated Nov. 10, 1909; containing Clause of Direction; with Warrant of Registration thereon, on behalf of said Grantee. Presented by Don. Stewart, Register of Sasines.

Lib. 42. 131.

102 (No. 1) Nov. 16. 1909. 10-11. Assig. by surviving Trustee of JOHN DUNBAR, Merchant, Glasgow, and residing at Holme House, Inverness—To Alexander MacPherson residing at Melville House, Boat of Garten, --of Bond (dated 8th, and recorded in this Register 16th May 1906) for £500, by Andrew Ross, Kintradwell, Brora,—and also 2645 square Yards of ground, with CLYNE OLD PUBLIC SCHOOL, &c. thereon, in Parish of Clyne. Dated Nov. 15, 1909; with Warrant of Registration thereon, on behalf of said Assignee. Presented by Don. Stewart, Register of Sasines.

Lib. 42. 134.

103 (No. 1) Nov. 17. 1909. 10-11. Bond for £200 by JEMIMA ROSS or POLSON, Merchant, Helmsdale, and Disp. in security by her, with consent of her husband Hugh Polson, sometime Merchant and Shoemaker, Helmsdale-To Kate Jean Cameron, Kirkton, Golspie, -of Piece of ground, with Dwelling House and Shop thereon, bounded on the west by and extending 40 Feet 6 inches along STAFFORD STREET and on the south by and extending 80 Feet along DUNROBIN STREET, HELMS-DALE, being part of the subjects [1660 square Yards of ground], in Parish of Kildonan, described in Feu Ch. to Robert Robertson Hill, recorded in this Register 29th Aug. 1890. Dated and ratified Nov. 15, 1909; with Warrant of Registration thereon, on behalf of said Grantee. Presented by Don. Stewart, Register of Sasines. Lib. 42, 135.

104 (No. 1) Nov. 20. 1909. 10-11.

MUNRO and his daughters EUPHEMIA MACDONALD MUNRO and MARY ANN MUNRO, both residing with him at Bonar Bridge (to the effect of postponing to said Bond the rights and securities which they respectively have in and over the subjects after mentioned by virtue of the following Bonds all dated 26th Mar., and recorded in this Register 9th May 1907, by said George Munro, viz., (1) Bond for £100 to said Robert Munro, (2) Bond for  $\pounds 100$  to said Euphemia Macdonald Munro, and (3) Bond for  $\pounds 100$  to Trustees for said Mary Ann Munro),-of the several Pieces of ground, with Dwelling Houses, &c. thereon, in Village of BONAR, and Parish of Creich, described in Feu Con. to which Robert Munro is a party, recorded in this Register 2nd May 1877 [see Minute No. 74, 2nd May 1877]. Dated Nov. 18 and 20, 1909; with Warrant of Registration thereon, on behalf of said first mentioned Trustees. Presented by Don. Stewart, Register of Sasines. Lib. 42. 142.

1909.

106 (No. 2) Nov. 22. 1909. 12-1. Assig. by Trustees for CROMARTIE SUTHERLAND LEVE-SON GOWER, DUKE AND EARL OF SUTHERLAND, K.G.-To said Duke and Earl of Sutherland,-of, to the extent of £56,816, 15s. 10d., Bond (dated 20th, and recorded in this Register 31st Jan. 1906) for £72,659, 13s. 4d., by said Duke and Earl of Sutherland, heir of entail in possession of the Earldom and Estate of Sutherland, to himself, as an individual, -and also the EARLDOM and ESTATE of SUTHERLAND, in the Counties of Sutherland and Ross and Cromarty (formerly in the Counties of Sutherland and Ross), as described in Disp. and Deed of Entail by George Granville William Sutherland Leveson Gower, Duke and Earl of Sutherland, recorded in this Register (Counties of Sutherland and Ross) 5th Nov. 1878, and in which said lands and others are declared to be designed and known by said name of the Earldom and Estate of Sutherland (under exceptions). Dated Nov. 18, 1909; with Warrant of Registration thereon, on behalf of said Assignee. Presented by Thos. Leadbetter, Writer, Edinburgh. (See Ross and CROMARTY.) Lib. 42. 146.

107 (No. 3) Nov. 22. 1909. 12-1. Assig. by Trustees for CROMARTIE SUTHERLAND LEVE-SON GOWER, DUKE AND EARL OF SUTHERLAND, K.G. —To said Duke and Earl of Sutherland,—of Bond (dated 20th, and recorded in this Register 31st Jan. 1906) for £7314, 18s. 8d., by said Duke and Earl of Sutherland, heir of entail in possession of the Estate and Country of Reay to himself as an individual,—and also the lands, Milns, Fishings, Teinds and others comprehending and constituting the Estate and Country of REAY (with the exception of the Barony of Farr), in County of Sutherland or in County of Caithness, viz., the Town and lands of RIBIGILL, and other lands and others (under exceptions), all as described in said Bond. Dated Nov. 18, 1909; with Warrant of Registration thereon, on behalf of said Assignee. Presented by Thos. Leadbetter, Writer, Edinburgh. (See CAITHNESS.) Lib. 42. 153.

108 (No. 1) Nov. 27. 1909. 10-11. Feu Ch. by CROMARTIE, DUKE AND EARL OF SUTHER-LAND, K.G.—To Hector Sutherland, Tailor, Brora,—of 707 square Yards of ground, in LOWER BRORA, bounded on the south west by the Street through same, being part of the entailed Earldom and Estate of SUTHERLAND, in Parish of Clyne,—reserving Minerals. Dated Jun. 16, 1909; with Warrant of Registration thereon, on behalf of said Grantee. Presented by Don. Stewart, Register of Sasines.

Lib. 42. 156.

19

8th

by Duk squa the the wes Roa and Dec beha

of S

Leas LAN SUT for grou ing T Thu the Pari Wan Pres

11 Extr Cror Bon Bona Piec of E men east and ther poss Barc Nov. rant Pres

Extr Suth Brid after there with boun the I Date War tione Sasin

11

11 Feu

Disch. by surviving Trustee of the late WILLIAM FORBES, Farmer, Flode,—disburdening, to the extent of £50, of Bond (dated 24th Feb., and recorded in this Register 1st Mar. 1900) by John Bell, Saddler, Dornoch, to, inter alios, Alexander Mackenzie, to the extent of £150,—(I.) 290 square Yards of ground, bounded on the south west by CASTLE STREET and on the north east by SAINT GILBERT STREET, being part of the Earldom and Estate of SUTHER-LAND, in Burgh and Parish of DORNOCH, and (II.) 680 square Yards of ground, on the south side of the Main Street of said Burgh. Dated Nov. 11, 1909; with Warrant of Registration thereon, on behalf of said John Bell. Presented by Don. Stewart, Register of Sasines.

Lib. 42. 139.

105 (No. 1) Nov. 22. 1909. 10-11. Bond for £100 by GEORGE MUNRO, Draper, Bonar Bridge-To Trustees of the Highland Heath Lodge No. 411 Branch of the Aberdeen District of the British Order of Ancient Free Gardeners Friendly Society, and in security, Disp. by said George Munro, with consent of and by his son ROBERT 109 (No. 1) Nov. 30. 1909. 10—11. Bond for £450, and Disp. in security, by GEORGE MAIN, Fishery Manager, Bonar Bridge—To Trustees for the City of Aberdeen District of the Loyal Order of Ancient Shepherds (Ashton Unity) Friendly Society,—of ½ Acre of ground, with Dwelling House, &c. thereon, to the south of the Village of BONAR BRIDGE, bounded on the east by the Public Road from Bonar Bridge to Dornoch and on the west by the Bank of the River Kyle [being part of the Estate of SKIBO], in Parish of Creich. Dated Nov. 18. 1909; with Warrant of Registration thereon, on behalf of said Grantees. Presented by Don. Stewart, Register of Sasines. Lib. 42. 162.

110 (No. 1) Dec. 9. 1909. 10-11. Assig. by JAMES MACKAY, sometime Contractor, Lairg, now residing at Culag, Lochinver-To Alexander M<sup>c</sup>Donald, Merchant, Scourie near Lairg,-of Lease (dated 18th Aug. and

8th Sept. 1885, and recorded in this Register 17th Sept. 1887) by George Granville William Sutherland Leveson Gower, Duke and Earl of Sutherland, to John Sutherland, -- of 72 square Yards of ground, with Dwelling House, &c. thereon, in the Village of SCOURIE, bounded on the north by a Path to the Scourie Village Hill, on the east by a Road and on the west by a vacant Space of ground in front of the Public Road through said Village, being part of the Entailed Estate and Country of REAY, in Parish of Eddrachilles. Dated Dec. 6, 1909; with Warrant of Registration thereon, on behalf of said Assignee. Presented by Don. Stewart, Register of Sasines. Lib. 42. 165.

(No. 1) Dec. 13. 1909. 10---11. 111Lease by GEORGÈ GRANVILLE WILLIAM SUTHER-LAND LEVESON GOWER, DUKE AND EARL OF SUTHERLAND—To Hugh Sinclair, Packet Agent, Thurso, for 99 years from Whitsunday 1863,—of Lot of Building ground at MELVICH, bounded on the north by and measuring 126 Feet in front along the Public Road from Melvich to Thurso, and measuring 160 Feet backwards, forming part of the Entailed Estate and Earldom of SUTHERLAND, in Parish of Reay. Dated Nov. 17 and Dec. 7, 1863; with Warrant of Registration thereon, on behalf of said Grantee. Presented by Don. Stewart, Register of Sasines

Lib. 42. 167.

112 (No. 1) Dec. 16. 1909. 10-11. Extract Decr. of Sp. Serv. by Sheriff-Substitute of Ross and Cromarty and Sutherland-Of WILLIAM GAIR residing at Bonarbridge, as heir of his father Robert Gair residing in Bonarbridge, and sometime designed Merchant there,-in (I.) Piece of ground, with Dwelling House, &c. thereon, in Village of BONAR BRIDGE, bounded on the south by the Parliamentary Road from Bonar Bridge to Portinlick, being the eastmost portion of 33 Falls 12 yards of the Estate of SKIBO, and (II.) Piece of Building ground, with Dwelling House, &c. thereon, at Bonar Bridge, bounded on the south by the lot possessed by Donald Mackay, being part of the Estate and Barony of Skibo and others, all in Parish of Creich. Dated Nov. 16, and recorded in Chancery Dec. 6, 1909; with Warrant of Registration thereon, on behalf of said William Gair. Presented by Don. Stewart, Register of Sasines.

Lib. 42. 171.

(No. 2) Dec. 16. 1909. 10-11. 113 Extract Decr. by Sheriff-Substitute of Ross and Cromarty and Sutherland, -finding that WILLIAM GAIR residing in Bonar Bridge, is entitled to procure himself infeft in the subjects after mentioned in which his uncle William Gair, Gardener there, died last vest and seised, viz.,-Piece of Building ground, with Dwelling House, &c. thereon, at BONAR BRIDGE, bounded on the south by John Urquhart's feu, being part of the Estate and Barony of SKIBO and others, in Parish of Creich. Dated Nov. 16, and recorded in Chancery Dec. 6, 1909; with Warrant of Registration thereon, on behalf of said first mentioned William Gair. Presented by Don. Stewart, Register of Sasines. Lib. 42. 174.

(No. 1) Dec. 18. 1909. 11410 - 11Feu Ch. by CROMARTIE, DUKE AND EARL OF SUTHER- 1.1.20

LAND, K.G.-To Donald Mackenzie, Merchant, Dornoch,of 303 square Yards of ground, bounded on the south by CASTLE STREET and on the north by ST. GILBERT'S STREET, DORNOCH, being part of the entailed Earldom and Estate of SUTHERLAND and the Country of REAY, in Parish of Dornoch, --reserving Minerals. Dated Nov. 27, 1909; with Warrant of Registration thereon, on behalf of said Grantee. Warrant of Registration increase, or Presented by Don. Stewart, Register of Sasines. Lib. 42. 176.


115 (No 1.) Dec. 20. 1909. 10-11. Feu Ch. by CROMARTIE, DUKE AND EARL OF SUTHER-LAND, K.G.—*To* The Highland Railway Company,—of (I.)  $\frac{30}{1005}$  Acre of ground, on the south side of the Highland Railway Line at ACHEILIDH, ROGART, and (II.)  $\frac{280}{1005}$ Acre of ground, on the north side of said Railway Line and near Acheilidh Burn, Rogart, being parts of the Entailed Earldom and Estate of SUTHERLAND and the Country of REAY, in Parish of Rogart,—reserving Minerals. Dated Nov. 27, 1909; with Warrant of Registration thereon, on behalf of said Railway Company. Presented by Don. Stewart, Register of Sasines. Lib. 42, 182,

116 (No. 1) Dec. 23. 1909. 2-3. Disch. by GEORGE GRANVILLE SUTHERLAND LEVE-SON GOWER, commonly called MARQUESS of STAFFORD, residing at Dunrobin Castle, Golspie, eldest son of Cromartie Sutherland Leveson Gower, Duke and Earl of Sutherland, K.G.,—disburdening of Bond (dated 14th Feb., and recorded in this Register 1st Mar. 1895) for £30,526, 1s. 3d., by said Duke and Earl, to Trustees of George Granville William Sutherland Leveson Gower, Duke and Earl of Sutherland,--the lands, Milns, Fishings, Teinds and others, comprehending and constituting the whole Estate and Country of REAY (under exceptions). Dated Dec. 18, 1909; with Warrant of Registration thereon, on behalf of said Cromartie Sutherland Leveson Gower, Duke and Earl of Sutherland. Presented by Thos. Leadbetter, Writer, Edinburgh. (See CAITHNESS.)

Lib. 42. 187.

(No. 2) Dec. 23. 1909. Disch. by GEORGÈ GRÁNVILLE SUTHERLAND LEVE-SON GOWER, commonly called MARQUESS OF STAFFORD, residing at Dunrobin Castle, Golspie, eldest son of Cromartie Sutherland Leveson Gower, Duke and Earl of Sutherland K.G.,-disburdening, to the extent of £56,683, 18s. 9d., of Bond (dated 14th and 23rd Feb., and recorded in this Register 1st Mar. 1895) for £70,841, 1s. 3d., by said Duke and Earl, to Trustees of George Granville William Sutherland Leveson Gower, Duke and Earl of Sutherland,-the Earldom and Estate of SUTHERLAND, in Counties of Sutherland and Ross and Cromarty (formerly in Counties of Sutherland and Ross) as described in Disp. and Deed of Entail by said last mentioned Duke and Earl, recorded in the Divisions of this Register applicable to the Counties of Sutherland and Ross 5th Nov. 1878, and in which said lands and others were declared to be designed and known by said name of the Earldom and Estate of Sutherland (under exceptions.) Dated Dec. 18, 1909; with Warrant of Registration thereon, on behalf of said Cromartie Sutherland Leveson Gower, Duke and Earl of Sutherland. Presented by Thos. Leadbetter, Writer, Edinburgh. (See Ross AND CROMARTY.)

Lib. 42. 191.



## INDEX OF PERSONS.

### SUTHERLAND.

### 1910.

GALLIE ADAMS BOOTH-Williamson, 6 BRORA TEMPERANCE SOCIETY,  $\mathbf{23}$ BUIST---John Charles, 1  $\mathbf{E}$ Α EWING-Archibald Orr, Sir, Trustees of, 70 71 ADAMS--- $\mathbf{C}$ William, 49 AITKEN-Anne Louisa Gordon, or Torry, 30 ANDERSON-Margaret Helen, or Greville, Trus- $\mathbf{F}$ tees of, 70, 71 CAMPBELL---ANGUS-Alexander, 64 Alexander, 37 Isabella, or Munro, 37 Williamina, or Mackay, 64 CLARK-FLEMING— ARGO-Alexander, 6 Isabella, or Rattray, 57 Archibald, 19 Christian Birnie, or Smith, or Mitchell, 6 Isabella, or Rattray, Trustees of, 57 FORBES-Donald Allan, 29 CRAIG-FORSYTH-George, 27

Jessie, or McIntosh, 27

CUMMING— Isabella, or Mackay, 31 May, or Miller, 21 FRASER---George, 32, 38 Robert, 36, 37 William, 35, 36, 37 В BARROW-D G Dorothea Mary, 3 BELL-George, 64 John, 1 Margaret, or Johnson, 1 GALLIE-BEY-DOUGLAS---Charles Neill, 66, 67, 74 Andrew Sutherland, 52 Hugh, 12 Donald, 66, 67 William Sutherland, 33, 52 l

Andrew, 31

<b>2</b>	GARDEN	SUTHERLAND.	PUBLIC 1910.	19
GILCHR Cath	ert, 76 IST— erine Rose, or Witherby, 17			
John GORDOI				
Alex Geor Lach	ander, 24 andrina, or Munro, 19 ge, 24, 29 Ilan, 19	L	M	
GREVIL	ehlan (see Lachlan) LE		MARSTON-	$\mathbf{R}\mathbf{A}$
Tr	aret Helen, or Anderson, ustees of, 70, 71 Id Henry Fulke, Trustees of,	Robert Norman, 50, 51	Florence Mary, or Matheson, 53 MATHESON Donald, 53	RA
	, 71	Ethel, 20 LOGAN—	Duncan, 43 Florence Mary, or Marston, 53 MELVILLE—	$\mathbf{RA}$
		Margaret, or Johnson, 1, 10 LYON—	David Gordon, 15 MIDDLETON—	
		Alexander, 17 Jane Georgina, or Gilchrist, 17	John Munro, 9	$\mathbf{R}\mathbf{A}$
		Kathleen Jane, 17	MILLER May, or Cumming, 21	RO
	н		MITCHELL— Christian Birnie, or Smith, or Clark, 6	RO
			MORE W.— Alexander Mackay, 18, 22 Annie Mackay, or Ross, 22	
	X JOINT STOCK BANKING MPANY, LIMITED, 73 X & HUDDERSFIELD		MUNRO— Alexandrina, or Gordon, 19 Christina, or Mackay, 48 Christina, or Mackay, Trustees of,	
PA HOGAN-			48 Isabella, or Angus, 37 William John, 46	
Eliza –HOYES	beth Mary, or Young, 28		MURRAY— Alexander Macleod—M <sup>c</sup> Leod, 6,	
	beth, or Taylor, 66, 67	M <sup>c</sup>	26, 28 Edith, or Weston, 17 W., 17	
			MURRÁY & MACKAY, 6	RO
	•	M°AULAY— Alfred Newton, 25, 40, 69		
		M°DONALD— Annie, 60, 63		
	Ι	Annie, or MacInnes, 60, 63 George, 60, 63	NT	
		Georgina, 60, 63 Isabella Jessie, 60, 63 Margaret, 60, 63	N	
INVERN	ESS INVESTMENT AND	Mary, 60, 63 M°DONALD & SONS—	NATIONAL BANK OF SCOTLAND,	
PI	ERMANENT BUILDING	D., 60, 63	LIMITED, 43	SCO
SC	OCIETY, 52	M°INNES— Annie, or MacDonald, 60, 63	NICOL George, 55	~~~
		M°INTOSH— Angus, 42	George, Trustees of, 55, 68 James, 34	
		Jessie, or Craig, 27 M°IVER—	John, 34 William, 31	
		James, 45, 46	NICOLL (see NICOL)	
		M <sup>o</sup> KAY— Alexander, "More W.," 18, 22		
	$\mathbf{J}_{i}$	Annie, " More W.," or Ross, 22 Christina, or Munro, 48		
		Christina, or Munro, Trustees of, 48		
		Donald, 13 Hector Munro, 36, 37		
JACK-		Isabella, or Forsyth, 31 James, 6	Ο	
Jane	t, or Mackay, 41	Jane, or Paterson, 38		
	aret, or Bell, 1	Janet, or Jack, 41 John, 31		
Marg	aret, or Logan, 1, 10	Neil, 9, 10, 13 Robert, 14	OWSTON Loe Marguerite, or Serjeantson,	

KEITH— Peter, 16 KENNEDY— George Rainy, 37 KERR— Hughina, 58, 76

Κ

Neil, 9, 10, 13 Robert, 14 Williamina, 64 Williamina, or Campbell, 64 M°KAY & YOUNG, 31 M°KENZIE— Donald, 74 Isabella, 75 Mary Catherine Barrett, 75 Thomas, 75 M°KINTOSH (see M°INTOSH) M°LEAN— Charles, Trustees of, 51 M°LEAY— George, 8 George, Trustees of, 8, 14 M°LEOD-Alexander Robert, 11, 40 William George Matheson, 28 M°RAE-James Donald, 27

Loe Marguerite, or Serjeantson, 16, 49

Р

PATERSON---Jane, or MacKay, 38 POLSON---John Alexander, 60 PUBLIC WORKS LOAN COMMIS-SIONERS, 62

1910.	RAIMES
1310.	KAIMI

### SUTHERLAND.

3

TERRITORIAL FORCE ASSOCIA-SERJEANTSON-TION OF COUNTY OF SUTH-Loe Marguerite, or Owston, 16, 49 ERLAND, 47, 62 Lovelace, 16, 49 TONGUE AND SKERRAY FREE SINCLAIR-Christina, 2 George, 30 Hugh, 2 CHURCH CONGREGATION,  $\mathbf{54}$ TORRY-Anne Louisa Gordon, or Aitken, 30 Margaret, 2  $\mathbf{R}$ Mary Innes, 2 Robert Finlayson, 2 TOWNSEND-Elizabeth Alice, 31 Roberta Finlayson, 2 SMITH---Christian Birnie, or Mitchell, or RAIMES, CLARK & COMPANY, Clark, 6 LIMITED, 15 Georgina Birnie, 6 RAMSAY-Helen Birnie, 6 Alexander, 72 STANDARD PROPERTY INVEST-MENT COMPANY, LIMITED, Mary, 72 RATTRAY— Isabella, or Fleming, 57 60, 63 STEWART-Isabella, or Fleming, Trustees of, Emily Hannan, 7 57W RAY-Peter, 7, 25 STUART (see STEWART) Elizabeth, 26, 28 ROBERTSON-SUTHERLAND-Andrew, "Bey," 52 Donald, 35 Thomas Murray, 59 ROSS-John, 6 Alexander Macgregor, 44, 45 William "Bey," 33, 52 SUTHERLAND— Andrew, 9, 12 WALKER---Annie, or Mackay "More W.," 22 Eliza, or Ross, 44 Betsy, 27 Cromartie, Duke and Earl of, 11, WESTON-Charles Henry Augustus Frederick Lockhart, Sir, 70, 71 David, 59, 61 18, 20, 21, 23, 32, 33, 34, 39, 41, Edith, or Murray, 17 42, 47, 50, 54, 58, 65 WILSON Cromartie Sutherland Leveson David, 4, 5 Eliza, or Walker, 44 James, 4, 5 Wilfrid, 4, 5 Gower, Duke and Earl of, 56 Hector, 61 Helen, 65 Jane, 65 George Granville, Duke and Earl WITHERBYof, 4 George Arthur George, 17, 57 Granville Sutherland John, 39, 68, 69 Leveson Gower, Duke and Earl Catherine Rose, or Gilchrist, 17 John Alexander, 65 of, 65 George Granville William Suther-Malcolm, 61 Malcolm, Executor of, 61 land Leveson Gower, Duke and Earl of, 2, 6 SUTHERLAND BENEFIT NURS-ING ASSOCIATION, 3 Malcolm Fraser (see Malcolm) William, 65 ROSS & COMPANY— G., 65 Y  $\mathbf{T}$  $\mathbf{S}$ YOUNG-Charles, 31 TAYLOR-SCOTT-Donald, 66, 67

William Paterson, 53


Elizabeth, or Hoyes, 66, 67

Elizabeth Mary, or Hogan, 28 John Sinclair, 28

### INDEX OF PLACES.

### SUTHERLAND.

### 1910.



Balblair, 73 Balnagown, 70, 71 Balnastrone, 17, 57 Bettyhill, 39 Bonar Bridge, 24, 27, 29, 44, 45, 46, 59, 61, 72 Borgie, 54 Bishopfield, 1, 48 Bishopfield Road, 1	E	н
Brora, 15, 20, 41, 49, 55, 62, 68, 69 — East, 7, 16, 25, 30, 49 — Roads and Streets with proper names (see under initial letters) Buona Vista, 25	East—Easter (see under respective final or proper names) Elder Row, 66, 67, 74 Embo, 18, 21, 22 Embo Nursing Home, 3	Helmsdale, Roads and Streets with proper names (see under initial letters) Hospisdale, 17, 57

### SUTHERLAND.

Р

 $\mathbf{L}$ 

LAIRG

Lairg, 60, 63 Lairg, Ferry of, 26, 28

 $\mathbf{2}$ 

 $\mathbf{M}$ 

Mackaill, 73 Main Street, 4, 5, 19 Melvich, 2 Migdale, Loch of, 17, 57

### 0

Oriel Cottage, 59, 61 Ospisdale (see Hospisdale) Pulrossie, 17, 57

 $\mathbf{R}$ 


Reaninish, 17, 57 Reay, 6, 11, 18, 20, 21, 22, 32, 33, 34, 38, 39, 40, 41, 42, 47, 50, 51, 52, 54, 58, 62, 65

 $\mathbf{S}$ 

St Gilbert's Street, 31 Scourie, 6 Shore Road, 33, 52 Shore Street, 35, 36, 37 Skerray, 54 Skibo, 17, 27, 46, 57, 59, 61, 72, 73 Spenziedale (see Spinningdale) Spinningdale, 17, 57 — Mains of, 57 Spinziedale (see Spinningdale) Stafford Street, 35, 36, 37 Station Road, 53 Strath Tongue, 54 Sutherland, 2, 3, 7, 11, 15, 16, 18, 20, 21, 22, 23, 30, 32, 33, 34, 35, 36, 37, 38, 39, 40, 41, 42, 47, 48, 49, 50, 51, 52, 54, 55, 56, 58, 60, 62, 63, 64, 65, 68, 69, 76 — Roads and Streets with proper names (see under initial letters)

 $\mathbf{T}$ 

Tongue, 42 Tongue Road, 44, 45, 46 Torrisdale, 42



### SUTHERLAND.

### 1910.

1

1 (No. 1) Jan. 5. 1910. 10-11. Disp. by MARGARET LOGAN or JOHNSON, widow, residing sometime at Abden, Dornoch, now at Bank of Scotland House, Dornoch, and MARGARET JOHNSON, sometime also residing at Abden aforesaid, now wife of JOHN BELL, Agent for the Bank of Scotland, Dornoch, and residing at Bank of Scotland House there, with consent of and by said John Bell-To John Charles Buist, Merchant, Dundee, and residing at Balgillo House, Broughty Ferry,—of the following contiguous subjects, with House called ABDEN, and other Buildings thereon, in Royal Burgh of DORNOCH, viz., (I.) 1 Acre of ground [bounded on the south by the Road to the Grange and the new Feus at Bishopfield and on the west and north west by a proposed new back Road 15 Feet wide], and (II.)  $\frac{1}{4}$  Acre of ground in Bishopfield [bounded on the south east by Bishopfield New Road, and on the north west by a back Road], being parts of the Earldom and Estate of SUTHERLAND, in Parish of Dornoch. Dated Dec. 23, 1909; with Warrant of Registration thereon, on behalf of said Grantee. Presented by Don. Stewart, Register of Sasines. Lib. 43. 3.

2 (No. 1) Jan. 6. 1910. 10-11. Assig. by HUGH SINCLAIR, sometime Packet Agent, Thurso, now residing at Melvich—To his nieces Mary Innes Sinclair residing at the United Free Church of Scotland Medical Mission House, Royapuram, Madras, India, Margaret Sinclair, Nurse, Royal Infirmary, Aberdeen, Christina Sinclair residing at 20 Thirlestane Road, Edinburgh, and Roberta Finlayson Sinclair residing at The Cottage, Melvich, and the survivors and survivor of them remaining unmarried, in liferent for their and her liferent use allenarly, and to his nephew Robert Finlayson Sinclair of The National Bank of Scotland, Limited, Elie, in fee,—of Lease (dated 17th Nov. and 7th Dec. 1863, and recorded in this Register 13th Dec. 1909) by George Granville William Sutherland Leveson Gower, Duke and Earl of Sutherland,-of Lot of Building ground at the north by and m MELVICH, bounded on mmino Feet in front along the Public Road from Melvich to Thurso, and measuring 160 Feet backwards, forming part of the Entailed Estate and Earldom of SUTHERLAND, in Parish of Farr (formerly Parish of Reay). Dated Dec. 18, 1909; with Warrant of Registration thereon, on behalf of said Assignees. Presented by Don. Stewart, Register of Sasines. Lib. 43. 6.

behalf of said Grantees. Presented by Don. Stewart, Register of Sasines. Lib. 43. 7.

4 (No. 1) Jan. 19. 1910. 10-11. Disch. by WILFRID WILSON, sometime Painter, now Assistant Baker and Grocer, Golspie,—disburdening of Bond (dated 21st, and recorded in this Register 25th Oct. 1902) for £67, by James Wilson and David Wilson, Bakers and Grocers, Golspie,-Lease (dated 4th Jan. and 15th Feb. 1854, and recorded in this Register 15th May 1877) by George Granville, Duke and Earl of Sutherland,-of Lot of Building ground, No. 28 on Plan, bounded on the south by and measuring 41 Feet in front along the MAIN STREET of GOLSPIE, and 110 Feet backwards, and on the east by a Passage or Vennel, in Parish of Golspie. Dated Jan. 18, 1910; with Warrant of Registration thereon, on behalf of said James Wilson and David Wilson. Presented by Don. Stewart, Register of Sasines. Lib. 43. 12.

5 (No. 2) Jan. 19. 1910. 10—11. Disch. by WILFRID WILSON, sometime Painter, now Assistant Baker and Grocer, Golspie,—disburdening of Bond (dated 21st, and recorded in this Register 25th Oct. 1902) for £75, by James Wilson and David Wilson, Bakers and Grocers, Golspie,—252 square Yards of ground, bounded on the south east by the MAIN STREET of GOLSPIE, being part of the Earldom and Estate of SUTHERLAND, in Parish of Colspie. Dated Jap 18 1910: with Warrent of Begistra of Golspie. Dated Jan. 18, 1910; with Warrant of Registration thereon, on behalf of said James Wilson and David Wilson. Presented by Don. Stewart, Register of Sasines.

Lib. 43, 13.

(No. 1) Jan. 7. 1910. 10 - 11. Deed of Trust by DOROTHEA MARY BARROW of Northfield, Dornoch, widow, containing Disp.-To Trustees for the Sutherland Benefit Nursing Association,-of the following subjects to be used solely as a Nursing Home for the residents of the Village of EMBO, and as a residence for the Nurse, viz., 1575 square Yards of ground, with Buildings thereon, in said Village, being part of the Earldom and Estate of SUTHERLAND, in Parish of Dornoch. Dated Dec. 28, 1909; with Warrant of Registration thereon, on

(No. 1) Jan. 25, 1910. Disch. by CHRISTIAN BIRNIE SMITH or MITCHELL or CLARK and her husband the Rev. ALEXANDER CLARK, residing sometime at United Free Church Manse, Kingswells, now at 43 Richmondhill Road, Aberdeen, and GEORGINA BIRNIE SMITH and HELEN BIRNIE SMITH, both residing at 74 Don Street, Old Aberdeen-disburdening of Bond (dated 13th Jun., and recorded in this Register 26th Aug. 1890) for £100, by Alexander McLeod Murray, Contractor, Lairg, and James Mackay, sometime Contractor, Lairg, as Trustees for the Firm of Murray & Mackay, Contractors there, and as individuals, to Williamson Booth,-Lease (dated 18th Aug. and 8th Sept. 1885, and recorded in this Register 17th Sept. 1887), by George Granville William Sutherland Leveson Gower, Duke and Earl of Sutherland, to John Sutherland,—of 72 square Yards of ground, with Dwelling House, &c. thereon, in Village of SCOURIE, bounded on the north by a Path or Road to the Scourie Village Hill, on the east by a Road or Path and on the west by a vacant Space of ground in front of the Public Road through said Village, being part of the Entailed Estate and Country of REAY, in Parish of Eddrachilles. Dated 6th and 7th, and ratified 6th Jan. 1910; with Warrant of Registration thereon, on behalf of said James Mackay. Presented by Don. Stewart, Register of Sasines. Lib 43, 14.

7 (No. 1) Feb. 22. 1910. 10-11. *Disp.* by PETER STUART, Distillery Manager, Clynelish, Brora—*To* his daughter Emily Hannan Stuart residing with him,—of 2613 square Yards of ground, with Buildings thereon, at EAST BRORA, bounded on the south west by Accommodation Road to Brora Golf Links, being part of the Earldom and Estate of SUTHERLAND, in Parish of Clyne. Dated Feb. 19, 1910; with Warrant of Registration thereon, on behalf of said Grantee. Presented by Don. Stewart, Register of Sasines. Lib. 43. 17.

8 (No. 1) Feb. 23. 1910. 10-11. Not. Instrument, Trustees and Executors of GEORGE M°LEAY, Solicitor, Tain,--of Lot of Building ground measuring 45 Feet in front and 100 Feet backwards, bounded on the south by ARGYLE STREET, DORNOCH, being part of the Earldom and Estate of SUTHERLAND, in Parish of Dornoch; --on Certified Copy of Extract Last Will (containing a Gen. Convey.), dated 22nd Dec. 1894, and recorded in Books of Council and Session 8th Nov. 1907, by said George M°Leay; and other Writs; with Warrant of Registration thereon, on behalf of said Trustees and Executors. Presented by Don. Stewart, Register of Sasines. Lib. 43, 18.

9 (No. 1) Feb. 26. 1910. 10-11. Disp. by JOHN MUNRO MIDDLETON, Solicitor, Inverness, and ANDREW ROSS, Hotelkeeper, Brora-To Neil MacKay, Baker and Confectioner, Brora, of 1555 square Yards of ground, with Buildings thereon, bounded on the north east by GOWER STREET, BRORA, being part of the Earldom and Estate of SUTHERLAND, in Parish of Clyne. Dated Feb. 1 and 2, 1910; with Warrant of Registration thereon, on behalf of said Grantee. Presented by Don. Stewart, Register of Sasines. Lib. 43. 21.

10 (No. 2) Feb. 26. 1910. 10-11. Bond for £300, and Disp. in security, by NEIL MACKAY, Baker and Confectioner, Brora—To Margaret Logan or Johnson, widow, Bank of Scotland House, Dornoch,—of the subjects in the immediately preceding Minute. Dated Feb. 15, 1910; with Warrant of Registration thereon, on behalf of said Grantee. Presented by Don. Stewart, Register of Sasines. Lib. 43. 23.

11 (No. 3) Feb. 26. 1910. 10-11. Feu Ch. by CROMARTIE, DUKE AND EARL OF SUTHER-LAND, K.G.—To Alexander Robert M<sup>c</sup>Leod, Ironmonger, Helmsdale,—of 500 square Yards of ground, bounded on the south west by DUNROBIN STREET, HELMSDALE, being part of the Entailed Earldom and Estate of SUTHERLAND and the Country of REAY, in Parish of Kildonan,—reserving Minerals. Dated Jan. 20, 1910; with Warrant of Registration thereon, on behalf of said Grantee. Presented by Don. Stewart, Register of Sasines. Lib. 43. 25. Sutherland, in Parish of Clyne. Dated Feb. 15, 1910; with Warrant of Registration thereon, on behalf of said Grantee. Presented by Don. Stewart, Register of Sasines. Lib. 43, 32.

14 (No. 1) Mar. 2. 1910. 10-11. Disp. by Trustees and Executors of GEORGE M<sup>c</sup>LEAY, Solicitor, Tain-To Robert MacKay, Retired Contractor, The Meadows, Dornoch,-of Lot of Building ground measuring 45 Feet in front and 100 Feet backwards, with Buildings thereon, bounded on the south by ARGYLE STREET, DORNOCH, being part of the Earldom and Estate of SUTHERLAND, in Parish of Dornoch. Dated Feb. 14 and 16, 1910; with Warrant of Registration thereon, on behalf of said Grantee. Presented by Don. Stewart, Register of Sasines.

Lib. 43. 34.

1910.

15 (No. 1) Mar. 8, 1910. 10-11. Bond for £100, and Disp. in security, by DAVID GORDON MELVILLE, Chemist, Brora-To Raimes, Clark & Company, Limited, Manufacturing Chemists, Edinburgh,-of 822 square Yards of ground, with Buildings thereon, in Village of BRORA, bounded on the west by the Public Road and on the south by the Road leading into Brora Railway Station, in Earldom and Estate of SUTHERLAND and Parish of Clyne. Dated Mar. 7, 1910; with Warrant of Registration thereon, on behalf of said Raimes, Clark & Company, Limited. Presented by Don. Stewart, Register of Sasines. Lib. 43. 37.

16 (No. 1) Mar. 17. 1910. 10-11. Bond for £1000 by LOVELACE SERJEANTSON of Brora, and Disp. in security by his wife LOE MARGUERITE OWSTON or SERJEANTSON, with consent of and by him-To Peter Keith, Solicitor, Thurso, -of 2347 square Yards of ground, with Dwelling House, &c. thereon, at EAST BRORA, BRORA, bounded on the south east partly by ground feued to Elizabeth Buckley or Serjeantson, being part of the Earldom and Estate of SUTHERLAND, in Parish of Clyne. Dated and ratified Mar. 10, 1910; with Warrant of Registration thereon, on behalf of said Grantee. Presented by Don. Stewart, Register of Sasines. Lib. 43. 39.

(No. 1) Mar. 26. 1910. 10—11. 17Bond for £1000 by Trustees of the late JOHN REOCH GILCHRIST of Ospisdale, and *Disp.* in security by said Trustees, with consent of Catherine Rose Gilchrist or Witherby and her husband Arthur George Witherby residing at Newtown Grange, Newtown, Berkshire, Jane Georgina Gilchrist or Lyon and her husband Alexander Lyon, sometime Lieut., R.N., late of Acharoa, New Zealand, now residing at 18 St. Leonards Terrace, Chelsea, London, and his daughter Kathleen Jane Lyon-To Edith Weston or Murray, wife of William Murray, sometime Farmer, Pulrossie, now Director of J.... Watson Lyall & Company, Limited, 118 Pall Mall, London, and residing in London,—of (I.) the Town and lands of HOSPISDALE or OSPISDALE, with the Pendicle called Reaninish, (II.) Town and lands of Ardens, in Parish of Creich, and (III.) parts of the lands of Spinningdale, being part of the Estate of Pulrossie, consisting of the following Parcels, viz., (1) the Arable lands of Balnastrone, consisting of 7 Acres 3 roods 21 falls, (2) the Arable lands of the Mains of Spinziedale, now called Spinningdale, consisting of 15 Acres 32 falls, (3) 2 Acres 2 roods 29 falls of Arable lands in the occupation of ..... Miller, and (4) additional part of the lands of Spinziedale now called Spinningdale, consisting of 6 Acres 38 falls of ground, 8 Acres 1 rood 31 falls of Pasture ground, and 7 Acres 26 falls of natural Woods,—extending in whole to 47 Acres 2 roods 21 falls, with the Mill of Spinziedale thereon, all contiguous and bounded on the south by the Kyle or Firth of Dornoch, on the north partly by the Road from Dornoch to Bonar by Loch Migdale and on the east partly by the Bay of Spinningdale, with the Minerals, in Parish of Creich, with right to the Water of the Loch of Migdale on the lands and Estate of Skibo, and to the Mill Dam of the Corn Mill and Mill Streams, and privilege of Moss from Mosses in the Estate of Pulrossie and right to Shores and Fishings thereto corresponding, and to Quarry Stones from the lands of Pulrossie, Spinziedale or Estate of Skibo. Dated Feb. 7 and 10 and Mar. 5 and 8, 1910; with Memorandum annexed, signed by W. MURRAY,--approving of said Bond; with Warrant of Registration thereon, on behalf of said Grantee. Presented by Don. Stewart, Register of Sasines. Lib. 43. 43.

### 1910.

LAND, K. Embo, Dor of EMBO, being part LAND and reserving I Registratio Don. Stews

19 Disp. by A Golspie A Labourer, 0in conjunce  $417_{170}$  Yar been erect east by the Earldom a: Dated App on behalf Register of

20 Feu Ch. b LAND, K. of  $2\frac{42}{100}$  Ac north west the Entai COUNTR Minerals. tion there Stewart, F

21 Feu Ch. b LAND, K Cumming, ground, in Main Roa Road lead and Estate Parish of 1910; wit Grantee.

> 22 Disp. by A Embo, Do Ross, wife liferent u Village of being par Feu Ch. t Earldom Reay, in Warrant Presented

23 Feu Ch. E LAND, B —of 667 or front Entailed I of REAY Nov. 17, behalf of by Don. S

12 (No. 1) Feb. 28. 1910. 10-11. Disch. by HUGH DOUGLAS, Farmer, Little Dalcross, Croy, -disburdening of Bond (dated 9th, and recorded in this Register 23rd Feb. 1909) for £350, by Andrew Ross, Hotelkeeper, Brora, 1555 square Yards of ground, bounded on the north east by GOWER STREET, BRORA, in Parish of Clyne. Dated Jan. 18, 1910; with Warrant of Registration thereon, on behalf of said Andrew Ross. Presented by Don. Stewart, Register of Sasines. Lib. 43. 31.

13 (No. 2) Feb. 28. 1910. 10-11. Bond for £250, and Disp. in security, by NEIL MACKAY, Baker and Confectioner, Brora-To Donald MacKay, Police Constable there,-of 1555 square Yards of ground, with Buildings thereon, bounded on the north east by GOWER STREET, BRORA, being part of the Earldom and Estate of

18 (No. 1) Apr. 12. 1910. 10-11. Few Ch. by CROMARTIE, DUKE AND EARL OF SUTHER- 24 Extract D GORDON is entitle mentione Bonar Br ground, BONAR Bonar Br recorded tration th mitted by Sasines. 1910.

### 910; with d Grantee.

. 43. 32.

10-11. M<sup>c</sup>LEAY, ractor, The asuring 45 ags thereon, ORNOCH, LAND, in 910; with d Grantee.

b. 43. 34.

10---11. GORDON ; Company, 822 square Village of and on the Station, in th of Clyne. thereon, on Presented

b. **43.** 37.

10—11. N of Brora, GUERITE id by him re Yards of ST BRORA, and feued to he Earldom rne. Dated Registration rd by Don. b. 43, 39.

10-11. N REOCH ity by said Hilchrist or herby residne Georgina Lyon, somenow residing his daughter ray, wife of ow Director ed, 118 Pall e Town and he Pendicle s, in Parish gdale, being ne following e, consisting f the Mains of 15 Acres lands in the part of the nsisting of 6 of Pasture xtending in

l of Spinziesouth by the by the Road on the east Minerals, in the Loch of to the Mill privilege of nd right to to Quarry or Estate of 1910; with approving of n, on behalf Register of . 43. 43.

10—11. SUTHER- 1910.

LAND, K.G.—*To* Alexander Mackay "More W," Fisherman, Embo, Dornoch,—of 1125 square Yards of ground, in Village of EMBO, bounded on the east and west by Passages or Lanes, being part of the Entailed Earldom and Estate of SUTHER-LAND and the Country of REAY, in Parish of Dornoch, reserving Minerals. Dated Mar. 22, 1910; with Warrant of Registration thereon, on behalf of said Grantee. Presented by Don. Stewart, Register of Sasines.

Lib. 43. 49.

19 (No. 2) Apr. 12. 1910. 10—11. *Disp.* by ARCHIBALD ARGO, Solicitor and County Clerk, Golspie—*To* Lauchlan (sometime designed Lachlan) Gordon, Labourer, Golspie, and his wife Alexandrina Munro or Gordon, in conjunct fee and liferent, and the survivor, in fee,—of  $417\frac{7}{10}$  Yards of ground, on which a Dwelling House, &c. have been erected, in Village of GOLSPIE, bounded on the south east by the MAIN STREET of said Village, being part of the Earldom and Estate of SUTHERLAND, in Parish of Golspie. Dated Apr. 9, 1910; with Warrant of Registration thereon, on behalf of said Grantees. Presented by Don. Stewart, Register of Sasines.

Lib. 43. 55.

20 (No. 1) Apr. 16. 1910. 10-11. Feu Ch. by CROMARTIE, DUKE AND EARL of SUTHER-LAND, K.G.—To Ethel Lloyd, 28 Coleherne Court, London, of  $2\frac{4.9}{100}$  Acres of ground in BRORA VILLAGE, bounded on the north west partly by an accommodation Road, being part of the Entailed Earldom and Estate of SUTHERLAND and COUNTRY OF REAY, in Parish of Clyne,—reserving Minerals. Dated Mar. 22, 1910; with Warrant of Registration thereon, on behalf of said Grantee. Presented by Don. Stewart, Register of Sasines.

Lib. 43. 57.

21 (No. 1) Apr. 19. 1910. 10—11. Feu Ch. by CROMARTIE, DUKE AND EARL OF SUTHER-LAND, K.G.—To May Miller or Cumming, wife of William Cumming, Fisherman, Embo,—of 1111 square Yards of ground, in Village of EMBO, bounded on the south by the Main Road into said Village and on the north west by another Road leading into Embo, being part of the Entailed Earldom and Estate of SUTHERLAND and COUNTRY oF REAY, in Parish of Dornoch,—reserving Minerals. Dated Mar. 22, 1910; with Warrant of Registration thereon, on behalf of said Grantee. Presented by Don. Stewart, Register of Sasines. Lib. 43. 63.

22 (No. 1) Apr. 23. 1910. 10—11. Disp. by ALEXANDER MACKAY "MORE W," Fisherman, Embo, Dornoch—To his sister Annie Mackay "More W" or Ross, wife of William Ross, Baker there, in liferent for her liferent use allenarly,—of 562 square Yards of ground, in Village of EMBO, bounded on the west by a Passage or Lane, being part of the subjects [1125 square Yards] described in Feu Ch. to said Granter, recorded 12th Apr. 1910, and of the Earldom and Estate of SUTHERLAND and the Country of Reay, in Parish of Dornoch. Dated Apr. 20, 1910; with Warrant of Registration thereon, on behalf of said Grantee. Presented by Don. Stewart, Register of Sasines.

Lib. 43. 69.

23 (No. 1) May 2. 1910. 10-11. Feu Ch. by CROMARTIE, DUKE AND EARL OF SUTHER-LAND, K.G.—To Trustees for the Brora Temperance Society, --of 667 square Yards of ground, bounded on the south west or front by GOWER STREET, BRORA, being part of the 25 (No. 1) May 18. 1910. 10—10.30. Disch. by ALFRED NEWTON MACAULAY, Solicitor, Golspie,—disburdening of Bond (dated 30th May, and recorded in this Register 2nd Jun. 1906) for £250, by Peter Stuart, Distillery Manager, Clynelish, Brora,—the subjects described in said Bond [viz., 2613 square Yards of ground, with Dwelling House known as BUONA VISTA, &c. thereon, at EAST BRORA, bounded on the south west by the Accommodation Road to Brora Golf Links, in Parish of Clyne]. Dated May 16, 1910; with Warrant of Registration thereon, on behalf of said Peter Stuart. Transmitted by Post, and presented by Don. Stewart, Register of Sasines.

Lib. 43. 81.

26 (No. 1) May 19. 1910. 10-10.30. Disch. by ELIZABETH RAY residing sometime at 25 Victoria Street, now at 77 Whitehall Road, Aberdeen,—disburdening of Bond (dated 1st, and recorded in this Register 12th Dec. 1888) for £170, by Alexander Macleod Murray, Merchant, residing at Bridgend, Lairg, sometime residing at Gruids, Lairg,—a Lot of ground [1945 square Yards], with Dwelling House, &c. thereon [near the FERRY of LAIRG, being part of the lands and Estate of GRUIDS], in Parish of Lairg. Dated May 11, 1910; with Warrant of Registration thereon, on behalf of said Alexander Macleod Murray. Transmitted by Post, and presented by Don. Stewart, Register of Sasines.

Lib. 43, 82.

27 (No. 1) May 24. 1910. 10-10.30. *Disp.* by JAMES DONALD MACRAE, M.D.,C.M., residing at Bonar Bridge, with consent of and by BETSY ROSS, Hotel-Keeper, Commercial Hotel there, and also with consent of George Craig, Watchmaker there—*To* Jessie M°Intosh or Craig, wife of said George Craig,—of a Lot of ground, with Dwelling House thereon, in Village of BONAR BRIDGE, bounded on the south by and extending 52½ Feet along the Parliamentary Road passing through said Village, being part of the Estate of SKIBO, in Parish of Creich. Dated May 9 and 11, 1910; with relative *Certificate* annexed; with Warrant of Registration thereon, on behalf of said Grantee. Transmitted by Post, and presented by Don. Stewart, Register of Sasines.

Lib. 43, 83.

28 (No. 1) May 25. 1910. 10—10.30. Disp. by ELIZABETH MARY HOGAN or YOUNG, with consent of and by her husband JOHN SINCLAIR YOUNG, Shipmaster, residing sometime at 371 Great Western Road, Aberdeen, now at Trenabie Hotel, Westray, Orkney, and also with consent of Alexander Macleod Murray, sometime Merchant, and residing at Gruids, Lairg, and Elizabeth Ray residing sometime at 25 Victoria Street now at 77 Whitehall Road, Aberdeen—To William George Matheson Macleod, Merchant, Bridge End, Lairg,—of 1945 square Yards of ground, with Buildings thereon, near the FERRY of LAIRG, bounded on the west by the Public Road from Lairg to Achany and on the east by the River Shin, being part of the lands and Estate of GRUIDS, in Parish of Lairg. Dated Apr. 13 and May 4 and 11, and ratified Apr. 13, 1910; with Warrant of Registration thereon, on behalf of said Grantee. Transmitted by Post, and presented by Don. Stewart, Register of Sasines.

Lib. 43. 86.

29 (No. 2) May 25, 1910. 10.30-11. Disp. by GEORGE GORDON, Cork Merchant, 46 Castle Street, Haulgh, Bolton-To Donald Allan Forbes, Baker, West End, Bonar Bridge,-of 17 Falls of ground, with Dwelling House, &c. thereon, in Village of BONAR BRIDGE,

Entailed Earldom and Estate of SUTHERLAND and Country of REAY, in Parish of Clyne,—reserving Minerals. Dated Nov. 17, 1909; with Warrant of Registration thereon, on behalf of said Grantees. Transmitted by Post and presented by Don. Stewart, Register of Sasines. Lib. 43. 71.	bounded on the south by the Road from Bonar Bridge to Portinlick, in Parish of Creich. Dated May 16, 1910; with Warrant of Registration thereon, on behalf of said Grantee. Transmitted by Post, and presented by Don. Stewart, Register of Sasines. Lib. 43. 89.
24 (No. 1) May 13. 1910. 10-10.30. Extract Decr. by Sheriff of Chancery,—finding that GEORGE GORDON, Cork Merchant, 46 Castle Street, Haulgh, Bolton, is entitled to procure himself infeft in the subjects after mentioned, in which his father Alexander Gordon, Flesher, Bonar Bridge, died last vest and seised, viz.,—17 Falls of ground, with Dwelling House, &c. thereon, in Village of BONAR BRIDGE, bounded on the south by the Road from Bonar Bridge to Portinlick, in Parish of Creech. Dated and recorded in Chancery Apr. 19, 1910; with Warrant of Regis- tration thereon, on behalf of said George Gordon. Trans- mitted by Post, and presented by Don. Stewart, Register of Sasines. Lib. 43. 79.	30 (No. 1) Jun. 4. 1910. 10.30—11. Bond for £1150, and Disp. in security, by GEORGE SINCLAIR, Station Hotel, Brora—To Anne Louisa Gordon Torry or Aitken, widow, residing at 3 Ardross Street, Inver- ness,—of the following 2 Pieces of ground at EAST BRORA, viz., (I.) 4840 square Yards, bounded on the south by the Road to Brora Golf Links, and (IL) 2106 square Yards, bounded on the south west partly by an Accommodation Road, being both parts of the Earldom and Estate of SUTHERLAND, in Parish of Clyne. Dated May 26, 1910; with Warrant of Registration thereon, on behalf of said Grantee. Trans- mitted by Post, and presented by Don. Stewart, Register of Sasines. Lib. 43. 90.
	•

55 (No. 1) Oct. 1. 1910. 10-10.30. Not. Instrument, Trustees of GEORGE NICOLL, M.B.,C.M., residing at Brora,—of 736 square Yards of ground, in Village of BRORA, to the west of the Public Road from Brora to Helmsdale, being part of the Earldom and Estate of SUTHER-LAND, in Parish of Clyne;—on Gen. Trust Disp. and Settl., dated 20th Jun. 1905, by said George Nicoll; and another Writ; with Warrant of Registration thereon, on behalf of said Trustees. Transmitted by Post, and presented by Don. Stewart, Register of Sasines.

Lib. 43. 188.

56 (No. 1) Oct. 3. 1910. 12-1. Minute of Consolidation by CROMARTIE SUTHERLAND LEVESON GOWER, DUKE AND EARL OF SUTHERLAND, K.G., — consolidating the Property with the immediate Superiority of 1066 square Yards of ground, on the west side of the Public Road from Lochinver to Culag [being part of the Earldom and Estate of SUTHERLAND, in Parish of Assynt]. Dated Sept. 29, 1910; with Warrant of Registration thereon, on behalf of said Duke and Earl. Presented by Thos. Leadbetter, Writer, Edinburgh.

Lib. 43. 190.

(No. 1) Oct. 8. 1910. 11 - 12. 57 Not. Instrument, Trustees of the late ISABELLA RATTRAY or FLEMING of Inchyra, who resided at Hamilton House, Perth, widow,—of, to the extent of £900, Bond (dated 4th, 6th and 10th Apr., and recorded in this Register 13th May 1895) for £2400, by Trustees of the late John Reoch Gilchrist of Ospisdale, to Arthur George Witherby,—over (I.) the Town and lands of HOSPISDALE or OSPISDALE, with Pendicle called Reaninish, (II.) the Town and lands of Ardens, in Parish of Creich, and (III.) parts of the lands of Spinningdale, being part of the Estate of Pulrossie, consisting of the following Parcels, viz., (1) 7 Acres 3 roods 21 falls of the Arable lands of Balnastrone on the west side of the Burn of Spenziedale, (2) 15 Acres 32 falls of the Arable lands of Mains of Spenziedale now called Spinningdale on the east side of said Burn, (3) 2 Acres 2 roods 29 falls of Arable lands in the occupation of .... Miller, (4) additional part of the lands of Spenziedale now called Spinningdale, consisting of 6 Acres 38 falls to the eastward of said Mains, 8 Acres 1 rood 31 falls of Pasture ground, and 7 Acres 26 falls of natural Woods extending in whole to 47 Acres 2 roods 21 falls, with the Mill of Spenziedale thereon, all contiguous and bounded on the south by Kyle or Firth of Dornoch, on the north partly by the Road from Dornoch to Bonar by Loch Migdale and on the east partly by the Bay of Spinningdale, with Minerals, in Parish of Creich, with right to the Water of the Loch of Migdale on the lands and Estate of Skibo, and to Mill Dam of Corn Mill and Mill Streams, and privilege of Moss from Mosses in the Estate of Pulrossie, and right to Shores and to Stones from the lands of Pulrossie, Spenziedale or Estate of Skibo, &c. ;-on Extract Gen. Trust Disp. and Settl., dated 31st Oct. 1905, and Codicil, both recorded in Books of Council and Session 29th Mar. 1910, by said Isabella Rattray or Fleming; with Warrant of Registration thereon, on behalf of said Trustees. Presented by Joseph S. Brown, Writer, Edinburgh.

Lib. 43. 191.

58 (No. 1) Oct. 10. 1910. 10—10.30. Feu Ch. by CROMARTIE, DUKE AND EARL OF SUTHER-LAND, K.G.—To Hughina Kerr, Postmistress, Drumbeg, Assynt,—of 32 Poles 21 square yards of ground, at DRUM-BEG, bounded on the south west by the Public Road from Drumbeg to Nedd, being part of the Entailed Earldom and Estate of SUTHERLAND and Country of REAY, in Parish of Assynt,—reserving Minerals. Dated Mar. 22, 1910; with Warrant of Registration thereon, on behalf of said Grantee. Transmitted by Post, and presented by Don. Stewart, Register Merchant, Bonar Bridge,—of, to the extent of £350 (being balance remaining due), Bond (dated 6th, 9th and 12th, and recorded in this Register 27th May 1905) for £500, by D. MacDonald & Sons, Merchants, Lairg, and George MacDonald, Merchant there, and Annie MacInnes or MacDonald, widow of James MacDonald, Merchant there, as Partners of said Firm, and as individuals, and by Mary MacDonald, Margaret MacDonald, Annie MacDonald, Isabella Jessie MacDonald and Georgina MacDonald, daughters of said Annie MacInnes or MacDonald,—and also the subjects described in said Bond [viz., 1560 square Yards of ground, with Buildings thereon, at LAIRG, bounded on the south west by the Public Road from Lairg to Tongue, being part of the Earldom and Estate of SUTHERLAND, in Parish of Lairg]. Dated Oct. 6, 1910; with Warrant of Registration thereon, on behalf of said Assignee. Transmitted by Post, and presented by Don. Stewart, Register of Sasines.

Lib. 44. 11.

61 (No. 2) Oct. 12. 1910. 10.30--11. Disch. by HECTOR ROSS, Blacksmith, Gledfield, Ardgay, Parish of Kincardine, as an individual, and as Executor dative of his brother MALCOLM FRASER ROSS, Blacksmith, Gledfield aforesaid,—disburdening of Bond (dated 13th, and recorded in this Register 17th Jun. 1896) for £400, by David Ross, Inspector of Poor, Bonar Bridge, to said Malcolm Fraser Ross (therein named Malcolm Ross) and said Hector Ross, the subjects described in said Bond [viz, Piece of Building ground, with Dwelling House called ORIEL COTTAGE, &c. thereon, at BONAR BRIDGE, being part of the Estate and Barony of SKIBO and others, in Parish of Creich] Dated Oct. 10, 1910; with Warrant of Registration thereon, on behalf of said David Ross. Transmitted by Post, and presented by Don. Stewart, Register of Sasines.

Lib. 44. 14.

62 (No. 3) Oct. 12. 1910. 3—4. Bond for a Cash Credit of £850, and Disp. in security, by THE TERRITORIAL FORCE ASSOCIATION OF THE COUNTY OF SUTHERLAND—To the Secretary of The Public Works Loan Commissioners,—of ½ Acre of ground, with Buildings thereon, bounded on the north east by GOWER STREET, BRORA, being part of the Earldom and Estate of SUTHERLAND and Country of REAY, in Parish of Clyne. Dated Sept. 16, 1910; with Warrant of Registration thereon, on behalf of said Grantee. Presented by Wallace R. Smith, Writer, Edinburgh. Lib. 44. 14.

63 (No. 1) Oct. 17. 1910. 10-10.30. Disch. by THE STANDARD PROPERTY INVESTMENT COMPANY, LIMITED, Edinburgh,-disburdening, to the extent of £150, of Bond (dated 6th, 9th and 12th, and recorded in this Register 27th May 1905) for £500, by D. MacDonald and Sons, Merchants, Lairg, and George MacDonald, Merchant there, and Annie Macinnes or MacDonald, widow of James MacDonald, Merchant there, as Partners of said Firm, and as individuals, and by Mary MacDonald, Margaret MacDonald, Annie MacDonald, Isabella Jessie MacDonald and Georgina MacDonald, daughters of said Annie MacInnes or MacDonald, --the subjects described in said Bond [viz., 1560 square Yards of ground, with Buildings thereon, at LAIRG, bounded on the south west by the Public Road from Lairg to Tongue, being part of the Earldom and Estate of SUTHERLAND, in Parish of Lairg]. Dated Oct. 6, 1910; with Warrant of Registration thereon, on behalf of said Annie MacInnes or MacDonald. Transmitted by Post, and presented by Don. Stewart, Register of Sasines. Lib. 44. 21.

the Firm o for said Firing right of La the decease Duke and of Building back, and HELMSD. 1910),—of by Dunrob Road, bein SUTHERI —reserving of Registra mitted by Sasines.

66 Disp. by E and by h Dornoch--ground, w Garden gro in front al at the sout of land and MANSE, ment of H entry to t Dornoch Dec. 9, 18 Disp. and Neill Gal Coatbridge

> 67 Not. Instr

Stewart, 1

1 Torrisda the imme Minute; recorded Gallie, as with Doc Charles I Post, and

> 68 Disp. by M.B.,C.M Brora,—co thereon, Road fro and Esta Nov. 9, behalf of by Don. S

69 Bond for and Disp Alfred N —of the Dated N Warrant Transmit of Sasine

of Sasines. Lib. 44. 3.

59 (No. 2) Oct. 10. 1910. 10—10.30. Disp. by DAVID ROSS, Inspector of Poor, Bonar Bridge—To Thomas Murray Robertson, Medical Practitioner, Singapore, —of Piece of Building ground, with Dwelling House called ORIEL COTTAGE, &c. thereon, at BONAR BRIDGE, being part of the Estate and Barony of SKIBO and others, in Parish of Creich. Dated Oct. 1, 1910; with Warrant of Registration thereon, on behalf of said Grantee. Transmitted by Post, and presented by Don. Stewart, Register of Sasines.

Lib. 44. 9.

60 (No. 1) Oct. 12. 1910. 10-10.30. Assig. by THE STANDARD PROPERTY INVESTMENT COMPANY, LIMITED, Edinburgh—To John Alexander Polson, 64 (No. 1) Oct. 19. 1910. 10.30—11. Disp. by WILLIAMINA MACKAY or CAMPBELL (formerly WILLIAMINA MACKAY), Postmistress, Dornoch, with consent of and by her husband ALEXANDER CAMPBELL, Commission Agent there—To George Bell residing in Dornoch, —of 630 square Yards of ground, with Dwelling House, &c. thereon, bounded on the south by CASTLE STREET, DORNOCH, and on the east by Dornoch Burn, being part of the Earldom and Estate of SUTHERLAND, in Parish of Dornoch. Dated and ratified Oct. 14, 1910; with Warrant of Registration thereon, on behalf of said Grantee. Transmitted by Post, and presented by Don. Stewart, Register of Sasines.

Lib. 44. 22.

65 (No. 1) Oct. 24. 1910. 10-10.30. Feu Ch. by CROMARTIE, DUKE AND EARL OF SUTHER-LAND, K.G.—To William Ross, John Alexander Ross, Helen Ross and Jane Ross, all residing in Helmsdale, Partners of 70 Assig. b EWING bartonsh Ronald Hon. Ma 24th, at £50,000 Ross of Barony describe d, R

of

IT nt

in

nd

nt es as Id,

na ld, ds

on

ue,

in of

or

rly ith LL

 $\mathbf{ch}_{i}$ 

&c. CT, of of

; of

ted

ER-

len

of

the Firm of G. Ross & Company, Merchants there, as Trustees for said Firm, and Partners thereof (said Grantees being in right of Lease, recorded in this Register 4th Sept. 1873, by the deceased George Granville Sutherland Leveson Gower, Duke and Earl of Sutherland, to William Ross jun., of a Lot of Building ground measuring 47 Feet in front and 80 Feet back, and bounded on the north by DUNROBIN STREET, HELMSDALE, which has been renounced as from Whitsunday 1910),-of 419 square Yards of ground, bounded on the north by Dunrobin Street, Helmsdale, and on the south by a back Road, being part of the Entailed Earldom and Estate of SUTHERLAND and Country of REAY, in Parish of Kildonan, -reserving Minerals. Dated Sept. 17, 1910; with Warrant of Registration thereon, on behalf of said Grantees. Transmitted by Post, and presented by Don. Stewart, Register of Sasines. Lib. 44. 25.

66 (No. 1) Nov. 4. 1910. 10--10.30. Disp. by ELIZABETH HOYES or TAYLOR, with consent of and by her husband DONALD TAYLOR, Sheriff Clerk, Dornoch—To Donald Gallie, Grocer there,—of Piece of ground, with Dwelling House and back Wing thereon, and Garden ground thereto attached, measuring 32 Feet 4½ inches in front along ELDER ROW and 140 Feet backwards, bounded at the south by Elder Row, being part of House and Tenement of land and Yard adjoining called the PARSON of ASSINT'S MANSE, with Houses, Yards, &c. thereto belonging, and Tenement of Houses and Yards contiguous thereto at the north entry to the Town of DORNOCH, in Burgh and Parish of Dornoch (under reservation of a right of Passage). Dated Dec. 9, 1890; with Warrant of Registration thereon, of said Disp. and of relative Not. Instrument, on behalf of Charles Neill Gallie, Railway Clerk, 1 Torrisdale Street, Blairhill, Coatbridge. Transmitted by Post, and presented by Don. Stewart, Register of Sasines. Lib. 44. 32.

67 (No. 2) Nov. 4. 1910. 10-10.30. Not. Instrument, CHARLES NEILL GALLIE, Railway Clerk, 1 Torrisdale Street, Blairhill, Coatbridge,—of the subjects in the immediately preceding Minute;—on the Disp. in said Minute; and Extract Decr. of Gen. Serv., dated 18th, and recorded in Chancery 25th Oct. 1910, of said Charles Neill Gallie, as heir of his father Donald Gallie, Grocer, Dornoch; with Docquet and Warrant of Registration on behalf of said Charles Neill Gallie, both written thereon. Transmitted by Post, and presented by Don. Stewart, Register of Sasines.

Lib. 44. 34.

68 (No. 1) Nov. 12. 1910. 10.30—11. Disp. by Trustees of the deceased GEORGE NICOLL, M.B.,C.M., who resided at Brora—To John Ross, Draper, Brora,—of 736 square Yards of ground, with Buildings thereon, in Village of BRORA, to the west of the Public Road from Brora to Helmsdale, being part of the Earldom and Estate of SUTHERLAND, in Parish of Clyne. Dated Nov. 9, 1910; with Warrant of Registration thereon, on behalf of said Grantee. Transmitted by Post, and presented by Don. Stewart, Register of Sasines. Lib. 44. 38.

69 (No. 2) Nov. 12. 1910. 10.30-11. Bond for £350 (besides £1 yearly for Premium of Insurance), and Disp. in security, by JOHN ROSS, Draper, Brora-To Alfred Newton Macaulay, Solicitor and Bank Agent, Golspie, -of the subjects in the immediately preceding Minute. Dated Nov. 11, 1910; containing Clause of Direction; with Warrant of Registration thereon, on behalf of said Grantee. Transmitted by Post, and presented by Don. Stewart, Register of Sasines. Lib. 44. 40. Warrant of Registration thereon, on behalf of said Assignees. Presented by D. W. H. Cuthbert, Writer, Edinburgh.

Lib. 44. 43.

[The Writ in the immediately preceding Minute is engrossed at length in the 121st Book of the Division of this Register applicable to the County of Ross and Cromarty, commencing on folio 120 .]

71 (No. 2) Nov. 16. 1910. 1—2. Assig. by Trustees of the deceased Sir ARCHIBALD ORR EWING of Ballikinrain, Stirlingshire, and Lennoxbank, Dumbartonshire, Bart.—To Mar. Con. Trustees of the deceased Hon. Ronald Henry Fulke Greville, Lieut., 1st Life Guards, and the Hon. Margaret Helen Anderson or Greville,—of, to the extent of £10,000, Bond (dated 24th, and recorded in this Register 29th May 1894) for £30,000, by Sir Charles Henry Augustus Frederick Lockhart Ross of Balnagown, Bart.,—and also, *inter alia*, the lands and others in the immediately preceding Minute. Dated Nov. 7, 9 and 11, 1910; with Warrant of Registration thereon, on behalf of said Assignees. Presented by D. W. H. Cuthbert, Writer, Edinburgh.

Lib. 44, 43.

[The Writ in the immediately preceding Minute is engrossed at length in the 121st Book of the Division of this Register applicable to the County of Ross and Cromarty, commencing on folio 128.]

72 (No. 1) Nov. 18. 1910. 10.30 --11. Not. Instrument, MARY RAMSAY residing at Cherry Grove, Bonar Bridge,---of Piece of Building ground, at BONAR BRIDGE, being part of the Estate and Barony of SKIBO and others, in Parish of Creich, which subjects are referred to in the Will after mentioned as the House Cherry Grove and grounds at Bonar Bridge, which belonged to Alexander Ramsay;--on Extract Will, dated 10th Oct. 1905, and recorded in Books of Council and Session 12th Mar. 1910, by her father the late Alexander Ramsay, retired Gamekeeper, residing in Bonar Bridge; and another Writ; with Warrant of Registration thereon, on behalf of said Mary Ramsay. Transmitted by Post, and presented by Don. Stewart, Register of Sasines.

Lib. 44. 44.

73 (No. 1) Nov. 19. 1910. 10—10.30. Disp. by THE HALIFAX AND HUDDERSFIELD UNION BANKING COMPANY, LIMITED, Halifax, and subscribed by the Liquidator thereof—To The Halifax Joint Stock Banking Company, Limited, Halifax,—of the 9 Penny lands of MAC-KAILL, including that Portion called BALBLAIR, in Earldom of Sutherland, and a small portion of the lands and Barony of Skibo, to the east of said lands of Mackaill and Balblair, all in Parish of Creich, with Teinds (excepting from said portion of the lands and Barony of Skibo, all right of Salmon or other Fishings, Commonty or common Pasturage, or other rights or servitudes which may belong or attach thereto as forming part of said lands and Barony). Dated Sept. 28, 1910; with Warrant of Registration thereon, on behalf of said Halifax Joint Stock Banking Company, Limited. Transmitted by Post, and presented by Don. Stewart, Register of Sasines.

Lib. 44. 46.

74 (No. 1) Nov. 24. 1910. 10-10.30. Disp. by CHARLES NEILL GALLIE, Railway Clerk, 1 Torrisdale Street, Blairhill, Coatbridge—To Donald Mackenzie, Grocer and Wine Merchant, Dornoch,—of Piece of ground, with Dwelling House and back Wing thereon, and Garden ground thereto attached, measuring 32 Feet 4½ inches in front along ELDER ROW and 140 Feet backwards, bounded at the south by Elder Row, being part of House and Teuement of land and Yard adjoining called the PARSON of ASSINT'S MANSE, with Houses, Yards, &c. thereto belonging, and Tenement of Houses and Yards contiguous thereto at the north entry to the Town of DORNOCH, in Burgh and Parish of Dornoch (under reservation of a right of Passage). Dated Nov. 9, 1910; with Warrant of Registration thereon, on behalf of said Grantee. Transmitted by Post, and presented by Don. Stewart, Register of Sasines. Lib. 44. 49.

70 (No. 1) Nov. 16. 1910. 1-2. Assig. by Trustees of the deceased Sir ARCHIBALD ORR EWING of Ballikinrain, Stirlingshire, and Lennoxbank, Dumbartonshire, Bart.—To Mar. Con. Trustees of the deceased Hon. Ronald Henry Fulke Greville, Lieut., 1st Life Guards, and the Hon. Margaret Helen Anderson or Greville,—of Bond (dated 24th, and recorded in this Register 29th May 1894) for £50,000, by Sir Charles Henry Augustus Frederick Lockhart Ross of Balnagown, Bart,—and also, *inter alia*, the lands and Barony of BALNAGOWN, and other lands and others, all as described in said Bond. Dated Nov. 7, 9 and 11 1910; with

75 (No. 1) Dec. 12. 1910. 11—12. Extract Decr. of Sp. Serv. (embracing a Gen Serv.) by the Sheriff of Chancery—Of ISABELLA MACKENZIE and MARY CATHERINE BARRETT MACKENZIE residing at 22 London Street, Edinburgh, as heirs portioners of their father, the late THOMAS MACKENZIE, sometime Merchant, Lochinver, and who afterwards resided at 35 Scotland Street, Edinburgh, and afterwards at 22 London Street there,—in 1892 square Yards of ground, at FELING, LOCHINVER, bounded on the north west by the Public Road, being part of the Earldom and Estate of SUTHERLAND, in Parish of Assynt. Dated 10th, and recorded in Chancery 16th Nov. 1910; with Warrant of Registration thereon, on behalf of said Isabella Mackenzie and Mary Catherine Barrett Mackenzie. Presented by John Cameron, Solicitor, Edinburgh.

Lib. 44. 52.

76 (No. 1) Dec. 31. 1910. 10.30—11. Bond for £300, and Disp. in security, by HUGHINA KERR, Postmistress, Drumbeg, Assynt—To Robert Garden, Merchant, Kirkwall,—of 32 Poles 21 square yards of ground, with Buildings thereon, at DRUMBEG, bounded on the south west by the Public Road from Drumbeg to Nedd, being part of the Earldom and Estate of SUTHERLAND, in Parish of Assynt. Dated Nov. 30, 1910; with Warrant of Registration thereon, on behalf of said Grantee. Transmitted by Post, and presented by Don. Stewart, Register of Sasines.


Lib. 44. 54.

Edinburgh : Printed by Neill & Company, Limited, for His Majesty's Stationery Office.

## INDEX OF PERSONS.

### SUTHERLAND.

### $1\,9\,1\,1.$



В	Harriet Grant, or Suttle, Dame, Trustees of, 47 CRAIG— Archibald, 54 CREICH— United Free Church Communities	${f F}$
BANK OF SCOTLAND (see under SCOTLAND) BANNERMAN— Hugh George, 8 John, 9 BELL— John, 5 Margaret, or Johnstone, 7 BERNARD, LIMITED— Thomas & James, 18 BRITISH LINEN BANK—BRITISH LINEN COMPANY, 33 BROWN— Robert, 54	United Free Church Congregation of, 45	FORBES William, Trustee of, 5 FRASER Alexander, 3 George, 33 Oliver, 33, 34 William, 15, 16 FRASER & SON Oliver, 33

 $\mathbf{2}$ SUTHERLAND. 1911. GARDEN POLSON M°KENZIE----Bella, 59 Donald, 7 Elizabeth Ann Virgo, 16, 17, 18 Isabella, 27, 29 Margaret, 29 Mary Catherine Barrett, 27, 29 Robert, 16, 17, 18 G J Thomas, 27 GARDEN-Robert, 46 JACK-Janet, or Mackay, 50 JOHNSTON (see JOHNSTONE) GILCHRIST-Dugald, 57 JOHNSTONE\_ Dugald, Trustee of, 57 Fredericka Mehetabel Rumsey, or Jane Georgina, or Lyon, Trustees of, M Pennycook, Trustee of, 57 57GILFILLAN-Margaret, or Bell, 7 Robert Ross, 1 John, 63 GILLESPIE-Charles McGregor, 4 MARSTON-GILMOUR-Florence Mary, or Matheson, 23, 24 William Ewing, 30, 55 MATHESON-GOLSPIE-Donald, 23, 24 Free Church Congregation at, 13 Donald, Trustee of, 24, 26 GORDON-Florence Mary, or Marston, 23, 24 Alexander, 14 MENZIES-Dolina Munro, 36 Susan Harriet Grant, or Suttie, Isabella Pendrith, 36 Κ Dame, 42, 43 Lina (see Dolina) Susan Harriet Grant, or Suttie, Louisa, or Sutherland, 37, 38, 39, Dame, Trustees of, 48, 49 40, 41, 44 MORRISON-William, 37, 39, 41 Angus, 52 GRANT-George, 29, 59 Robert, 1 KER-Margaret, 32 GUNN-Susan Harriet Innes, Lady, Trustees Marjory, or Innes, 37 Alexander, 10 of, 42, 47, 48, 49, 51 William, Executrix of, 37 Alexander, Trustees of, 19, 20 KYDD-MUNRO-Christina, 19, 20, 21 Rosa Annat, 32 George, 14 George, 60 William, 20 Williamina, or Munro, 10 William John, 22 Williamina, or Munro, Trustee of, Williamina, or Gunn, 10 10, 21Williamina, or Gunn, Trustee of, 10, 21  $\mathbf{L}$ Η N LYON\_ Jane Georgina, or Gilchrist, Trustees of, 57 HACON-Edith Catherine Mary Dolores, 2 NORTH OF SCOTLAND HERITABLE William Llewellyn, 2 INVESTMENT COMPANY, HOYES-LIMITED, 6 Elizabeth, or Taylor, 35, 58 NORTH OF SCOTLAND AND TOWN AND COUNTY BANK, LIMITED, 8, 9 MAC (see  $M^{c}$ )

#### INNES-Marjory, or Morrison, 37

T

MCAULAY-Alfred Newton, 28 MCDONALD--Donald, 26, 28 M°INROY-Margaret, or Ross, 57 M°IVER\_\_\_ James, 22, 25 M°KAY— Angus, 35 Christina, 53, 56 George, 50 Isabel, 53, 56 Janet, or Jack, 50 Jean Macleod, 53, 56 John, 53, 56 John "Renton," 52 Thomas Murray, 31

M<sup>c</sup>

PENNYCOOK—
Charles Hamilton Mitchell, Trustee of, 57
Fredericka Mehetabel Rumsey, or Johnston, Trustee of, 57
POLSON—
Hugh, 4
Jemima, or Ross, 4, 11, 12
John, 11, 12
William, 14

Ρ

SMITH-George Stuart, Trustees of, 51 Victoria Alberta Grant, or Suttie, Trustees of, 51 STAFFORD-George Granville Sutherland Leveson Gower, Marquess of, 46 STAIR-John Hew North Gustave Henry T Hamilton Dalrymple, Earl of, 42 John Hew North Gustave Henry Hamilton Dalrymple, Earl of, Trustees of, 48, 49 STANDARD PROPERTY INVEST-MENT COMPANY, LIMITED, 27 STRATHY UNITED FREE CHURCH TAYLOR-Elizabeth, or Hoyes, 35, 58 CONGREGATION, 55 THOMAS & JAMES BERNARD, LIMI-SUTHERLAND-TED (see BERNARD, LIMITED, Donald, 15, 17, 50 George, 37, 38, 40, 41, 44 Thomas & James) Louisa, or Gordon, 37, 38, 39, 40, 41, 44 SUTHERLAND-Cromartie, Duke and Earl of, 13, 38, 39, 52 CromartieSutherlandLevesonGower,Duke and Earl of, 31, 42, 43, 46, 47, 48, 49, 51, 61, 62, 63 V George Granville Sutherland Leveson Gower, Duke and Earl of, 14, 37, 38, 39, 41 George Granville William Sutherland Leveson Gower, Duke and Earl of, 1, 19 VASS---George Granville William Suther-John, 6 land Leveson Gower, Duke and Earl of, Trustees of, 49 SUTHERLAND-County Council of, 45 SUTTIE-Harriet Grant, or Cooper, Dame, Trustees of, 47 James Grant – James Grant, Sir, Trustees of, 42, 47, 48, 49, 51 W Susan Harriet Grant, Lady, Trustees of, 42, 47, 48, 49, 51 Susan Harriet Grant, or Menzies, Dame, 42, 43 Susan Harriet Grant, or Menzies, Dame, Trustees of, 48, 49 WHITFIELD-Victoria Alberta Grant, or Smith, Louise, or Carnegie. 45 Trustees of, 51 WYLD-SWANSON-Anne Lindsay, or Christie, Trustees Andrew, 52 of, 43

 $\mathbf{R}$ 

RENTON-John Mackay, 52 RITCHIE-Robert Lamont, 5 ROSEHALL-United Free Church Congregation of, 30 ROSS--Alexander, 6 Jemima, or Polson, 4, 11, 12 Margaret, or McInroy, 57 Philip, 25

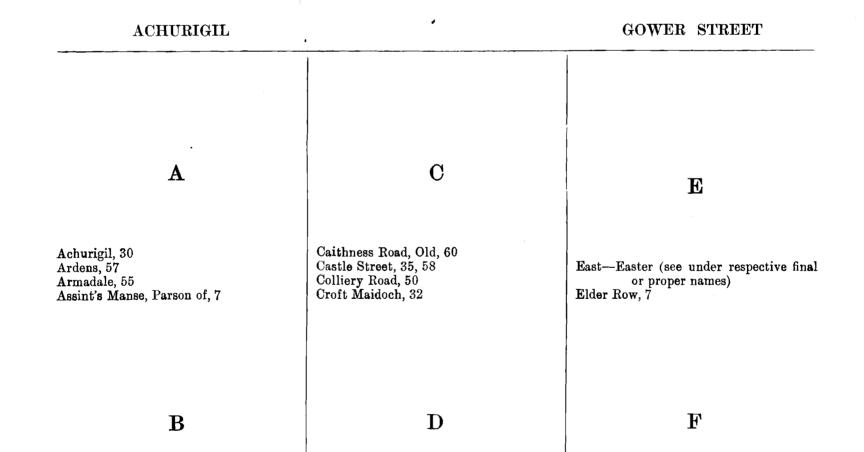
 $\mathbf{S}$ 

SCOTLAND---Bank of, 3 SCOTT-William Paterson, 23 SCOTT, CRAIG & BROWN, 54 SINCLAIR-Alexander, 34

### INDEX OF PLACES.

### SUTHERLAND.

1911.




Back Street, 1 Balloan, 10, 21 Balnastrone, 57 Balnaulton, 6 Bishopfield, 32 Bonar Bridge, 22, 25, 45 Braetongue, 53, 56 Brora— — East, 63 — Roads and Streets with proper

44, 50

names (see under initial letters) Subjects in or about, 38, 39, 41, Dog Street, 10, 21 Dornoch— — Littletown of, 19 — Roads and Streets with proper names (see under initial letters) — Subjects in or about, 2, 61, 62 Dunrobin Street, 4, 11, 12 Feling, 27, 29, 59

G

Gilchrist Square, 10, 21 Golspie— — Roads and Streets with proper names (see under initial letters) — Subjects in or about, 9, 13 Gower Street, 37, 41 1



### SUTHERLAND.

### 1911.

1 (No. 1) Jan. 5. 1911. 10.30—11. Bond for £150, and Assig. in security, by ROBERT GRANT, Mason, sometime of Evelix, Dornoch, now of Proncy Croy, Dornoch—To Robert Ross Johnstone, Chemist, Dornoch, of Lease (dated 23rd Oct. 1877 and 13th Aug. 1878, and recorded in this Register 28th Mar. 1884) by George Granville William Sutherland Leveson Gower, Duke and Earl of Sutherland,—of 2504 square Feet of Building ground, with Buildings thereon, in Royal Burgh of DORNOCH, bounded on the south by the Public Street, on the north by the BACK STREET and on the east by a Public Passage  $3\frac{1}{2}$  Feet wide, forming part of the Entailed Estate and Earldom of SUTHERLAND [in Parish of Dornoch]. Dated Dec. 31, 1910; with Warrant of Registration thereon, on behalf of said Grantee. Transmitted by Post, and presented by Don. Stewart, Register of Sasines.

Lib. 44. 56.

2 (No. 1) Jan. 23. 1911. 10—10.30. Not. Instrument, EDITH CATHERINE MARY DOLORES HACON, widow of William Llewellyn Hacon of Oversteps, Dornoch, Barrister-at-Law, otherwise designed as of 12 Old Square, Lincoln's Inn, Middlesex,—of 2 Pieces of ground at DORNOCH, viz., (I.)  $2\frac{1}{2}$  Acres, bounded on the south east by a proposed new Road, and (II.) 2610 square Yards, bounded on the south east by a new Road, being parts of the Earldom and Estate of SUTHERLAND, in Parish of Dornoch;—on Extract Gen. Disp. and Settl., dated 24th Sept. 1903, and recorded in Books of Council and Session 9th Sept. 1910, by said William Llewellyn Hacon; and other Writs; with Warrant of Registration thereon, on behalf of said Edith Catherine Mary Dolores Hacon. Transmitted by Post, and presented by Don. Stewart, Register of Sasines.

Lib. 44. 57.

ground, with Dwelling House and Shop thereon, bounded on the west by and extending 40 Feet 6 inches along STAFFORD STREET and on the south by and extending 80 Feet along DUNROBIN STREET, HELMSDALE, being part of the subjects [1660 square Yards of ground], in Parish of Kildonan, described in Feu Ch. to Robert Robertson Hill, recorded in this Register 29th Aug. 1890. Dated Jan. 31, 1911; with Warrant of Registration thereon, on behalf of said Assignee. Transmitted by Post, and presented by Don. Stewart, Register of Sasines.

#### Lib. 44, 62.

5 (No.1) Feb. 22. 1911. 10-10.30. Assig. by Trustee of the late WILLIAM FORBES, Farmer, Flode—To the Rev. Robert Lamont Ritchie, Minister of the Established Church of Creich, and residing at Creich Manse, Bonar Bridge,—of Bond (dated 15th, and recorded in this Register 17th May 1890) for £180, by John Bell, Saddler, Dornoch,—and also Piece of ground [680 square Yards] on the south side of the MAIN STREET of DORNOCH, forming part of the Earldom and Estate of SUTHERLAND, in Parish of Dornoch. Dated Feb. 14, 1911; with Warrant of Registration thereon, on behalf of said Assignee. Transmitted by Post, and presented by Don. Stewart, Register of Sasines.

#### Lib. 44. 63.

6 (No. 1) Feb. 28. 1911. 10.30-11. Bond for £120, and Assig. in security, by JOHN VASS, Merchant, Spinningdale—To The North of Scotland Heritable Investment Company, Limited, 15 Lombard Street, Inverness, —of Lease (dated 7th and 16th Apr., and recorded in this Register 14th May 1900) by Alexander Ross, Overseer, Carsegray, Parish of Rescobie, Forfarshire,—of Piece of ground on the south side and measuring 46 Feet in front of the Road from Spinningdale to Midgale, being part of 5 Acres of land in BALNAULTON, in Parish of Creich. Dated Feb. 21,

3 (No. 1) Jan. 27. 1911. 10.30—11. Disch. by the GOVERNOR AND COMPANY OF THE BANK OF SCOTLAND,—disburdening of Bond of Credit (dated 23rd, and recorded in this Register 27th Nov. 1907) for £200, by Alexander Fraser, Baker, Helmsdale,—1200 square Yards of ground, at EAST HELMSDALE, bounded on the south by a Road, being part of the Earldom and Estate of SUTHER-LAND, in Parish of Kildonan. Dated Jan. 25, 1911; with Warrant of Registration thereon, on behalf of said Alexander Fraser. Transmitted by Post, and presented by Don. Stewart, Register of Sasines.

Lib. 44. 60.

1

4 (No. 1) Feb. 8. 1911. 10.30—11. Assig. by KATE JEAN CAMERON, Kirkton, Golspie—To Charles M<sup>c</sup>Gregor Gillespie, Stationer, Dornoch,—of Boud (dated 15th, and recorded in this Register 17th Nov. 1909) for £200, by the deceased Jemima Ross or Polson, Merchant, Helmsdale, with consent of her husband Hugh Polson, sometime Merchant and Shoemaker there,—and also Piece of 1911; with Warrant of Registration thereon, on behalf of said Company. Transmitted by Post, and presented by Don. Stewart, Register of Sasines.

Lib. 44. 65.

7 (No. 1) Mar. 2. 1911. 10.30-11. Bond for £275, and Disp. in security, by DONALD MAC-KENZIE, Grocer and Wine Merchant, Dornoch-To Margaret Johnstone or Bell, wife of John Bell, Bank Agent there, -of Piece of ground, with Dwelling House and back Wing thereon, and Garden ground thereto attached [measuring 32 Feet  $4\frac{1}{2}$  inches in front and 140 Feet backwards], in ELDER ROW, DORNOCH, being the subjects described in Disp. to said Granter, recorded 24th Nov. 1910, and being part of House and Tenement of land and Yard adjoining called the PARSON OF ASSINT'S MANSE, with Houses, Yards, &c., and Tenement of Houses and Yards contiguous thereto, at the north entry to the Town of Dornoch, in Parish of Dornoch. Dated Mar. 1. 1911; with Warrant of Registration thereon, on behalf of said Grantee. Transmitted by Post, and presented by Don. Stewart, Register of Sasines.

Lib. 44. 67,

8 (No. 1) Mar. 3. 1911. 10-10.30. Disp. by HUGH GEORGE BANNERMAN, Draper, Golspie -To The North of Scotland and Town and County Bank, Limited,-of 4250 square Feet of ground, with Buildings thereon, bounded on the north by the MAIN STREET of GOLSPIE, and on the south by a Road or Footpath along the top of the Sea Beach, being part of the Earldom and Estate of SUTHERLAND, in Parish of Golspie. Dated Feb. 28, 1911; with Warrant of Registration thereon, on behalf of said Bank. Transmitted by Post, and presented by Don. Stewart, Register of Sasines.

Lib. 44. 69.

(No. 1) Mar. 8. 1911. 9 10-10.30. Disp. by JOHN BANNERMAN, Gardener, Lackham, Lacock, Wilts-To the North of Scotland and Town and County Bank, Limited,-of 800 square Yards of ground, on which Buildings have been erected, in Village of GOLSPIE, bounded on the north west by the Village Street and on the south east by high water mark, being part of the Earldom and Estate of SUTHERLAND, in Parish of Golspie. Dated Mar. 2, 1911; with Warrant of Registration thereon, on behalf of said Bank. Transmitted by Post, and presented by Don. Stewart, Register of Sasines.

Lib. 44. 71.

(No. 2) Mar. 8. 1911. 10.30-11. 10Not. Instrument, Trustee of the deceased WILLIAMINA MUNRO or GUNN, widow of Alexander Gunn, Hotelkeeper, Dornoch (otherwise designed as widow, of Rosebery Avenue, Dornoch),—of  $452\frac{1}{2}$  square Yards of ground, with Dwelling Houses, &c. thereon, being part of 860 square Yards of ground [bounded on the south by the Public Street known as DOG STREET or GILCHRIST SQUARE], sometime part of the Estate of BALLOAN, in Burgh and Parish of DORNOCH, with access from said Street by a Roadway  $7\frac{1}{2}$  Feet wide along the west boundary of adjoining ground, and access also by a Footpath 4 Feet wide along the east boundary of said adjoin-ing ground;---on Extract Gen. Trust Disp. and Settl., dated 16th Dec. 1896, and recorded in Books of Council and Session 21st Feb. 1911, by said Williamina Munro or Gunn, with consent of her said husband; and another Writ; with Warrant of Registration thereon, on behalf of said Trustee. Transmitted by Post, and presented by Don. Stewart, Register of Sasines.

#### Lib. 44. 73.

11 (No. 1) Mar. 13. 1911. 10-10.30. Extract Decr. of Sp. Serv. by Sheriff Substitute of Ross, Cromarty and Sutherland-Of JOHN POLSON, M.A., residing at 12 Moncrieff Terrace, Edinburgh, as heir of his mother Jemima Ross or Polson, sometime wife of and residing with Hugh Polson, Merchant and Shoemaker, Helmsdale, ----in Piece of ground, with Dwelling House and Shop thereon, bounded on the west by and extending 40 Feet 6 inches along STAFFORD STREET and on the south by and extending 80 Feet along DUNROBIN STREET, HELMSDALE, being part of the subjects [1660 square Yards of ground], in Parish

of Kildonan, described in Feu Ch. to Robert Robertson Hill, recorded 29th Aug. 1890. Dated 28th Feb., and recorded in Chancery 3rd Mar. 1911; with Warrant of Registration thereon, on behalf of said John Polson. Transmitted by Post, and presented by Don. Stewart, Register of Sasines.

Lib. 44. 76.

(No. 2) Mar. 13. 1911. 10 - 10.30.12Extract Decr. of Sp. Serv. by Sheriff-Substitute of Ross, Cromarty and Sutherland—Of JOHN POLSON, M.A., residing at 12 Moncrieff Terrace, Edinburgh, as heir of his mother Jemina Ross or Polson, sometime wife of and residing with Hugh Polson, Merchant and Shoemaker, Helmsdale,-in Piece of ground, with Buildings thereon, on the north side of and extending 44 Feet 6 inches along DUNROBIN STREET, HELMSDALE, being part of the subjects [1660 square Yards of ground], in Parish of Kildonan, described in Feu Ch. to Robert Robertson Hill, recorded 29th Aug. 1890. Dated 28th Feb., and recorded in Chancery 3rd Mar. 1911; with Warrant of Registration thereon, on behalf of said John Polson. Transmitted by Post, and presented by Don. Stewart, Register of Sasines. Lib. 44. 78.

Accommodation Road, being part of the Entailed Earldom and Estate of SUTHERLAND and Country of REAY, in Parish of Golspie,-reserving Minerals. Dated Jan. 22, 1911; with Warrant of Registration thereon, on behalf of said Grantees. Presented by Jas. Galloway, Writer, Edinburgh.

Lib. 44. 80.

(No. 1) Mar. 18. 1911. 10.30 - 11.Assig. by WILLIAM POLSON, Crofter, Navidale, Parish of Kildonan-To Alexander Gordon, Carpenter Contractor, Helmsdale,—of Lease (dated 25th Apr. and 2nd May 1853, and recorded in Register of Sasines for Sutherlandshire, &c. 20th Sept. 1860) by the deceased George Granville Sutherland Leveson Gower, Duke and Earl of Sutherland, K.G., to George Munro,-of 2 contiguous Lots of ground, with Houses, &c. thereon, in Village of HELMSDALE, viz., (I.) Lot of ground measuring 45 Feet 6 inches in front and 100 Feet backwards, and bounded on the south west by SUTHER-LAND STREET and on the north west by STAFFORD STREET, and (II.) Lot of ground measuring 37 Feet in front and 100 Feet backwards, and bounded on the south west by Sutherland Street, all in Parish of Kildonan. Dated Mar. 15, 1911; with Warrant of Registration thereon, on behalf of said Assignee. Transmitted by Post, and presented by Don. Stewart, Register of Sasines.

Lib. 44. 88,

15 (No. 1) Mar. 25. 1911. 10-10.30. Disch. by DONALD SUTHERLAND, Farmer, Proncy, Dornoch,-disburdening of Bond (dated 7th, and recorded in this Register 9th Jul. 1910) for £320, by William Fraser, Coal Merchant, Helmsdale,-the subjects and others described in said Bond [viz., (I.) Lot of Building ground on the west side of and extending 58 Feet along STAFFORD STREET, HELMSDALE, (II.) Lot of Building ground on the east side of and extending 59½ Feet along said Street, and (III.) Lot of Building ground occupied as a Curing Yard, bounded on the south by and extending 50 Feet along Shore Street, Helmsdale, with Buildings on said subjects, being part of the Earldom and Estate of SUTHERLAND, in Parish of Kildonan]. Dated Mar. 22, 1911; with Warrant of Registration thereon, on behalf of said William Fraser. Transmitted by Post, and presented by Don. Stewart, Register of Sasines.

Lib. 44. 90.

(No. 1) Mar. 30. 1911. 1610.30 - 11.Disp. by WILLIAM FRASER, Coal Merchant, Helmsdale, with consent of Robert Mackenzie residing there-To Elizabeth Ann Virgo Mackenzie, Porter and Ale House, Helmsdale, wife of said Robert Mackenzie,-of Lot of Building ground, with Buildings thereon, on the west side of and extending 58 Feet along STAFFÓRD STREET, HELMSDALE, being part of the Earldom and Estate of SUTHERLAND, in Parish of Kildonan. Dated Mar. 23 and 29, 1911; with Warrant of Registration thereon, on behalf of said Grantee. Transmitted by Post, and presented by Don. Stewart, Register of Sasines.

#### Lib. 44. 91.

17(No. 2) Mar. 30. 1911. 10.30—11. Bond for £250 by ÈLIZÁBETH ANN VIRGO MACKENZIE, Porter and Ale House, Helmsdale, wife of Robert Mackenzie residing there, and Disp. in security by her, with consent of her said husband-To Donald Sutherland, Farmer, Proncy, Dornoch,—of the subjects in the immediately preceding Minute. Dated Mar. 23, 1911; with Warrant of Registration thereon, on behalf of said Grantee. Transmitted by Post, and presented by Don. Stewart, Register of Sasines.

1 - 2. (No. 1) Mar. 14. 1911. 13Feu Ch. by CROMÀRTIÉ, DUKE AND EARL OF SUTHER-LAND, K.G.-To Trustees for the Congregation at Golspie belonging and adhering to the Free Church of Scotland,-of 3991 square Yards of ground at the west end of GOLSPIE VILLAGE, bounded on the south east by the Road from said Village to the Golf Course and on the south west by an Lib. 44. 93.

18(No. 1) Apr. 1. 1911. 11 - 12Bond for £300 by ELIZABETH ANN VIRGO MACKENZIE (subscribing E. A. V. MCKENZIE), Porter and Ale House, Helmsdale, wife of Robert Mackenzie residing there, and Disp. in security by her, with consent of her said husband  $-\tilde{T}o$ Thomas and James Bernard, Limited,-of the subjects in the two immediately preceding Minutes. Dated Mar. 23, 1911; with Warrant of Registration thereon, on behalf of said Thomas and James Bernard, Limited. Presented by Alex. Burn Murdoch, Writer, Edinburgh.

Lib. 44. 96.

(No. 1) Apr. 4. 1911. 1910.30 - 11.Assig. by Trustees of the late ALEXANDER GUNN, Hotel Keeper, Dornoch-To his daughter Christina Gunn residing at Monteagle, Dornoch,-of Lease (dated 7th and 8th Sept. 1885, and recorded in this Register 8th May 1899) by George Granville William Sutherland Leveson Gower, Duke and Earl of Sutherland, K.G., to William Munro,—of 2640 square Feet of ground in the LITTLETOWN of DORNOCH, bounded on the south by the Public Road to the Links and on the east by a Roadway 12 Feet wide, being formerly part of the Earldom and Estate of SUTHERLAND, now of the Burgh lands of Dornoch, in Parish of Dornoch. Dated Mar. 22 and 24, 1911; with Warrant of Registration thereon, on behalf of said Assignee. Transmitted by Post, and presented by Don. Stewart, Register of Sasines.

Lib. 44, 99,

20 (No. 2) Apr. 4. 1911. 10.30—11. Disp. by Trustees of the deceased ALEXANDER GUNN, Hotel Keeper, Dornoch—To his daughter Christina Gunn residing at Monteagle, Dornoch,—of 1175 square Yards of ground, bounded on the south by ROSEBERY AVENUE, DORNOCH, in Parish of Dornoch. Dated Mar. 22 and 24, 1911; with Warrant of Registration thereon, on behalf of said Grantee. Transmitted by Post, and presented by Don. Stewart, Register of Sasines.

Lib. 44. 101.

21 (No. 3) Apr. 4. 1911. 10.30—11. Disp. by Trustee of the deceased WILLIAMINA MUNRO or GUNN, widow of Alexander Gunn, Hotelkeeper, Dornoch— To Christina Gunn residing at Monteagle, Dornoch,—of  $452\frac{1}{2}$ square Yards of ground, with Dwelling Houses, &c. thereon, being part of 860 square Yards of ground [bounded on the south by the Public Street known as DOG STREET or GILCHRIST SQUARE], sometime part of the Estate of BALLOAN, in Burgh and Parish of DORNOCH, with access from said Street by a Roadway  $7\frac{1}{2}$  Feet wide, and access also by a Footpath 4 Feet wide. Dated Mar. 24, 1911; with Warrant of Registration thereon, on behalf of said Grantee. Transmitted by Post, and presented by Don. Stewart, Register of Sasines.

Lib. 44. 103.

(No. 1) Apr. 8. 1911. 10.30-11. Disch. and Deed of Restriction by WILLIAM JOHN MUNRO, District Clerk, Tain,-discharging, to the extent of £65, Bond (dated 3rd, and recorded in this Register 24th Aug. 1910) for £100, by James McIver, Mason, Bonar Bridge,-and disburdening of said Bond, to the extent foresaid,-Lot of ground measuring 47 Feet in front by 108 Feet back, on which a Dwelling House, &c. have been erected, bounded on the south by the TONGUE ROAD, BONAR BRIDGE, in Parish of Creich,—and restricting the security for £35 still remaining due under said Bond to the subjects before mentioned,-and disburdening of said Bond absolutely, and to the full extent,the following subjects (being the subjects in said Bond except the subjects before mentioned), viz., Piece of Building ground, with Dwelling House, &c. thereon, at Bonar Bridge, being part of the Estate and Barony of Skibo and others, in Parish of Creich. Dated Apr. 5, 1911; with Warrant of Registration thereon, on behalf of said James McIver. Transmitted by Post, and presented by Don. Stewart, Register of Sasines.

#### Lib. 44. 107.

23 (No. 1) Apr. 13. 1911. 3—4. *Re-assignment* by WILLIAM PATERSON SCOTT, C.A., 63 Castle Street, Edinburgh—*To* Florence Mary Marston or Matheson residing at 57 King Street, Perth, wife of Donald Matheson, Newspaper Proprietor, also residing there,—of Bond (dated 9th, and recorded in this Register 11th Aug. 1909) for £1800, by said Donald Matheson,—and also 671 square Yards of ground, with Buildings thereon, in the STATION ROAD, GOLSPIE [bounded on the north east by said Road], in Parish of Golspie. Dated Mar. 3, 1911; with Warrant of Registration thereon, on behalf of said Assignee. Presented by S. K. Gifford Kerr, Writer, Edinburgh. 25 (No. 1) Apr. 18. 1911. 10-10.30. Disp. by JAMES MCIVER, Mason, Bonar Bridge—To Philip Ross, Carpenter there,—of Piece of ground, with Dwelling House, &c. thereon, at BONAR BRIDGE, being part of the Estate and Barony of SKIBO and others, in Parish of Creich. Dated Apr. 7, 1911; with Warrant of Registration thereon, on behalf of said Grantee. Transmitted by Post, and presented by Don. Stewart, Register of Sasines.

#### Lib. 44, 112.

26 (No. 2) Apr. 18. 1911. 10.30—11. Disp. by Trustee on Seq. Estate of DONALD MATHESON, Printer and Publisher, 64 Watergate, Perth (formerly Printer, Golspie), with consent of and by Commissioners on said Seq. Estate—To Donald M<sup>c</sup>Donald, Lauriston, Lovat Road, Inverness,—of 671 square Yards of ground, with Buildings thereon, in and bounded on the north east or front by the STATION ROAD, GOLSPIE, being part of the Earldom and Estate of SUTHERLAND, in Parish of Golspie. Dated Mar. 17, 18, 21 and 23, 1911; with Warrant of Registration thereon, on behalf of said Grantee. Transmitted by Post, and presented by Don. Stewart, Register of Sasines.

Lib. 44. 114.

27 (No. 1) Apr. 26. 1911. 12—1. Disch. by THE STANDARD PROPERTY INVESTMENT COMPANY, LIMITED, Edinburgh,—disburdening of Bond (dated 22nd, and recorded in this Register 25th Jan. 1904) for £80, by the late Thomas Mackenzie, sometime Merchant, Lochinver, and afterwards residing at 22 London Street, Edinburgh,—1892 square Yards of ground, with Buildings thereon, at FELING, LOCHINVER [bounded on the north west by the Public Road, in Parish of Assynt]. Dated Apr. 19, 1911; with Warrant of Registration thereon, on behalf of Isabella Mackenzie and Mary Catherine Barrett Mackenzie residing at 22 London Street, Edinburgh. Presented by John Cameron, Solicitor, Edinburgh.

Lib. 44. 117.

28 (No. 1) Apr. 28. 1911. 10—10.30. Bond for £500 (besides £4 yearly for Premium of Insurance), and Disp. in security, by DONALD MACDONALD, Lauriston, Lovat Road, Inverness—To Alfred Newton Macaulay, Solicitor, Golspie,—of 671 square Yards of ground, with Buildings thereon, in and bounded on the north east or front by the STATION ROAD, GOLSPIE, being part of the Earldom and Estate of SUTHERLAND, in Parish of Golspie. Dated Apr. 26, 1911; with Warrant of Registration thereon, on behalf of said Grantee. Transmitted by Post, and presented by Don. Stewart, Register of Sasines.

Lib. 44. 118.

29 (No. 1) May 5. 1911. 12-1. Disp. by ISABELLA MACKENZIE and MARY CATHERINE BARRETT MACKENZIE residing at 22 London Street, Edinburgh, with consent of and by their mother MARGARET MACKENZIE residing there, widow of Thomas Mackenzie, sometime Merchant, Lochinver, and who afterwards resided at 35 Scotland Street, Edinburgh, and afterwards at 22 London Street there, for her right of terce or liferent—*To* George Morrison, Caledonian Hotel, Ullapool, — of 1892 square Yards of ground, at FELING, LOCHINVER, bounded on the north west by the Public Road, being part of the Earldom and Estate of SUTHERLAND, in Parish of Assynt. Dated May 4, 1911; with Warrant of Registration thereon, on behalf of said Grantee. Presented by John Cameron, Solicitor, Edinburgh.

Lib. 44. 109.

24 (No. 2) Apr. 13. 1911. 3—4. Disch. by FLORENCE MARY MARSTON or MATHESON residing at 57 King Street, Perth, and her husband DONALD MATHESON, Newspaper Proprietor, also residing there (in consideration of £200 paid to her),—disburdening of the Bond specified in the immediately preceding Minute,—the subjects in said Minute. Dated Mar. 6, 1911; with Warrant of Registration thereon, on behalf of Trustee on the Seq. Estate of said Donald Matheson. Presented by Donald R. Fraser, Writer, Edinburgh.

Lib. 44. 111.

30 (No. 1) May 8. 1911. 3—4. Lease by WILLIAM EWING GILMOUR of Glencassley— To Trustees for the United Free Church Congregation of Rosehall, for 99 years from Whitsunday 1911,—of 2 Roods 11 square yards of ground on the Farm of ACHURIGIL, ROSEHALL, bounded on the south by the Public Road from Invershin to Lochinver, being part of the lands and Estate of Rosehall, in Parish of Creich,—reserving Minerals, &c. Dated Apr. 22 and 24, 1911; with Warrant of Registration thereon, on behalf of said Grantees. Presented by G. D. Cowan, Writer, Edinburgh.

Lib. 44. 123.

31 (No. 1) May 15. 1911. 3-4. Assig. by CROMARTIE SUTHERLAND LEVESON GOWER, DUKE AND EARL OF SUTHERLAND, K.G.-To Thomas Murray Mackay, S.S.C., Edinburgh,-of, to the extent SUTHERLAND.

of £5000, Bond (dated 20th, and recorded in this Register 31st Jan. 1906) for £72,659, 13s. 4d., by said Duke and Earl of Sutherland, as heir of entail in possession of the Earldom and Estate of Sutherland,—and also the EARLDOM AND ESTATE OF SUTHERLAND, in Counties of Sutherland and Ross and Cromarty (formerly in Counties of Sutherland and Ross), as described in Disp. and Deed of Entail by George Granville William Sutherland Leveson Gower, Duke and Earl of Sutherland, recorded in this Register (Counties of Sutherland and Ross) 5th Nov. 1878, and in which said lands and others are declared to be designed and known by said name of the Earldom and Estate of Sutherland (under exceptions). Dated May 12, 1911; with Warrant of Registration thereon, on behalf of said Assignee. Presented by Thos. Leadbetter, Writer, Edinburgh. (See ROSS AND CROMARTY.)

#### Lib. 44. 128.

32 (No. 1) May 17. 1911. 10-10.30. Disch. by ROSA ANNAT KYDD residing sometime at 232 Darnley Street, Pollokshields, Glasgow, now at Ardmohr, Whitefield Avenue, Cambuslang, Glasgow,—disburdening of Bond (dated 27th, and recorded in this Register 29th Sept. 1905) for £125, by Margaret Morrison, sometime of The Meadows, Dornoch, now residing at "The Whins," Bishopfield there,—1420 square Yards of ground in BISHOPFIELD or CROFT MAIDOCH, bounded on the south east by BISHOPFIELD ROAD, formerly part of the Earldom and Estate of SUTHERLAND, in Burgh and Parish of DOR-NOCH. Dated May 6, 1911; with Warrant of Registration thereon, on behalf of said Margaret Morrison. Transmitted by Post, and presented by Don. Stewart, Register of Sasines.

#### Lib. 44. 134.

(No. 1) Jun. 9. 1911. 10.30---11. Disch. by Commissioner for the BRITISH LINEN BANK (formerly named THE BRITISH LINEN COMPANY),-disburdening of Bond (dated 17th, 18th and 22nd, and recorded in this Register 27th Feb. 1899) for a Cash Credit of £700, by Oliver Fraser & Son, Masons and Contractors, Backies, Golspie, and Oliver Fraser and George Fraser, Masons and Contractors there, the Partners of said Firm, as individuals, and the now deceased Alexander Cameron, Farmer, Kirkton near Golspie, -the subjects and others described in said Bond [viz., 1015 square Yards of ground, with Buildings thereon, bounded on the south west or front by STATION ROAD, GOLSPIE, on the north west by the Public Road along the back of said Village, and on the north east by the line of a proposed new Road, being part of the Earldom and Estate of SUTHER-LAND, in Parish of Golspie]. Dated Jun. 7, 1911; with Warrant of Registration thereon, on behalf of said Oliver Fraser. Transmitted by Post, and presented by Don. Stewart, Register of Sasines.

#### Lib. 44. 136.

34 (No. 2) Jun. 9. 1911. 10.30—11. Disp. by OLIVER FRASER, Mason Contractor, Backies, Golspie—To Alexander Sinclair, Draper, Golspie,—of 1015 square Yards of ground, with Buildings thereon, bounded on the south west or front by STATION ROAD, GOLSPIE, on the north west by the Public Road along the back of said Village, and on the north east by the line of a proposed new Road, being part of the Earldom and Estate of SUTHER-LAND, in Parish of Golspie. Dated Jun. 5, 1911; with Warrant of Registration thereon, on behalf of said Grantee. Transmitted by Post, and presented by Don. Stewart, Register of Sasines.

#### Lib. 44. 137.

Dolina Munro Gordon) residing at 57 Montpelier Park aforesaid, widow; and another Writ; with Warrant of Registration thereon, on behalf of said Isabella Pendrith Gordon. Transmitted by Post, and presented by Don. Stewart, Register of Sasines.

Lib. 44. 141.

(No. 1) Jun. 26, 1911. 10-10.30. 37 Disch. by MARJORY INNES or MORRISON residing sometime at Birchwood, Inverness, now at 15 Southside Road there, widow and Executrix of WILLIAM MORRISON, sometime Shipowner, Inverness,--disburdening of Bond (dated 11th, and recorded in this Register 28th May 1894) for £500, by Louisa Gordon or Sutherland and her husband George Sutherland, Sutherland Arms Hotel, Brora,-Lease (dated 18th Oct. 1849 and 15th Feb. 1850, and recorded in this Register 28th Jan. 1889) by George Granville Sutherland Leveson Gower, Duke and Earl of Sutherland, K.G., to William Gordon,-of Lot of Building ground, bounded on the south by and extending 60 Feet along the Parliamentary Road passing through Brora; and Lot of Building ground, bounded on the north by and extending 45 Feet along GOWER STREET, in Burgh of Regality of BRORA and Parish of Clyne. Dated Apr. 28, 1911; with Warrant of Registration thereon, on behalf of said Louisa Gordon or Sutherland. Transmitted by Post, and presented by Don. Stewart, Register of Sasines.

#### Lib. 44. 142.

38 (No. 2) Jun. 26. 1911. 10—10.30. Ren. by LOUISA GORDON or SUTHERLAND, with consent of and by her husband GEORGE SUTHERLAND, Sutherland Arms Hotel, Brora,—renouncing in favor of Cromartie, Duke and Earl of Sutherland, K.G.,—Lease (dated 18th Oct. 1849 and 15th Feb. 1850, and recorded in this Register 28th Jan. 1889) by George Granville Sutherland Leveson Gower, Duke and Earl of Sutherland, K.G.,—of, inter alia, Lot of Building ground, bounded on the south by and extending 60 Feet along the Parliamentary Road passing through Brora, in Burgh of Regality of BRORA and Parish of Clyne,—but that only so far as regards the Lot of Building ground before mentioned. Dated Mar. 22, 1911; with Warrant of Registration thereon, on behalf of said Cromartie, Duke and Earl of Sutherland. Transmitted by Post, and presented by Don. Stewart, Register of Sasines.

#### Lib. 44. 144.

39 (No. 1) Jul. 1, 1911. 10.30-11. Feu Ch. by CROMARTIE, DUKE AND EARL OF SUTHER-LAND, K.G.-To Louisa Gordon or Sutherland, wife of George Sutherland, Sutherland Arms Hotel, Brora,-of the following Piece of ground in Village of BRORA (which includes the Lot of Building ground at the north side of and extending 60 Feet along the Parliamentary Road passing through Brora formerly held, inter alia, under Lease, dated 18th Oct. 1849, and 15th Feb. 1850, and recorded in this Register 28th Jan. 1889, by the deceased George Granville Sutherland Leveson Gower, Duke and Earl of Sutherland, to William Gordon, and also an adjoining Piece of ground on the east), viz., 662 square Yards, bounded on the south by the Public Road from Brora to Helmsdale, and on the west partly by a Lane and partly by said Public Road, being part of the Entailed Earldon and Estate of SUTHERLAND and Country of REAY, in Parish of Clyne,-reserving Minerals. Dated Jun. 16, 1911; with Warrant of Registration thereon, on behalf of said Louisa Gordon or Sutherland. Transmitted by Post, and presented by Don. Stewart, Register of Sasines.

35 (No. 1) Jun. 12. 1911. 10-10.30. Disp. by ANGUS MACKAY, Carpenter, Dornoch-To Elizabeth Hoyes or Taylor, widow of Donald Taylor, Sheriff Clerk of Sutherland, residing at St. Michaels, Dornoch, of 642 square Yards of ground, in CASTLE STREET, DORNOCH, bounded on the north and west by Streets and on the south by a triangular Piece of ground between same and Castle Street, being part of the Earldom and Estate of SUTHERLAND, in Parish of Dornoch. Dated Jun. 10, 1911; with Warrant of Registration thereon, on behalf of said Grantee. Transmitted by Post, and presented by Don. Stewart, Register of Sasines.

Lib. 44. 139.

36 (No. 1) Jun. 16. 1911. 10-10.30. Not. Instrument, ISABELLA PENDRITH GORDON, 57 Montpelier Park, Edinburgh,—of  $\frac{1}{2}$  pro indiviso of 713 square Yards of ground, on which a Dwelling House, &c. have been erected, bounded on the south east by the MAIN STREET of GOLSPIE, being part of the Earldom and Estate of SUTHER-LAND, in Parish of Golspie;—on Holograph Will, dated 4th Nov. 1910, by her mother Lina Munro Gordon (who subscribed Lib. 44, 145.

40 (No. 2) Jul. 1. 1911. 10.30-11. Bond for £500 (besides £2 yearly for Premium of Insurance), and Disp. in security, by LOUISA GORDON or SUTHER-LAND, with consent of and by her husband GEORGE SUTHERLAND, Sutherland Arms Hotel, Brora—To Archibald Argo, Solicitor and County Clerk, Golspie,—of the 662 square Yards of ground in the immediately preceding Minute, with Houses, &c. thereon. Dated and ratified Jun. 23, 1911; with Warrant of Registration thereon, on behalf of said Grantee. Transmitted by Post, and presented by Don. Stewart, Register of Sasines.

Lib. 44. 153.

41 (No. 3) Jul. 1. 1911. 10.30-11. Assig. by LOUISA GORDON or SUTHERLAND, with consent of and by her husband GEORGE SUTHERLAND, Sutherland Arms Hotel, Brora-To Archibald Argo, Solicitor and County Clerk, Golspie,-of Lease (dated 18th Oct. 1849, and 15th Feb. 1850, and recorded in this Register 28th Jan. 1889) by George Granville Sutherland Leveson Gower, Duke and Earl of Sutherland, to William Gordon,—of, *inter alia*, Lot of building ground, bounded on the north by and extending 45 Feet along GOWER STREET, BRORA, in Parish of Clyne,—but in so far only as regards said Lot of Building ground. Dated and ratified Jun. 23, 1911; with Warrant of Registration thereon, on behalf of said Assignee. Transmitted by Post, and presented by Don. Stewart, Register of Sasines.

Lib. 44. 157.

42 (No. 1) Jul. 6. 1911. Assig. by Mar. Con. Trustees of JAMES GRANT SUTTIE (afterwards Sir JAMES GRANT SUTTIE of Prestongrange and Balgone, Bart.), and Lady SUSAN HARRIET INNES KER (afterwards Lady SUSAN HARRIET GRANT SUTTIE), both now deceased, with consent of John Hew North Gustave Henry Hamilton Dalrymple, Eleventh Earl of Stair-To Dame Susan Harriet Grant Suttie or Menzies, sometime wife of said Earl, thereafter wife and now widow of Sir Neil Menzies of that Ilk, Bart.,-of, to the extent of £1400, Bond (dated 20th, and recorded in this Register 31st Jan. 1906) for £72,659,13s. 4d., by Cromartie Sutherland Leveson Gower, Duke and Earl of Sutherland, K.G., as heir of entail in possession of the Earldom and Estate of Sutherland, to himself, as an individual,---and also the EARLDOM and ESTATE of SUTHERLAND, in the Counties of Sutherland and Ross and Cromarty (formerly in the Counties of Sutherland and Ross), as described in Disp. and Deed of Entail by George Granville William Sutherland Leveson Gower, Duke and Earl of Sutherland, recorded in this Register (Counties of Sutherland and Ross) 5th Nov. 1878, and in which said lands and others are declared to be designed and known by said name of the Earldom and Estate of Sutherland (under exceptions), all as described in said Bond. Dated Jun. 6, 12, 17 and 26, 1911; with Warrant of Registration thereon, on behalf of said Assignee. Presented by Robert B. Fairweather, Writer, Edinburgh. (See ROSS AND CROMARTY.)

#### Lib. 44. 159.

43 (No. 1) Jul. 7. 1911. 3-4. Assig. by Dame SUSAN HARRIET GRANT SUTTIE or MENZIES, widow of Sir Neil Menzies of that Ilk, Bart., residing at Farleyer, Aberfeldy—To Trustees of the late Anne Lindsay Christie or Wyld, who resided in St. Andrews, widow —of, to the extent of £1400, the Bond specified in the immediately preceding Minute,—and also the lands and others in said Minute. Dated Jul. 6, 1911; with Warrant of Registration thereon, on behalf of said Assignees. Presented by Robert B. Fairweather, Writer, Edinburgh. (See Ross AND CROMARTY.)

#### Lib. 44, 169.

44 (No. 1) Jul. 14 1911. 10—10.30. Disp. by LOUISA GORDON or SUTHERLAND, with consent of and by her husband GEORGE SUTHERLAND, Hotelkeeper, Sutherland Arms Hotel, Brora—To Archibald Arrol & Sons, Limited, 24 Coleman Street, London, E.C.,—of 662 square Yards of ground, in Village of BRORA, bounded on the south by the Public Road from Brora to Helmsdale and on the west partly by a Lane and partly by said Public Road, being part of the Earldom and Estate of SUTHER-LAND and Country of REAY, in Parish of Clyne. Dated and ratified Jun. 23, 1911; with Warrant of Registration thereon, on behalf of said Archibald Arrol & Sons, Limited. Transmitted by Post, and presented by G. M. Mortimer, Register of Sasines.

#### Lib. 44. 177.

45 (No. 2) Jul. 14. 1911. 2—3.

 $42_{-50}$ 

Yards of ground, with Buildings thereon, at TONGUE, bounded on the south east by the Public Road from Tongue Pier to Tongue Village, being part of the entailed Earldom and Estate of SUTHERLAND and Country of REAY, in Parish of Tongue,—reserving Minerals. Dated Jun. 16, 1911; with Warrant of Registration thereou, on behalf of said Grantee. Transmitted by Post, and presented by G. M. Mortimer, Register of Sasines.

Lib. 44. 184.

47 (No. 1) Aug. 10. 1911. 11—1**2**. Assig. by Mar. Con. Trustees of JAMES GRANT SUTTIE (afterwards Sir JAMES GRANT SUTTIE of Prestongrange and Balgone, Bart.), and Lady SUSAN HARRIET INNES KER (afterwards Lady SUSAN HARRIET GRANT SUTTIE), both now deceased—*To* Mar. Con. Trustees of Sir Daniel Cooper, Bart. (sometime named and designed Daniel Cooper of 6 De Vere Gardens, Kensington, Middlesex), now deceased, and Dame Harriet Grant Suttie or Cooper,---of, to the extent of £10,000, Bond (dated 20th, and recorded in this Register 31st Jan. 1906) for £72,659, 13s. 4d., by Cromartie Sutherland Leveson Gower, Duke and Earl of Sutherland, K.G., as heir of entail in possession of the Earldom and Estate of Sutherland, to himself, as an individual, — and also the EARLDOM and ESTATE of SUTHERLAND, in Counties of Sutherland and Ross and Cromarty, as described in Disp. and Deed of Entail by George Granville William Sutherland Leveson Gower, Duke and Earl of Sutherland, recorded in this Register (Counties of Sutherland and Ross) 5th Nov. 1878, and in which said lands and others are declared to be designed and known by said name of the Earldom and Estate of Sutherland (under exceptions), all as described in said Bond. Dated Jun. 12, 17 and 26, 1911; with Warrant of Registration thereon, on behalf of said Assignees. Presented by Gavin M. Brown, Writer, Edinburgh. (See Ross AND CROMARTY.)

#### Lib. **44**. 191.

(No. 1) Aug. 15. 1911. 48 2-3.Assig. by Mar. Con. Trustees of JAMES GRANT SUTTLE (afterwards Sir JAMES GRANT SUTTLE of Prestongrange and Balgone, Bart.), and Lady SUSAN HARRIET INNES KER (afterwards Lady SUSAN HARRIET GRANT SUTTIE), both deceased—To Mar. Con. Trustees of John Hew North Gustave Henry Hamilton Dalrymple, Eleventh Earl of Stair, sometime designed the Right Hon. John Hew North Gustave Henry Dalrymple, commonly called Viscount Dalrymple, and Susan Harriet Grant Suttie or Menzies, sometime his wife, thereafter wife, now widow of Sir Neil Menzies of that Ilk, Bart.,---of, to the extent of £3442, 17s. 6d., the Bond specified in the immediately preceding Minute,-and also the lands and others in said Minute. Dated Jun. 12, 17 and 26, 1911; with Warrant of Registration thereon, on behalf of said Assignees. Presented by J. S. M. Dewar, Writer, Edinburgh. (See Ross AND CROMARTY.)

#### Lib. 45. 3.

(No. 2) Aug. 15. 1911. 2 - 3Assig. by Mar. Con. Trustees of JAMES GRANT SUTTLE (afterwards Sir JAMES GRANT SUTTLE of Prestongrange and Balgone, Bart.), and Lady SUSAN HARRIET INNES KER (afterwards Lady SUSAN HARRIET GRANT SUTTIE), both deceased-To Mar. Con. Trustees of John Hew North Gustave Henry Hamilton Dalrymple, Eleventh Earl of Stair, sometime designed the Right Hon. John Hew North Gustave Henry Dalrymple, commonly called Viscount Dalrymple, and Susan Harriet Grant Suttie or Menzies, sometime his wife, thereafter wife, now widow of Sir Neil Menzies of that Ilk, Bart.,-of, to the extent of £4157, 2s. 6d., Bond (dated 14th and 23rd Feb., and recorded in this Register 1st Mar. 1895) for £70,841, 1s. 3d., by Cromartie Sutherland Leveson Gower Duke and Earl of Sutherland, K.G., as heir of entail in possession of the Earldom and Estate of Sutherland, to Trustees of George Granville William Sutherland Leveson Gower, Duke and Earl of Sutherland,—and also the Earldom and Estate of SUTHERLAND, in Counties of Sutherland and Ross and Cromarty, as described in Disp. and Deed of Entail by said last mentioned Duke and Earl, recorded in this Register (Counties of Sutherland and Ross) 5th Nov. 1878, and in which said lands and others are declared to be designed and known by said name of the Earldom and Estate of Sutherland (under exceptions). Dated Jun. 12, 17 and 26, 1911; with Warrant of Registration thereon, on behalf of said Assignees. Presented by J. S. M. Dewar, Writer, Edinburgh. (See Ross AND CROMARTY.)

Feu Ch. by ANDREW CARNEGIE of Skibo, and LOUISE WHITFIELD or CARNEGIE, spouses—To Trustees for the United Free Church Congregation of Creich,—of 1 Rood of ground at BONAR BRIDGE, bounded on the west by the Public Road from Bonar Bridge to Dornoch, being part of the Estate of SKIBO, in Parish of Creich, with servitude of Wayleave for (1) a Drain, and (2) a Water Supply Pipe,—reserving to the County Council of the County of Sutherland rights of Wayleave through said ground for conveying Water to Bonar Bridge, and reserving Minerals. Dated Jul. 6, 1911; with Warrant of Registration thereon, on behalf of said Grantees. Presented by Alexr. Gunn, Writer, Edinburgh.

#### Lib. 44. 179.

2

46 (No. 1) Aug. 1. 1911. 10.30—11. Feu Ch. by CROMARTIE SUTHERLAND LEVESON GOWER, DUKE AND EARL OF SUTHERLAND, K.G., and his eldest son GEORGE GRANVILLE SUTHERLAND LEVESON GOWER, MARQUESS OF STAFFORD—To Robert Garden jun., Merchant, Tongue,—of 8470 square

#### Lib. 45. 14.

50 (No. 1) Aug. 16. 1911. 10.30-11. Bond for £100 by JANET JACK or MACKAY residing in Brora, and her husband GEORGE MACKAY, Civil Servant, of and by him—To Donald Sutherland, Farmer, Proncy, Dornoch,—of 1209 square Yards of ground, with Buildings thereon, to the west of the Tweed Mills, BRORA, being part of the Earldom and Estate of SUTHERLAND and the Country of REAY, in Parish of Clyne, with access from the COLLIERY ROAD. Dated Aug. 15, 1911; with Warrant of Registration thereon, on behalf of said Grantee. Transmitted by Post, and presented by Don. Stewart, Register of Sasines.

Lib. 45, 27.

SUTHERLAND.

(No. 1) Aug. 21. 1911. 11 - 12. Assig. by Mar. Con. Trustees of JAMES GRANT SUTTLE (afterwards Sir JAMES GRANT SUTTIE of Prestongrange and Balgone, Bart.), and Lady SUSAN HARRIET INNES KER (afterwards Lady SUSAN HARRIET GRANT SUTTIE), both deceased-To Mar. Con. Trustees of the Rev. George Stuart Smith residing at the Manse, Prestonpans, Haddingtonshire, and the now deceased Victoria Alberta Grant Suttie or Smith,—of, to the extent of £1000, Bond (dated 20th, and recorded in this Register 31st Jan. 1906) for £72,659, 13s. 4d., by Cromartie Sutherland Leveson Gower, Duke and Earl of Sutherland, as heir of entail in possession of the Earldom and Estate of Sutherland, to himself, as an individual,-and also the EARLDOM and ESTATE of SUTHERLAND, in Counties of Sutherland and Ross and Cromarty, as described in Disp. and Deed of Entail by George Granville William Sutherland Leveson Gower, Duke and Earl of Sutherland, recorded in this Register (Counties of Sutherland and Ross) 5th Nov. 1878, and in which said lands and others are declared to be designed and known by said name of the Earldom and Estate of Sutherland (under exceptions). Dated Jun. 12, 17 and 26, 1911; with Warrant of Registration thereon, on behalf of said Assignees. Presented by Bruce Fenwick, S.S.C. (See Ross AND CROMARTY.)

Lib. 45. 29.

52 (No. 1) Aug. 23. 1911. 10.30—11. Assig. by ANDREW SWANSON, Farmer, Thurso, with consent of the Caithness and Sutherland Motor Company, Limited, Thurso—To Angus Morrison, Hotel Keeper, Melvich, —of said Granter's right and interest in and to the following Lease to which he acquired right by virtue of Assig., recorded 7th Jun. 1901, viz., Lease (dated 11th and 18th Jan. 1894) by Cromartie, Duke and Earl of Sutherland, to John Mackay "Renton,"—of 2400 square Yards of ground, with Dwelling House thereon, on the south side of the Road from Bettyhill to MELVICH, and bounded on the north by the Public Road from Strathy to Melvich, being part of the Earldom and Estate of SUTHERLAND, in Parish of Farr. Dated Jul. 7, 18 and 19, 1911; with Warrant of Registration thereon, on behalf of said Assignee. Transmitted by Post, and presented by Don. Stewart, Register of Sasines.

Lib. 45. 40.

53 (No. 1) Aug. 26. 1911. 10.30-11. Disch. by ISABEL MACKAY and JEAN MACLEOD MAC-KAY, both residing in Swanson Street, Thurso, and CHRIS-TINA MACKAY residing in Janet Street, Thurso, *disburdening* of Bond (dated 5th, and recorded in this Register 12th Feb. 1906) for £100, by John Mackay, Shoemaker, Braetongue, Tongue, 800 square Yards of ground, at BRAETONGUE, bounded on the west by the Public Road from Tongue to Thurso, being part of the Estate and Country of REAY, in Parish of Tongue. Dated Aug. 22, 1911; with Warrant of Registration thereon, on behalf of said John Mackay. Transmitted by Post, and presented by Don. Stewart, Register of Sasines.

Lib. 45. 44.

&c.—To Trustees for the United Free Church Congregation of Strathy, for 99 years from Whitsunday 1909,—of 3310 square Yards of ground, bounded on the south by common Pasture between said ground and the Public Road (Thurso to Tongue) and on the east by the Cart Track leading to Strathy East, being part of the lands and Estate of ARMA-DALE, in *Quoad Sacra* Parish of Strathy,—reserving Minerals, &c. Dated Jul. 9 and 28, 1909; with Warrant of Registration thereon, on behalf of said Grantees. Presented by Alex. R. Findlater, Writer, Edinburgh.

Lib. 45. 48.

56 (No. 1) Oct. 25. 1911. 10.30—11. Disch. by ISABEL MACKAY and JEAN MACLEOD MAC-KAY, both residing in Swanson Street, Thurso, and CHRIS-TINA MACKAY residing in Janet Street, Thurso, —disburdening of Bond (dated 5th, and recorded in this Register 12th Feb. 1906) for £100, by John Mackay, Shoemaker, Braetongue, Tongue,—800 square Yards of ground at BRAETONGUE, bounded on the west by the Public Road from Tongue to Thurso, being part of the Estate and Country of REAY, in Parish of Tongue. Dated Aug. 22, 1911; with Warrant of Registration thereon, on behalf of said John Mackay. Transmitted by Post, and presented by Don. Stewart, Register of Sasines.

Lib. 45. 53.

2**—3**. (No. 1) Nov. 15. 1911. Assig. by Mar. Con. Trustee of CHARLES HAMILTON MITCHELL PENNYCOOK residing at Penybryn, Carnarvon, and FREDERICKA MEHETABEL RUMSEY JOHNSTON or PENNYCOOK-To Trustees under Ante-Nupt. Disp. and Assig. in Trust by Jane Georgina Gilchrist or Lyon, wife of Alexander Lyon residing sometime at 64 Ebury Street, London, presently at 18 Saint Leonard's Terrace, Chelsea,of, to the extent of  $\pounds 1000$  (postponed to the security held by said Mar. Con. Trustee, as in right of (1) the remainder, and (2) Bond for £4000, recorded 12th Nov. 1885), Bond (dated 10th, and recorded in this Register 12th Nov. 1885) for £6000, by Trustee under Trust Disp. by Dugald Gilchrist of Ospisdale, and by said Dugald Gilchrist, to Margaret MeInroy or Ross,—and also (I.) the Town and lands of HOSPISDALE or OSPISDALE, with Mill thereof, Mill lands, &c., and Pendicle called Reaninish, (II.) the Town and lands of Ardens, with Miln, Miln lands, &c., in Parish of Creich, and (III.) parts of the lands of Spenziedale, being part of the Estate of Pulrossie, consisting of the following Parcels, viz., (1) 7 Acres 3 roods 21 falls of the Arable lands of Balnastrone, on the west side of the Burn of Spenziedale, (2) 15 Acres 32 falls of the Arable lands of the Mains of Spenziedale now called Spinningdale, on the east side of said Burn, (3) 2 Acres 2 roods 29 falls of Arable land sometime in the occupation of .... Miller, (4) additional part of the lands of Spenziedale now called Spinningdale, consisting of 6 Acres 38 falls, to the eastward of said Mains, 8 Acres 1 rood 31 falls of Pasture ground, and 7 Acres 26 falls of natural Wood, extending in whole to 47 Acres 2 roods 21 falls, with the Mill of Spenziedale thereon, all contiguous and bounded on the south by the Kyle or Frith of Dornoch, on the north partly by the Road from Dornoch to Bonar by Loch Migdale, and on the east partly by the Bay of Spinningdale, with Minerals, in Parish of Creich, with right to the Water of the Loch of Migdale on the lands and Estate of Skibo, and to the Mill Dam of the Cornmill, and Mill Streams, and privilege of Moss from Mosses in the Estate of Pulrossie, and right to Shores and Fishings, and to quarry Stones from the lands of Pulrossie, Spenziedale or the Estate of Skibo, &c. Dated Nov. 9, 1911; with Warrant of Registration thereon, on behalf of said Assignees. Presented by John Kinnear, Writer, Edinburgh.

Lib. 45. 55.

54 (No. 1) Sept. 5. 1911. 10-10.30. Bond for £250, and Disp. in security, by CHARLES ANDER-SON, formerly Chemist's Assistant, Golspie, now Cashier to Frazer & Green, Limited, 127 Buchanan Street, Glasgow-To Archibald Craig and Robert Brown, Writers, Glasgow, Co-partners of and as Trustees for the Firm of Scott, Craig and Brown, Writers there,—of 325 square Yards of ground, with Buildings thereon, bounded on the south east or front by the MAIN STREET of the Village of GOLSPIE, being part of the Earldom and Estate of SUTHERLAND, in Parish of Golspie. Dated Sept. 4, 1911; with Warrant of Registration thereon, on behalf of said Grantees. Transmitted by Post, and presented by Don. Stewart, Register of Sasines.

Lib. 45. 46.

55 (No. 1) Oct. 10. 1911. 2-3. Lease by WILLIAM EWING GILMOUR of Glencassiey,

58 (No. 1) Dec. 2. 1911. 10.30-11. Disp. by ELIZABETH HOYES or TAYLOR, widow of Donald Taylor, Sheriff Clerk of Sutherland, residing at St. Michael's, Dornoch-To Trustees for the Congregation of the Parish of Dornoch belonging and adhering to the Church of Scotland,of the following subjects which, with Buildings thereon, are to be used as a Church Hall and Offices in connection with said Congregation, viz., 642 square Yards of ground in CASTLE STREET, DORNOCH, bounded on the north and west by Streets and on the south by a triangular Piece of ground between same and Castle Street, being part of the Earldom and Estate of SUTHERLAND, in Parish of Dornoch. Dated Aug. 28, 1911; with Warrant of Registration thereon, on behalf of surviving Trustees for said Congregation. Transmitted by Post, and presented by Don. Stewart, Register of Sasines.

#### Lib. 45. 61.

59 (No. 1) Dec. 5. 1911. 11-12. Bond for £800 (and £1 and £1 half-yearly for Premiums of

Insurance) by GEORGE MORRISON, Hotelkeeper, Caledonian Hotel, Ullapool-To Bella Mackenzie residing in Argyll Street, Ullapool, to the extent of £400, and To Kenneth Cameron, Factor, Ullapool, to the extent of £400, and *Disp.* in security,—of 1892 square Yards of ground at FELING, LOCHINVER, bounded on the north west by the Public Road, being part of the Earldom and Estate of SUTHERLAND, in Parish of Assynt. Dated Dec. 2, 1911; with Warrant of Registration thereon, on behalf of said Grantees. Presented by John Cameron, Solicitor, Edinburgh.

Lib 45. 63.

#### (No. 1) Dec. 7. 1911.

10.30-11. 60 Disch. and Assig. by GEORGE GUNN, sometime of Glenaldie, Tain, and now residing at Castlebrae, Tain, containing (I.) Disch.,-disburdening, to the extent of £52, 6s., of Bond (dated 27th Nov., and recorded in this Register 8th Dec. 1908) for £325, by the late George Gunn, Flesher, Helmsdale,-subjects. with Buildings thereon, at EAST HELMSDALE, bounded on the south by the OLD CAITHNESS ROAD and on the west and north west partly by a Road, being the whole subjects described in Not. Instrument in favor of said first mentioned George Gunn, recorded in this Register 20th May 1908 [see Minute No. 37, 20th May 1908]; and (II.) Assig.—To Dougald Campbell, Gamekeeper, Badanloch, Kinbrace,—of, to the extent of £272, 14s. remaining due, said Bond,-and also said subjects. Dated May 9, 1911; with Warrant of Registration thereon, on behalf of said Assignee. Transmitted by Post, and presented by Don. Stewart, Register of Sasines.

Lib. 45. 67.

(No. 1) Dec. 26. 1911. 1**0**—10.**3**0. 61 Feu Ch. by Attorney for CROMARTIE SUTHERLAND LEVESON-GOWER, DUKE AND EARL OF SUTHERLAND, K.G.-To The School Board of the Parish of Dornoch,-of 1 Acre 3 roods  $15\frac{1}{2}$  poles of ground, in Burgh of DORNOCH, bounded on the south by the Public Road from Dornoch to Evelix, being part of the Entailed Earldom and Estate of SUTHERLAND and Country of REAY, in Parish of Dornoch, --reserving Minerals. Dated Dec. 8, 1911; with Warrant of Registration thereon, on behalf of said School Board. Transmitted by Post, and presented by A. Mowat, Register of Sasines.

Lib. 45. 70.

(No. 1) Dec. 29. 1911. 10-10.30. 62 Feu Ch. by Attorney for CROMARTIE SUTHERLAND LEVESON-GOWER, DUKE AND EARL OF SUTHERLAND, K.G. - To Trustees for the Congregation at Dornoch of the Episcopal Church in Scotland,-of 2400 square Yards of ground, in Royal Burgh of DORNOCH, bounded on the south by the Road to Bishopfield, being part of the Entailed EARL-DOM AND ESTATE OF SUTHERLAND AND COUNTRY OF REAY, in Parish of Dornoch,-reserving Minerals. Dated Dec. 8, 1911; with Warrant of Registration thereon, on behalf of said Grantees. Transmitted by Post, and presented by Don. Stewart, Register of Sasines.

Lib. 45. 77.

(No. 2) Dec. 29. 1911. 63 1 - 2Feu Ch. by Attorney for CROMARTIE SUTHERLAND LEVESON-GOWER, DUKE AND EARL OF SUTHERLAND, K.G.—To John Gilfillan, Tailor, Brora,—of 1543 square Yards of ground, at EAST BRORA, bounded on the east by the Public Road from Brora to Helmsdale, being part of the Entailed EARLDOM AND ESTATE OF SUTHERLAND AND COUNTRY OF REAY, in Parish of Clyne,-reserving Minerals. Dated Dec. 8, 1911; with Warrant of Registration thereon, on behalf of said Grantee. Presented by Walter S. Drever, Writer, Edinburgh.

Lib. 45. 84.

EDINBURGH : PRINTED BY NEILL & COMPANY, LIMITED, FOR HIS MAJESTY'S STATIONERY OFFICE.

## INDEX OF PERSONS.

### SUTHERLAND.

### 1912.

AKROYD

GILMOUR

. С  $\mathbf{F}$ Α CAINE-Johan, or Fraser, 5 FLEMING-AKROYD-CAMERON-Isabella, or Rattray, Trustees of, 47 Charles Henry, 57 FORBES-Jessie, 48 ALLAN\_ Robert, 2 Sarah, or Strachan, 53 CLARKE— Jessie, or Gair, 17, 18 FORSYTH-ARNOTT--Eveline Asher, or Buckley, 44, 55 COCK-Jane, or Steven, 34 John Forbes Mitchell, 54 FRASER-Martin M'Gorum, 34 ASHER FORSYTH (see FORSYTH) COLQUHOUN-Johan, or Caine, 5 ASSYNT UNITED FREE CHURCH William, Trustees of, 47 Oliver, 5, 11 CONGREGATION, 22, 49

D

BELL— George, 1, 4 BRITISH LINEN BANK — BRITISH LINEN COMPANY, 27 BROWN— Helen Craig, or Murray, 29 Jane, or Murray, 29 BUCKLEY— Eveline, or Asher Forsyth, 44, 55 BUTLER— Eileen Gwladys, Lady (see STAF-FORD, Eileen Gwladys Butler, Lady, Marchioness of)

B

GAIR – Jessie, or Clarke, 17, 18 William, 17, 18 GILCHRIST – Dugald, 47 Jane Georgina, or Lyon, Trustees of, 30, 47 John Reoch, Trustees of, 30, 47 GILFILLAN – John, 3 GILMOUR – William Ewing, 53

G

GRANT

SUTHERLAND.

GRANT-M°DONALD-Alexander, 31, 32 Lewis, 55 Annie, or Sutherland, 8 Mary Anne, or MacKay, Curator Fanny, or Sutherland, 8 bonis to, 33 Isabella, 10 GRAY----Mary, or MacKenzie, 24 Isabella, or Ross, 10 GUNN-Williamina, or Matheson, 38 M°DOUGALL-Davidina, or Little, 35 Janet, or Murray, 45 Johan Gordon, 19 John, 19 0 M°GUFFIE-Margaret Ann McLeod, 9 Mary, 9 M°INROY-Margaret, or Ross, 47 OLIVER-MºIVER-Daniel Turner, 6 James, 13 William Gordon, 58  $\mathbf{H}$ M°KAY-Alexander, 41 Mary Anne, or Grant, Curator bonis to, 33 M°KENZIE-Angus, 20 HALL-Hugh, 58 Helen Katherine, 21 Mary, or Gray, 24 M°LEAY --HILL-William, 48 Robert Robertson, 35 HUNTER-MºLEOD-Ρ Thomas Murray, 7, 37 Robert, 52 PILKINGTON-Thomas, 39 K M KEEN---Robert, 56 MATHESON- $\mathbf{R}$ Robert, Trustees of, 56 Christina, 38 KERR-Isabella, or Murray, 38 Murdo, 33 KILTEARN— Thomas, 38 Williamina, or Macdonald, 38 Parish Council of, 28 MILLER-KINBRACE UNITED FREE CHURCE James, Sir, Trustees of, 51 RAMSAY-CONGREGATION, 23 William, Sir, Trustees of, 51 Alexander, 28 MUNRO--Mary, 28, 29 RATTRAY— Elsie Bruce, or Smith, 1, 4 Henrietta Reid, or Ross, 50 Isabella, or Fleming, Trustees of, 47 Malcolm, 16 RITCHIE,-William John, 13 Robert Lamont, 4 MURRAY-ROSS-Catherine, 11, 12 Alexander, 1 Charlotte, 11, 12 Alexander, Executor of, 1, 4 Georgina, 36 Alexander Hugh, 35  $\mathbf{L}$  . Georgina Ann (see Georgina) Andrew, 50 Grant, 36 Charles Henry Augustus Frederick Helen Craig, or Brown, 29 Isabella, or Matheson, 38 Lockhart, Sir, 51 David, 1, 4 Jane, or Brown, 29 Donald, 41 Janet, or Gunn, 45 George, 10, 24 LITTLE-John, 25 Henrietta Reid, or Munro, 50 Margaret, 36 Davidina, or Gunn, 35 Isabella, or Macdonald, 10 Donald, 35 Margaret, or MoInroy, 47 LYON-Neil, 42 Jane Georgina, or Gilchrist, Trustees William, 14, 26, 27 of, 30, 47 William, Trustee of, 14, 25, 26, 27

 $\mathbf{2}$ 

### MAC (see M<sup>c</sup>)

M

NORTH OF SCOTLAND AND TOWN AND COUNTY BANK, LIMITED, 20, 41

Ν

	<ul> <li>STAFFORD—continued</li> <li>George Granville Sutherland Leve son Gower, Marquess of, 37, 40. 43</li> <li>George Granville Sutherland Leve- son Gower, Marquess of, Trustees for younger children of, 43</li> <li>STANDARD PROPERTY INVEST- MENT COMPANY, LIMITED, 3, 50</li> <li>STEVEN—</li> </ul>	T
SANDISON— Helena Christina, 30 SCOTTISH METROPOLITAN ASSUR- ANCE COMPANY, LIMITED— SCOTTISH METROPOLITAN	Jane, or Arnott, 34 STRACHAN— Arthur, 53 Joseph, 46, 54 Joseph, Trustees of, 46, 53, 54 Sarah, or Allan, 53 STUART— Emily Hannan, 57 SUTHERLAND— Annie, or Macdonald, 8	TAYLOR— James Benjamin, 15 THOMSON— James Hamilton, 36
LIFE ASSURANCE COMPANY, LIMITED, 26 SHAW— David, 54 SMITH— Elsie Bruce, or Munro, 1, 4 STAFFORD— Eileen Gwladys Butler, Lady, Marchioness of, 40 Eileen Gwladys Butler, Lady, Marchioness of, Trustees for younger children of, 43	Donald, 12, 32, 34, 58 Fanny, or Macdonald, 8 SUTHERLAND— Cromartie, Duke and Earl of, 39 Cromartie Sutherland Leveson- Gower, Duke and Earl of, 2, 6, 7, 8, 9, 16, 21, 22, 23, 31, 37, 40, 42, 43, 44, 45, 49 George Granville Sutherland Leve- son Gower — George Granville William Sutherland Leveson Gower, Duke and Earl of, 19, 58	W WITHERBY— Arthur George, 47



象がい

## INDEX OF PLACES.

### SUTHERLAND.

### 1912.

ABERSCROSS

BRORA

ABERSURUSS		DRURA	
	Auchagyll, 51	Baderlowie, 40, 43	
	Auchgormeliet, 40, 43	Badinacrubaig, 40, 43	
	Auchinchanter, 40, 43	Balblair, 40, 43	
	Auchineloich, 40, 43	- Meikle, 40, 43	
	Auchincolas, 40, 43	Balchraggan, 40, 43	
	Auchindavet, 40, 43	Ballangwell, 40, 43	
	Auchindeans, 40, 43	Balligill, 40, 43	
	Auchindrew, 40, 43	Ballinleach, 51	
,	Auchinduick, 40, 43	Ballinleich, 54	
$\mathbf{A}$	Auchintreasurer, 40, 43	Balloan, 40, 43	
A	Auchlyne, 40, 43	Ballone, 51, 54	
	Auchmelvich, 40, 43	Balnagoun-Balnagoune-Balnagown, 40,	
	Auchmore, 40, 43	43, 51	
	Auchnacarnan, 40, 43	Balnahyglash, 40, 43	
	Auchnacarnoch, 40, 43	Balnakale, 40, 43	
Aberscross, Easter and Wester, 40, 43	Auchnaferne, 51	Balnakill, 40, 43	
Achdaales, 40, 43,	Auchnatoule, 40, 43	Balnamulick, 40, 43	
Achladuick, 40, 43	Auchnosnich, 40, 43	Balnastrone, 30, 47	
Achnacalzie, 40, 43	Auchvaich, 40, 43	Balnivalensh, 40, 43	
Achnagart, Easter, 40, 43	Auldabreck, 40, 43	Baloan (see Balloan)	
Achondrigill, 40, 43	Auldieport—Auldiport, 40, 43	Balvraid, 40, 43	
Achoristommie, 40, 43	Auldimuln, 40, 43	Bettyhill, 19	
Achowcamscaig, 40, 43	Auldinnie, 40, 43	Bighouse, 40, 43	
Achowness, 40, 43	Auldneachie, 40, 43	Bishopfield, 40, 43	
Airdraw—Airdrow, 40, 43	Aultan Roy, 40, 43	Bishops Moss, 40, 43	
Alehouse Croft, 40, 43	Aurngarrow, Water of, 40, 43	Bishops Ward, 40, 43	
Alimoil, 40, 43	Ausdale, 40, 43	Blackstones, 40, 43	
Allan, Easter, 51	Avelicks, 40, 43	Blairish, 40, 43	
Alschourbeg, 40, 43	Avongarrone, Water of, Salmon Fishings	Bonar-Bonar Bridge, 13, 17, 18, 28, 29,	
Alschourmore, 40, 43	on, 40, 43	$\frac{38}{1000000000000000000000000000000000000$	

	,,
Ammot, 51	
Andneachie, 40, 43	
Ardachy, 40, 43	
Ardalles, 40, 43	
Ardbeg, 40, 43	
Ardens, 30, 47	
Ardmore, 40, 43, 51	
Ardurness, 40, 43	
- Salmon Fishings of, 40, 43	
Ardvair, 40, 43	
Armadale, 40, 43	B
— Braulmiln of, 40, 43	
Arnaboll, 40, 43	
Arnadaill, 40, 43	
Assin—Assint, $40, 43$	
Assintbeg, 40, 43	
Assynt, Church and Manse, &c. of the	Badcall, 51
Parish of, 40, 43	Baddandow, 40, 43
Astlairbeg, 40, 43	Baddinadamph, 40, 43
Astlairmore, 40, 43	Baddinafaud, 40, 43
Auchachinal, 40, 43	Baddy, 40, 43
Auchaguillame-Auchaguillane, 51	Badercowie, 40, 43
	, <u> </u>

38 Borg, Little and Meikle, 40, 43 Borgiemore, 40, 43 Borlie, 40, 43 Boroly, 40, 43 Borrolie, 40, 43 Bowside, 40, 43 Bracklich, 40, 43 Braegrudie, 40, 43 Braerathy, 40, 43 Braymart, 40, 43 Bridgeyeard, 40, 43 Bronach, 40, 43 Brora, 36, 37 East, 3, 7, 21, 44, 45, 55, 57
Lands of, 40, 43
Roads and Streets with proper names (see under initial letters)

 $\mathbf{2}$ 

A DESCRIPTION OF A DESC

Q	Б	,
$\mathbf{C}$	D	$\mathbf{F}$
Cainy, 40, 43	Daan, 51	Farr, 40, 43
Caldabacklie, 40, 43	Little, 51 Dalchallum, 40, 43	Fenziedailles, 40, 43
Caldstroam, 40, 43 Cambusavie, 40, 43	Daldibag, 40, 43	Ferritoun of Portnacoulter (see Portna- coulter, Ferritoun of)
Cambusmore, 40, 43	Dalkeapach, 40, 43 Dallas, Little and Meikle, 51	Feulin, 20
Camis (see Carris) Camore, 40, 43	Dallinachtoun, 51	Fillin, 40, 43 Finald, 40, 43
Canasby's (Rector or Dean of), Crofts of, 40, 43	Dalmore, 40, 43 Dalnalaine, 40, 43	Forret, 40, 43 Forseis, 40, 43
Captain's Park, 40, 43	Dalnamain, 40, 43	Forsinain, 40, 43
Carnamannoch, 40, 43 Carngarrow, 40, 43	Dalness, 40, 43 Dalred, 40, 43	Forsinaird, 40, 43 Fothinteirvoh, 51
Carnmanoch, 40, 43	Daltine, 40, 43	- Salmon Fishing of, 51
Carnochy, 40, 43 Carris, 40, 43	Dalvait, 40, 43 Davochfyne, 40, 43	Fountain Road, 9 Fraskill, 40, 43
Carrockmair, 40, 43	Delrit, 40, 43	Freewater, 51
Carrol, 40, 43 Carumanoch, 40, 43	Diriemore, Forest of, 40, 43 Dispolly, 40, 43	Fries, <b>4</b> 0, 4 <b>3</b>
Castle Pronsie, 40, 43	Dog Street, 40, 43 Dornoch—	
Castle Street, 14, 25, 26, 27 Cattach, 40, 43	- Loanmore-Lonemore of, 40, 43	
Charron, 51 Charterfield, 40, 43	— Miln of, 40, 43 — Palace of, 40, 43	
Chasley—Chassley, 51	- Roads and Streets with proper	
Clachtoll, 40, 43 Clashmore 40, 43, 48	names (see under initial letters) — Subjects in or about, 1, 4, 40, 43	
Clashneshie, 40, 43	— Town and City of, 40, 43	~
Clashneshir, 40, 4 <b>3</b> Cleschtoll, 40, 43	Douchally, 40, 43 Douchlash, 40, 43	$\mathbf{G}$
Cluchulagach, 40, 43 Clybrick, 40, 43	Doune, 51 Downie, 51	
Clyne, 40, 43	Drietary, Water of, Salmon Fishings on,	
- Kirktown and Milntown of, 40, 43	40, 43 Drumcleiff, 40, 43	Gairsaig, 40, 43
Clyne Hill Grazings, 40, 43	Drumdivan, 40, 43	Galdwall, 40, 43
Clyne Old Public School, 40, 43 Clynes, Manse and Crofts of, Parsonage	Drumnacroy, 40, 43 Drumpach, 40, 43	Galdwell, 40, 43 Gallowhill, 40, 43
of, 40, 43	Drumswardalen, 40, 43 Drumvaich, 51	Garnrone, Water of, Salmon Fishings on, 40, 43
Clynleish, 40, 43 Coringill, 40, 43	Drundevan, 40, 43	Gartie, 51
Corkall, 40. 43 Corry, 41	Duirness, Water of, Salmon Fishing on, 40,43	Garwald, 40, 43 Gavell, 40, 43
Coull, 40, 43	Dunrobin, Castle of, 40, 43	Gerrongarve, 40, 43
Craigie, 40, 43 Cramugacle, 40, 43	Dunrobin Street, 35 Dwrieboile, 40, 43	Glenchasley—Glenchassley, 51 Glenlerach, 40, 43
Crangillicle, 40, 43	······································	Glenlochalshe, 51
Creechblair, 40, 43 Creechmore, 40, 43		Glenmuick, 51 Glenshin—Glenshinn, 40, 43
Crockgrass, 40, 43		— Wood of, 40, 43 Golspie—
Croft Calloch, 40, 43 Croft Culloch, 40, 43		- Roads and Streets with proper
Croft Loan, 40, 43 Croft Maddock, 40, 43		names (see under initial letters) — Subjects in or about, 8, 31, 32, 52
Croft Mattoch, 40, 43		Golspietour, 40, 43
Croft Neil, 40, 43 Croft Peddie, 40, 43	T	Golval, 40, 43 Goose Croft, 40, 43
Croftinigiduck, 40, 43	${f E}$	Gower Street, 50
Croftkeil, 40, 43 Croftmore, 40, 43		Granatche, 40, 43 Grube, Little and Meikle, 40, 43
Croftnacalloch, 40, 43		Grudie, 40, 43

Croftooland, 40, 43 Croftooland, 40, 43 Cromald, 40, 43 Crora, Salmon Fishings of, 40, 43 Crossbell, 40, 43 Croya, 40, 43 Cubaig, 40, 43 Culacks, 40, 43 Culcairn, 51 Culkein, 40, 43 Cullin, 40, 43 Culrain Fishings, 40, 43 Eallutter, 40, 43 East—Easter (see under respective final or proper names) Easurick, 40, 43 Edderdawchoillis, 40, 43 Eddrachilles, 40, 43 Eddrachilles, 40, 43 Elliginara, 40, 43 Elliananune, 40, 43 Ellanchrona, Island of, 40, 43 Ellandura, Island of, 40, 43 Ellanreaich, 40, 43 Ellanreaich, 40, 43 Elphin—Elphine, 40, 43, 49 Embo, 40, 43 Enach—Enack, 51 Ereboll—Eriboll, 40, 43 Ernoch, 40, 43 Esoickle—Essoikle Salmon Fishing, 51 Essbollack, 51 Evacharoy, 40, 43 Evachmore, 40, 43

Grunzeards, Easter and Wester, 51

 $\mathbf{H}$ 

Halladale, 40, 43 Hallowdale, Lower, 40, 43 Handa, Island of, 40, 43 Handchoirie, 40, 43 Handcolme, 40, 43

#### 1912. HANDGYLE

SUTHERLAND.

3

Handgyle, 40, 43 Handhoan, 40, 43 Handroyan, 40, 43 Handryer, 40, 43 Havesh, 40, 43 Helmsdale— — Harbour of, 40, 43 — Kinbrace, Road to, from, 15 — Lands of, 40, 43 — Roads and Streets with proper names (see under initial letters) — Subjects in or about, 10, 58 — West, 6 High Street, 40, 43 Hilltown, 40, 43 Hoa, Island of, 40, 43 Houp, 40, 43 Hundland, 40, 43 Hunlourn, 40, 43	Kirrienamain, 40, 43 Knockan, 40, 43, 51 Knockarthur, 40, 43 Knockfyn, 40, 43 Knockgartie, 51 Knockinarrow—Knockinnarrow, 51 Knockineach, 40, 43 Knockneach, 40, 43 Kulzean, 40, 43 Kynald—Kynnald, 40, 43 Kyndbrash, 40, 43	N Nedd, 40, 43 Nether (see under respective final or proper names) North (see under respective final or proper names)
	т	
т	L	
I	Langwall, 40, 43 Langwell, 40, 43, 51 Laxford, Water of, Salmon Fishings of,	Ο
Inchnadamph, 40, 43 Inver Baddidarroch — Inverbadidaroch, 40, 43 Inveran, 40, 43 Inverbora, 40, 43 Inverchasley, 51 Inverkirkhag, 40, 43 Invernaver, 40, 43 Invershin—Invershinn, 40, 43 — Water of, Salmon Fishing of, 40, 43 Ishumait, 40, 43 Island Spurian, 40, 43 Islandgoul, 40, 43	<ul> <li>Laxiord, water of, Samon Fishings of, 40, 43</li> <li>Leadbeg—Leadbegg, 40, 43</li> <li>Leadie, 40, 43</li> <li>Leattie, 40, 43</li> <li>Letter Loyall, 40, 43</li> <li>Letter Windie, 40, 43</li> <li>Letter Windie, 40, 43</li> <li>Letter Windie, 40, 43</li> <li>Lilleshall Street, 34</li> <li>Linsetcroy, 40, 43</li> <li>Linsetmore, 40, 43</li> <li>Little (see under respective final or proper names)</li> <li>Loanaclack, 40, 43</li> <li>Lochbainick, 40, 43</li> <li>Lochbamich, 40, 43</li> <li>Lochbamich, 40, 43</li> <li>Lochnaver, 40, 43</li> <li>Lonemore, 40, 43</li> <li>Lower (see under respective final or proper names)</li> </ul>	Old (see under respective final or proper names) Oldinnie, 40, 43 Oldlanguart, 40, 43 Ospisdale (see Hospisdale) Oykell, Kyle of, Salmon Fishing of, 40, 43
Kauldeale, 40, 43		Pipers Garden, 40, 43 Pitfuir, 40, 43 Pitgrudie, 40, 43 Piticui—Pitmadowie, 51 Pittentrail, 40, 41, 43 Poole, 40, 43 Portnacoulter, Ferritoun of, 40, 43 Portskerra, 40, 43
Kealdale, 40, 43 Keanlochbeg, 40, 43 Keanlochbervie, 40, 43 Keanlochmore, 40, 43 Kearloch, 40, 43 Kearvag, 40, 43 Kenlochalshe, 51 Kenowie, 40, 43 Kenyside, 40, 43	М	Poulheargan, 40, 43 Pronsie, 40, 43 — Nether, 40, 43 Pronsiecroy, 40, 43 Pronsienain, 40, 43 Provost Manson's House, 40, 43 Pulrossie, 30, 47 Putenarb, 40, 43

Kenowie, 40, 43 Kenyside, 40, 43 Keoldale, 40, 43 Kiegarry (see Kilgarry) Kildonan, 40, 43 — Strath of, 15 Kilfedder, 40, 43 Kilfedderbeg, 40, 43 Kilgarry, 40, 43 Killicallumkill—Killicalumkill, 40, 43 Kilmachalmack, Salmon Fishings of, 40, 43 Main Street, 2, 16, 56 Makell, Fishings of, 40, 43 Malvaich, 40, 43 Martins Croft, 40, 43 Meikle (see under respective final or proper names) Melness, 40, 43 Melvick, 40, 43 Menlantea, 40, 43 43  $\mathbf{R}$ Kilmallie, 40, 43 Kiln Croft, 40, 43 Michaelwells, 40, 43 Middle (see under respective final or Middle (see under respect proper names) Migdale, Loch of, 30, 47 Milntown, 40, 43 Milton, 51 Monadaill, 40, 43 Morrich, 40, 43 Morrich, 40, 43 Moyblaine—Moyblairie, 51 Multovie, 51 Mussal, 40, 43 Kilnabraren, 40, 43 Kinbrace Railway Station, Subjects near, 2323 Kings Street, 40, 43 Kinicauld, 40, 43 Kinloch, 40, 43 Kinicaide, 40, 43 Kirkaboll, 40, 43 Railway Terrace, 37 Railway Terrace, 37 Ravichie, Easter, 51 Reaninish, 30, 47 Rearquhar, 40, 43 Reay, 2, 3, 6, 7, 8, 9, 16, 21, 22, 23, 31, 32, 39, 40, 42, 43, 44, 45, 49, 55 Rebigill (see Ribigill) Kirkboll, 40, 43 Kirkton-Kirktown, 40, 43

.

SUTHERLAND.

#### 1912. WESTRAY

Regoboil, 40, 43 Releyden, 40, 43 Rhyne, 40, 43 Ribigill, 40, 43 Riefinnach, 40, 43 Riencriech, 40, 43 Rientrade, 40, 43 Rilony, 40, 43 Rispyne, 40, 43 Rogart, 41 — Little, 40, 43 Rogartmore, 40, 43 Rosehall, 46, 53, 54 - Tulloch of, 46, 53, 54 Royiswall, 40, 43 Ryre, 48 S St. Gilbert Street, 14, 25, 26, 27 Salscraggie Burn, 15 Sanda, 40, 43 Sandgayes, 40, 43 Sandside, 39 Sandwatt, 40, 43 — Water of, 40, 43 Sandwood, 40, 43 Sandycroft, 40, 43 Saxford-Saxfurd, 40, 43 Saygill, 40, 43 Sayne, 40, 43 Scoriebeg, 40, 43 Scorlumy, 40, 43 Scoulihael, 51 Scouriemore, 40, 43 Scrabister-Scrabuster, 40, 43 Shear, 40, 43 Shellach, 40, 43 Shinn, Water of, Salmon Fishings of, 40, 43 Siberscross, 40, 43 Skail, 40, 43 Skelbo, 40, 43 Easter and Middle, 40, 43 Skelpick, 40, 43 Skerra, 40, 43 Skerray, 40, 43 Skibo, 13, 17, 18, 28, 29, 30, 38, 40, 43, 47, 48 Wester, 40, 43

Skibo Dowcot, 40, 43 Skibo Mains, 40, 43 Slamaness, 40, 43 Slaness, 40, 43 Slogack, 51 Soyel—Soyell, 51 Soyel—Soyell, 51 Spenziedale (see Spinningdale) Spinningdale, 30, 47 — Mains of, 30, 47 Spinziedale (see Spinningdale) Spurian Island, 40, 43 Sputtie, 40, 43 Station Road, 5, 11, 12 Stoer, 33, 40, 43 Stoir, 40, 43 Strathbeg, 40, 43 Strathbrora, 40, 43 Strathcaron, 51 Strathhaladale-Strathhalladale, 40, 43 Strathie-Strathy, 40, 43 - Salmon Fishing on Water of, 40, 43 Strathmelness, 40, 43 Strathnaver Street, 10, 24 Strathoicle, 51 Strathorsdaill, 40, 43 Strathsteven, 40, 43 Strathtongue, 40, 43 Strathyhead, 40, 43 Stronchrubie-Stronechrubie, 40, 43 Strone, 40, 43 Sutherland, 1, 2, 3, 4, 5, 6, 7, 8, 9, 10, 11, 12, 15, 16, 19, 20, 21, 22, 23, 24, 26, 27, 31, 39, 40, 42, 43, 44, 45, 49, 52, 55, 57 Kyle of, Salmon Fishings in, 40, \_\_\_\_ 43 Roads and Streets with proper names (see under initial letters) Sutherland Street, 34, 58 Swyisgill, 40, 43 Sydra, 40, 43 Syre, 40, 43 Sythera, 40, 43  $\mathbf{T}$ Tacklyne, 40, 43 Tarbat, Easter, 51

Termitchell, 51

Terragavich—Terragavish, 40, 43 Terrorefullock, 40, 43

Thoirsdale, 40, 43 Tongue, 40, 42, 43 Tongue Road, 13 Torboll, Little and Meikle, 40, 43 Torbreck, 40, 43 Tore, 40, 43 Tornachinan, 40, 43 Torranascry, 40, 43 Torrantarrow, 40, 43 Torrinlea, 51 Torrisdale, 40, 43 - Green of, 40, 43 Toulheargan, 40, 43 Toung, 40, 43 Townwer, 40, 43 Tribegs, 40, 43 Triemoir, 40, 43 Trontailbeg, 40, 43 Trontaills, 40, 43 Trontailmore, 40, 43 Trumpack, 40, 43 Tubegs, 40, 43 Tuimore, 40, 43 Tumacks, 51 - Easter and Wester, 51 Tyklyb, 40, 43

U

Ulbonny, 40, 43 Ullestie, 40, 43 Unlapoll-Unlapool, 40, 43 Uppat, 40, 43

W

West-Wester (see under respective final or proper names) Westfield, 40, 43 Westray, 51

Bor GΙ The bur the Roa ANI  $\mathbf{in}$ Reg by

Wt. 24/8.--1912.-N. & Co., Ltd. Gp. I.

As Wi Cre Car Roi to Reg wic

## REGISTER OF SASINES.

### SUTHERLAND.

### 1912.

1 (No. 1) Jan. 5. 1912. 10.30—11. Not. Instrument, DAVID ROSS, sometime of 92 Nelson Road, South Wimbledon, London, now residing at Rhivaig, Parish of Creich, Executor dative qua brother duly confirmed of ALEX-ANDER ROSS, Carpenter and Cabinetmaker, Rhivaig aforesaid,—of, to the extent of £200, Bond (dated 5th, and recorded in this Register 18th Aug. 1902) by Elsie Bruce Smith or Munro, widow, Balvraid, Dornoch, to, inter alios, George Bell, for said £200,—over 2420 square Yards of ground, in Burgh of DORNOCH, bounded on the north east by the Public Road from Dornoch to the Mound, being part of the Earldom and Estate of SUTHERLAND, in Parish of Dornoch;—on Testament Dative of said Alexander Ross, granted by the Sheriff of Ross, Cromarty and Sutherland at Dornoch 22nd Nov. 1911; and another Writ; with Warrant of Registration thereon, on behalf of said David Ross, Executor foresaid. Transmitted by Post, and presented by Don. Stewart, Register of Sasines.

Lib. 45. 91.

1

2 (No. 1) Jan. 6. 1912. 10.30-11. Feu Ch. by Attorney for CROMARTIE SUTHERLAND LEVESON-GOWER, DUKE AND EARL OF SUTHERLAND, K.G.—To Robert Forbes, 76 Cardross Street, Dennistoun, Glasgow,—of 512 square yards of ground on the north side of the MAIN STREET of GOLSPIE, being part of the Entailed Earldom and Estate of SUTHERLAND and Country of REAY, in Parish of Golspie,—reserving Minerals. Dated Dec. 8, 1911; with Warrant of Registration thereon, on behalf of said Grantee. Transmitted by Post, and presented by Don. Stewart, Register of Sasines. Lib. 45. 94.

3 (No. 1) Jan. 9. 1912. 1--2. Bond of Credit for £275, and Disp. in security, by JOHN GILFILLAN, Tailor and Outfitter, Victoria Road, Brora-To The Standard Property Investment Company, Limited, Edinburgh,-of 1543 square Yards of ground, with Buildings thereon, at EAST BRORA, bounded on the east by the Public Road from Brora to Helmsdale, being part of the EARLDOM AND ESTATE OF SUTHERLAND AND COUNTRY OF REAY, in Parish of Clyne. Dated Dec. 30, 1911; with Warrant of Registration thereon, on behalf of said Company. Presented by A. Nisbet, Writer, Edinburgh. Lib. 45. 102. £200,—and also 2420 square Yards of ground, with Dwelling House, &c. thereon, in Municipal Burgh of DORNOCH, bounded on the north east by the Public Road from Dornoch to the Mound, being part of the Earldom and Estate of SUTHERLAND, in Parish of Dornoch. Dated Jan. 3, 1912; with Warrant of Registration thereon, on behalf of said Assignee. Transmitted by Post, and presented by Don. Stewart, Register of Sasines. Lib. 45. 106.

5 (No. 1) Jan. 29. 1912. 10—10.30. Extract Decr. of Sp. Serv. by Sheriff-Substitute of Ross and Cromarty and Sutherland—Of OLIVER FRASER, Mason Contractor, Backies, Golspie, as heir of his sister Johan Fraser or Caine, Station Cottages, Golspie, widow,—in 666 square Yards of ground, bounded on the south west or front by STATION ROAD, GOLSPIE, being part of the Earldon and Estate of SUTHERLAND, in Parish of Golspie. Dated 9th, and recorded in Chancery 11th Jan. 1912; with Warrant of Registration thereon, on behalf of said Oliver Fraser. Transmitted by Post, and presented by Don. Stewart, Register of Sasines.

Lib. 45, 109.

6 (No. 1) Jan. 30. 1912. 1-2. Feu Ch. by Attorney for CROMARTIE SUTHERLAND LEVESON-GOWER, DUKE AND EARL OF SUTHER-LAND, K.G.,—To Daniel Turner Oliver, Stockbroker, 9 North Saint David Street, Edinburgh,—of 18,879 square Yards of ground at WEST HELMSDALE, bounded on the south east partly by the Public Road from Golspie to Helmsdale, and on the north west partly by a Service Road, being part of the Entailed EARLDOM and ESTATE of SUTHERLAND and COUNTRY of REAY, in Parish of Kildonan,—reserving Minerals. Dated Jan. 4, 1912; with Warrant of Registration thereon, on behalf of said Grantee. Presented by Tho.

4 (No. 1) Jan. 13. 1912. 10.30—11. Assig. by DAVID ROSS, sometime of 92 Nelson Road, South Wimbledon, London, now residing at Rhivaig, Parish of Creich, Executor dative qua brother of ALEXANDER ROSS, Carpenter and Cabinetmaker, Rhivaig aforesaid—To the Rev. Robert Lamont Ritchie, Minister of the Parish of Creich,—of, to the extent of £200, Bond (dated 5th, and recorded in this Register 18th Aug. 1902) by Elsie Bruce Smith or Munro, widow, Balvraid, Dornoch, to, inter alios, George Bell, for said Oliver, Writer, Edinburgh. Lib. 45. 111.

7 (No. 1) Feb 1. 1912. 10-10.30. Feu Ch. by Attorney for CROMARTIE SUTHERLAND LEVESON-GOWER, DUKE AND EARL OF SUTHERLAND, K.G. — To Thomas Murray Hunter, Woollen Manufacturer, Brora, — of 1126 square Yards of ground, in EAST BRORA, bounded on the south by a new Road, being part of the Entailed EARLDOM and ESTATE of SUTHERLAND and COUNTRY of REAY, in Parish of Clyne, — reserving Minerals. Dated Jan. 18, 1912; with Warrant of Registration thereon, on behalf of said Grantee. Transmitted by Post, and presented by Don. Stewart, Register of Sasines.

Lib. 45. 118.

8 (No. 2) Feb. 1. 1912. 10-10.30. Feu Ch. by Attorney for CROMARTIE SUTHERLAND LEVESON-GOWER, DUKE AND EARL OF SUTHERLAND, K.G.-To Annie Sutherland or Macdonald, and Fanny Sutherland or Macdonald, both widows, residing in Golspie,---of 67 Yards of ground, in Village of GOLSPIE, bounded on the south by a Road, and on the east by a Road or Lane, being part of the Entailed EARLDOM and ESTATE of SUTHER-LAND and COUNTRY of REAY, in Parish of Golspie,reserving Minerals. Dated Jan. 18, 1912; with Warrant of Registration thereon, on behalf of said Grantees. Transmitted by Post, and presented by Don. Stewart, Register of Sasines.

Lib. 45. 125.

(No. 3) Feb 1. 1912. 10 - 10.30. Feu Ch. by Attorney for CROMARTIE SUTHERLAND LEVESON-GOWER, DUKE AND EARL OF SUTHERLAND, K.G.—To Margaret Ann M<sup>c</sup>Leod M<sup>c</sup>Guffie and Mary M<sup>c</sup>Guffie, both residing in Golspie,—of 888 square Yards of ground, bounded on the north east by FOUNTAIN ROAD, GOLSPIE, being part of the Entailed EARLDOM and ESTATE of SUTHERLAND and COUNTRY of REAY, in Parish of Golspie,-reserving Minerals. Dated Jan. 18, 1912; with Warrant of Registration thereon, on behalf of said Grantees. Transmitted by Post, and presented by Don. Stewart, Register of Sasines.

Lib. 45. 132.

(No. 1) Feb. 15. 1912. 10 - 10.30. 10 Not. Instrument, GEORGE ROSS, retired Hotelkeeper, residing at Birchwood near Helmsdale,—of the following 3 con-tiguous Lots of ground in Village of HELMSDALE, viz., (I.) 973 square Yards, bounded on the south by STRATHNAVER STREET, (II.) 902 square Yards, bounded on the south by said Street, and (III.) 2724 square Yards, consisting of a Strip of ground between said first and second mentioned subjects and Piece of ground to the north thereof, the latter being bounded on the north by the old Caithness Road, being parts of the Earldom and Estate of SUTHERLAND, in Parish of Kildonan;-on Extract Mutual Disp. and Settl., dated 28th Jul. 1910, and registered in Books of Council and Session 15th Jan. 1912, by said George Ross and his wife the deceased Isabella Macdonald or Ross (sometime named and designed Isabella Macdonald residing in Helmsdale), containing Gen. Convey. by her; and another Writ; with Warrant of Registration thereon, on behalf of said George Ross. Transmitted by Post, and presented by Don. Stewart, Register of Sasines.

Lib. 45. 139.

(No. 1) Feb. 16. 1912. 10 - 10.30.Disp. by OLIVER FRASER, Mason Contractor, Backies, Golspie-To Catherine Murray residing at 63 Grant Street, Burghead, and Charlotte Murray residing in Golspie, and the survivor,-of 666 square Yards of ground, with Buildings thereon, bounded on the south west or front by STATION ROAD, GOLSPIE, being part of the Earldom and Estate of SUTHERLAND, in Parish of Golspie. Dated Jan 12, 1912; with Warrant of Registration thereon, on behalf of said Catherine Murray and Charlotte Murray. Transmitted by Post, and presented by Don. Stewart, Register of Sasines.

Lib. 45. 142.

10-10.30. (No. 2) Feb. 16. 1912. 12Bond for £200, and Disp. in security, by CATHERINE MURRAY residing at 63 Grant Street, Burghead, and CHARLOTTE MURRAY residing in Golspie—To Donald Sutherland, Farmer, Proncy, Dornoch,—of the subjects in the immediately preceding Minute. Dated Feb. 8 and 12, 1912; with Warrant of Registration thereon, on behalf of said Grantee. Transmitted by Post, and presented by Don. Stewart, Register of Sasines. Lib. 45. 144.

#### 14(No. 1) Mar. 2. 1912. 10.30 - 11.Not. Instrument, Trustee for behoof of Creditors of WILLIAM ROSS, Boot and Shoemaker, Dornoch (otherwise designed Bootmaker, East Clyne, Brora),-of 124 square Yards of ground, bounded on the south west by CASTLE STREET, DORNOCH, on the north west by the Public Road leading into St. Gilbert Street and on the north east by ST. GILBERT STREET, being part of the Earldom and Estate of SUTHER-LAND, in Parish of Dornoch ;---on Extract Trust Deed (containing a Gen. Convey.), dated 7th Oct. 1911, and registered in Books of Council and Session 3rd Feb. 1912, by said William Ross; and another Writ; with Warrant of Regis-tration thereon, on behalf of said Trustee. Transmitted by Post, and presented by Don. Stewart, Register of Sasines.

Lib. 45. 148.

15(No. 1) Mar. 5. 1912. 12-1.Disp. by JAMES BENJAMIN TAYLOR, sometime of Sherfield Manor, Basingstoke, and now of Lyne Grove, Virginia Water, Surrey—To Harold McCorquodale of Forest Hall, Ongar, County of Essex,—of the following 2 contiguous Pieces of ground, with Buildings thereon, at SALSCRAGGIE, iu STRATH of KILDONAN, viz., (I.) 8260 square Yards, bounded on the south by the Public Road from Helmsdale to Kinbrace, and (II.) 9486 square Yards, bounded on the south partly by said Public Road and on the west by Salscraggie Burn, being both parts of the Earldom and Estate of SUTHERLAND, in Parish of Kildonan, with right of access by a Private Road from said Public Road. Dated Feb. 18, 1912; with Warrant of Registration thereon. on behalf of said Grantee. Presented by Jas. A. Philp, Writer, Edinburgh.

Lib. 45. 151.

(No. 1) Mar. 11. 1912. 10 - 10.30. 16Feu Ch. by Attorney for CROMARTIE SUTHERLAND LEVESON-GOWER, DUKE AND EARL OF SUTHERLAND, K.G. (who also subscribes)—To Malcolm Munro, Labourer, Golspie,—of  $569\frac{1}{2}$  square Yards of ground on the north side of the MAIN STREET of the Village of GOLSPIE, being part of the Entailed Earldom and Estate of SUTHERLAND and Country of REAY, in Parish of Golspie,-reserving Minerals. Dated Nov. 22 and Dec. 8, 1911; with Warrant of Registration thereon, on behalf of said Grantee. Transmitted by Post, and presented by Don. Stewart, Register of Sasines.

Lib. 45. 153.

(No. 1) Mar. 15. 1912. 10--10.30. 17 Not. Instrument, JESSIE CLARKE or GAIR, widow, residing at Bonar Bridge,-of (I.) Piece of ground, with Dwelling House, &c. thereon, in Village of BONAR [BRIDGE], bounded on the south by the Parliamentary Road from Bonar Bridge to Portinlick, being the eastmost portion of 33 Falls 12 yards of the Estate of SKIBO, and (II.) Piece of Building ground, with Dwelling House, &c. thereon, at Bonar Bridge, bounded on the south by the lot possessed by Donald Mackay, being part of the Estate and Barony of Skibo and others, all in Parish of Creich ;- on Extract Will (containing a Gen. Convey.), dated 28th Dec. 1909, and registered in Books of Council and Session 17th Feb. 1912, by her son William Gair residing at Bonar Bridge; and another Writ; with Warrant of Registration thereon, on behalf of said Jessie Clarke or Gair. Transmitted by Post, and presented by Don. Stewart, Register of Sasines.

Lib. 45. 160.

(No. 1) Mar. 20, 1912. 10-10.30. Not. Instrument, JESSIE CLARKE or GAIR, widow, residing at Bonar Bridge,-of Piece of Building ground, with Dwelling House, &c. thereon, at BONAR BRIDGE, bounded on the south by John Urquhart's Feu, being part of the Estate and Barony of SKIBO and others, in Parish of Creich ;- on Extract Will (containing a Gen. Convey.), dated 28th Dec. 1909, and registered in Books of Council and Session 17th Feb. 1912, by her son William Gair residing at Bonar Bridge; and another Writ; with Warrant of Registration thereon, on behalf of said Jessie Clarke or Gair. Transmitted by Post, and presented by Don. Stewart, Register of Sasines.

(No. 1) Feb. 20. 1912. 10.30 - 11.13Disch. by WILLIAM JOHN MUNRO, District Clerk, Tain, -disburdening of Bond (dated 3rd, and recorded in this Register 24th Aug. 1910) for £100, by James McIver, Mason, Bonar Bridge,-(I.) Lot of ground measuring 47 Feet in front by 108 Feet back, on which a Dwelling House, &c. have been erected, bounded on the south by the TONGUE ROAD, BONAR BRIDGE, in Parish of Creich, and (II.) Piece of Building ground, with Dwelling House, &c. thereon, at Bonar Bridge, being part of the Estate and Barony of Skibo and others, in Parish of Creich. Dated Feb. 16, 1912; with Warrant of Registration thereon, on behalf of said James M°Iver. Transmitted by Post, and presented by Don. Stewart, Register of Sasines. Lib. 45. 147.

Lib. 45. 164.

10 - 10.30. (No. 1) Mar. 21. 1912. 19 Not. Instrument, JOHAN GORDON MCDOUGALL residing at Dunolly Cottage, Farr,-of Lease (dated 12th and 23rd Oct. 1886, and recorded in this Register 1st Feb. 1892) by George Granville William Sutherland Leveson Gower, Duke and Earl of Sutherland, K.G.,-of 16,100 square Feet of

ground near BETTYHILL, bounded on the south by the Public Road from Bettyhill to Melvich, being part of the Earldom and Estate of SUTHERLAND, in Parish of Farr ;on Settlement (containing a Gen. Convey.), dated 4th Jan. 1893, by John M<sup>o</sup>Dougall (otherwise MacDougall), Schoolmaster, Farr; with Warrant of Registration thereon, on behalf of said Johan Gordon M<sup>o</sup>Dougall. Transmitted by Post, and presented by Don. Stewart, Register of Sasines.

Lib. 45. 166.

(No. 1) Mar. 28. 1912. 10 - 10.30. 20 Cush Credit Bond for £200, and Disp. in security, by ANGUS MACKENZIE, Merchant, The Stores, Lochinver-To the North of Scotland and Town and County Bank, Limited, -- of 2837 square Yards of ground, with Buildings thereon, at FEULIN, LOCHINVER, bounded on the south west partly by a Passage and on the north west by the Public Road, being part of the Earldom and Estate of SUTHERLAND, in Parish of Assynt (under exception of 1418 square Yards). Dated Mar. 25, 1912; with Warrant of Registration thereon, on behalf of said Bank. Transmitted by Post, and presented by Don. Stewart, Register of Sasines.

Lib. 45. 167.

10 - 10.30. (No. 1) Mar. 29. 1912. 21Feu Ch. by Attorney for CROMARTIE SUTHERLAND LEVESON GOWER, DUKE AND EARL OF SUTHERLAND, K.G.-To Helen Katherine Hall, 44 Kensington Park Road, London,-of 5650 square Yards of ground, at EAST BRORA, bounded on the south by a Road, being part of the Entailed Earldom and Estate of SUTHERLAND and Country of REAY, in Parish of Clyne,—reserving Minerals. Dated Mar. 14, 1912; with Warrant of Registration thereon, on behalf of said Grantee. Transmitted by Post, and presented by Don. Stewart, Register of Sasines. Lib. 45. 173.

(No. 1) Apr. 9. 1912. 2 - 3. 22Feu Ch. by Attorney for CROMARTIE SUTHERLAND LEVESON-GOWER, DUKE AND EARL OF SUTHERLAND, K.G.-To Trustees for the United Free Church of Scotland Congregation of Assynt,-of 2 Roods 10 poles of ground at LOCHINVER, bounded on the north west, east and partly on the south by the Lochinver Grazing, being part of the entailed Earldom and Estate of SUTHERLAND and Country of REAY, in Parish of Assynt, with right of access to said Piece of ground from ground already feued to Trustees for said Congregation,-reserving Minerals. Dated Mar. 14, 1912; with Warrant of Registration thereon, on behalf of said Grantees. Presented by Alex. R. Findlater, Writer, Edinburgh.

Lib. 45. 180.

23 (No. 2) Apr. 9. 1912. 2-3. Feu Ch. by Attorney for CROMARTIE SUTHERLAND LEVESON GOWER, DUKE AND EARL OF SUTHERLAND, K.G.-To Trustees for the United Free Church of Scotland Congregation of Kinbrace,—of 613 square Yards of ground near KINBRACE RAILWAY STATION, bounded on the east by the Public Road from Kinbrace Railway Station to Forsinard, being part of the entailed Earldom and Estate of SUTHERLAND and Country of REAY, in Parish of Kildonan, -reserving Minerals. Dated Mar. 14, 1912; with Warrant of Registration thereon, on behalf of said Grantees. Presented by Alex. R. Findlater, Writer, Edinburgh.

Lib. 45. 189.

Dornoch,-of 124 square Yards of ground, with Buildings thereon, bounded on the south west by CASTLE STREET, DORNOCH, on the north west by the Public Road leading into St. Gilbert Street and on the north east by ST. GILBERT STREET, being part of the Earldom and Estate of SUTHER-LAND, in Parish of Dornoch. Dated Apr. 9, 1912; with Warrant of Registration thereon, on behalf of said Grantee. Transmitted by Post, and presented by Don. Stewart, Register of Sasines.

Lib. 46. 6.

(No. 1) May 6. 1912. 2610 - 10.30. Disch. by THE SCOTTISH METROPOLITAN ASSURANCE COMPANY, LIMITED, formerly THE SCOTTISH METRO-POLITAN LIFE ASSURANCE COMPANY, LIMITED, Edinburgh,—disburdening of Bond (dated 21st, and recorded in this Register 27th Dec. 1901) for  $\pounds 200$ , by William Ross, Boot and Shoemaker, Dornoch (therein designed Bootmaker, East Clyne, Brora),-124 square Yards of ground, bounded on the south west by CASTLE STREET, DORNOCH, on the north west by the Public Road leading into Saint Gilbert Street and on the north east by SAINT GILBERT STREET, being part of the Earldom and Estate of SUTHERLAND, in Parish of Dornoch. Dated Apr. 23, 1912; with Warrant of Registration thereon, on behalf of Trustee for the Creditors of said William Ross. Transmitted by Post, and presented by Don. Stewart, Register of Sasines.

Lib. 46. 9.

(No. 2) May 6. 1912. 10 - 10.30.Disch. by Commissioner for the BRITISH LINEN BANK (formerly named and styled the BRITISH LINEN COM-PANY),-disburdening of Bond (dated 16th, and recorded in this Register 19th Aug. 1904) for a Cash Credit of £100, by William Ross, Boot and Shoemaker, Dornoch (therein designed Bootmaker, East Clyne, Brora),-the subjects in the immediately preceding Minute. Dated Apr. 22, 1912; with Warrant of Registration thereon, on behalf of Trustee for the Creditors of said William Ross. Transmitted by Post, and presented by Don. Stewart, Register of Sasines. Lib. 46. 11.

28 (No. 1) May 16. 1912. 10-10.30. Disch. by THE PARISH COUNCIL OF KILTEARN,-disburdening of Bond (dated 22nd, and recorded in this Register 26th May 1903) for £250, by the late Alexander Ramsay, retired Gamekeeper, residing at Bonar Bridge,--Piece of Building ground, with Buildings thereon, at BONAR BRIDGE, being part of the Estate and Barony of SKIBO and others, in Parish of Creich. Dated May 6, 1912; with Warrant of Registration thereon, on behalf of Mary Ramsay, Cherry Grove, Bonar Bridge. Transmitted by Post, and presented by Don. Stewart, Register of Sasines.

Lib. 46. 12.

(No. 2) May 16. 1912. 10-10.30. Disp. by MARY RAMSAY residing at Cherry Grove, Bonar Bridge-To Jane Brown or Murray residing at 13 Ruthven Street, Hillhead, Glasgow, widow, and Helen Craig Brown or Murray residing at 15 Highburgh Road, Dowanhill, Glasgow, widow, jointly, and the longest liver,-of the subjects in the immediately preceding Minute. Dated May 2, 1912; with Warrant of Registration thereon, on behalf of said Grantees. Transmitted by Post, and presented by Don. Stewart, Register of Sasines. Lib. 46. 14.

**19**12.

24(No. 1) Apr. 16. 1912. 10 - 10.30. Disp. by GEORGE ROSS, retired Hotelkeeper, residing at Birchwood near Helmsdale-To Mary MacKenzie or Gray residing in Helmsdale, wife of Alexander Morrison Gray, Mariner, residing sometime in Helmsdale, now at Singapore, Straits Settlements,-of 973 square Yards of ground, bounded on the south by STRATHNAVER STREET, HELMSDALE, being part of the Earldom and Estate of SUTHERLAND, in Parish of Kildonan. Dated Mar. 2, 1912; with Warrant of Registration thereon, on behalf of said Grantee. Transmitted by Post, and presented by Don. Stewart, Register of Sasines.

Lib. 46. 3.

25(No. 1) Apr. 30, 1912. 3-4.Disp. by Trustee for the Creditors of the deceased WILLIAM ROSS, Boot and Shoemaker, Dornoch (sometime designed Bootmaker, East Clyne, Brora)-To John Murray of Balloan,

(No. 1) Jun. 7. 1912. 30 2 - 3Assig. by HELENA CHRISTINA SANDISON of Ashfield, Ayton, Berwickshire-To Trustees under Ante-Nupt. Disp. and Assig. in Trust by Jane Georgina Gilchrist or Lyon, wife of Alexander Lyon residing sometime at 64 Ebury Street, London, and presently at 18 St. Leonard's Terrace, Chelsea,of Bond (dated 4th, 11th, 15th, 20th, 28th and 29th Mar., and recorded in this Register 1st Apr. 1905) for £1000, by Trustees of the late John Reoch Gilchrist of Ospisdale, with consents as therein mentioned,-and also (I.) the Town and lands of HOSPISDALE or OSPISDALE, with Mill and Mill lands &c., and the Pendicle called Reaninish, (II.) Town and lands of Ardens, with Mill and Mill lands, &c., in Parish of Creich, and (III.) parts of the lands of Spinningdale, being part of the Estate of Pulrossie, consisting of the following Parcels, viz., (1) 7 Acres 3 roods 21 falls of the Arable lands of Balnastrone on the west side of the Burn of Spinziedale, (2) 15 Acres 32 falls of the Arable lands of the Mains of Spinziedale now called Spinningdale on the east side of said Burn, (3)

2 Acres 2 roods 29 falls of the Arable lands in the occupation of ..... Miller, (4) an additional part of the lands of Spinziedale now called Spinningdale, consisting of 6 Acres 38 falls of ground to the eastward of said Mains, 8 Acres 1 rood 31 falls of Pasture ground, and 7 Acres 26 falls of natural Woods, extending in whole to 47 Acres 2 roods 21 falls, with the Mill of Spenziedale thereon, all bounded on the south by the Kyle or Firth of Dornoch, on the north partly by the Road from Dornoch to Bonar by Loch Migdale and on the east partly by the Bay of Spinningdale, with Minerals, &c. in Parish of Creich, with right to the Water of the Loch of Migdale on the lands and Estate of Skibo, and to the Mill Dam of the Corn Mill and Mill Streams, and privilege of Moss from Mosses in the Estate of Pulrossie and right to the Shores and Fishings thereto corresponding and to Quarry Stones from the lands of Pulrossie, Spinziedale or the Estate of Skibo. Dated May 31, 1912; with Warrant of Registration thereon, on behalf of said Assignees. Presented by G. A. P. Balfour, Writer, Edinburgh.

Lib. 46. 16.

31 (No. I) Jun. 8. 1912. 10-10.30. Feu Ch. by Attorney for CROMARTIE SUTHERLAND LEVESON-GOWER, DUKE AND EARL OF SUTHERLAND, K.G.—To Alexander Macdonald, Fisherman, Golspie,—of 1181 square Yards of ground, at the west end of the Village of GOLSPIE, bounded on the south east partly by a Road, being part of the Earldom and Estate of SUTHERLAND and the Country of REAY, in Parish of Golspie,—reserving Minerals. Dated May 30, 1912; with Warrant of Registration thereon, on behalf of said Grantee. Transmitted by Post, and presented by Don. Stewart, Register of Sasines. Lib. 46. 20.

32 (No. 1) Jun. 15. 1912. 10-10.30. Bond for £100, and Disp. in security, by ALEXANDER MACDONALD, Fisherman, Golspie—To Donald Sutherland, Farmer, Proncy, Dornoch,—of 1181 square yards of ground, with Buildings thereon, at the west end of the Village of GOLSPIE, and bounded on the south east partly by a Road, being part of the Earldom and Estate of SUTHERLAND and the Country of REAY, in Parish of Golspie. Dated Jun. 12, 1912; with Warrant of Registration thereon, on behalf of said Grantee. Transmitted by Post, and presented by Don. Stewart, Register of Sasines. Lib. 46. 27.

33 (No. 1) Jun. 17. 1912. 10—10.30. Disp. by Curator Bonis to MARY ANNE GRANT or MACKAY, Stoer Villa, Lochinver, presently residing at West Banks, Wick—To Murdo Kerr sen., Clachtoll, Stoer, Lochinver,—of 1130 square Yards of ground, with Buildings thereon, at STOER, bounded on the west partly by the Road leading from the Public Road to Stoer Manse and on the east by said Public Road, being part of the Earldom and Estate of SUTHERLAND, in Parish of Assynt. Dated Apr. 29, 1912; with Warrant of Registration thereon, on behalf of said Grantee. Transmitted by Post, and presented by Don. Stewart, Register of Sasines. Lib. 46. 29.

34 (No. 1) Jun. 21. 1912. 10.30—11. Disp. by JANE STEVEN or ARNOTT, with consent of and by her husband MARTIN M<sup>c</sup>GORUM ARNOTT residing at Lakeview, Bessbrook, County Armagh, Ireland—To Donald Sutherland, Farmer, Proncy, Dornoch,—of 524 square Yards of ground, with Buildings thereon, bounded on the north by SUTHERLAND STREET and on the west by LILLESHALL STREET, HELMSDALE, being part of the Earldom and Estate of SUTHERLAND, in Parish of Kildonan. Dated Jun. 18, 1912; with Warrant of Registration thereon, on behalf of said Grantee. Transmitted by Post, and presented by Don. Stewart, Register of Sasines. Lib. 46. 31. was extinguished as from and after 7th May 1912; and that the Pursuer said Davidina Gunn or Little had right to and was vested in, as absolute Proprietor thereof, the following subjects described in said Bond, viz.,—431 square Yards of ground, with Buildings thereon, bounded on the north by DUNROBIN STREET, HELMSDALE, and on the south by a back Road, being part of the Earldom and Estate of SUTHERLAND, in Parish of Kildonan, and that at the price of £225. Dated May 7, and extracted Jun. 12, 1912; with relative *Certificate* annexed; with Warrant of Registration thereon, on behalf of said Davidina Gunn or Little. Transmitted by Post, and presented by Don. Stewart, Register of Sasines.

Lib. 46. 33.

36 (No. 1) Jul. 6. 1912. 10-10.30. Bond for £100, and Disp. in security, by MARGARET MURRAY residing at West End, Brora, and by GEORGINA ANN MURRAY (subscribing GEORGINA MURRAY), with consent of and by her husband GRANT MURRAY, Joiner and Builder, Brora—To James Hamilton Thomson, V.S., Golspie,—of 3234 square Feet of ground, with Buildings thereon, on the north side of the Parliamentary Road passing through Brora, being part of the Earldom and Estate of SUTHERLAND, in Burgh of Regality of BRORA and Parish of Clyne. Dated 3rd and 4th, and ratified 3rd Jul. 1912; with Warrant of Registration thereon, on behalf of said Grantee. Transmitted by Post, and presented by Don. Stewart, Register of Sasines.

Lib. 46. 35.

**37** (No. 1) Jul. 16. 1912. 10.30—11. Disp by CROMARTIE SUTHERLAND LEVESON GOWER, DUKE AND EARL OF SUTHERLAND, K.G., and GEORGE GRANVILLE SUTHERLAND LEVESON GOWER, MARQUESS OF STAFFORD, eldest son of said Duke—To Thomas Murray Huuter, Woollen Manufacturer, Brora,—of 2 Acres 2 roods 35 poles 12 yards of ground, with Wool Mills, &c. thereon, in Village of BRORA, being part of the Entailed EARLDOM AND ESTATE OF SUTHERLAND AND THE COUNTRY OF REAY, in Parish of Clyne, with right of Access from the Public Road by the Road at the north end of RAIL-WAY TERRACE, and thence by ground belonging to said Duke to the Main Entrance to said subjects disponed and the Show Room near said Main Entrance,—reserving Minerals. Dated Jul. 4, 1912; with Warrant of Registration thereon, on behalf of said Grantee. Transmitted by Post, and presented by Don. Stewart, Register of Sasines.

Lib. 46. 38.

\*

.

(No. 1) Jul. 18. 1912. 10-10.30. Disp. by THOMAS MATHESON, Carpenter, Bonar Bridge -To Isabella Matheson or Murray, wife of George Murray, Tailor, Golspie, Christina Matheson, Bonar Bridge, and Williamina Matheson or Macdonald, wife of John Macdonald, Gardener, Dissington Hall, Newcastle,-of Piece of Building ground, with Old Dwelling House, at BONAR BRIDGE, bounded on the west or front by the front line of said House, and measuring  $41\frac{1}{2}$  Feet, and on the east by and extending 40 Feet along ground belonging to said Granter, being part of the subjects described in Feu Ch. to Alexander Matheson, recorded in this Register 16th Mar. 1876, part of the Estate and Barony of SKIBO and others, in Parish of Creich (the vacant Space between the ground disponed and the Parliamentary Road having to be kept open). Dated Mar. 15, 1912; with Warrant of Registration thereon, on behalf of said Grantees Transmitted by Post, and presented by Don. Stewart, Register of Sasines. Lib. 46. 42.

35 (No. 1) Jul. 4. 1912. 10.30—11. Extract Decr. of Declarator in action in the Sheriff Court of the Sheriffdom of Ross and Cromarty and Sutherland, at Dornoch, at the instance of DAVIDINA GUNN or LITTLE, with consent of her husband Donald Little, Butcher, Helmsdale, Pursuer, against Alexander Hugh Ross, Carpenter, Dunrobin Street, Helmsdale, Defender,—whereby the Sheriff in absence found and declared that said Alexander Hugh Ross had forfeited the right of redemption reserved to him in Bond (dated 5th, and recorded in this Register 18th Jul. 1905) for £210, by said Alexander Hugh Ross, and another, to Robert Robertson Hill, and that said right of redemption

(No. 1) Jul. 20. 1912. 39 10.30-11. Minute of Agreement between CROMARTIE, DUKE AND EARL OF SUTHERLAND, K.G., institute of entail in possession of the EARLDOM AND ESTATE OF SUTHER-LAND and the COUNTRY OF REAY, (The First Party), and THOMAS PILKINGTON, Proprietor of SANDSIDE, REAY, in Parish of Reay and County of Caithness, (The Second Party), with reference to the true march between the first party's lands, in Parish of Farr and County of Sutherland, and said Estate of Sandside belonging to the second party. Dated Jun. 17 and Jul. 4, 1912; with Warrant of Registration thereon, for preservation as well as for publication, on behalf of said Duke and said Thomas Pilkington. Transmitted by Post, and presented by Don. Stewart, Register of Sasines. (See CAITHNESS.) Lib. 46, 44.

40 (No. 1) Jul. 30. 1912. 3-4. Bond of Annuity,—whereby GEORGE GRANVILLE SUTHERLAND LEVESON GOWER, MARQUESS OF STAFFORD, eldest son of Cromartie Sutherland Leveson Gower, Duke and Earl of Sutherland, K.G., and heir apparent to the Entailed Estate of the Earldom and Estate of Sutherland and the Country of Reay, with consent of said Duke, as the heir of entail in possession of said Entailed Estates (in the event of said Marquess surviving said Duke and succeeding to said Entailed Estates), provides and dispones-To Lady Eileen Gwladys Butler, now Marchioness of Stafford, wife of said Marquess of Stafford, a Jointure or annuity of £4000 during her life after his decease, in case she shall survive him, -furth of the EARLDOM and ESTATE of SUTHERLAND and the COUNTRY of REAY, in Counties of Sutherland, Ross and Cromarty and Caithness, described in Disp. and Deed of Entail by said Duke, recorded in this Register 16th Sept. 1909 [see Minute No. 88, 16th Sept. 1909] (under declarations with reference to ranking, and reserved power to sell said Entailed Estate or any part thereof). Dated Jul. 11, 1912; with Warrant of Registration thereon, for preservation and Execution, as well as for publication, on behalf of said Grantee. Presented by Peter Fulton, Writer, Edinburgh. (See Ross and CROMARTY AND CAITHNESS.)

Lib. 46. 46.

41 (No. 1) Aug. 5. 1912. 10—10.30. Disp. by THE NORTH OF SCOTLAND AND TOWN AND COUNTY BANK, LIMITED, with consent of Donald Ross, Jeweller, Golspie—To Alexander Mackay, The Hotel, Pittentrail, Rogart,—of 555 square Yards of ground, with Buildings thereon, at PITTENTRAIL, ROGART, bounded on the south west by the Public Road from Pittentrail to Golspie, being formerly part of the Farm of CORRY, in Parish of Rogart. Dated Jul. 27 and 31, 1912; with Warrant of Registration thereon, on behalf of said Grantee. Transmitted by Post, and presented by A. G. Connor, Register of Sasines.

Lib. 46. 54.

10-10.30. (No. 1) Aug. 12. 1912. 42Feu Ch. by Attorney for CROMARTIE SUTHERLAND LEVESON-GOWER, DUKE AND EARL OF SUTHERLAND, K.G.-To Neil Ross, retired Gamekeeper, Tongue,-of 1024 square Yards of ground, at TONGUE, bounded on the south by an Accommodation Road from the County Road to the Old Reading Room and on the west by the County Road through Tongue Village towards Ribigill and Kinloch, being part of the Earldom and Estate of SUTHERLAND and the Country of REAY, in Parish of Tongue (excluding about 2 Yards square for a Water Supply Pump),-reserving Minerals. Dated Jul. 4, 1912; with Warrant of Registration thereon, on behalf of said Grantee. Transmitted by Post, and presented by A. G. Connor, Register of Sasines.

Lib. 46, 56.

(No. 1) Sept. 7. 1912. 10-10.30. 43Bond of Provision, - whereby GEORGE GRANVILLE SUTHERLAND LEVESON GOWER, MARQUESS OF STAFFORD, eldest son of Cromartie Sutherland Leveson Gower, Duke and Earl of Sutherland, K.G., and heir apparent to the Entailed Estate of the Earldom and Estate of Sutherland and the Country of Reay, with consent of said Duke, as the heir of entail in possession of said Entailed Estates, binds himself and the heirs of entail succeeding to said Entailed lands and Estates, to pay-To Trustees for the younger children of the marriage between said Marquess and Lady Eileen Gwladys Butler, now Marchioness of Stafford, or of any subsequent marriage to be contracted by him, and the issue per stirpes of any child predeceasing him, the sum of  $\pounds 60,000$  (restrictable as therein mentioned), and in security said Marquess as heir apparent foresaid, with consent of and by said Duke, as heir of entail foresaid, dispones-To said Trustees,-the EARLDOM and ESTATE of SUTHERLAND and the COUNTRY of REAY, in Counties of Sutherland, Ross and Cromarty and Caithness, described in Disp. and Deed of Entail by said Duke, recorded in this Register 16th Sept. 1909 [see Minute No. 88, 16th Sept. 1909] (under declarations with reference to ranking, and reserved power to sell said Entailed Estate or any part thereof). Dated Jun. 6 and Jul. 4, 1912; with Warrant of Registration thereon, for preservation and execution as well as for publication, on behalf of said Grantees. Presented by Peter Fulton, Writer, Edinburgh. (See Ross AND CROMARTY AND CAITHNESS.)

K.G.—To Eveline Buckley or Asher Forsyth, widow, residing in Brora,—of 1 Acre of ground in EAST BRORA, bounded on the east by a Road and on the north by an Accommodation Road, being part of the Earldom and Estate of SUTHER-LAND and the Country of REAY, in Parish of Clyne,—reserving Minerals. Dated Mar. 25, 1912; with Warrant of Registration thereon, on behalf of said Grantee, therein designed as widow, Carrol, Brora. Transmitted by Post, and presented by Don. Stewart, Register of Sasines.

Lib. 46. 73.

45 (No. 1) Sept. 25. 1912. 10—10.30. Feu Ch. by Attorney for CROMARTIE SUTHERLAND LEVESON-GOWER, DUKE AND EARL OF SUTHERLAND, K.G.—To Janet Guun or Murray, wife of George Finlay Murray, Carpenter, Brora,—of 1505 square Yards of ground in EAST BRORA, bounded on the east by the Public Road from Brora to Helmsdale, being part of the Earldom and Estate of SUTHERLAND and the Country of REAY, in Parish of Clyne,—reserving Minerals. Dated Jun. 13, 1912; with Warrant of Registration thereon, on behalf of said Grantee. Transmitted by Post, and presented by Don. Stewart, Register of Sasines.

Lib. 46, 80.

46 (No. 1) Oct. 9. 1912. 10.30—11. Not. Instrument, Trustees of the deceased JOSEPH STRACHAN, Feuar, Achingrove, Rosehall, sometime residing at Tullceh of Rosehall,—of 50 Acres of the lands of ROSEHALL at TULLOCH of ROSEHALL, Lot 30 of Plan, bounded on the north by the new branch Road, in Parish of Creich;—on Extract Last Will and Settl. (containing a Gen. Convey.), dated 5th Oct. 1891, and registered in Books of Council and Session 17th Sept. 1912, by said Joseph Strachan; and another Writ; with Warrant of Registration thereon, on behalf of said Trustees. Transmitted by Post, and presented by Don. Stewart, Register of Sasines.

Lib. 46. 87.

(No. 1) Oct. 17. 1912. 47 Deed of Postponement by Trustees under Ante-Nupt. Disp. and Assig. in Trust by JANE GEORGINA GILCHRIST or LYON, wife of Alexander Lyon residing at 18 St. Leonard's Terrace, Chelsea (in right to the extent of £1000, of the Bond first after mentioned), -postponing the security and preference held by said Trustees in virtue of Bond (dated 10th, and recorded in this Register 12th Nov. 1885) for £6000, by Trustee under Trust Disp. by Dugald Gilchrist of Ospisdale, and by said Dugald Gilchrist, to Margaret McInroy or Ross,over the Town and lands of HOSPISDALE or OSPISDALE and other lands and heritages, being the lands, heritages and others, described in said Bond [see Minute No. 164, 12th Nov. 1885], to the security and preference held by (1) Trustees of the late William Colquhoun, who resided at Rossdhu, Luss, and (2) Trustees of the late Isabella Rattray or Fleming of Inchyra, who resided at Hamilton House, Perth, widow, in virtue of Bond (dated 4th, 6th and 10th Apr., and recorded in this Register 13th May 1895) for £2400, by Trustees of the late John Reoch Gilchrist of Ospisdale, to Arthur George Witherby, over said lands and Estate of Ospidale and others. Dated Sept. 30 and Oct. 14, 1912; with Warrant of Registration thereon, for preservation as well as for publication, on behalf of Trustees of said William Colquhoun and Trustees of said Isabella Rattray or Fleming. Presented by W. Brown, Writer, Edinburgh.

Lib. 46. 64.

48 (No. 1) Oct. 24. 1912. 10.30-11. Not. Instrument, JESSIE CAMERON residing at Clashmore Dornoch,-of 6 Poles 28 yards of ground, whereon a Dwelling House has been erected, at RYRE or CLASHMORE, bounded on the north by the Public Road or March between the Estates of Sutherland and Skibo, being part of the Estate of SKIBO, in Parish of Dornoch ;-on Feu Ch. or Con., dated 13th and 18th Apr. 1860, containing Feu Disp. by George Dempster of Skibo, to William MacLeay residing at Clashmore; and Extract Holograph Will (containing a Gen. Convey.), dated 16th Feb. 1909, and registered in Books of Council and Session 1st Aug. 1912, by said William MacLeay (or McLeay), now deceased; with Warrant of Registration thereon, on behalf of said Jessie Cameron. Transmitted by Post, and presented by Don. Stewart, Register of Sasines.

#### Lib, 46. 95.

44 (No. 1) Sept. 20. 1912. 10-10.30. Feu Ch. by Attorney for CROMARTIE SUTHERLAND LEVESON-GOWER, DUKE AND EARL OF SUTHERLAND,

49 (No. 1) Oct. 29. 1912. 2—3. Feu Ch. by Attorney for CROMARTIE SUTHERLAND

LEVESON-GOWER, DUKE AND EARL OF SUTHERLAND, K.G.-To Trustees for the United Free Church Congregation of Assynt,—of 1 Rood 12 poles 27 square yards of ground at ELPHINE, bounded on the north by the Road from Elphin to Elphine Crofters Peat Moss, being part of the Entailed Earldom and Estate of SUTHERLAND and the Country of REAY, in Parish of Assynt,—reserving Minerals. Dated Oct. 15, 1912; with Warrant of Registration thereon, on behalf of said Grantees. Presented by John Hutchison, Writer, Edinburgh.

Lib. 46. 97.

50 (No. 1) Nov. 1. 1912. 10-10.30. Disch. by THE STANDARD PROPERTY INVESTMENT COMPANY, LIMITED, Edinburgh,—disburdening of Bond (dated 10th, and recorded in this Register 15th May 1907) for £2000, by Andrew Ross, Hotelkeeper, formerly of the Ulbster Arms Hotel, Halkirk, afterwards residing in Gower Street, Brora, and his wife Henrietta Reid Munro or Ross,—the subjects and others [893 square Yards of ground, bounded on the south west by GOWER STREET, and on the north west and north partly by the Public Road from Loth to Golspie, being part of the Earldom and Estate of SUTHERLAND], in Village of BRORA [and Parish of Clyne]. Dated Sept. 25 and 28, 1912; with Warrant of Registration thereon, on behalf of said spouses. Transmitted by Post, and presented by Don. Stewart, Register of Sasines.

Lib. 46. 106.

(No. 1) Nov. 11. 1912. 12-1.

Assig. by Trustees of the deceased Sir WILLIAM MILLER of Manderston, Bart .- To Trustees of the late Sir James Miller of Manderston, Bart.,—of Bond (dated 14th, and recorded in this Register 17th May 1894) for £40,000, by Sir Charles Henry Augustus Frederick Lockhart Ross of Balnagown, Bart.,—and also, *inter alia*, the lands and Barony of BALNAGOWN, and other lands and others, all as described in said Bond [see Minute No. 14, 17th May 1894]. Dated Nov. 8, 1912; with Warrant of Registration thereon, on behalf of said Assignees. Presented by R.S. Maxwell, Writer, Edinburgh.

Lib. 46. 108.

#### [The Writ in the immediately preceding Minute is engrossed at length in the 132nd Book of the Division of this Register applicable to the County of Ross and Cromarty, commencing on folio 86 .]

52 (No. 1) Nov. 13. 1912. 10-10.30. Disch. by ALFRED NEWTON MACAULAY, Solicitor, Golspie,—disburdening of Bond (dated 30th Sept., and recorded in this Register 3rd Oct. 1904) for £180, by Robert M<sup>c</sup>Leod, Shoemaker, Golspie,—the subjects and others described in said Bond [viz., 470 square Yards of ground, with Buildings thereon, bounded on the south east by the Street, being part of the Earldom and Estate of SUTHER-LAND, in Village and Parish of GOLSPIE]. Dated Nov. 11, 1912; with Warrant of Registration thereon, on behalf of said Robert M<sup>c</sup>Leod. Transmitted by Post, and presented by Don. Stewart, Register of Sasines.

Lib. 46. 108.

Banking Company, Limited, Bonar Bridge, now for the Bank of Scotland there,-disburdening of Bond (dated 28th Nov., and recorded in this Register 8th Dec. 1879) for £100 by Joseph Strachan, sometime residing at Tulloch of Rosehall, to John Forbes Mitchell Cock,—50 Acres of the lands of ROSEHALL at TULLOCH of ROSEHALL, Lot 30 on Plan, bounded on the north by the new branch Road, in Parish of Creich. Dated Nov. 19, 1912; with Warrant of Registration thereon, on behalf of Trustees of said Joseph Strachan. Transmitted by Post, and presented by Don. Stewart, Register of Sasines.

Lib. 46. 112.

55 (No. 1) Dec. 9. 1912. 10-10.30. Bond for £500 (besides £1 yearly for Premium of Insurance), and Disp. in security, by EVELINE BUCKLEY or ASHER FORSYTH, widow, residing at Carrol, Brora—To Lewis Grant, Lettoch, Kirkcaldy,—of 1 Acre of ground, with Buildings thereon, in EAST BRORA, bounded on the east by a Road and on the north by an Accommodation Road, being part of the Earldom and Estate of SUTHERLAND and the Country of REAY, in Parish of Clyne,—declaring that said £500 with any further sum or sums not exceeding in whole £400 (making with said £500 a total of £900) borrowed and secured or which may yet be borrowed and secured by said Granter shall be ranked pari passu on said subjects. Dated Nov. 25, 1912; with Warrant of Registra-tion thereon, on behalf of said Grantee. Transmitted by Post, and presented by Don. Stewart, Register of Sasines.

Lib. 46. 115.

(No. 1) Dec. 21, 1912. 10-10.30. 56 Not. Instrument, Trustees and Executors of ROBERT KEEN of Rostellan, North Stoke, Oxfordshire (sometime designed as of The Hale, Wendover, Buckinghamshire),—of Bond (dated 27th Jun., and recorded in this Register 11th Jul. 1892) for £600, by Andrew Milne Dixon, Postmaster, Golspie,-over 983 square Yards of ground, with Buildings thereon, in the MAIN STREET of GOLSPIE VILLAGE, and bounded on the front or north by the Village Street, on the south by the Sea Shore and on the west by a Lane or Road leading to the Shore, being part of the Earldom and Estate of SUTHERLAND, in Parish of Golspie;—on Probate, dated 3rd Oct. 1912, obtained in H.M. High Court of Justice (District Probate Registry at Oxford), of Last Will and Testament (containing a Gen. Convey.), dated 23rd Feb. 1912, with Codicil thereto, of said Robert Keen; with Warrant of Registration thereon, on behalf of said Trustees and Executors. Transmitted by Post, and presented by Don. Stewart, Register of Sasines.

Lib. 46. 118,

57 (No. 1) Dec. 23. 1912. 10-10.30. Disp. by EMILY HANNAN STUART, daughter of and residing with Peter Stuart, Distillery Manager, Clynelish, Brora—To Charles Henry Akroyd of 1 Hans Mansions, London,-of 2613 square Yards of ground, with Dwelling House, &c. thereon, at EAST BRORA, bounded on the south west by an accommodation Road to Brora Golf Links, being part of the Earldom and Estate of SUTHERLAND, in Parish of Clyne. Dated Dec. 20, 1912; with Warrant of Registration thereon, on behalf of said Grantee. Transmitted by Post, and presented by Don. Stewart, Register of Sasines.

Rosehall, with consent of and by ARTHUR STRACHAN, Achingrove aforesaid, and SARAH ALLAN or STRACHAN, widow of said Joseph Strachan, and also residing there-To William Ewing Gilmour of Rosehall,-of 50 Acres of the lands of ROSEHALL at TULLOCH of ROSEHALL, Lot 30 of Plan, with Dwelling House, &c. thereon, bounded on the north by the new branch Road, in Parish of Creich. Dated Nov. 12 and 14, 1912; with Warrant of Registration thereon, on behalf of said Grantee. Presented by D. A. Donald, Writer, Edinburgh.

Lib. 46. 109.

(No. 1) Nov. 21. 1912. 54 10.30-11. Disch. by DAVID SHAW, Agent formerly for the Caledonian

(No. 1) Dec. 26. 1912. **5**8 10 - 10.30. Assig. by WILLIAM GORDON OLIVER, Farmer, formerly Stanstill, Parish of Bower, now of Georgemas, Caithness-To Donald Sutherland, Farmer, Proncy, Dornoch,-of Lease (dated 20th Sept. 1853 and 23rd Sept. 1854, and recorded in this Register 4th Feb. 1884) by George Granville Sutherland Leveson Gower, Duke and Earl of Sutherland, K.G., to Hugh McKenzie,-of 2 Lots of Building ground in Village of HELMSDALE, in Parish of Kildonan,-but in so far only as regards the Lot of ground secondly described in said Lease, viz., Lot of ground measuring 45 Feet in front and 100 Feet backwards, and bounded on the south by SUTHER-LAND STREET. Dated Dec. 21, 1912; with Warrant of Registration thereon, on behalf of said Assignee. Transmitted by Post, and presented by J. M. Houston, Register of Sasines.

Lib. 46. 122.

Edinburgh : Printed by Neill & Company, Limited, for His Majesty's Stationery Office.


Wt. 24/8-1912.-N. & Co., Ltd. Gr. I.

# REGISTER OF SASINES.

## INDEX OF PERSONS.

### SUTHERLAND.

### 1913.




BANNERMAN-Hugh George, 16 Hugh George, Trustee of, 16 John, 14, 38 BELL-John, 53 BEST-John, 26 John, Trustees of, 26 BRITISH LINEN BANK, 18 BRUCE-Katherine Hamilton, or Laurie, 43, 44, 45, 46 Robert Thomas Hamilton, Trustees of, 43, 44, 45, 46 BUCKLÉY-Eveline, or Asher Forsyth, 34

DIXON--Andrew Milne, 3, 4 DORNOCH--Church of Scotland Congregation, 31 School Board of Parish of, 39 DOUGLAS--William, 47 DUNBAR--John, Trustees of, 1, 2 DUNNET--Jemima, or MacAulay, 35, 36 Jemina (see Jemima) Thomas, 36 DUNNETT (see DUNNET)

D

William, Trustee of, 53 FORSYTH— Eveline Asher, or Buckley, 34 FRASER— Elizabeth Anne, 29 George, 15 John, 15



JAPPY— Annie, or Haddock, 12 JOHNSTONE— Montague Joseph Charles Somerset Trustees of, 28 Robert Ross, 30, 51 Victoria Louise, or Stewart, Trustee of, 28

J

John, 44 M°KAY-Donald, 32 Elizabeth Mackay, or Ross, 21 Emma Grant, or Munro, 9, 10 Hector, 41 James, 35, 36 John, 36, 43 Joseph, 41 M°KENZIE— Alexander, 53 Donald, 57 John, 57 M°KINTOSH (see M°INTOSH) MºLEOD-Hugh, 54 John, 12 M°MILLAN— Alexander, 48, 49 MºPHERSON-Alexander, 1, 2

RISK— John, 23, 24 ROSS— Andrew, 1, 2, 47, 48, 52 Elizabeth Mackay, or Mackay, 21 Henrietta Reid, or Munro, 47, 48, 52 Peter Murray, 8 William, 29 ROYAL DORNOCH GOLF CLUB, 51 ·····

.

\_\_\_\_\_

	STAFFORD— George Granville Sutherland Leveson Gower, Marquess of, 19, 21, 30, 31, 40, 56 STEWART— James, Trustees of, 25, 26, 27, 28, 55 John William, 19 Margaret Ethel, or Pearson, Trustees of, 25 Victoria Louise, or Johnstone, Trus-	T TAYLOR— Elizabeth, or Hoyes, 7, 8
	tees of, 28 SUTHERLAND— Donald, 10, 12	Elizabeth, or Hoyes, Trustees of, 7, 8 THOMPSON— Marion Wright, 34
S	Hugh, 11 SUTHERLAND— Cromartie, Duke and Earl of, 9, 11, 20 Cromartie Sutherland Leveson Gower, Duke and Earl of, 19, 21, 22, 25, 26, 27, 28, 30, 31, 40, 49, 55, 56	W
SCOTTISH METROPOLITAN ASSUR- ANCE COMPANY, LIMITED, -SCOTTISH METROPOLITAN LIFE ASSURANCE COMPANY, LIMITED, 17	George Granville Sutherland Leveson Gower, Duke and Earl of, 12, 35, 36, 56 George Granville William Sutherland Leveson Gower, Duke and Earl of, 13, 14	WALLACE— William, 40, 41 WATSON— John, 42

#### Wt. 16/4.—1913—N. & Co., Ltd. Gp. I.

ł

.~

# REGISTER OF SASINES.

## INDEX OF PLACES.

### SUTHERLAND.

### 1913.

ARDENS GRANGE  ${f E}$ A  $\mathbf{C}$ Ardens, 5, 6 East (see under respective final or proper Cairnbawn, Loch, 19 Cairnbawn, Loch, Salmon Fishings on, 19 Caithness Road, Old, 29, 54 Assin-Assint, 19 names) Eddrachilles, 19 Castle Street, 31, 53 Clyne, 23, 24, 37 Clyne Hill Grazings, 23, 24, 37 Clyne Kirkton, 23, 24, 37 Clyne Old Public School, 1, 2 Clyneleish, 24 Clyneleish Distillery, 24 Β Corry, 11 G Back Street, 7 Balloan, 43, 44, 45, 46 Gallowshill, 8 Balnastrone, 5, 6 Glencoul, Loch, 19


Beag, Loch, 19 Beag, Loch, Salmon Fishings in, 19 Bishopfield Road, 20 Bonar Bridge, 57	D
Brora-	
- East, 17, 18, 22, 34	
- Roads and Streets with proper names (see under initial letters)	Deanery, Dornoch, 8 Dornoch— — Roads and Streets with proper names (see under initial letters) — Subjects in or about, 33, 43, 44, 45, 46, 51, 58, 59 Drumbeg, 50 Dubh Lochan, 23 — Water of, 37 Dunrobin Street, 35, 36

. -

Glencoul, Loch, Salmon Fishings in, 19 Golspie— — Roads and Streets with proper names (see under initial letters)

1

- Subjects in or about, 38 Golspie Railway Station, 15 Gower Street, 47, 48, 52 Grange Road, 39



·

Wt. 16/4.—1913.—N. & Co., Ltd. Gp. 1.

•

## REGISTER OF SASINES.

### SUTHERLAND.

### 1913.

(No. 1) Jan. 17. 1913. 10-10.30. Disp. (in virtue of power of sale in Bond, dated 8th, and recorded in this Register 16th May 1906, for £500, by Andrew Ross, Kintradwell, Brora, to Trustees of John Dunbar) by ALEXANDER MACPHERSON residing at Melville House, Boat of Garten-To the Clynelish Distillery Company, Limited, 12 Torphichen Street, Edinburgh,—of 2645 square Yards of ground, with CLYNE OLD PUBLIC SCHOOL, &c. thereon, in Parish of Clyne. Dated Jan. 6, 1913; with Warrant of Registration thereon, on behalf of said Company. Transmitted by Post, and presented by Don. Stewart, Register of Sasines.

#### Lib. 46. 124.

10-10.30.

(No. 2) Jan. 17. 1913. Assig. (in corroboration and fortification of title) by ALEX-ANDER MACPHERSON residing at Melville House, Boat of Garten—To the Clynelish Distillery Company, Limited, 12 Torphichen Street, Edinburgh,—of the Bond specified in the immediately preceding Minute,-and also the subjects in said Minute. Dated Jan. 6, 1913; with Warrant of Registration thereon, on behalf of said Company. Transmitted by Post, and presented by Don. Stewart, Register of Sasines.

Lib. 46. 126.

(No. 3) Jan. 17. 1913. 10-10.30. Disch. by Executors and Trustees of ROBERT KEEN of Rostellan, North Stoke, Oxfordshire (sometime described as of The Hale, Wendover, Buckinghamshire),-disburdening of Bond (dated 27th Jun., and recorded in this Register 11th Jul. 1892) for £600, by Andrew Milne Dixon, Postmaster, Golspie, to said Robert Keen,-subjects and others in Parish of Golspie, as described in said Bond [viz., 983 square Yards of ground, with Buildings thereon, in the MAIN STREET of SPIE VILLAGE, and bounded on the front or north the Village Street, on the south by the Sea Shore and on the west by a Lane or Road, being part of the Earldom and Estate of SUTHERLAND]. Dated Dec. 24 and 27, 1912; with Warrant of Registration thereon, on behalf of said Andrew Milne Dixon. Transmitted by Post, and presented by Don. Stewart, Register of Sasines. Lib. 46, 129.

5 (No. 1) Feb. 12. 1913. 2-3. Disp. by Trustees of the late JOHN REOCH GILCHRIST of Ospisdale, with consent of Alexander Lyon, sometime of Acharoa, New Zealand, afterwards residing at Weirton near Maidstone, Kent, and now at 18 Saint Leonard's Terrace, Chelsea, London-To Jane Georgina Gilchrist or Lyon, wife of said Alexander Lyon,—of (I.) the Town and lands of HOSPISDALE or OSPISDALE, with Mill, Mill lands, &c., and Pendicle called Reaninish, (II.) Town and lands of Ardens, with Mill, Mill lands, &c., in Parish of Creich, and (III.) parts of the lands of Spinningdale, being part of the Estate of Pulrossie, consisting of the following Parcels, viz., (1) the Arable lands of Balnastrone, consisting of 7 Acres 3 roods 21 falls, on the west side of the Burn of Spenziedale, (2) the Arable lands of the Mains of Spenziedale now called Spinningdale, consisting of 15 Acres 32 falls, on the east side of said Burn, (3) Arable lands consisting of 2 Acres 2 roods 29 falls, sometime in the occupation of .... Miller, (4) an additional part of the lands of Spenziedale now called Spinningdale, consisting of 6 Acres 38 falls to the eastward of said Mains, 8 Acres 1 rood 31 falls of Pasture ground, and 7 Acres 26 falls of natural Woods, extending in whole to 47 Acres 2 roods 21 falls, with the Mill of Spenziedale thereon, all contiguous and bounded on the south by the Kyle or Firth of Dornoch, on the north partly by the Road from Dornoch to Bonar by Loch Migdale and on the east partly by the Bay of Spinningdale, with Houses and Minerals, &c., in Parish of Creich, with right to the Water of the Loch of Migdale on the lands and Estate of Skibo, and to the Mill Dam of the Corn Mill and Mill Streams, and privilege of Moss from Mosses in the Estate of Pulrossie and right to the Shores and Fishings thereto corresponding and to Quarry Stones from the lands of Pulrossie, Spenziedale or the Estate, of Skibo,-under burden of Feu-rights (if any). Dated Nov. 6 and 18 and Dec. 26, 1912; with Warrant of Registration thereon, for preservation as well as for publication, on behalf of said Grantee. Presented by G. A. P. Balfour, Writer, Edinburgh.

(No. 4) Jan. 17. 1913. 10 - 10.30. Disp. by ANDREW MILNE DIXON, Postmaster, Golspie-To Florence Grace Mitchell, formerly of Golspie, and presently residing at Homeleigh, Perry Road, Wendover, Bucks,-of the subjects in the immediately preceding Minute. Dated Dec. 30, 1912; with Warrant of Registration thereon, on behalf of said Grantee. Transmitted by Post, and presented by Don. Stewart, Register of Sasines.

Lib. 46. 130.

1

(No. 2) Feb. 12. 1913. 2 - 3. 6 Bond for £2500, and Disp. in security, by JANE GEORGINA GILCHRIST or LYON of Ospisdale, with consent of and by her husband ALEXANDER LYON residing there—To Trustees under Ante-Nupt. Disp. and Assig. in Trust by her, -of the lands and others in the immediately preceding Minute. Dated Feb. 3, 1913; with Warrant of Registration thereon, on behalf of said Grantees. Presented by G.A. P. Balfour, Writer, Edinburgh.

Lib. 46. 145.

(No. 1) Feb. 14. 1913. 10.30-11. Not. Instrument, Trustees of the deceased ELIZABETH HOYES or TAYLOR of Saint Michael's, Dornoch, widow,of (I.) 1068 square Yards of ground, bounded on the south west or front by the MAIN STREET of DORNOCH, on the north east by the BACK STREET, on the south east by a Street and on the north west by another Street, and (II.) 7265 square Yards of ground, bounded on the north east by said Main Street and on the south west by a Road, being part of the Earldom and Estate of SUTHERLAND, in Parish of Dornoch,—under declaration that said whole subjects should be designed and known in future by the general name of THE DEANERY, Dornoch;—on Extract Gen. Trust Disp. and Settl., dated 7th May, and, with Codicil thereto, registered in Books of Council and Session 20th Nov. 1912, by said Elizabeth Hoyes or Taylor; and another Writ; with Warrant of Registration thereon, on behalf of said Trustees. Transmitted by Post, and presented by Don. Stewart, Register of Sasines.

Lib. 46. 149,

8 (No. 2) Feb. 14. 1913. 10.30-11. Not. Instrument, Trustees of the deceased ELIZABETH HOYES or TAYLOR of Saint Michael's, Dornoch, widow,-of Bond (dated 16th, and recorded in this Register 20th Dec. 1904) for £350, by Peter Murray Ross, Merchant, 9 Bread Street, London, E.C.,-over 4980 square Yards of ground, at GALLOWSHILL, DORNOCH, bounded on the north by the new Road to Bishopfield from Dornoch to Little Ferry Public Road, being part of the Earldom and Estate of SUTHER-LAND, in Parish of Dornoch;-on Extract Gen. Trust Disp. and Settl., dated 7th May, and, with Codicil thereto, registered in Books of Council and Session 20th Nov. 1912, by said Elizabeth Hoyes or Taylor; with Warrant of Registration thereon, on behalf of said Trustees. Transmitted by Post, and presented by Don. Stewart, Register of Sasines.

#### Lib. 46. 152.

9 (No. 1) Feb. 17. 1913. 10—10.30. Feu Ch. by CROMARTIE, DUKE AND EARL OF SUTHER-LAND, K.G.—To Emma Grant Mackay or Munro, wife of Alexander Munro, Plumber, Lairg,—of 900 square Yards of ground at LAIRG, bounded on the west by the Public Road from Lairg Railway Station to Lairg Village, being part of the Entailed Earldom and Estate of SUTHERLAND and the Country of REAY, in Parish of Lairg,—reserving Minerals. Dated Dec. 4, 1912; with Warrant of Registration thereon, on behalf of said Grantee. Transmitted by Post, and presented by Don. Stewart, Register of Sasines.

Lib. 46. 155.

10 (No. 1) Mar. 13. 1913. 10-10.30. Bond for £150 by ALEXANDER MUNRO, Plumber, Lairg, and Disp. in security by his wife EMMA GRANT MACKAY or MUNRO, with consent of and by him—To Donald Sutherland, Farmer, Proncy, Dornoch,— of the subjects in the immediately preceding Minute, with Buildings thereon. Dated and ratified Mar. 10, 1913; with Warrant of Registration thereon, on behalf of said Grantee. Transmitted by Post, and presented by Don. Stewart, Register of Sasines.

Lib. 46. 160.

11 (No. 1) Mar. 26. 1913. 10-10.30. Feu Ch. by CROMARTIE, DUKE AND EARL OF SUTHER-LAND, K.G.—To Hugh Sutherland, Merchant, Pittentrail, Rogart,—of 584 square Yards of ground at PITTENTRAIL, ROGART, bounded on the north by the Public Road from Pittentrail to Dalreavoch and on the south by the top of the Bank of Pittentrail Burn, forming part of the Farm of CORRY, part of the Entailed Earldom and Estate of SUTHERLAND and Country of REAY, in Parish of Rogart, —reserving Minerals. Dated Dec. 4, 1912; with Warrant of Registration thereon, on behalf of said Grantee. Transsaid Donald Sutherland. Transmitted by Post, and presented by Don. Stewart, Register of Sasines. Lib. 46. 169.

(No. 3) Mar. 26. 1913. 1310.30-11. Not. Instrument, ELIZABETH GIBSON residing at Northfield, Dornoch,-of Lease (dated 12th and 14th May 1863, and recorded in this Register 4th May 1874) by George Granville William Sutherland Leveson Gower, Duke and Earl of Sutherland, to Alexander Murray,-of Lot of Building ground, measuring 22 Feet in front and 110 Feet backwards, to the north of the MAIN STREET of GOLSPIE, forming part of the Entailed Estate and Earldom of SUTHERLAND, in Parish of Golspie; - on Extract Last Will and Testament (containing a Gen. Convey.), dated 27th Sept. 1902, and registered in Books of Council and Session 27th Feb. 1913, of Hugh Gibson, Carter, West End, Golspie; and other Writs; with Warrant of Registration thereon, on behalf of said Elizabeth Gibson. Transmitted by Post, and presented by Don. Stewart, Register of Sasines.

Lib. 46. 171.

14 (No. 4) Mar. 26. 1913. 10.30—11. Assig. by ELIZABETH GIBSON residing at Northfield, Dornoch—To John Bannerman, retired Contractor, Golspie, —of the Lease in the immediately preceding Minute. Dated Mar. 21, 1913; with Warrant of Registration thereon, on behalf of said Assignee. Transmitted by Post, and presented by Don. Stewart, Register of Sasines. Lib. 46. 173.

15 (No. 1) Mar. 27. 1913. 10-10.30. Disp. by GEORGE FRASER, Builder, sometime of Backies, Golspie, and now residing at the Elms, Golspie—To John Fraser, Chemist, residing at 12 Havelock Street, Dowanhill, Glasgow,—of 2616 square Yards of ground, with Buildings thereon, near GOLSPIE RAILWAY STATION, bounded on the south by the Public Road from Golspie to the Little Ferry, being part of the Earldom and Estate of SUTHER-LAND and Country of REAY, in Parish of Golspie. Dated Feb. 24 and Mar. 10, 1913; with Warrant of Registration thereon, on behalf of said Grantee. Transmitted by Post, and presented by Don. Stewart, Register of Sasines.

Lib. 46. 174.

16 (No. 1) Apr. 5. 1913. 10-10.30. Disp. by the NORTH OF SCOTLAND AND TOWN AND COUNTY BANK, LIMITED, with consent of and by (1) HUGH GEORGE BANNERMAN, Draper, Golspie, and (2) Trustee for behoof of his Creditors—To James Hynd, Solicitor, residing in Golspie,—of 4250 square Feet of ground, with Buildings thereon, bounded on the north by the MAIN STREET of GOLSPIE, and on the south by a Road or Footpath along the top of the Sea Beach, being part of the Earldom and Estate of SUTHERLAND, in Parish of Golspie. Dated Mar. 25 and 28 and Apr. 3, 1913; with Warrant of Registration thereon, on behalf of said Grantee. Transmitted by Post, and presented by Don. Stewart, Register of Sasines. Lib. 46. 177.

17 (No. 1) Apr. 25. 1913. 12-1. Disch. by the SCOTTISH METROPOLITAN ASSURANCE COMPANY, LIMITED (formerly the SCOTTISH METRO- in D or W

 $D_{i}$ 

D

80

1

G  $\mathbf{St}$ laı dosa utthlaı an  $\mathbf{A}$ s bo Isl Lo ot  $^{\mathrm{th}}$ Is. of we th an thlaı co m Lo Be Lo by Bł wi fr€ pa bo  $\mathbf{St}$ 

th

St

ES

in

M

Ac

an 19 sai

St

Fe

LA lan on no be LA res Re by

> **Fe** G(

> > an

G(

Du an

Ya

R

La

 $\mathbf{Es}$ 

Pa

M

be

by

Fe

mitted by Post, and presented by Don. Stewart, Register of Sasines. Lib. 46. 163.

(No. 2) Mar. 26. 1913. 1210-10.30. Bond for £100, and Assig. in security, by ANNIE JAPPY or HADDOCK, widow, residing sometime in Strathnaver Street, Helinsdale, and now at 386 Central Avenue, London, Ontario. Canada—To Donald Sutherland, Farmer, Proncy, Dornoch, of Lease (dated 11th and 22nd Sept. 1848, and recorded in General Register of Sasines 8th Nov. 1860) by the deceased George Granville Sutherland Leveson Gower, Duke and Earl of Sutherland, to John Macleod,-of 2 Lots of Building ground, measuring 90 Feet in front and 118 Feet backwards, with Buildings thereon, bounded on the north or front side by STRATHNAVER STREET and on the east by STAFFORD STREET, HELMSDALE, in Parish of Kildonan. Dated Feb. 15, 1913; with Warrant of Registration thereon, on behalf of COMPANY, LIMITED (formerly the SCOTTISH METRO-POLITAN LIFE ASSURANCE COMPANY, LIMITED), Edinburgh,—disburdening of Bond (dated 10th, and recorded in this Register 24th May 1902) for £450, by Grant Murray, Joiner and Builder, residing at Brora,—2921 square Yards of ground, at EAST BRORA, BRORA, bounded on the south by the Accommodation Road to the Brora Golf Links and on the west by a Road 15 Feet wide, being part of the Earldom and Estate of SUTHERLAND, in Parish of Clyne. Dated Apr. 16, 1913; with Warraut of Registration thereon, on behalf of said Grant Murray. Presented by Geo. A. Burgess, Writer, Edinburgh.

Lib. 46, 181.

18 (No. 2) Apr. 25. 1913. 12—1. Bond of Corrob. for a Cash Credit of £200 and Bond for an additional Cash Credit of £400 (amounting together to £600), and Disp. in security, by GRANT MURRAY, Joiner and Builder, Brora—To the British Linen Bank,—of the subjects in the immediately preceding Minute, with Buildings thereon. Dated Apr. 8, 1913; with Warrant of Registration thereon, on behalf of said Bank. Presented by Geo. A. Burgess, Writer, Edinburgh.

Lib. 46, 183,

19 (No. 1) Apr. 30. 1913. 10-10.30. Disp. by CROMARTIE SUTHERLAND LEVESON GOWER, DUKE AND EARL OF SUTHERLAND, K.G., and his eldest son GEORGE GRANVILLE SUTHERLAND LEVESON GOWER, MARQUESS OF STAFFORD-To John William Stewart, Railway Contractor, Vancouver,-of the following lands and others, as well the dominium directum as the dominium utile or as regards parts which have been feued by said Duke and Earl or his Authors of which the dominium utile does not belong to him, both the over-Superiority and the immediate or mid-Superiority thereof, viz., parts of the lands and Barony or reputed Barony of ASSINT or ASSIN, and parts of the lands of EDDRACHILLES, in Parishes of Assynt and Eddrachilles, with the Islands along the Sea boundaries properly belonging to the Mainland disponed (the Islands in Loch Cairnbawn otherwise Loch-a-chairn-bhain, Loch Glen Coul and Loch Beag included in said lands and others disponed being those to the south of the media fila of these Lochs, the Island Eilean-a-chumhainn in Loch Beag, the Islands Meall-Mohr and Meall Beag to the west of the lands of Eddrachilles, and the Islands of Soyea and A'chleit to the west of Lochinver not being included), with the Foreshore of the lands disponed so far as said Granters have right thereto. and the Salmon Fishings in the Rivers and Waters within the boundaries of said lands, and in the Sea ex adverso of said lands (the Salmon Fishings in the Sea in Loch Inver being confined to part of said Loch by a line from the centre of the mouth of the River Inver down the medium filum of said Loch to the open Sea, the Salmon Fishings in the Sea in Loch Beag and Loch Glencoul and Loch Cairnbawn otherwise Loch-a-chairn Bhain being confined to parts of these Lochs by a line from the centre of the mouth of Amhainn-an-Loch Bhig down the media fila of these Lochs to the open Sea), and with joint right to the Salmon and other Fishings in the fresh Water Lochs, Rivers and Streams which form or are part of said boundaries (under declaration that where said boundaries are or touch any fresh Water Loch, River or Stream, the boundary shall include the solum ex adverso of the boundary to the medium filum of such Loch, River or Stream), being parts of the Entailed EARLDOM AND ESTATE OF SUTHERLAND AND COUNTRY OF REAY, in Parishes of Assynt and Eddrachilles, with Teinds and Mines of Gold, Silver and Lead (under exception of (1) 1 Acre for a Pier or Boatslip at Culkein, and (2) Feu-rights, and under reservations and declarations). Dated Apr. 25, 1913; with Warrant of Registration thereon, on behalf of said Grantee. Transmitted by Post, and presented by Don. Stewart, Register of Sasines. Lib. 46. 189.

20 (No. 1) May 10. 1913. 10-10.30. Feu Ch. by CROMARTIE, DUKE AND EARL OF SUTHER-LAND, K.G.-To John McCrone, Sheriff Clerk of Sutherland, Dornoch,—of 3235 square Yards of ground, bounded on the west by STATION ROAD, DORNOCH, and on the north and north west partly by BISHOPFIELD ROAD, being part of the Entailed Earldom and Estate of SUTHER-LAND and Country of REAY, in Parish of Dornoch,— reserving Minerals. Dated Apr. 29, 1913; with Warrant of Registration thereon, on behalf of said Grantee. Transmitted by Post, and presented by Don. Stewart, Register of Sasines.

Lib. 47. 3.

10-10.30

LEVESON GOWER, DUKE AND EARL OF SUTHERLAND. K.G.-To Charles Henry Akroyd, 1 Hans Mansions, London, -of 6624 square Yards of ground at EAST BRORA, bounded on the south west by ground now belonging to said Grantee, being part of the Entailed Earldom and Estate of SUTHER-LAND and the Country of REAY, in Parish of Clyne, with access to said subjects on the north west by a Service Road, -reserving Minerals. Dated May 6, 1913; with Warrant of Registration thereon, on behalf of said Grantee. Transmitted by Post, and presented by Don. Stewart, Register of Sasines.

Lib. 47, 16.

23 (No. 1) May 15. 1913. 11-12. Disp. by Trustees for THE ENGLISH AND SCOTTISH LAW LIFE ASSURANCE ASSOCIATION, with consent of and by JOHN RISK of Bankier Distillery, Bonnybridge, remaining Partner of the Firm of AINSLIE & COMPANY, Distillers, Leith, and Clynelish, Brora, and JAMES AINSLIE and THOMAS AINSLIE, both of No. 201 Leith Walk, Leith, formerly, along with said John Risk, Trustees for said Firm, and another-To Clynelish Distillery Company, Limited, 12 Torphichen Street, Edinburgh,---of said Granters' right to the Water of DUBH LOCHAN, on the lands known as the CLYNE HILL GRAZINGS, being part of the lands of CLYNE and others, in Parish of Clyne, with right to raise or otherwise deal with the Banks of said Loch, and right of access for these purposes, also with an heritable and irredeemable servitude right and tolerance over the lands lying between said Dubh Lochan and the north boundary of the lands of Clyne Kirkton to the west of the Manse of Clyne. Dated Mar. 14 and Apr. 11, 16, 24 and 28, 1913; with Warrant of Registration thereon, on behalf of said Clynelish Distillery Company, Limited. Presented by John McLeod, Writer, Edinburgh.

Lib. 47. 23.

(No. 2) May 15. 1913. 2411 - 12.Disp. by JOHN RISK of Bankier Distillery, Bonnybridge, residing at Carlton, Stirling, remaining Partner of and Trustee for the Firm of AINSLIE & COMPANY, Distillers, Clynelish, Brora, and Partners thereof, with consent of and by JAMES AINSLIE and THOMAS AINSLIE, both of No. 201 Leith Walk, Leith, formerly, along with said John Risk, Partners of and Trustees for said Firm, and another-To Clynelish Distillery Company, Limited, 12 Torphichen Street, Edinburgh,—of parts of the lands of CLYNE and others, embracing the CLYNELEISH DISTILLERY, the Farm and lands of CLYNELEISH, and the Farm and lands of CLYNE KIRKTON (under exception of the Clyne Manse, Garden, Offices and Premises, and the Clyne Church and Churchyard and the Old Belfry adjoining thereto and the servitudes, rights, &c. attached to said Clyne Manse, Garden, Offices and Premises and the Clyne Church, Churchyard, Belfry and Glebe adjoining same), with the servitude or right attached to the Farm of Clyne Kirkton, of Grazing 40 Sheep on the Hill or Common Grazing known as "The Clyne Hill Grazings," with said Clyneleish Distillery and Premises and the Farm and other Buildings on said lands, and servitude or right to Peats from said Hill ground known as "The Clyne Hill Grazings," and access for removing or carting same, all in Parish of Clyne, with Teinds, which lands, Teinds and others are parts of the EARLDOM and ESTATE of SUTHER-LAND. Dated Mar. 14 and Apr. 11 and 16, 1913; with Warrant of Registration thereon, on behalf of said Clynelish Distillery Company, Limited. Presented by John McLeod, Writer, Edinburgh.

Lib. 47. 28.

(No. 1) May 12. 1913.  $\mathbf{21}$ Feu Ch. by CRÒMARTIE SUTHERLAND LEVESON GOWER, DUKE AND EARL OF SUTHERLAND, K.G. and GEORGE GRANVILLE SUTHERLAND LEVESON GOWER, MARQUESS OF STAFFORD, eldest son of said Duke-To Elizabeth Mackay Ross or Mackay, wife of Alexander Mackay, Pittentrail Inn, Rogart,-of 3534 square Yards of ground, with Buildings thereon, at PITTENTRAIL, ROGART, bounded on the west by the Public Road from Lairg to Golspie, being part of the Entailed Earldom and Estate of SUTHERLAND and the Country of REAY, in Parish of Rogart,-reserving Minerals. Dated Apr. 29 and May 6, 1913; with Warrant of Registration thereon, on behalf of said Grantee. Transmitted by Post, and presented by Don. Stewart, Register of Sasines. Lib. 47. 9.

(No. 2) May 12. 1913. 10-10.30. 22Feu Ch. by Attorney for CROMARTIE SUTHERLAND

25(No. 3) May 15. 1913. 3--4. Disch. by Mar. Con. Trustees of ROBERT BARCLAY PEARSON, sometime Advocate, Edinburgh, and now of 6 Austin Friars, London, E.C., and MARGARET ETHEL STEWART now PEARSON,—disburdening of Bond (dated 27th Oct., and recorded in this Register 12th Nov. 1897) for £8000, by Cromartie Sutherland Leveson Gower, Duke and Earl of Sutherland, K.G., to Trustees of James Stewart,-the EARLDOM and ESTATE of SUTHERLAND, in Counties of Sutherland and Ross and Cromarty, as described in Disp. and Deed of Entail by George Granville William Sutherland Leveson Gower, Duke and Earl of Sutherland, K.G., recorded in this Register (Counties of Sutherland and Ross) 5th Nov. 1878, and in which said lands and others are declared to be designed and known by said name of the Earldom and Estate of Sutherland (under exceptions). Dated May 3, 1913; with Warrant of Registration thereon, on behalf of said Cromartie Sutherland Leveson Gower, Duke and Earl of Sutherland. Presented by Peter Fulton, Writer, Edinburgh. (See Ross AND CROMARTY.) Lib. 47. 36.

26 (No. 4) May 15. 1913. 3-4. Disch. by Trustees of the deceased JOHN BEST, Contractor, who resided at Warriston House, Edinburgh,—disburdening of (I), to the extent of £10,000, Bond (dated 1st, and recorded in this Register 16th May 1896) for £18,000, to Trustees of James Stewart, and (II), to the extent of £8000, Bond (dated 6th, and recorded in this Register 11th Nov. 1902) for £16,000, to said John Best, both by Cromartie Sutherland Leveson Gower, Duke and Earl of Sutherland, K.G.,—the lands and others in the immediately preceding Minute. Dated May 5, 6, 7 and 8, 1913; with Warrant of Registration thereon, on behalf of said Duke and Earl of Sutherland. Presented by Peter Fulton, Writer, Edinburgh. (See Ross AND CROMARTY.)

Lib. 47. 42.

27 (No. 5) May 15. 1913. 3-4. Disch. by Trustees of the deceased JAMES STEWART, Iron Tube Manufacturer, Glasgow, with consent of an assumed Trustee,—disburdening of (I.), to the extent of £8000, Bond (dated 1st, and recorded in this Register 16th May 1896) for £18,000, and (II.) to the extent of £2500, Bond (dated 13th, and recorded in this Register 18th Feb. 1895) for £25,000, both by Cromartie Sutherland Leveson Gower, Duke and Earl of Sutherland, K.G.,—the lands and others in the two immediately preceding Minutes. Dated May 3 and 10, 1913; with Warrant of Registration thereon, on behalf of said Duke and Earl of Sutherland. Presented by Peter Fulton, Writer, Edinburgh. (See ROSS AND CROMARTY.)

Lib. 47. 50.

28 (No. 6) May 15. 1913. 3-4. Disch. by Mar. Con. Trustees of MONTAGUE JOSEPH CHARLES SOMERSET JOHNSTONE, Lieut., Royal Scots Greys, stationed at Piershill Barracks, Edinburgh, and VICTORIA LOUISE STEWART now JOHNSTONE,—disburdening of (I.) Bond (dated 14th, and recorded in this Register 17th May 1897) for £8000, and (II.), to the extent of £2500, Bond (dated 13th, and recorded in this Register 18th Feb. 1895) for £25,000, both by Cromartie Sutherland Leveson Gower, Duke and Earl of Sutherland, K.G., to Trustees of James Stewart,—the lands and others in the three immediately preceding Minutes. Dated May 3, 1913; with Warrant of Registration thereon, on behalf of said Duke and Earl of Sutherland. Presented by Peter Fulton, Writer, Edinburgh. (See ROSS AND CROMARTY.)

Lib. 47. 56.

29 (No. 1) May 17. 1913. 10-10.30. Disp. by WILLIAM ROSS, Baker, Tain-To Elizabeth Anne Fraser, daughter of and residing with John Fraser, Chemist and Postmaster, Helmsdale,-of 1517 square Yards of ground, bounded on the south by STRATHNAVER STREET, on the north by the OLD CAITHNESS ROAD and on the west by LILLESHALL STREET, HELMSDALE, being part of the Earldom and Estate of SUTHERLAND, in Parish of Kildonan. Dated May 6, 1913; with Warrant of Registration thereon, on behalf of said Grantee. Transmitted by Post, and presented by Don. Stewart, Register of Sasines.

Lib. 47. 63.

30 (No. 2) May 17. 1913. 10-10.30. Feu Ch. by CROMARTIE SUTHERLAND LEVESON GOWER, DUKE AND EARL OF SUTHERLAND, and his eldest son GEORGE GRANVILLE SUTHERLAND LEVESON GOWER, MARQUESS OF STAFFORD-70 Robert Ross Johnstone, Chemist, Dornoch,-of 3035 square Yards of ground, with Buildings thereon, bounded on the west by STATION ROAD and on the south east and south by the SCHOOL BRAE, DORNOCH, being part of the Entailed EARLDOM AND ESTATE OF SUTHERLAND AND THE COUNTRY OF REAY, in Parish of Dornoch,-reserving Minerals. Dated Apr. 29 and May 6, 1913; with Warrant of Registration thereon, on behalf of said Grantee. Transmitted by Post, and presented by Don. Stewart, Register of Sasines. Lib. 47. 65. STREET, DORNOCH, bounded on the north and west by Streets and on the south by a triangular Piece of ground between same and Castle Street, being part of the Earldom and Estate of SUTHERLAND and the Country of REAY, in Parish of Dornoch,—under declaration that the extent of said Lot of ground (the immediate Superiority of which is thereby disponed) is 342 square Yards and not 642 square Yards, the extent mentioned in error in Feu Ch. by said Duke to Angus Mackay, recorded in this Register 12th Oct, 1905; and under burden of Feu-rights. Dated May 10 and 16, 1913; with Warrant of Registration thereon, on behalf of said Trustees. Transmitted by Post, and presented by Don. Stewart, Register of Sasines.

Lib, 47. 71.

32 (No. 1) May 23. 1913. 10-10.30. Disp. by DONALD MACKAY, Farmer, Ferry, Lairg—To Jane Gunn or Mackintosh, wife of William Mackintosh, Muie, Rogart,—of 1105 square Yards of ground, with Buildings thereon, in LAIRG VILLAGE, bounded on the south west or front by the Public Road, being part of the Earldom and Estate of SUTHERLAND, in Parish of Lairg. Dated May 17, 1913; with Warrant of Registration thereon, on behalf of said Grantee. Transmitted by Post, and presented by Don. Stewart, Register of Sasines.

Lib. 47. 75.

33 (No. 1) May 24. 1913. 10.30—11. Bond for £450, and Disp. in security, by MARGARET MURRAY or McCULLOCH, widow, residing at Cromartie Villa, Dornoch (sometime designed as of Blairbeg, Culduthel Road, Inverness)—To James Duff McCulloch, Principal of Free Church College, and residing in Glasgow,—of 1834 square Yards of ground, with Dwelling House, &c. thereon, at DORNOCH, bounded on the south by the Public Road from Dornoch to Evelix, being part of the Earldom and Estate of SUTHERLAND, in Parish of Dornoch. Dated May 19, 1913; with Warrant of Registration thereon, on behalf of said Grantee. Transmitted by Post, and presented by Don. Stewart, Register of Sasines. Lib. 47. 78.

34 (No. 1) May 29. 1913. 10.30—11. Bond for £400 (besides £1 yearly for Premium of Insurance), and Disp. in security, by EVELINE BUCKLEY or ASHER FORSYTH, widow, residing at Carrol, Brora—To Marion Wright Thompson residing at 4 La Belle Place, Glasgow, West,—of 1 Acre of ground, with Buildings thereon, in EAST BRORA, bounded on the east by a Road and on the north by an accommodation Road, being part of the Earldom and Estate of SUTHERLAND and the Country of REAY, in Parish of Clyne,—declaring that said £400, with the further sum of £500 borrowed and secured by said Granter conform to Bond to Lewis Grant, Lettoch, Kirkcaldy, shall be ranked pari passu on said subjects. Dated Apr. 30, 1913; with two Warrants of Registration thereon, on behalf of said Grantee. Transmitted by Post, and presented by Don. Stewart, Register of Sasines.

Lib. 47. 80.

35 (No. 1) Jun. 4. 1913. 10.30—11. Disch. by GEORGE RAINY KENNEDY, Links House, Dornoch,—disburdening of Bond (dated 7th, and recorded in this Register 11th Nov. 1895) for £60, by Jemina MacAulay or Dunnett, wife of Thomas Dunnett or Dunnet, Mill of Mey, Scarfskerry (sometime designed Jemina MacAulay, Domestic Servant at Kilmote, Parish of Loth), to Alexander Angus,— Lease (dated 20th Sept. and 14th Nov. 1853, and recorded in this Register 13th Sept. 1895) by George Granville Suther1918

37

Bond of COMP others, for The ---of sa LOCH GRAZ in Par with t purposright a Lochar to the 30, 191 of said

Edinbu

38 Disp. COUN Lackha on whi bounde south and Es Jun. 10 of said Stewan

39 Disp. DORN square ROAL Public formin of Don Regist by Pos

40 Feu I GOW his el LEVE Willia Pieces (I.) 4 HÓTH erecte  $\operatorname{Road}$ the no Lairg which or no Tongu throug Earldo in Pa 1913; said G Stewa

31 (No. 1) May 22. 1913. 10.30-11. Disp. by CROMARTIE SUTHERLAND LEVESON GOWER, DUKE AND EARL OF SUTHERLAND, K.G., and his eldest son GEORGE GRANVILLE SUTHERLAND LEVESON GOWER, MARQUESS OF STAFFORD—To Trustees for the Congregation of the Parish of Dornoch belonging and adhering to the Church of Scotland,—of a Lot of ground in CASTLE this Register 13th Sept. 1895) by George Granville Sutherland Leveson Gower, Duke and Earl of Sutherland [to James Mackay],—of 2 Lots of Building ground, in Village of HELMSDALE [being part of the Estate and Earldom of SUTHERLAND], in Parish of Kildonan [see Minute No. 46, 13th Sept. 1895]. Dated May 24, 1913; with Warrant of Registration thereon, on behalf of said Jemina MacAulay or Dunnett. Transmitted by Post, and presented by Don. Stewart, Register of Sasines.

Lib. 47. 83.

36 (No. 2) Jun. 4. 1913. 10.30—11. Assig. by JEMINA (subscribing JEMIMA) MACAULAY or DUNNETT or DUNNET, with consent of and by her husband THOMAS DUNNETT or DUNNET, Mill of Mey, Scarfskerry —To John Mackay jun., Fisherman, Helmsdale,—of the Lease specified in the immediately preceding Minute. Dated May 23, 1913; with Warrant of Registration thereon, on behalf of said Assignee. Transmitted by Post, and presented by Don. Stewart, Register of Sasines.

Lib. 47. 84.

41 Disp. Josep Sydne descri Regis 1913 theree and p

42 Assig ness-Comp (date for £.

(No. 1) Jun. 5. 1913. 37 3-4.Bond of Corrob. for £15,000 by CLYNELISH DISTILLERY COMPANY, LIMITED, 12 Torphichen Street, Edinburgh, and others, and Disp. in security by said Company-To Trustees for The English and Scottish Law Life Assurance Association, -of said Distillery Company's right to the WATER of DUBH LOCHAN, on the lands known as the "CLYNE HILL GRAZINGS," being part of the lands of CLYNE and others, in Parish of Clyne, with right to raise or otherwise deal with the banks of said Loch, and right of access for these purposes, also with a heritable and irredeemable servitude, right and tolerance over the lands lying between said Dubh Lochan and the north boundary of the lands of Clynekirkton to the west of the Manse of Clyne. Dated May 1, 9 and 30, 1913; with Warrant of Registration thereon, on behalf of said Grantees. Presented by G. Readman jun., Writer, Edinburgh. Lib. 47. 86.

38 (No. 1) Jun. 14. 1913. 10-10.30. Disp. by THE NORTH OF SCOTLAND AND TOWN AND COUNTY BANK, LIMITED—To John Bannerman, Gardener, Lackham, Lacock, Wilts,—of 800 square Yards of ground, on which Buildings have been erected, in Village of GOLSPIE, bounded on the north west by the Village Street and on the south east by high water mark, being part of the Earldom and Estate of SUTHERLAND, in Parish of Golspie. Dated Jun. 10, 1913; with Warrant of Registration thereon, on behalf of said Grantee. Transmitted by Post, and presented by Don. Stewart, Register of Sasines. Lib. 47. 92.

39 (No. 1) Jun. 16. 1913. 10—10.30. Disp. by THE SCHOOL BOARD OF THE PARISH OF DORNOCH—To Andrew Innes, Painter, Dornoch,—of 982<sup>+</sup> square Yards of ground, bounded on the south by GRANGE ROAD, DORNOCH, on the west partly by a Passage and the Public Road, and on the north and east by a Public Footpath, forming part of Piece of ground [1005 square Yards], in Parish of Dornoch. Dated Jun. 9 and 11, 1913; with Warrant of Registration thereon, on behalf of said Grantee. Transmitted by Post, and presented by Don. Stewart, Register of Sasines.

Lib. 47. 93.

10-10.30. (No. 1) Jun. 30. 1913. 40 Feu Disp. by CROMARTIE SUTHERLAND LEVESON GOWER, DUKE AND EARL OF SUTHERLAND, K.G., and his eldest son GEORGE GRANVILLE SUTHERLAND LEVESON GOWER, MARQUESS OF STAFFORD-To William Wallace, Hotel Keeper, Lairg,-of the following Pieces of ground, with Buildings thereon, at LAIRG, viz., (I.) 4 Acres 1 rood on which the SUTHERLAND ARMS HOTEL, and other Buildings connected therewith, are erected, bounded on the west or north west by the Public Road from Lairg Railway Station to Lairg Village and on the north or north east partly by the Public Road through Lairg Village to Golspie, and (11.) 1317 square Yards on which a Garage and others are erected, bounded on the west or north west by the Public Road from Lairg Village to Tongue and on the south or south west by the Public Road through Lairg Village to Golspie, being parts of the Entailed Earldom and Estate of SUTHERLAND and Country of REAY, in Parish of Lairg,-reserving Minerals. Dated Jun. 14, 1913; with Warrant of Registration thereon, on behalf of said Grantee. Transmitted by Post, and presented by Don. Stewart, Register of Sasines. Lib. 47. 97.

Lairg,—and also 500 square Yards of ground, with Buildings thereon, in Village of LAIRG, bounded on the north by the Public Road from Lairg to Rogart, and on the east partly by an occupation Road to Builnatobernich, being part of the Earldom and Estate of SUTHERLAND, in Parish of Lairg. Dated Jul. 11, 1913; with Warrant of Registration thereon, on behalf of said Company. Transmitted by Post, and presented by Robt. Milne, Register of Sasines. Lib. 47. 106.

(No. 1) Aug. 11, 1913. 11 - 12Disp. by Trustees of the deceased ROBERT THOMAS HAMILTON BRUCE, Merchant, Glasgow, who resided formerly at No. 2 Lennox Street, Edinburgh, and latterly at Grange, Dornoch, with consent of (1) an assumed Trustee, and (2) Katherine Laurie or Hamilton Bruce residing formerly at Grange, Dornoch, now at Grangehill, Walkerburn, Peeblesshire, widow of said Robert Thomas Hamilton Bruce-To John Mackay, Postman, Dornoch,-of the following Piece of ground and Footpath together measuring 892 square Yards, viz., Piece of ground, bounded on the north by a Strip of ground 4 Feet wide forming a Footpath running due west from the Dornoch Burn, on the east by said Burn and on the west by ground feued to said Grantee, forming part of the Estate of BALLOAN, with said Foothpath which forms an access to the Station Road across said Burn, in Burgh and Parish of DORNOCH. Dated Jul. 25 and 28, 1913; with Warrant of Registration thereon, on behalf of said Grantee. Presented by R. J. Heath, Writer, Edinburgh. Lib. 47. 108.

(No. 1) Aug. 15. 1913. 10-10.30. Disp. by Trustees of the deceased ROBERT THOMAS HAMILTON BRUCE, Merchant, Glasgow, who resided sometime at 2 Lennox Street, Edinburgh, and afterwards at Grange, Dornoch, with consent of (1) an assumed Trustee, and (2) Katherine Laurie or Hamilton Bruce residing sometime at Grange aforesaid, and now at Grangehill, Peeblesshire, widow of said Robert Thomas Hamilton Bruce-To John Melntosh, Farmer, Embo, Dornoch,-of 33, 68 Acres of the lands of BALLOAN, coloured blue on relative Plan, the boundary thereof commencing at a point in the centre of the DORNOCH BURN, marked B on said Plan, in Burgh and Parish of DORNOCH, with Teinds. Dated Jul. 24, 25 and 28, 1913; with Warrant of Registration thereon, on behalf of said Grantee. Transmitted by Post, and presented by Don. Stewart, Register of Sasines. Lib. 47. 110.

(No. 2) Aug. 15. 1913. 2-3.45 Feu Ch. by Trustees of the deceased ROBERT THOMAS HAMILTON BRUCE, Merchant, Glasgow, who formerly resided at 2 Lennox Street, Edinburgh, and latterly at Grange, Dornoch, with consent of an assumed Trustee, and by KATHERINE LAURIE or HAMILTON BRUCE residing formerly at Grange aforesaid, now at Grangehill, Walkerburn, Peeblesshire, widow of said Robert Thomas Hamilton Bruce-To George Calder, Carpenter, Clashmore, Dornoch,of 1222 square Yards of ground, bounded on the north and east by the DORNOCH BURN and on the south by a Private Footpath, being part of the Estate of BALLOAN, in Burgh and Parish of DORNOCH, with right of access from the Station Road by a Bridge across said Burn,-reserving Minerals. Dated Jul. 25 and 28, 1913; with Warrant of Registration thereon, on behalf of said Grantee. Presented by R. J. Heath, Writer, Edinburgh. Lib. 47. 118.

41 (No. 1) Jul. 5. 1913. 10-10.30. Disp. by WILLIAM WALLACE, Hotelkeeper, Lairg-To Joseph Mackay, Glebe End, Nairn, and Hector Mackay, Sydney House, Lairg,-of the subjects and others at LAIRG, described in Feu Disp. to said Granter, recorded in this Register 30th Jun. 1913 [see Minute No. 40, 30th Jun. 1913]. Dated Jun. 26, 1913; with Warrant of Registration thereon, on behalf of said Grantees. Transmitted by Post, and presented by Don. Stewart, Register of Sasines.

Lib. 47. 105.

 $\mathbf{2}$ 

42 (No. 1) Jul. 28. 1913. 10-10.30. Assig. by JOHN MUNRO MIDDLETON, Solicitor, Inverness-To The North of Scotland Heritable Investment Company, Limited, 15 Lombard Street, Inverness, of Bond (dated 9th, and recorded in this Register 15th Mar. 1909) for £50, by John Watson, retired Merchant and Postmaster,

(No. 1) Aug. 25. 1913. 10-10.30. 46Disp. by Trustees of the deceased ROBERT THOMAS HAMILTON BRUCE, Merchant, Glasgow, who resided sometime at 2 Lennox Street, Edinburgh, afterwards at Grange, Dornoch, with consent of (1) an assumed Trustee, and (2) Katherine Laurie or Hamilton Bruce residing sometime at Grange, Dornoch, now at Grangehill, Peeblesshire, widow of said Robert Thomas Hamilton Bruce-To John Murray residing at Balloan, Dornoch,-of 33 Acres 2 roods 9 square poles  $3\frac{3}{5}$  square yards of the lands of BALLOAN, bounded on the east and north by the centre of the Dornoch Burn and on the west partly by the centre of Wall separating said ground disponed from land belonging to said Grantee and partly by the Turnpike Road from The Poles to Dornoch, in Burgh and Parish of DORNOCH, with Teinds and Minerals. Dated Jul. 24, 25 and 28, 1913; with Warrant of Registration thereon, on behalf of said Grantee. Transmitted by Post, and presented by Don. Stewart Register of Sasines.

Lib. 47. 124.

(No. 1) Sept. 29. 1913. 10-10.30. 47Reconvey. by WILLIAM DOUGLAS, sometime Agent of the Town and County Bank, Limited, at Inverness, now Agent of the North of Scotland and Town and County Bank, Limited, Eastgate Branch, Inverness, and JOHN MUNRO MIDDLETON, Solicitor, Inverness, with a consent—To, Henrietta Reid Munro or Ross and her husband Andrew Ross, sometime of the Ulbster Arms Hotel, Halkirk, and now of Thura, Bower,—of 893 square Yards of ground, with Buildings thereon, in Village of BRORA, bounded on the south west by GOWER STREET and on the north west and north partly by the Public Road from Loth to Golspie, being part of the Earldom and Estate of SUTHERLAND, in Parish of Clyne. Dated Jun. 12 and 20, 1911; with Warrant of Registration thereon, on behalf of said Grantees. Transmitted by Post, and presented by Don. Stewart, Register of Sasines. Lib. 47. 130.

(No. 1) Oct. 6. 1913. 10-10.30. 48Bond for £450 by ANDREW ROSS, formerly of The Grand Hotel, Brora, and now residing at Munro Buildings, Gower Street, Brora, and Disp. in security by his wife HENRI-ETTA REID MUNRO or ROSS, with consent of and by him-To Alexander Macmillan, Draper, Lombard Street, Inverness,—of 893 square Yards of ground, with Buildings thereon, bounded on the south west by GOWER STREET, BRORA, and on the north west and north partly by the Public Road from Loth to Golspie, being part of the Earldom and Estate of SUTHERLAND, in Parish of Clyne. Dated and ratified Oct. 1, 1913; with Warrant of Registration thereon, on behalf of said Grantee. Transmitted by Post, and presented by Don. Stewart, Register of Sasines.

Lib. 47. 132.

49 (No. 1) Oct. 11. 1913. 10-10.30. Feu Ch. by Attorney for CROMARTIE SUTHERLAND LEVESON-GOWER, DUKE AND EARL OF SUTHERLAND, K.G.-To Alexander MacMillan, Builder, Lairg,-of 1711 square Yards of ground, at LOWER LAIRG, bounded on the north east by the County Road from Lairg to Tongue, being part of the Earldom and Estate of SUTHERLAND and the Country of REAY, in Parish of Lairg,-reserving Minerals. Dated May 12, 1913; with Warrant of Registration thereon, on behalf of said Grantee. Transmitted by Post, and presented by Don. Stewart, Register of Sasines.

Lib. 47. 135.

50

(No. 1) Oct. 31. 1913.

3-4. Not. Instrument, Executors nominate duly confirmed of ROBERT GARDEN, General Merchant, residing at Bridge Street, Kirkwall,-of Bond (dated 30th Nov., and recorded in this Register 31st Dec. 1910) for £300, by Hughina Kerr, Postmistress, Drumbeg, Assynt,—over 32 Poles 21 square yards of ground, with Buildings thereon, at DRUMBEG, bounded on the south west by the Public Road from Drumbeg to Nedd, being part of the Earldom and Estate of SUTHER-LAND, in Parish of Assynt;-on Extract Gen. Disp. and Settl., dated 17th Jul., and registered in Books of Council and Session 10th Oct. 1912, by said Robert Garden; with Warrant of Registration thereon, on behalf of said Executors. Presented by V. Aaronson, Writer, Leith. Lib. 47. 142.

(No. 1) Nov. 12. 1913. 10.30-11. 51

and Estate of SUTHERLAND, in Parish of Clyne. Dated Oct. 1, 1913; with Warrant of Registration thereon, on behalf of said Grantee. Transmitted by Post, and presented by Don. Stewart, Register of Sasines. Lib. 47. 147.

(No. 1) Nov. 17. 1913. 5310-10.30. Assig. by surviving Trustee of the late WILLIAM FORBES, Farmer, Flode-To Charles Macgregor Gillespie, Merchant, Dornoch,-of, to the extent of £100, Bond (dated 24th Feb., and recorded in this Register 1st Mar. 1900) by John Bell, Saddler, Dornoch, to *inter alios*, Alexander Mackenzie, to the extent of £150,—and also (I.) 290 square Yards of ground, with Shop, Dwelling House, &c. thereon, bounded on the south west by CASTLE STREET and on the north east by SAINT GILBERT STREET, being part of the Earldom and Estate of SUTHERLAND, in Burgh and Parish of DORNOCH, and (II.) 680 square Yards of ground, with Shop, Dwelling House, &c. thereon, on the south side of the Main Street of said Burgh. Dated Nov. 7, 1913; with Warrant of Registration thereon, on behalf of said Assignee. Transmitted by Post, and presented by Don. Stewart, Register of Sasines.

Lib. 47. 149.

(No. 1) Nov. 19, 1913. 10.30-11. Not. Instrument, THE NORTH OF SCOTLAND HERITABLE INVESTMENT COMPANY, LIMITED, 15 Lombard Street, Inverness,—of (I.) Bond (dated 9th Mar., and recorded in this Register 21st May 1887) for £100, and (II.) Bond (dated 15th, and recorded in this Register 23rd May 1899) for £100, both by John Sandison Matheson, Plumber, Helmsdale, -over 7860 square Feet of ground, bounded on the north by the OLD CAITHNESS ROAD and on the east by LILLES-HALL STREET, HELMSDALE, being part of the Earldom and Estate of SUTHERLAND, in Parish of Kildonan; (III.) Bond (dated 9th and 12th Jul., and recorded in this Register 7th Oct. 1897) for £300, by Trustees for the Congregation belonging and adhering to the Body of Christians called the Free Presbyterian Church of Scotland, and worshipping in Lochinver,—over 500 square Yards of ground, with Buildings thereon, in Lochinver Village, bounded on the north west by Lochinver Village Street and on the north east by a Road or Lane, being part of the Earldom and Estate of Sutherland, in Parish of Assynt, and (IV.) Bond (dated 19th Oct., and recorded in this Register 10th Dec. 1901) for £150, by Hugh McLeod, Maildriver, Scourie,--over 1216 square Yards of ground, with Buildings thereon at Scourie, bounded on the south by the Public Road between Scourie and Lairg and on the east by the Road to Scourie House, being part of the Estate and County [Country] of Reay, in Parish of Eddrachillis; -on Gen. Assig. and Convey., dated 29th May and 3rd and 4th Jun. 1903, by surviving Trustee and Partner of the North of Scotland Heritable Investment Company, Inverness, with consent of and by Trustees and Executors of Thomas Dilke Campbell, Silk Mercer, Inverness, sometime a Trustee of said last mentioned Company; with Warrant of Registration thereon, on behalf of said first mentioned Company. Transmitted by Post, and presented by Don. Stewart, Register of Sasines.

Lib. 47. 153.

(No. 1) Nov. 26. 1913. **5**5 10-10.30. Not. Instrument, Trustees of the late HENRY CHRISTIAN LOBNITZ, Shipbuilder and Engineer, Renfrew,—of, to the extent of  $\pounds 10,000$ , Bond (dated 13th, and recorded in this Register 18th Feb. 1895) for £25,000, by Cromartie Sutherland Leveson Gower, Duke and Earl of Sutherland, to Trustees of James Stewart,-over the Earldom and Estate of SUTHERLAND, in the Counties of Sutherland and Ross and Cromarty (formerly in the Counties of Sutherland and Ross) as described in Disp. and Deed of Entail by George Granville William Sutherland Leveson Gower, Duke and Earl of Sutherland, recorded in the Divisions of this Register applicable to the Counties of Sutherland and Ross 5th Nov. 1878, and in which said lands and others are declared to be designed and known by the Earldom and Estate of Sutherland (under exceptions);—on Extract Deed of Assump. and Gen. Convey., dated 28th and 30th May, and with Minute of Acceptance thereon, registered in Books of Council and Session 13th Jun. 1901; and Extract Deed of Assump. and Gen. Convey., dated 17th, 19th and 28th Oct., and, with Minute of Acceptance thereon, registered in Books of Council and Session 4th Nov. 1907; with Warrant of Registration thereon, on behalf of said first mentioned Trustees. Transmitted by Post, and presented by Don. Stewart, Register of Sasines. (See Ross AND CROMARTY.) Lib. 47. 160.

his f Earl SUT of Si in D Sept are d of "'. of R yard Will squa Nov. of sa and Ross 57Extr Cron

Telle fathe buil BRI othe in ( there Post

56

Extr

of C

LEV

Dun GRA QUF

Disch. by ROBERT ROSS JOHNSTONE, Druggist, Dornoch, -disburdening of Bond (dated 24th and 30th Jul., and recorded in this Register 2nd Aug. 1909) for £400, by Trustees for the Royal Dornoch Golf Club,-321 square Yards of ground [in Burgh of DORNOCH] on the north side of the Roadway leading from Dornoch to the Shore. Dated Nov. 6, 1913; with Warrant of Registration thereon, on behalf of Trustees of said Club. Transmitted by Post, and presented by Don. Stewart, Register of Sasines.

Lib. 47. 144.

(No. 1) Nov. 15. 1913. 10-10.30. 52Disp. by ANDREW RÓSS, formerly of the Ulbster Arms Hotel, Halkirk, and now residing at Munro Buildings, Gower Street, Brora-To his wife Henrietta Reid Munro or Ross, -of his pro indiviso interest or whatever other right or interest he has in 893 square Yards of ground, with Buildings thereon, bounded on the south west by GOWER STREET, BRORA, and on the north west and north partly by the Public Road from Loth to Golspie, being part of the Earldom

56(No. 1) Dec. 3. 1913. 11 - 12. Extract Decr. of Sp. Serv. (embracing a Gen. Serv.) by Sheriff of Chancery—Of GEORGE GRANVILLE SUTHERLAND LEVESON GOWER, DUKE AND EARL OF SUTHERLAND, Dunrobin Castle (sometime named and designed GEORGE GRANVILLE SUTHERLAND LEVESON GOWER, MAR-QUESS OF STAFFORD), as heir of tailzie and provision of his father Cromartie Sutherland Leveson Gower, Duke and Earl of Sutherland, K.G., -- in the EARLDOM AND ESTATE OF SUTHERLAND AND THE COUNTRY OF REAY, in Counties of Sutherland, Ross and Cromarty and Caithness, as described in Disp. and Deed of Entail, recorded in this Register 16th Sept. 1909, wherein the lands and others thereby described are declared to be designed and known by said general name of "The Earldom and Estate of Sutherland and the Country of Reay" (under exception of (1) 2 Acres 2 roods 35 poles 12 yards, (2) lands and others described in Disp. to John William Stewart, recorded 30th Apr. 1913, and (3) 342 square Yards). Dated 8th, and recorded in Chancery 11th Nov. 1913; with Warrant of Registration thereon, on behalf of said first mentioned Duke and Earl. Transmitted by Post, and presented by Don. Stewart, Register of Sasines. (See Ross and Cromarty and Caithness.) Lib. 47. 168.

57 (No. 1) Dec. 15. 1913. 10—10.30. Extract Decr. of Sp. Serv. by Sheriff-Substitute of Ross and Cromarty and Sutherland—Of JOHN MACKENZIE, Bank Teller, Bonar Bridge, and residing in Portree, as heir of his father Donald Mackenzie, Tailor, Bonar Bridge,—in Piece of building ground, with Dwelling House, &c. thereon, at BONAR BRIDGE [being part of the Estate and Barony of SKIBO and others], in Parish of Creich. Dated Oct. 21, and recorded in Chancery Nov. 24, 1913; with Warrant of Registration thereon, on behalf of said John Mackenzie. Transmitted by Post, and presented by Don. Stewart, Register of Sasines.

Lib. 47. 171.

58 (No. 1) Dec. 20. 1913. 10-10.30. Extract Decr. of Sp. Serv. by Sheriff-Substitute of Ross, Cromarty and Sutherland—Of THOMAS CAMPBELL, Commercial Traveller, residing at 2 Dee Place, Aberdeen, as heir of his brother John Campbell, Clerk, residing sometime at 6 Holburn Road, Aberdeen, afterwards at 69 Mile End Avenue there, and latterly at Cape Town, South Africa,—in 953 square Yards of ground in Royal Burgh of DORNOCH, bounded on the east by the Road or Street leading to Littletown and on the west by the Dornoch Burn, being part of the Earldom and Estate of SUTHERLAND, in Parish of Dornoch. Dated Oct. 21, and recorded in Chancery Nov. 7, 1913; with Warrant of Registration thereon, on behalf of said Thomas Campbell. Transmitted by Post, and presented by Don. Stewart, Register of Sasines. Lib. 47. 172.

(No. 1) Dec. 24. 1913. 10—10.30. Disp. by THOMAS CAMPBELL (subscribing T. C. CAMP-BELL), Commercial Traveller, residing at 2 Dee Place, Aberdeen-To Annie Lee Henry or Campbell residing at 69 Mile-end Avenue, Aberdeen, widow of John Campbell, Clerk, residing sometime at 6 Holburn Road, Aberdeen, afterwards at 69 Mile-end Avenue aforesaid,-of 953 square Yards of ground, with Dwelling Houses, &c. thereon, in Royal Burgh of DORNOCH, bounded on the east by the Road leading to Littletown and on the west by the Dornoch Burn, being part of the Earldom and Estate of SUTHERLAND, in Parish of Dornoch. Dated Dec. 19, 1913; with Warrant of Registration thereon, on behalf of said Grantee. Transmitted by Post, and presented by Don. Stewart, Register of Sasines. Lib. 47. 174.

Edinburgh: Printed by NFILL & Company, Limited, for His Majesty's Stationery Office.

Wt. 16/4.-1913.-N. & Co., Ltd. Gp. I.

# REGISTER OF SASINES.

## INDEX OF PERSONS.

### SUTHERLAND.


### 1914.

AGRICULTURE

ELLAN

.

1



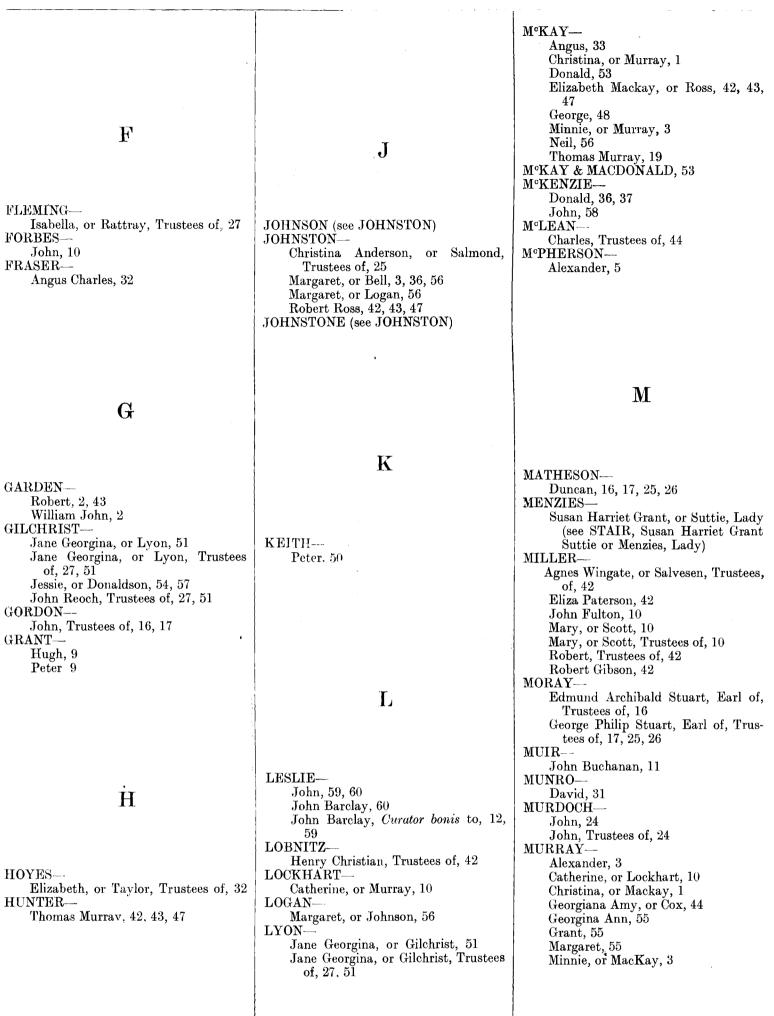
Trustees of, 47

David, Trustees of, 26

3, 36, 56 BEST\_ John, 22 John, Trustees of, 22 CORSAR COX---BEY-Andrew Sutherland, 6, 7 William Sutherland, 7 BOARD OF AGRICULTURE FOR SCOTLAND, 8 BRITISH LINEN BANK, 14 BRUCE-George, 44 BUCKLEY-Elizabeth, or Serjeantson, Trustees of, 45 Ellerington William, 52, 53 Mary Thomasina Houstoun, or Reed, 46 Mary Thomasina Houstoun, or Reed, Trustees of, 46, 52

Harriet Grant, or Suttie, Dame, Georgiana Amy, or Murray, 44 Е ELLAN-John Sutherland, 13, 15  $\mathbf{2}$ 

#### NATIONAL BANK 1914.



7

#### INVERNESS INVESTMENT AND PER-MANENT BUILDING SOCIETY, 6, 7, 15

MAC (see M<sup>c</sup>)

MC

M°CRONE--John, 28 M°DONALD---Alexander Neil, 53 George, 39, 40, 41 James George, 40, 41 M°INTOSH---Catherine, 33 NATIONAL BANK OF SCOTLAND, Limited, 16, 17, 25, 26

N

1914. **OWSTON** 

SUTHERLAND.

3

SUTHERLAND—continued. Eileen Gwladys, Duchess of, 49 Eileen Gwladys, Duchess of, Trustees for younger children of, 49 George\_Granville Sutherland, Duke and Earl of, 8, 11, 43 George Granville Sutherland Leveson Gower, Duke and Earl of, 18, 19, 0 S 20, 21, 22, 23, 24, 29, 30, 42, 43, 47, 49 George Granville Sutherland Leveson Gower, Duke and Earl of, Trustees for younger children of, 49 OWSTON-SALMOND-George Granville William Sutherland Christina Anderson, or Johnstone, Leveson Gower, Duke and Earl of, Zoe Marguerite, or Serjeantson, 45, Trustees of, 21, 29 50Trustees of, 25 SUTTIE-Robert, Trustees of, 25 Harriet Grant, or Cooper, Dame, SALVESEN Agnes Wingate, or Miller, Trustees Trustees of, 47 Susan Harriet Grant, or Menzies, Lady (see STAIR, Susan Harriet of, 42 Charles Emil, Trustees of, 42 SCOTLAND-Grant Suttie or Menzies, Lady) Board of Agriculture for (see BOARD OF AGRICULTURE FOR SCOT-Victoria Alberta Grant, or Smith, Trustees of, 23 SYRE-LAND) Ρ Landholders on part of lands of, 8 SCOTT-Mary, or Miller, 10 Mary, or Miller, Trustees of, 10 SERJEANTSON-Elizabeth, or Buckley, Trustees of, PIRIE-45Lovelace, 45, 50 Angus, 58 Zoe Marguerite, or Owston, 45, 50 SMITH- $\mathbf{T}$ George Stuart, Trustees of, 23 Victoria Alberta Grant, or Suttie, Trustees of, 23 STAFFORD-Eileen Gwladys, Marchioness of (see SUTHERLAND, Eileen Gwladys, TAYLOR-Duchess of)  $\mathbf{R}$ Elizabeth, or Hoyes, Trustees of, 32 George Granville Sutherland Leveson THOMSON-Gower, Marquess of (see SUTHER-LAND, George Granville Suther-land Leveson Gower, Duke and James Hamilton, 55 Earl of) STAIR-RATTRAY-John Hew North Gustave Henry Isabella, or Fleming, Trustees of, 27 Hamilton Dalrymple, Earl of, Trus-REED tees of, 29, 30 Mary Thomasina Houstoun, or Susan Harriet Grant Suttie or Menzies, Lady, Trustees, of 29, 30 STANDARD PROPERTY INVEST-Buckley, 46 Mary Thomasina Houstoun, Buckley, Trustees of, 46, 52 or W MENT COMPANY, LIMITED, 38 **RIDGWAY-**Edward John, Trustees of, 45 Henry Akroyd, Trustees of, 45 ROBERTSON— STEVENSON-John, Executrices of, 28, 48 STEWART-James, Trustees of, 42 John Lindsay, 37, 59, 61 WALLACE— John William, 18, 42, 43, 47, 49 ROSS-William, 42, 43, 47 Peter, 57 Andrew, 5 WATSON-STUART (see STEWART) Elizabeth Mackay, or Mackay, 42, John, Sir, Trustees of, 42 WITHERBY— SUTHERLAND---43, 47 Adam, 38 Kenneth Hugh, 4 Andrew, "Bey," 6, 7 Donald, 13, 14, 39 Arthur George, 27, 51 Philip, 1 WOOD-John, "Ellan," 13, 15 Collingwood Lindsay, Trustees of, William, 13, 14 21WYLD-William, "Bey," 7 SUTHERLAND-Anne Lindsay, or Christie, Trustees of, 20 Cromartie, Duke and Earl of, 4, 49 Cromartie Sutherland Leveson Gower,

Duke and Earl of, Trustees of, 34, 35, 43

Cromartie Sutherland Leveson Gower,

Duke and Earl of, 8, 19, 20, 21, 22, 23, 24, 29, 30, 34, 35, 42, 43, 47,

49

#### Wt. 9/23.-1914.-N. & Co., Ltd. Gp. VII.

# REGISTER OF SASINES.

## INDEX OF PLACES.

### SUTHERLAND.

## 1914.

ACHANY

.

#### DUIRNESS

A Achany, 16, 17, 25, 26 Airdraw—Airdrow, 18, 42, 43, 47 Aldneachie (see Andneachie) Alschourbeg, 34 Alschourmore, 34	B Back Street, 32 Baddidarroch, 18, 42, 43 Balnakill, 34 Balnamulick, 34 Balnastrone, 27, 51	Castle Street, 3, 12, 32, 37, 42, 43, 47, 60 Clachtoll, 18, 42, 43, 47 Clashmore, 18, 42, 43, 47 Clashneshie, 18, 42, 43, 47 Clashneshir, 18, 42, 43, 47 Cleschtoll, 18, 42, 43, 47 Clyne Old Public School, 5 Clynelish Road, 48 Cramugacle, 34 Crangillicle, 34 Croft Maidoch, 33 Cromald, 18, 42, 43, 47 Culacks, 18, 42, 43, 47 Culkein, 18, 42, 43, 47 Culkein, 18, 42, 43, 47
Andneachie, 18, 42, 43, 47 Ardassie, 52, 53 Ardbeg, 34 Ardens, 27, 51 Ardmore, 34 Ardurness, 34 — Water of, Salmon Fishings on, 34 Ardvair, 18, 42, 43, 47 Argyle Street, 31	Beag, Loch, Islands in, 43 — — Salmon Fishings in, 43 Bishopfield, 11 Bishopfield Road, 28 Bonar Bridge, 1 Borgiemore, 34 Borlie, 34 Boroly, 34 Bracklich, 18, 42, 43, 47 Bracklich, 18, 42, 43, 47	D
Arnaboll, 34 Assin—Assint, 18, 42, 43, 47, 49 — Salmon Fishings of, 42, 43, 47	Brora, 42, 43, 45, 47, 48, 50, 55, 57 – East, 45, 46, 50, 52, 53 – Roads and Streets with proper	Dalkoopach 24

$\rightarrow$ Samon Fishings of, $\pm 2$ , $\pm 3$ , $\pm 1$	- moaus and bulcets with proper	
Assintbeg, 18, 42, 43, 47	names (see under initial letters)	Dalkeapach, 34
Assint's Manse, Parson of, 36, 37	Brora Links, 46, 52, 53	Deanery, Dornoch, 32
Assynt, Little, 18	· · · · · · · · · · · · · · · · · · ·	Diriemore, Forest of, 34
Auchincloich, 18, 42, 43, 47		Dornoch—
Auchmelvich, 18, 42, 43, 47	1	- Roads and Streets with proper
Auchmore, 18, 42, 43, 47		names (see under initial letters)
Auchnacarnan, 18, 42, 43, 47	1	— Subjects in or about, 33, 42, 43, 47
Auchnacarnoch, 18, 42, 43, 47		Douchlash, 18, 42, 43, 47
Auldinnie, 34		Drietary, Salmon Fishings on Water of, 34
Auldneachie, 18, 42, 43, 47		Drumpach, 18, 42, 43, 47
Avongarrone, Water of, Salmon Fishings		Drumswardalen, 18, 42, 43, 47
		Duirness, Water of, Salmon Fishings in,
on, 34	$\mathbf{U}$	
		34
ſ	Cairnbawn Loch, Islands in, 43	
	Caldabacklie, 34	
	Caldstroam, 34	
	Carnachy Burn, 8	
	Carumanoch, 34	
•		1
		-

المتادين المحاد

#### SUTHERLAND.

 $\mathbf{S}$ 

 $\mathbf{S}$  $\mathbf{S}$ 

 $\mathbf{2}$ N Ι Έ Inchnadamph, 18, 42, 43, 47 Naver, River, 8 East-Easter (see under respective fina Inver, 18, 42, 43 Inver Baddidarroch (see Inverbadidaroch) Nedd, 18, 42, 43, 47 or proper names) Edderachilles, 34, 43 Inverbadidaroch, 18, 42, 43, 47 Eddrachilles, 43 Eder Row (see Elder Row) Inverkirkhag, 18, 42, 43, 47 Inveruphan, 18 Edrachalda, 18, 42, 43, 47 Elder Row, 36, 37 Ellanchrona, Island of, 18, 42, 43, 47 Ellandura, Island of, 18, 42, 43, 47 Elphin, 18, 42, 43, 47 Embo, 4, 9 Eriboll, 34 0 K Oldinnie, 18, 42, 43, 47 Oldlanguart, 34 Ospisdale (see Hospisdale) F Kealdale, 34 Keanlochbeg, 34 Keanlochbervie, 34 Keanlochmore, 34 Kearvag, 34 Keoldale, 34 Fenziedailles, 34 Kinniesaide, 34 Feulin, 10 Kirkaboll, 34 Ρ Fillin, 18, 42, 43, 47 Knockan, 18, 42, 43, 47 Forret, 34 Knockineach, 18, 42, 43, 47 Knockneach, 18, 42, 43, 47 Fraskill, 34 Kvlesku, Ferry at, 18 . Pittentrail, 42, 43, 47, 58 Poulheargan, 18, 42, 43, 47 Pulrossie, 27, 51 G  $\mathbf{L}$ Galdwall, 34  ${f R}$ Garnrone, Water of, Salmon Fishings on, **3**4 Lairg, 38, 42, 43, 47 — Lower, 39, 40, 41 Leadbeg—Leadbegg, 18, 42, 43, 47 Leadmore, 18, 42, 43, 47 Gavell, 34 Gerrongarve, 34 Glencoul, Loch, Islands in, 43 - Salmon Fishings in, 43 Lettermore, 34 Railway Terrace, 47 Glenlerach, 18, 42, 43, 47 Reaninish, 27, 51 Lilleshall Street, 44 Golspie-Reay, 2, 7, 8, 11, 18, 28, 34, 37, 42, 43, 47, Little (see under respective final or proper - Roads and Streets with proper names) 49 names (see under initial letters) Releyden, 34 Ribigill, 34 --- Subjects in or about, 13, 14, 15 Loane, 34 Loch-a-chairn-bhain, Island in, 43 Lochbainick, 18, 42, 43, 47 Lochbamich, 18, 42, 43, 47 Gower Street, 56 Riencreich, 18, 42, 43, 47 Gruids, 16, 17, 25, 26 Rientrade, 18, 42, 43, 47 Rispyne, 34 Lochs (see under respective final or proper Rivers (see under respective final or names) Low-Lower (see under respective fina proper names) or proper names) Rogart, 42, 43, 47

Handa, Island of, 34 Handchoirie, 34 Handcolme, 34 Handgyle, 34 Handhoan, 34 Handroyan, 34 Handryer, 34 Havesh, 34 Helmsdale, 44 Hoa, Island of, 34 Hospisdale, 27, 51 Houp, 34 Hunlowin, 34

 $\mathbf{H}$ 

Main Street, 12, 32, 59, 60, 61 Meadows Roadway, 32 Meall Beag, 18, 42, 43, 47 Meall Mhor, 18, 42, 43, 47 Melness, 34 Migdale, Loch of, 27, 51 Mussal, 34

M

St. Gilbert's Street, 37 Sandgayes, 34 Sandwood, 34 Saxford--Saxfurd, 34 Sayne, 18, 42, 43, 47 School Brae, 42, 43, 47 Scoriebeg, 34 Scorlumy, 34

S

### 1914. SCOURIEMORE

3

Scouriemore, 34		
Scrabuster, 34		
Shin House, 41		
Shore Road, 6, 7		
Skerra, 34		
Skibo, 1, 27, 51		
Slamaness, 34		
Slaness, 34		U
Smeillach, Loch, 8		
Spenziedale (see Spinningdale)	T	
Spinningdale, 27, 51	L L	
Station Road, 28, 42, 43, 47	i.	
Stoir, 18, 42, 43, 47		
Strathbeg, 34		Ulbonny, 18, 42, 43, 47
Strathmelness, 34		Unlapoll—Unlapool, 18, 42, 43, 47
Strathtongue, 34	Terragavich, 34	1 1 7 7 7 7
Stronchrubie, 18, 42, 43, 47	Tongue, 2, 34, 43	
Sutherland, 2, 4, 5, 8, 9, 11, 13, 14, 15,	Torbreck, 18, 42, 43, 47	
18, 19, 20, 21, 22, 23, 24, 29, 30,	Torrantarrow, 34	
31, 33, 35, 38, 42, 43, 45, 46, 47,	Torrisdale, 34	
49, 50, 52, 53, 54, 55, 57, 58	Toulheargan, 18, 42, 43, 47	
- Roads and Streets with proper	Tribegs, 18, 42, 43, 47	
names (see under initial letters)	Triemoir—Triemore, 18, 42, 43, 47	
Sutherland Arms Hotel, 42, 43, 47	Trumpack, 18, 42, 43, 47	
Sutherland Street, 44	Tubegs, 18, 42, 43, 47	
Syre, 8	Tuimore, 18, 42, 43, 47	
· · · · · · · · · ·		

Wt. 9/23.—1914.—N. & Co., Ltd. Gp. VII.

.

## REGISTER OF SASINES.

### SUTHERLAND.

### 1914.

1 (No. 1) Jan. 12. 1914. 10-10.30. Disp. by PHILIP ROSS, Carpenter, Bonar Bridge—To Christina Murray or Mackay residing there, widow,—of Piece of ground, with Dwelling House, &c. thereon, at BONAR BRIDGE, being part of the Estate and Barony of SKIBO and others, in Parish of Creich. Dated Oct. 8, 1913; with Warrant of Registration thereon, on behalf of said Grantee. Transmitted by Post, and presented by Don. Stewart, Register of Sasines.

Lib. 47. 176.

2 (No. 1) Jan. 19. 1914. 10-10.30. Disp. by ROBERT GARDEN (formerly Robert Garden jun.), Merchant, Tongue—To William John Garden, Merchant, Kirkwall,—of 8470 square Yards of ground, with Dwelling House, &c. thereon, at TONGUE, bounded on the south east by the Public Road from Tongue Pier to Tongue Village, being part of the Earldom and Estate of SUTHERLAND and Country of REAY, in Parish of Tongue. Dated Jan. 16, 1914; with Warrant of Registration thereon, on behalf of said Grantee. Transmitted by Post, and presented by Don. Stewart, Register of Sasines.

Lib. 47. 178.

3 (No. 1) Jan. 23. 1914. 10.30—11. Disp. by ALEXANDER MURRAY, Baker and General Merchant, Dornoch, with consent of John Bell, Agent, Bank of Scotland, Dornoch, and Minnie Mackay or Murray, Baker and General Merchant there, widow of Neil Murray, Baker there— To Margaret Johnson or Bell, spouse of said John Bell,—of 435 square Yards of ground, with Buildings thereon, bounded on the south or front by CASTLE STREET, DORNOCH, being part of the Earldom and Estate of SUTHERLAND, in Parish of Dornoch. Dated Jan. 20 and 21, 1914; with Warrant of Registration thereon, on behalf of said Grantee. Transmitted by Post, and presented by Don. Stewart, Register of 2645 square Yards of ground in Parish of CLYNE, delineated on Sketch annexed to Disp. to Andrew Ross, sometime of Kintradwell, Brora, recorded in this Register 28th Oct. 1903 [see Minute No. 62, 28th Oct. 1903]; which sale took place at the instance of ALEXANDER MACPHERSON residing at Melville House, Boat of Garten, in virtue of power of sale in Bond (dated 8th, and recorded in this Register 16th May 1906) for £500, by said Andrew Ross, to Trustees of John Dunbar, *certifying* that there has been submitted to said Notary Public a Statement of the Intromissions of said Alexander Macpherson, with the price of said subjects, from which it appears that no Surplus remains for consignation in Bank. Dated Feb. 7, 1914; with Warrant of Registration thereon, on behalf of said Alexander Macpherson. Transmitted by Post, and presented by Don. Stewart, Register of Sasines.

Lib. 47. 190.

6 (No. 1) Mar. 13. 1914. 10-10.30. Disch. by THE INVERNESS INVESTMENT AND PER-MANENT BUILDING SOCIETY,—disburdening of Bond (dated 17th, and recorded in this Register 20th Mar. 1899) for £60, by Andrew Sutherland "Bey," Fisherman, Golspie, the subjects and others described in said Bond [viz., 64<sup>2</sup>/<sub>3</sub> square Yards of ground in Village of GOLSPIE, bounded on the south east by the SHORE ROAD, and on the south west by a Road, being part of the Earldom and Estate of SUTHERLAND, in Parish of Golspie]. Dated Mar. 4, 1914; with Warrant of Registration thereon, on behalf of said Andrew Sutherland "Bey." Transmitted by Post, and presented by Don. Stewart, Register of Sasines.

Lib. 47. 191.

7 (No. 2) Mar. 13. 1914. 10-10.30. Disch. by THE INVERNESS INVESTMENT AND PER-MANENT BUILDING SOCIETY,—disburdening of Bond (dated 10th and 11th Aug., and recorded in this Register 10th

Sasines.

Lib. 47. 180.

4 (No. 1) Feb. 9. 1914. 10-10.30. Feu Ch. by CROMARTIE, DUKE AND EARL OF SUTHER-LAND—To Kenneth Hugh Ross, Carter, Embo Village,—of 857 square Yards of ground in Village of EMBO, bounded on the south by the Public Road, being part of the Earldom and Estate of SUTHERLAND, in Parish of Dornoch,—reserving Minerals. Dated Apr. 8, 1899; with Warrant of Registration thereon, on behalf of said Grantee. Transmitted by Post, and presented by Don. Stewart, Register of Sasines.

Lib. 47. 183.

1

(dated 10th and 11th Aug., and recorded in this Register 10th Sept. 1910) for £60, by Andrew Sutherland "Bey " and William Sutherland "Bey," Fishermen, Golspie,—the subjects and others described in said Bond [viz., (I.)  $64_3^2$  square Yards of ground in Village of GOLSPIE, bounded on the south cast by the SHORE ROAD and on the south west by a Road, being part of the Earldom and Estate of SUTHERLAND, and (II.)  $57_{160}^{8}$  square Yards of ground in said Village, bounded on the south by the Shore Road, being parts of the Earldom and Estate of Sutherland and Country of Reay, all in Parish of Golspie]. Dated Mar. 4. 1914; with Warrant of Registration thereon, on behalf of said Andrew Sutherland "Bey." Transmitted by Post, and presented by Don. Stewart, Register of Sasines.

#### Lib. 47. 192.

5 (No. 1) Feb. 24. 1914. 10.30-11. Certificate by a Notary Public,—with reference to the sale of 8 (No. 1) Mar. 19. 1914. 3-4. Minute of Agreement and Reference between CROMARTIE SUTHERLAND LEVESON GOWER, DUKE AND EARL OF SUTHERLAND, K.G., Institute of Entail in possession of the Earldom and Estate of Sutherland and the Country of Reay (on the first part), THE BOARD OF AGRICULTURE FOR SCOT-LAND, Proprietors of part of the lands of Syre, in Parishes of Farr and Tongue (on the second part), and the LAND-HOLDERS on said part of the lands of SYRE (who subscribe by their Committee) (on the third part),-whereby (on the narrative that by Disp., dated 17th [and recorded in this Register 20th] Jun. 1901, said Duke, as fee simple Proprietor, disponed to Trustees for the purposes of the Congested Districts (Scotland) Act 1897, certain lands [extending to 12,116 Acres] forming the northern portion of the Farm of SYRE, in Parishes of Farr and Tongue, being the lands described (Secundo) in two Instruments of Disentail by said Duke, both recorded in this Register 8th Jun. 1900; that the second parties are now in right of and vested in said lands in virtue of the Small Landholders (Scotland) Act, 1911, and that said lands belonging to the second parties march on all sides with lands and others forming part of the EARL-DOM AND ESTATE OF SUTHERLAND AND COUNTRY OF REAY, now held by the first party under Disp. and Deed of Entail, recorded in this Register 16th Sept. 1909) said whole parties submit and refer to an Arbiter all questions and differences between them respecting the true line of march between the junction of the Carnachy Burn with the River Naver and Loch Smeillach. Dated Jul. 20, 23 and 25, 1912; with, annexed to said Minute of Agreement and Reference, (First) Minute of Acceptance of the office of Arbiter, dated 1st Aug. 1912; (Second) Minute of Agreement between said whole parties of the first, second and third parts respectively,—agreeing as to said true line of march, dated 25th Apr., 21st May and 15th Jun. 1913; and (Third) Decr. Arbitral, with reference to said true line of march, dated 20th Jan. 1914; with two Warrants of Registration thereon, for preservation as well as for publication, one on behalf of said Board of Agriculture, and the other on behalf of George Granville Sutherland, Duke and Earl of Sutherland. Transmitted by Post, and presented by Don. Stewart, Register of Sasines.

Lib. 47. 193.

9 (No. 1) Mar. 21. 1914. 10.30—11. Disp. by HUGH GRANT, Mason, residing formerly at Embo Village, Dornoch, now at Fort William, Ontario, Canada—To his brother Peter Grant, Storeman, residing at Embo Village aforesaid,—of 797 square Yards of ground, with Buildings thereon, at EMBO, bounded on the south by the Public Road from Dornoch to Embo Village, being part of the Earldom and Estate of SUTHERLAND, in Parish of Dornoch. Dated Feb. 13 and Mar. 4, 1914; with Warrant of Registration thereon, on behalf of said Grantee. Transmitted by Post, and presented by Don. Stewart, Register of Sasines.

Lib. 48. 3.

10 - 10.30.

10

Not. Instrument, Trustees of the deceased MARY SCOTT or MILLER of Wester Daldowie, Parish of Old Monkland, widow of John Fulton Miller, Engineer, Glasgow,—of, to the extent of £200, so far as undischarged (£40 having been paid to account)

of John Fulton Miller, Engineer, Glasgow,—of, to the extent of £200, so far as undischarged (£40 having been paid to account) Bond (dated 8th, and recorded in this Register 9th Mar. 1893) for £400, by John Forbes, Merchant, Lochinver, to Catherine Lockhart or Murray,—over 1418 square Yards of ground at FEULIN, LOCHINVER, bounded on the north west by the Public Road, being part of a Piece of ground [2837 square Yards], in Parish of Assynt, described in Feu Ch. to said John Forbes, recorded 9th Mar. 1893;—on Extract Ante-Nupt. Con. of Marriage, dated 11th Aug., and registered in Books of Council and Session 14th Oct. 1884, between said John Fulton Miller and Mary Scott or Miller, containing a Gen. Convey. by her; and Extract Gen. Trust Disp. and Settl., dated 2nd Feb. 1910, and registered in Books of Council and Session 15th Nov. 1912, by her; with Warrant of Registration thereon, on behalf of said Trustees. Transmitted by Post, and presented by Don. Stewart, Register of Sasines.

(No. 1) Apr. 1. 1914.

Lib. 48. 6.

the Sheriffdom of Ross, Cromarty and Sutherland, by Curator bonis to JOHN BARCLAY LESLIE, son of the late John Leslie, sometime Sheriff Clerk of Sutherlandshire, and who resided at Castle Street, Dornoch,-whereby the Sheriff, inter alia, granted authority to said Curator bonis (First) to sell the Ward's heritable Property in CASTLE STREET, DORNOCH, occupied as a Dwelling House and Bank and Law Offices (which heritable Property forms the subjects second described in Feu Ch. to said John Leslie, then Solicitor, Dornoch, recorded in this Register 13th Oct. 1890 [see Minute No. 253, 13th Oct. 1890], and the whole subjects described in (1) Feu Ch. to said John Leslie, recorded in this Register 14th Jul. 1893 [see Minute No. 37, 14th Jul. 1893], and (2) Feu Ch. to said John Leslie, recorded in this Register 22nd Jul. 1899 [see Minute No. 52, 22nd Jul. 1899]), and (Second) to complete the Ward's title to said Property habili modo. Dated 17th, and extracted 26th Mar. 1914; with Warrant of Registration thereon, on behalf of said Curator bonis. Presented by M. M. Muir, Writer, Edinburgh.

#### Lib. 48. 16.

13 (No. 1) Apr. 17. 1914. 12—1. *Disp.* by JOHN SUTHERLAND "ELLAN," Fisherman, Golspie—*To* his sons William Sutherland and Donald Sutherland, Fishermen, Golspie, equally,—of 791 square Yards of ground, with Buildings thereon, at the west end of the VILLAGE of GOLSPIE, bounded on the front or south west by a proposed new Street and on the north west by a proposed Road, being part of the Earldom and Estate of SUTHERLAND, in Parish of Golspie. Dated Apr. 15, 1914; with Warrant of Registration thereon, on behalf of said Grantees. Presented by John T. Ramsay, Writer, Edinburgh.

#### Lib. 48. 18.

14 (No. 2) Apr. 17. 1914. 12—1. Bond of Cash Credit for £150, and Disp. in security, by WILLIAM SUTHERLAND and DONALD SUTHERLAND, Fishermen, Golspie—To the British Linen Bank,—of the subjects in the immediately preceding Minute. Dated Apr. 15, 1914; with Warrant of Registration thereon, on behalf of said Bank. Presented by John T. Ramsay, Writer, Edinburgh.

Lib. 48. 20.

15 (No. 1) Apr. 24. 1914. 12—1. Disch. by THE INVERNESS INVESTMENT AND PER-MANENT BUILDING SOCIETY,—disburdening of Bond (dated 9th, and recorded in this Register 11th Jul. 1901) for £171, by John Sutherland "Ellan," Fisherman, Golspie,— Piece of ground [791 square Yards], with Buildings thereon, at the west end of the VILLAGE of GOLSPIE [and bounded on the south west by a proposed new Street and on the north west by a proposed Road, being part of the Earldom and Estate of SUTHERLAND, in Parish of Golspie]. Dated Apr. 22, 1914; with Warrant of Registration thereon, on behalf of said John Sutherland "Ellan." Presented by John T. Ramsay, Writer, Edinburgh.

Lib. 48. 25.

16 (No. 1) May 15. 1914. 3-4. Assig. by Trustees of EDMUND ARCHIBALD STUART, EARL oF MORAY—To Trustees of the deceased John Gordon of Cluny,—of, to the extent of £3000, Bond (dated 28th Jan., and recorded in this Register 7th Feb. 1905) for £33,000, by Duncan Matheson of Achany and The Lews, residing at Lewis Castle, Stornoway, to The National Bank of Scotland, Limited, —and also, inter alia, the lands and Estate of ACHANY and the lands, Estate and Barony of GRUIDS, all as described in Deed of Entail by Trustees of Sir James Matheson, recorded 18th Feb. 1885, and in which Deed of Entail said lands and others are declared to be designed and known by said names. Dated May 7 and 13, 1914; with Warrant of Registration thereon, on behalf of said Assignees. Presented by W. H. McKechnie, Writer, Edinburgh. Lib. 48. 26.

11 (No. 1) Apr. 2. 1914. 10.30—11. Feu Ch. by GEORGE GRANVILLE SUTHERLAND, DUKE AND EARL OF SUTHERLAND—To John Buchanan Muir, 22 West Nile Street, Glasgow,—of 9 Acres of ground at BISHOPFIELD, DORNOCH, bounded on the east by a proposed Road, being part of the Earldom and Estate of SUTHER-LAND and the Country of REAY, in Parish of Dornoch, reserving Minerals. Dated Mar. 25, 1914; with Warrant of Registration thereon, on behalf of said Grantee. Transmitted by Post, and presented by Don. Stewart, Register of Sasines.

Lib. 48. 10.

12 (No. 1) Apr. 7. 1914. 12-1. Extract Decr. obtained in application in the Sheriff Court of [The Writ in the immediately preceding Minute is engrossed at length in the 140th Book of the Division of this Register applicable to the County of Ross and Cromarty, commencing on folio 136.]

17 (No. 2) May 15. 1914. 3—4. Assig. by Trustees of the deceased GEORGE PHILIP STUART, EARL OF MORAY—To Trustees of the deceased John Gordon of Cluny,—of, to the extent of £3000, the Bond specified in the immediately preceding Minute,—and also, inter alia, the lands and others in said Minute. Dated May 7 and 13, 1914; with Warrant of Registration thereon, on behalf of said Assignees. Presented by W. H. McKechnie, Writer, Edinburgh.

Lib. 48. 27.

[The Writ in the immediately preceding Minute is engrossed at length in the **140th** Book of the Division of this Register applicable to the County of Ross and Cromarty, commencing on folio **140**.]

(No. 3) May 15. 1914. 3 - 418Disp. by GEORGE GRANVILLE SUTHERLAND LEVESON GOWER, DUKE AND EARL OF SUTHERLAND-To John William Stewart, Railway Contractor, Vancouver,--of the lands and Barony or reputed Barony of ASSINT or ASSIN, as well the dominium directum as the dominium utile, or as regards parts which have been feued out and of which the dominium utile does not belong to said Granter, both the over-Superiority and the immediate or mid-Superiority thereof, and which lands and Barony, so far as regards the dominium directum are described in Disp. and Deed of Entail by the deceased Cromartie Sutherland Leveson Gower, Duke and Earl of Sutherland, recorded in this Register 16th Sept. 1909, as the lands and Barony or reputed Barony of Assint or Assin, comprehending the Towns, lands and others after mentioned, viz., Glenlerach, Nedd, Drumpach, Culkein, Sayne, Unlapool, Cromald, Auldneachie, Elphin, Knockan, Leadbegg and Miln thereof, Leadmore, Riencreich, Stronchrubie, Douchlash, Drumswardalen, Knockneach, Inverkirkhag, Culacks, Fillin, Inver, Baddidarroch, Airdrow, Torbreck, Assintbeg, Lochbainick, Auchmelvich, Clashmore, Bracklich, Oldinnie and the Islands of Ellandura and Ellanchrona pertaining thereto, Stoir, Cleschtoll, Clashneshir and Miln of same, Auchnacarnan, Ardvair, Rientrade, Auchmore, with Triemoir and Toulheargan as Pendicles thereof, Cullin Camore, two Tribegs, Inchnadamph and Edrachalda and Miln of same, and Milns, Miln lands, Salmon and other Fishings as well in Salt as in Fresh Waters, Bays, Harbours, &c. of said ancient or reputed Barony of Assint or Assin, in Parish of Assint, with Teinds, and so far as regards the dominium utile thereof, are described in said Disp. and Deed of Entail as the lands and Barony or reputed Barony of Assint or Assin, comprehending the Towns, lands and others after mentioned, viz., Glenlerach, Nedd, Trumpack, Culkein, Ulbonny, Unlapoll, Cromald, Andneachie, Elphin, Knockan, Leadbeg and Miln thereof, Leadmore, Riencreich, Stronchrubie, Douchlash, Drumswardalen, Knockineach, Inverkirkhag, Culacks, Fillin, Inverbadidaroch, Airdraw, Torbreck, Assintbeg, Lochbamich, Auchincloich, Clashmore, Bracklich, Oldinnie and Islands of Ellandura and Ellanchrona belonging to same, Stoir, Clachtoll, Clashneshie and Mill thereof, Auchnacarnoch, Ardvair, Rientrade, Auchmore, with Tuimore and Poulheargan, being Pendicles of same, Cullin Camore, two Tubegs, Inchnadamph and Edrachalda, and Miln thereof, and Mills, Miln lands, &c. of same, and Salmon and other Fishings in Salt or Fresh Waters, Creeks, Havens, Harbours, &c. of said old and reputed Barony of Assint, in Parish of Assint, with Teinds, and, including the Islands Meall Mhor and Meall Beag at present let to the Tenant of Drumbeg Inn, with Mines of Gold, Silver and Lead, being all parts of the Entailed EARLDOM AND ESTATE OF SUTHERLAND AND COUNTRY OF REAY (under exception of (1) part already disponed to said Grantee conform to Disp., recorded 30th Apr. 1913, and (2) 1 Acre for a Pier or Boatslip at Culkein); containing Disch. by said Granter,—discharging (so far as he has power and so far as not effected confusione) the reservation contained in said Disp. to said Grantee, recorded 30th Apr. 1913, of right of access and egress to and from the lands of Glencanisp across the Strip of ground at the east end of Loch Assynt, &c., and of beaching and storing Boats on the north side of Loch Assynt, with access thereto, and also of access to and egress from the Shepherd's House at Glenbain, by the Path from Inchnadamph,—*declaring* that the Dam at the west end of Loch Assynt and Bridges over the River Inver at Little Assynt and Inveruplan shall belong to said Grantee, and that said Granter and said Grantee shall have joint right to the Ferry at Kylesku,-under burden of Feurights, &c. Dated May 12, 1914; with Warrant of Registration thereon, on behalf of said Grantee. Presented by H. M. Mackay, Solicitor, Dornoch.

in Counties of Sutherland and Ross), as described in Disp. and Deed of Entail by George Granville William Sutherland Leveson Gower, Duke and Earl of Sutherland, recorded in this Register (Counties of Sutherland and Ross) 5th Nov. 1878, and in which said lands and others are declared to be designed and known by said name of the Earldom and Estate of Sutherland (under exceptions). Dated Apr. 13, 1914; with Warrant of Registration thereon, on behalf of George Granville Sutherland Leveson Gower, Duke and Earl of Sutherland. Presented by Wm. Yeaman, Writer, Edinburgh. (See Ross AND CROMARTY.)

Lib. 48. 35.

20 (No. 2) May 16. 1914. 11-12. Disch. by Trustees of the late ANNE LINDSAY CHRISTIE or WYLD, who resided in St. Andrews, widow,—disburdening, to the extent of £1400, of the Bond specified in the immediately preceding Minute, — the lands and others in said Minute. Dated Apr. 24 and May 14, 1914; with Warrant of Registration thereon, on behalf of George Granville Sutherland Leveson Gower, Duke and Earl of Sutherland. Presented by Wm. Yeaman, Writer, Edinburgh. (See Ross AND CROMARTY.)

Lib. 48. 41.

(No. 3) May 16. 1914. 11 - 1221Disch. by Trustees of the late COLLINGWOOD LINDSAY WOOD of Freeland,—disburdening, to the extent of £10,000, of Bond (dated 14th and 23rd Feb., and recorded in this Register 1st Mar. 1895) for £70,841, 1s. 3d., by the deceased Cromartie Sutherland Leveson Gower, Duke and Earl of Sutherland, as heir of entail in possession of the Earldon and Estate of Sutherland, to Trustees of George Granville William Sutherland Leveson Gower, Duke and Earl of Sutherland,---the EARLDOM and ESTATE of SUTHERLAND, in Counties of Sutherland and Ross and Cromarty (formerly Counties of Sutherland and Ross), as described in Disp. and Deed of Entail by said George Granville William Sutherland Leveson Gower, Duke and Earl of Sutherland, recorded in this Register (Counties of Sutherland and Ross) 5th Nov. 1878, and in which said lands and others are declared to be designed and known by said name of the Earldom and Estate of Sutherland (under exceptions). Dated Apr. 29 and 30, 1914; with Warrant of Registration thereon, on behalf of George Granville Sutherland Leveson Gower, Duke and Earl of Sutherland. Presented by Wm. Yeaman, Writer, Edinburgh. (See Ross and Cromarty.)

Lib. 48. 48.

(No. 4) May 16. 1914. 11 - 12. Disch. by Trustees of the deceased JOHN BEST, Contractor, who resided at Warriston House, Edinburgh,-discharging, to the extent of £8000 remaining due, Bond (dated 6th, and recorded in this Register 11th Nov. 1902) for £16,000, by the deceased Cromartie Sutherland Leveson Gower, Duke and Earl of Sutherland, K.G., then heir of entail in possession of the Earldom and Estate of Sutherland, to said John Best, and disburdening thereof,-the EARLDOM and ESTATE of SUTHERLAND, in Counties of Sutherland and Ross and Cromarty (formerly in Counties of Sutherland and Ross), as described in Disp. and Deed of Entail by George Granville William Sutherland Leveson Gower, Duke and Earl of Sutherland, recorded in this Register (Counties of Sutherland and Ross) 5th Nov. 1878, and in which said lands and others are declared to be designed and known by said name of the Earldom and Estate of Sutherland (under exceptions). Dated Apr. 23, and May 2, 4 and 5, 1914; with Warrant of Registration thereon, on behalf of George Granville Sutherland Leveson Gower, Duke and Earl of Sutherland. Presented by Wm. Yeaman, Writer, Edinburgh. (See Ross AND CROMARTY.)

Lib. 48. 28.

19 (No. 1) May 16. 1914. 11-12. Disch. by THOMAS MURRAY MACKAY, S.S.C., Edinburgh, -disburdening, to the extent of £5000, of Bond (dated 20th, and recorded in this Register 31st Jan. 1906) for £72,659, 13s. 4d., by the deceased Cromartie Sutherland Leveson Gower, Duke and Earl of Sutherland, K.G., as heir of entail in possession of the Earldom and Estate of Sutherland, to himself, as an individual,---the EARLDOM and ESTATE of SUTHERLAND, in Counties of Sutherland and Ross and Cromarty (formerly

Lib. 48. 54.

(No. 5) May 16. 1914. 2311 - 12.Disch. by Mar. Con. Trustees of the Rev. GEORGE STUART SMITH residing at the Manse, Prestonpans, Haddingtonshire, and VICTORIA ALBERTA GRANT SUTTIE,-disburdening, to the extent of £1000, of Bond (dated 20th, and recorded in this Register 31st Jan. 1906) for £72,659, 13s. 4d., by the deceased Cromartie Sutherland Leveson Gower, Duke and Earl of Sutherland, K.G., as heir of entail in possession of the Earldom and Estate of Sutherland, to himself, as an individual, the EARLDOM and ESTATE of SUTHERLAND, in Counties of Sutherland and Ross and Cormarty (formerly in Counties of Sutherland and Ross), as described in Disp. and Deed of Entail by George Granville William Sutherland Leveson Gower, Duke and Earl of Sutherland, recorded in this Register (Counties of Sutherland and Ross) 5th Nov. 1878, and in which said lands and others are declared to be designed and known by said name of the Earldom and Estate

of Sutherland (under exceptions). Dated Apr. 24 and 30, 1914; with Warrant of Registration thereon, on behalf of George Granville Sutherland Leveson Gower, Duke and Earl of Sutherland. Presented by Wm. Yeaman, Writer, Edinburgh. (See Ross AND CROMARTY.) Lib. 48. 59.

11 - 12(No. 6) May 16. 1914.  $\mathbf{24}$ Disch. by Trustees of the late JOHN MURDOCH, who resided at the Edinburgh Hydropathic Establishment, Craiglockhart,--disburdening of Bond (dated 27th, and recorded in this Register 29th May 1899) for £10,000, by the deceased Cromartie Sutherland Leveson Gower, Duke and Earl of Sutherland, K.G., then heir of entail in possession of the Earldom and Estate of Sutherland, to said John Murdoch,---the EARLDOM and ESTATE of SUTHERLAND, in Counties of Sutherland and Ross and Cromarty (formerly in Counties of Sutherland and Ross), as described in Disp. and Deed of Entail by George Granville William Sutherland Leveson Gower, Duke and Earl of Sutherland, recorded in this Register (Counties of Sutherland and Ross) 5th Nov. 1878, and in which said lands and others are declared to be designed and known by said name of the Earldom and Estate of Sutherland (under exceptions). Dated Apr. 24, 25, 28 and 30, and May 3, 1914; with Warrant of Registration thereon, on behalf of George Granville Sutherland Leveson Gower, Duke and Earl of Sutherland. Presented by Wm. Yeaman, Writer, Edinburgh. (See Ross AND CROMARTY.)

#### Lib. 48. 66.

(No. 1) May 18. 1914. 10-10.30. Assig. by Trustees of the deceased GEORGE PHILIP STUART, EARL OF MORAY-To Mar. Con. Trustees of Robert Salmond, Manufacturer, Arbroath, and then residing at Fernlea near Arbroath (now deceased), and Christina Anderson Johnstone or Salmond,--of, to the extent of £9000, Bond (dated 28th Jan., and recorded in this Register 7th Feb. 1905) for £33,000, by Duncan Matheson of Achany and The Lews, residing at Lewis Castle, Stornoway, to the National Bank of Scotland, Limited,and also, inter alia, the lands and Estate of ACHANY, and the lands, Estate and Barony of GRUIDS, all as described in Deed of Entail by Trustees of Šir James Matheson, recorded 18th Feb. 1885, and in which Deed of Entail said lands and others are declared to be designed and known by said names. Dated May 15, 1914; with Warrant of Registration thereon, on behalf of said Assignees. Transmitted by Post, and presented by Don. Stewart, Register of Sasines. Lib 48 71. Lib. 48. 71.

> [The Writ in the immediately preceding Minute is engrossed at length in the 141st Book of the Division of this Register applicable to the County of Ross and Cromarty, commencing on folio 16 .]

26 (No. 2) May 18. 1914. 10-10.30. Assig. by Trustees of the deceased GEORGE PHILIP STUART, EARL of MORAY-To Trustees of the deceased David Corsar, Manufacturer, Arbroath,-of, to the extent of £3000, the Bond specified in the immediately preceding Minute, and also, inter alia, the lands and others in said Minute. Dated May 15, 1914; with Warrant of Registration thereon, on behalf of said Assignees. Transmitted by Post, and presented by Don. Stewart, Register of Sasines. Lib. 48. 72.

> [The Writ in the immediately preceding Minute is engrossed at length in the 141st Book of the Division of this Register applicable to the County of Ross and Cromarty, commencing on folio 21 .]

east side of said Burn, (3) 2 Acres 2 roods 29 falls of Arable lands in the occupation of ..... Miller, (4) additional part of the lands of Spenziedale now called Spinningdale, consisting of 6 Acres 38 falls to the eastward of said Mains, 8 Acres 1 rood 31 falls of Pasture ground, and 7 Acres 26 falls of natural Woods extending in whole to 47 Acres 2 roods 21 falls, with the Mill of Spenziedale thereon, all contiguous and bounded on the south by Kyle or Firth of Dornoch, on the north partly by the Road from Dornoch to Bonar by Loch Migdale and on the east partly by the Bay of Spinningdale, with Minerals, in Parish of Creich, with right to the Water of the Loch of Migdale on the lands and Estate of Skibo, and to the Mill Dam of the Corn Mill and Mill Streams, and privilege of Moss from Mosses in the Estate of Pulrossie, and right to Shores and to Stones from the lands of Pulrossie, Spenziedale or the Estate of Skibo, &c. Dated May 6 and 7, 1914; with Warrant of Registration thereon, on behalf of said Assignees. Presented by D. Inverarity, Writer, Edinburgh.

Lib. 48. 73.

28 (No. 1) May 20. 1914. 10-10.30. Bond for £700, and Disp. in security, by JOHN MCRONE, Sheriff Clerk of Sutherland, Dornoch—To Executrices nominate of the Rev. John Stevenson, LL.D., Minister of Glamis, Forfarshire,—of 3235 square Yards of ground, with Buildings thereon, bounded on the west by STATION ROAD, DORNOCH, and on the north and north west partly by BISHOPFIELD ROAD, being part of the Earldom and Estate of SUTHER-LAND and Country of REAY, in Parish of Dornoch. Dated May 12, 1914; with Warrant of Registration thereon, on behalf of said Grantees. Transmitted by Post, and presented by Don. Stewart, Register of Sasines.

Lib. 48. 81.

(No. 1) May 21. 1914. 29Disch. by Mar. Con. Trustees of JOHN HEW NORTH GUS-TAVE HENRY HAMILTON DALRYMPLE, ELEVENTH EARL OF STAIR (sometime designed the Right Hon. JOHN HEW NORTH GUSTAVE HENRY DALRYMPLE, commonly called VISCOUNT DALRYMPLE) and Lady SUSAN HARRIET GRANT SUTTLE or MENZLES,-disburdening, to the extent of £4157, 2s. 6d. remaining due, of Bond (dated 14th and 23rd Feb., and recorded in this Register 1st Mar. 1895) for £70,841, 1s. 3d., by the deceased Cromartie Sutherland Leveson Gower, Duke and Earl of Sutherland, K.G., as heir of Entail in possession of the Earldom and Estate of Sutherland, to Trustees of George Granville William Sutherland Leveson Gower, Duke and Earl of Sutherland,-the EARLDOM and ESTATE of SUTHERLAND, in Counties of Sutherland and Ross and Cromarty, as described in Disp. and Deed of Entail by said last mentioned Duke and Earl, recorded in this Register (Counties of Sutherland and Ross) 5th Nov. 1878, and in which said lands and others are declared to be designed and known by said name of the Earldom and Estate of Sutherland (under exceptions). Dated May 2, 9, 11 and 12, 1914; with Warrant of Registration thereon, on behalf of George Granville Sutherland Leveson Gower, Duke and Earl of Sutherland. Presented by Wm. Yeaman, Solicitor, Edinburgh. (See Ross and CROMARTY.)

Lib. 48. 84.

30 (No. 2) May 21. 1914. 1–2. Disch. by Mar. Con. Trustees of JOHN HEW NORTH GUS-TAVE HENRY HAMILTON DALRYMPLE, ELEVENTH EARL OF STAIR (sometime designed the Right Hon. JOHN HEW NORTH GUSTAVE HENRY DALRYMPLE, commonly called VISCOUNT DALRYMPLE) and Lady SUSAN HARRIET GRANT SUTTLE or MENZIES,-disburdening, to the extent of £3442, 17s. 6d., of Bond (dated 20th, and recorded in this Kegister 31st Jan. 1906) for £72,659, 13s. 4d., by the deceased Cromartie Sutherland Leveson Gower, Duke and Earl of Sutherland, K.G., as heir of Entail in possession of the Earldom and Estate of Sutherland, to himself, as an individual,---the EARLDOM and ESTATE of SUTHERLAND, in Counties of Sutherland and Ross and Cromarty, as described in Disp. and Deed of Entail by George Granville William Sutherland Leveson Gower, Duke and Earl of Sutherland, recorded in this Register (Counties of Sutherland and Ross) 5th Nov. 1878, and in which said lands and others are declared to be designed and known by said name of the Earldom and Estate of Sutherland (under exceptions). Dated May 2, 9, 11 and 12, 1914; with Warrant of Registration thereon, on behalf of George Granville Sutherland Leveson Gower, Duke and Earl of Sutherland. Presented by Wm. Yeaman, Solicitor, Edinburgh. (See Ross and CROMARTY.)

27(No. 3) May 18. 1914. Assig. by Trustees of the late ISABELLA RATTRAY or FLEMING of Inchyra, who resided at Hamilton House, Perth, widow - To Trustees under Ante-Nupt. Disp. and Assig. in Trust by Jane Georgina Gilchrist or Lyon, wife of Alexander Lyon residing at 18 Saint Leonards Terrace, Chelsea,—of, to the extent of £900, Bond (dated 4th, 6th and 10th Apr., and recorded in this Register 13th May 1895) for £2400, by Trustees of the late John Reoch Gilchrist of Ospisdale, to Arthur George Witherby,—and also (I.) the Town and lands of HOSPISDALE or OSPISDALE, with Mill and Mill lands, &c., and Pendicle called Reaninish, (II.) the Town and lands of Ardens, with Mill and Mill lands, &c., in Parish of Creich, and (III.) parts of the lands of Spinningdale, being part of the Estate of Pulrossie, consisting of the following Parcels, viz., (1) 7 Acres 3 roods 21 falls of the Arable lands of Balnastrone on the west side of the Burn of Spenziedale, (2) 15 Acres 32 falls of the Arable lands of Mains of Spenziedale now called Spinningdale on the

Lib. 48. 92.

31 (No. 1) May 25. 1914. 10-10.30. Disp. by DAVID MUNRO, Mason, Dornoch-To John Charles

Buist of Abden, Dornoch,—of Piece of ground and Dwelling House thereon, bounded on the south by and extending 45 Feet along ARGYLE STREET, DORNOCH, forming the western part of ground [1655 square Yards] in said Street, in Parish of Dornoch, described in Feu Ch. to said Granter, recorded in this Register 17th Mar. 1902 [see Minute No. 26, 17th Mar. 1902]. Dated May 13, 1914; with Warrant of Registration thereon, on behalf of said Grantee. Transmitted by Post, and presented by Don. Stewart, Register of Sasines.

Lib. 48. 100.

10.30-11.

32

(No. 1) May 28. 1914.

Bond for £129, 10s., and Disp. in security, by Trustees of the deceased ELIZABETH HOYES or TAYLOR of Saint Michael's, Dornoch, widow-To Angus Charles Fraser of Gonamotava Estate, Haputala, Ceylon,-of the following portion of the heritable Property in the Burgh of DORNOCH, known as THE DEANERY, viz., that Piece of ground forming the western part of said Property and lying on the north east side of the MAIN STREET of DORNOCH (now called CASTLE STREET), and Buildings thereon, with Grass Plot, &c., and also that Piece of ground forming the western part of said Property lying on the south west side of and extending 121 Feet along said Street, and bounded on the south west by and extending 127 Feet along the MEADOWS ROADWAY, which subjects are parts of those subjects on the north east and south west sides of said Main Street known by the general name of The Deanery, Dornoch, in Parish of Dornoch, described in Not. Instrument in favour of said Granters, recorded in this Register 14th Feb. 1913 [see Minute No. 7, 14th Feb. 1913]. Dated May 16, 19 and 21, 1914; with Warrant of Registration thereon, on behalf of said Grantee. Transmitted by Post, and presented by Don. Stewart, Register of Sasines.

Lib. 48. 102.

33 (No. 1) Jun. 8. 1914. 10-10.30. Disp. by ANGUS MACKAY, Carpenter, Dornoch-To Catherine McIntosh residing at Pitgrudy, Dornoch,-of a Lot of ground [1235 square Yards] at CROFT MAIDOCH. DORNOCH, being part of the Earldom and Estate of SUTHER-LAND, in Parish of Dornoch. Dated Jun. 4, 1914; with Warrant of Registration thereon, on behalf of said Grantee. Transmitted by Post, and presented by Don. Stewart, Register of Sasines.

Lib. 48. 106.

34 (No. 1) Jul. 7. 1914. 2-3. Not. Instrument, Trustees of the deceased CROMARTIE SUTHERLAND LEVESON GOWER, DUKE AND EARL OF SUTHERLAND, K.G.,-of Bond (dated 20th, and recorded in this Register 31st Jan. 1906) for £7314, 18s. 8d., by said Duke and Earl of Sutherland, heir of entail in possession of the Estate and Country of Reay, to himself as an individual,—over the lands, Milns, Fishings, Teinds and others comprehending and constituting the Estate and Country of REAY (with the exception of the Barony of Farr), in County of Sutherland or in County of Caithness, viz., the Town and lands of RIBIGILL, and other lands and others (under exceptions) [see Minute No. 3, 31st Jan. 1906];—on Probate of the Last Will (containing a Gen. Convey.) of said Duke and Earl of Sutherland, dated 28th Jan. 1913, and three Codicils thereto, proved and regis-tered in Principal Probate Registry of H.M. High Court of Justice, conform to Grant of Probate, dated 1st Sept., and re-sealed in Commissary Court of the County of Edinburgh 10th Dec. 1913; with Warrant of Registration thereon, on behalf of said Trustees. Presented by Walter G. Ayton, Writer, Edinburgh. (See CAITHNESS.)

Lib. 48. 108.

Probate, dated 1st Sept., and re-sealed in Commissary Court of the County of Edinburgh 10th Dec. 1913; and another Writ; with Warrant of Registration thereon, on behalf of said Trustees. Presented by Walter G. Ayton, Writer, Edinburgh. (See Ross and Cromarty.) Lib. 48. 117.

36 (No. 1) Aug. 10. 1914. 10-10.30. Disch. by MARGARET JOHNSTONE or BELL, with consent of and by her husband JOHN BELL, Bank Agent, Dornoch, -disburdening of Bond (dated 1st, and recorded in this Register 2nd Mar. 1911) for £275, by Donald Mackenzie, Grocer and Wine Merchant, Dornoch,—Piece of ground, with Dwelling House and back Wing thereon, and Garden ground thereto attached [measuring 32 Feet  $4\frac{1}{2}$  inches in front and 140 Feet backwards], in EDER [ELDER] ROW, DORNOCH, being the subjects described in Disp. to Donald Mackenzie, recorded 24th Nov. 1910, and being part of House and Tenement of land and Yard adjoining called the PARSON of ASSINT'S MANSE, with Houses, Yards, &c., and Tenement of Houses and Yards contiguous thereto at the north entry to the Town of Dornoch, in Parish of Dornoch. Dated Aug. 4, 1914; with Warrant of Registration thereon, on behalf of said Donald Mackenzie. Transmitted by Post, and presented by Don. Stewart, Register of Sasines.

Lib. 48. 129.

(No. 2) Aug. 10. 1914. 10-10.30. Bond for £300, and Disp. in security, by DONALD MAC-KENZIE, Grocer and Wine Merchant, Dornoch-To John Lindsay Robertson, LL.D., H.M. Chief Inspector of Schools for Scotland, residing at Maybank, Inverness,—of (I.) Piece of ground, with Dwelling House and back Wing thereon, and Garden ground thereto attached, measuring 32 Feet 41 inches in front along ELDER ROW, DORNOCH, and 140 Feet backwards, and bounded at the south by Elder Row, being part of House and Tenement of land and Yard adjoining called the PARSON of ASSINT'S MANSE, with Houses, Yards, &c. thereto belonging, and Tenement of Houses and Yards contiguous thereto at the north entry to the Town of Dornoch (under reservation of a right of Passage), and (II.) 303 square Yards of ground, bounded on the south by Castle Street and on the north by St. Gilbert's Street, Dornoch, being part of the Earldom and Estate of Sutherland and the Country of Reay, all in Parish of Dornoch. Dated Aug. 3, 1914; with Warrant of Registration thereon, on behalf of said Grantee. Transmitted by Post, and presented by Don. Stewart, Register of Sasines.

Lib. 48. 131.

(No. 1) Aug. 13. 1914. 3-4. Bond for £140, and Disp. in security, by ADAM SUTHER-LAND, Saddler and Registrar, Lairg—To The Standard Pro-perty Investment Company, Limited, Edinburgh,—of 1356 square Yards of ground, with Buildings thereon, at LAIRG, bounded on the south or front by the Village Street or Public Road from Lairg to Rogart and on the west by a Road leading to the Lairg Church, being part of the Earldom and Estate of SUTHERLAND, in Parish of Lairg. Dated Aug. 8, 1914; with Warrant of Registration thereon, on behalf of said Company. Presented by Walter S. Drever, Writer, Edinburgh.

Lib. 48. 135.

39 (No. 1) Sept. 10. 1914. 10-10.30. Disch. by DONALD SUTHERLAND, sometime of Proncy House, Helmsdale, now Farmer, Proncy Dornoch,-discharging, to the extent of £250 remaining due, Bond (dated 1st, and recorded in this Register 6th Nov. 1906) for £400, by George Macdonald, retired Merchant, formerly Crofter, Lower Lairg, Lairg, and disburdening thereof,-the lands and others extending to 10 Acres 2 roods 32 poles, in Township of LOWER LAIRG, being the lands and others described in Disp. to said George Macdonald, recorded in this Register 11th Jan. 1896 (under exception of part previously disburdened). Dated Aug. 20, 1914; with Warrant of Registration thereon, on behalf of said George Macdonald. Transmitted by Post, and presented by Don. Stewart, Register of Sasines.

35(No. 2) Jul. 7. 1914. 2--3. Not. instrument, Trustees of the deceased CROMARTIE SUTHERLAND LEVESON GOWER, DUKE AND EARL OF SUTHERLAND, K.G.,-of, to the extent of £51,816, 15s. 10d., Bond (dated 20th, and recorded in this Register 31st Jan. 1906) for £72,659, 13s. 4d., by said Duke and Earl of Sutherland, heir of entail in possession of the Earldom and Estate of Sutherland, to himself as an individual,—over the EARLDOM AND ESTATE OF SUTHERLAND, in Counties of Sutherland and Ross and Cromarty (formerly in Counties of Sutherland and Ross), as described in Disp. and Deed of Entail by George Granville William Sutherland Leveson Gower, Duke and Earl of Sutherland, recorded in this Register (Counties of Sutherland and Ross) 5th Nov. 1878, and in which said lands and others are declared to be designed and known by said name of the Earldom and Estate of Sutherland (under exceptions);-on Probate of the Last Will (containing a Gen. Convey.) of said first mentioned Duke and Earl of Sutherland, dated 28th Jan. 1913, and three Codicils thereto, proved and registered in Principal Probate Registry of H.M. High Court of Justice, conform to Grant of

Lib. 48. 138.

40 (No. 2) Sept. 10. 1914. 10-10.30. Disp. by GEORGE MACDONALD, retired Merchant, formerly Crofter, Lower Lairg, Lairg-To James George Macdonald. Gamekeeper, Lairg,-of the lands and others, with Buildings and others thereon, in Township of LOWER LAIRG, being the lands and others described in Disp. to said Granter, recorded in this Register 11th Jan. 1896 [see Minute No. 5, 11th Jan. 1896] (under exception of the Field in said Township, No. 4 on Plan,

2

annexed to said last mentioned Disp.). Dated Sept. 2, 1914; with Warrant of Registration thereon, on behalf of said Grantee. Transmitted by Post, and presented by Don. Stewart, Register of Sasines.

Lib. 48. 139.

41 (No. 3) Sept. 10. 1914. 10-10.30. Bond for £60, and Disp. in security, by GEORGE MACDONALD, retired Merchant, formerly Crofter, Lower Lairg, Lairg.—To James George Macdonald, Gamekeeper, Lairg,—of Piece of land on which SHIN HOUSE and others are erected, at LOWER LAIRG, bounded on the south by the Public Road from Lairg to Shinness, with Buildings thereon, being part of the lands and others [in Township of Lower Lairg] in Parish of Lairg, described in Disp. to said Granter, recorded in this Register 11th Jan. 1896, with right of access to and from Shin House, by a Road or Passage on Property disponed to Thomas Gunn Bannerman. Dated Sept. 2, 1914; with Warrant of Registration thereon, on behalf of said Grantee. Transmitted by Post, and presented by Don. Stewart, Register of Sasines.

Lib. 48. 141.

11 - 12.42(No. 1) Sept. 23. 1914. Deed of Restriction,-whereby (I.) Trustees of the deceased Sir JOHN WATSON, Bart., of Earnock and Neilsland, Lanarkshire, -disburden, to the extent of £10,000, of Bond (dated 13th, and recorded in this Register 18th Feb. 1895) for £25,000, by the deceased Cromartie Sutherland Leveson Gower, Duke and Earl of Sutherland, to Trustees of James Stewart; (II.) Trustees of the late HENRY CHRISTIAN LOBNITZ, Shipbuilder and Engineer, Renfrew,—disburden, to the extent of £10,000, of said Bond for £25,000; (III.) ROBERT GIBSON MILLER, M.D., Glasgow,—disburdens, to the extent of £5000, of Bond (dated 13th, and recorded in this Register 18th Feb. 1895) for £15,000, by said Cromartie, Duke and Earl of Sutherland, to Trustees of Robert Miller; (IV.) ELIZA PATERSON MILLER residing at 1 Lilybank Terrace, Hillhead, Glasgow,-disburdens, to the extent of £5000, of said Bond for £15,000; and (V.) Mar. Con. Trustees of CHARLES EMIL SALVESEN of Goravon, Muiravonside, Stirlingshire, sometime Major in the Corps of Royal Engineers, now retired, and AGNES WINGATE MILLER or SALVESEN,—disburden, to the extent of £5000, of said Bond for £15,000,—the following parts of the Earldom and Estate of SUTHERLAND, viz., (1) subjects and others 2 Acres 2 roods 35 poles 12 yards of ground, with Wool Mills, &c. thereon], in Village of BRORA, being the subjects and others described in Disp. to Thomas Murray Hunter, Woollen Manufacturer, Brora, recorded in this Register 16th Jul. 1912 [see Minute No. 37, 16th Jul. 1912]; (2) the dominium utile of Piece of ground [3534 square Yards], at Pittentrail, Rogart, being the subjects and others described in Feu Ch. to Elizabeth Mackay Ross or Mackay, wife of Alexander Mackay, Pittentrail Inn, Rogart, recorded in this Register 12th May 1913 [see Minute No. 21, 12th May 1913]; (3) the dominium utile of Piece of ground [3035 square Yards], in Royal Burgh of Dornoch, being the subjects and others described in Feu Ch. to Robert Ross Johnstone, Chemist, Dornoch, recorded in this Register 17th May 1913 [see Minute No. 30, 17th May 1913]; (4) the dominium utile of subjects and others [(1) 4 Acres 1 rood, and (2) 1317 square Yards], at Lairg, being the subjects and others described in Feu Disp. to William Wallace, Hotelkeeper, Lairg, recorded in this Register 30th Jun. 1913 [see Minute No. 40, 30th Jun. 1913]; (5) the dominium directum of Lot of ground in Castle Street, Dornoch, being the subjects and others described in Disp. to Trustees for the Congregation of the Parish of Dornoch belonging and adhering to the Church of Scotland, recorded in this Register 22nd May 1913 [see Minute No. 31, 22nd May 1913]; and (6) the lands and Barony or reputed Barony of Assint or Assin, as well the dominium directum as the inium utile, or as regards parts which have been feued out and of which the dominium utile does not belong to George Granville Sutherland Leveson Gower, Duke and Earl of Sutherland, both the over-Superiority and the immediate or mid-Superiority thereof, and which lands and Barony, so far as regards the *dominium directum* are described in Disp. and Deed of Entail by said Cromartie, Duke and Earl of Sutherland, recorded in this Register 16th Sept. 1909, as the lands and Barony or reputed Barony of Assint or Assin, comprehending the Towns, lands and others after mentioned, viz., Glenlerach, Nedd, Drumpach, Culkein, Sayne, Unlapool, Cromald, Auld-neachie, Elphin, Knockan, Leadbegg and Miln thereof, Leadmore. Riencreich, Stronchrubie, Douchlash, Drumswardalen, Knockneach, Inverkirkhag, Culacks, Fillin, Inver, Baddidarroch, Airdrow, Torbreck, Assintbeg, Lochbainick, Auchmelvich, Clashmore, Bracklich, Oldinnie and the Islands of Ellandura and Ellanchrona pertaining thereto, Stoir, Cleschtoll, Clashneshir and Miln of same, Auchnacarnan, Ardvair, Rientrade, Auchmore, with Triemore and Toulheargan as Pendicles thereof. Cullin Camore, two Tribegs, Inchnadamph and Edrachalda and Miln of same, and Milns, Miln lands, Salmon and other Fishings as well in Salt as in Fresh Waters, Bays, Harbours, &c. of said ancient or reputed Barony of Assint or Assin, in

Parish of Assint, with Teinds, and, so far as regards the dominium utile thereof, are described in said Disp and Deed of Entail as the lands and Barony or reputed Barony of Assint or Assin, comprehending the Towns, lands and others after mentioned, viz., Glenlerach, Nedd, Trumpack, Culkein, Ulbonny, Unlapoll, Cromald, Andneachie, Elphin, Knockan, Leadbeg and Miln thereof, Leadmore, Riencreich, Stronchrubie, Douchlash, Drumswardalen, Knockineach, Inverkirkhag, Culacks, Fillin, Inverbadidaroch, Airdraw, Torbreck, Assintbeg, Lochbamich, Auchincloich, Clashmore, Bracklich, Oldinnie and Islands of Ellandura and Ellanchrona belonging to same, Stoir, Clachtoll, Clashneshie and Mill thereof, Auchnacarnoch, Ardvair, Rientrade, Auchmore, with Tuimore and Poulheargan, being Pendicles of same, Cullin Camore, two Tubegs, Inchnadamph and Edra-chalda, and Miln thereof, and Mills, Miln lands, &c. of same, and Salmon and other Fishings in Salt or Fresh Waters, Creeks, Havens, Harbours, &c. of said old and reputed Barony of Assint, in Parish of Assynt, with Teinds, and, including the Islands Meall Mhor and Meall Beag at present let to the Tenant of Drumbeg Inn, being the lands and others, so far as in Parish of Assynt, conveyed to John William Stewart, Railway Contractor, Vancouver, conform to (1) Disp. recorded in this Register 30th Apr. 1913, and (2) Disp. recorded in this Register 15th May 1914,—and said respective Granters of said Deed of Restriction restrict the security constituted by said Bonds to the lands and others therein contained other than those now and previously disburdened. Dated Jul. 23, 25, 28, 29 and 31 and Aug. 4, 5, 7, 12, 14, 15, 17, 20 and 26, 1914; with Warrant of Registration thereon, on behalf of George Granville Sutherland Leveson Gower, Duke and Earl of Sutherland. Presented by Wm. Yeaman, Writer, Edinburgh.

Lib. 48. 144.

(No. 2) Sept. 23. 1914. 11 - 1243Deed of Restriction by Trustees of the deceased CROMARTIE SUTHERLAND LEVESON GOWER, DUKE AND EARL OF SUTHERLAND, K.G.,-disburdening of (I.), to the extent of £51,816, 15s. 10d., Bond (dated 20th, and recorded in this Register 31st Jan. 1906) for £72,659, 13s. 4d., by said Duke and Earl of Sutherland, sometime heir of entail in possession of the Earldom and Estate of Sutherland, to himself as an individual,---the following parts of the Earldom and Estate of SUTHERLAND, viz., (1) subjects and others [2 Acres 2 roods 35 poles 12 yards of ground, with Wool Mills, &c. thereon], in Village of BRORA, being the subjects and others described in Disp. to Thomas Murray Hunter, Woollen Manufacturer, Brora, recorded in this Register 16th Jul. 1912 [see Minute No. 37, 16th Jul. 1912], (2) the dominium utile of Piece of ground [3534 square Yards] at Pittentrail, Rogart, being the subjects and others described in Feu Ch. to Elizabeth Mackay Ross or Mackay, wife of Alexander Mackay, Pittentrail Inn, Rogart, recorded in this Register 12th May 1913 [see Minute No. 21, 12th May 1913], (3) the dominium utile of Piece of ground [3035 square Yards], in Royal Burgh of Dornoch, being the subjects and others described in Feu Ch. to Robert Ross Johnstone, Chemist, Dornoch, recorded in this Register 17th May 1913 [see Minute No. 30, 17th May 1913], (4) the dominium utile of subjects and others [(1) 4 Acres 1 rood, and (2) 1317 square Yards] at Lairg, being the subjects and others described in Feu Disp. to William Wallace, Hotelkeeper, Lairg, recorded in this Register 30th Jun. 1913 [see Minute No. 40, 30th Jun. 1913], (5) the dominium directum of Lot of ground in Castle Street, Dornoch, being the subjects and others described in Disp. to Trustees for the Congregation of the Parish of Dornoch belonging and adhering to the Church of Scotland, recorded in this Register 22nd May 1913 [see Minute No. 31, 22nd May 1913], and (6) the lands and Barony or reputed Barony of Assint or Assin, as well the dominium directum as the dominium utile, or as regards parts which have been feued out and of which the dominium utile does not belong to George Granville Sutherland, Duke and Earl of Sutherland, both the over-Superiority and the immediate or mid-Superiority thereof, and which lands and Barony, so far as regards the dominium directum are described in Disp. and Deed of Entail by said Cromartie, Duke and Earl of Sutherland, recorded in this Register 16th Sept. 1909, as the lands and Barony or reputed Barony of Assint or Assin, comprehending the Towns, lands and others after mentioned, viz., Glenlerach, Nedd, Drumpach, Culkein, Sayne, Unlapool, Cromald, Auldneachie, Elphin, Knockan, Leadbegg and Miln thereof, Leadmore, Riencreich, Stronchrubie, Douchlash, Drumswardalen, Knockneach, Inverkirkhag, Culacks, Fillin, Inver, Baddidarroch, Airdrow, Torbreck, Assintbeg, Lochbainick, Auchmelvich, Clashmore, Bracklich, Oldinnie and the Islands of Ellandura and Ellanchrona pertaining thereto, Stoir, Cleschtoll, Clashneshir and Miln of same, Auchnacarnan, Ardvair, Rientrade, Auchmore, with Triemoir and Toulheargan as Pendicles thereof, Cullin Camore, two Tribegs, Inchnadamph and Edrachalda and Miln of same. and Milns, Miln lands, Salmon and other Fishings as well in Salt as in Fresh Waters, Bays, Harbours, &c. of said ancient or reputed Barony of Assint or Assin, in Parish of Assint, with Teinds, and so far as regards the dominium utile thereof, are described in said Disp. and Deed of Entail as the lands and Barony or reputed Barony of Assint or Assin, comprehending the Towns, lands and others after mentioned, viz., Glenlerach,

1

the statestate a state

Nedd, Trumpack, Culkein, Ulbonny, Unlapoll, Cromald, Aldneachie [Andneachie], Elphin, Knockan, Leadbeg and Miln thereof, Leadmore, Riencreich, Stronchrubie, Douchlash, Drumswardalen, Knockineach, Inverkirkhag, Culacks, Fillin, Inverbadidaroch, Airdraw, Torbreck, Assintbeg, Lochbamich, Auchincloich, Clashmore, Bracklich, Oldinnie and Islands of Ellandura and Ellanchrona belonging to same, Stoir, Clachtoll, Clashneshie and Mill thereof, Auchnacarnoch, Ardvair, Rientrade, Auchmore, with Tuimore and Poulheargan, being Pendicles of same, Cullin Camore, two Tubegs, Inchnadamph and Edrachalda, and Miln thereof, and Mills, Miln lands, &c. of same, and Salmon and other Fishings in Salt or Fresh Waters, Creeks, Havens, Harbours, &c. of said old and reputed Barony of Assint, in Parish of Assint, with Teinds, and, including the Islands Meall Mhor and Meall Beag at present let to the Tenant of Drumbeg Inn, being the subjects and others, so far as in Parish of Assynt, conveyed to John William Stewart, Railway Contractor, Vancouver, conform to (1) Disp., recorded in this Register 30th Apr. 1913, and (2) Disp., recorded in this Register 15th May 1914, and (II.) Bond (dated 20th, and recorded in this Register 31st Jan. 1906) for £7314, 18s. 8d., by said first mentioned Duke and Earl of Sutherland, heir of entail in possession of the Estate and Country of Reay, to himself as an individual, the following parts of said Country of REAY, viz., (1) the *dominium utile* of Lot of ground [8470 square Yards] at TON-GUE, being the subjects and others described in Feu Ch. to Robert Garden jun., Merchant, Tongue, recorded in this Register 1st Aug. 1911 [see Minute No. 46, 1st Aug. 1911], and (2) lands and others in Parish of Eddrachilles, with the Islands along the Sea boundary properly belonging to the portion of the Mainland disburdened (the Islands in Loch Glencoul and Loch Beag, but not including the Island Eilean-a-Chumhainn in Loch Beag, included in said lands disburdened, being those to the south of the media fila of these Lochs), with the Foreshore of the lands disburdened so far as said Granters hold same in security, and the Salmon Fishings in the Rivers and Waters within the boundaries of said lands and in said Loch Beag and Loch Glencoul ex adverso of said portion of the Mainland and to the south of the media fila of said Lochs; with joint right to the Salmon and other Fishings in the fresh Water Lochs, Rivers and Streams which form or are part of said boundaries (under declaration that where said boundaries are or touch any fresh Water Loch, River or Stream, the boundary shall include the solum ex adverso of the boundary to the medium filum of such Loch, River or Stream), with Teinds, being the lands and others, in Parish of Eddrachilles, disponed to said John William Stewart, conform to said Disp., recorded 30th Apr. 1913 [see Minute No. 19, 30th Apr. 1913],—and restricting the securities constituted by said Bonds to the lands and others therein contained not disburdened. Dated Jul. 31 and Aug. 5 and 10, 1914; with Warrant of Registration thereon, on behalf of George Granville Sutherland Leveson Gower, Duke and Earl of Sutherland. Presented by Wm. Yeaman, Writer, Edinburgh.

Lib. 48. 158.

(No. 1) Oct. 2. 1914. 10 - 10.30.44 Disch. by Trustees of the late CHARLES MACLEAN, Draper, Golspie,—disburdening of (I.) Bond (dated 16th, and recorded in this Register 23rd Feb. 1904) for £150, and (II.) Bond (dated 7th, and recorded in this Register 15th May 1907) for £100, both by George Bruce, Baker and Grocer, Helmsdale, to Georgiana Amy Cox or Murray,—Piece of ground, with Build-ings thereon, bounded on the south east by and extending 100 Feet along LILLESHALL STREET, HELMSDALE, and on the north east by and extending 46 Feet along SUTHER-LAND STREET, being part of the Earldom and Estate of SUTHERLAND, in Parish of Kildonan. Dated Sept. 29, 1914; with Warrant of Registration thereon, on behalf of said George Bruce. Transmitted by Post, and presented by Don. Stewart, Register of Sasines.

Lib. 48. 168.

TOUN REED or BUCKLEY, who resided at Ardassie, Brora, widow (sometime designed as of Rossal, Inverness),--of 11 Acre of ground at EAST BRORA, bounded on the south or south west by a new Road and on the south east by Brora Links, being part of the Earldom and Estate of SUTHERLAND, in Parish of Clyne; ---on Gen. Trust Disp. and Settl., dated 12th Jun. 1909, and Codicil thereto, by said Mary Thomasina Houstoun Reed or Buckley; and another Writ; with Warrant of Registration thereon, on behalf of said Trustees. Transmitted by Post, and presented by Don. Stewart, Register of Sasines.

Lib. 48. 174.

(No. 1) Oct. 29. 1914. 472--3.Deed of Restriction by Mar. Con. Trustees of Sir DANIEL COOPER, Bart., sometime named and designed Daniel Cooper of 6 de Vere Gardens, Kensington, County of Middlesex, and Dame HARRIET GRANT SUTTIE or COOPER -- disburdening, to the extent of £10,000, of Bond (dated 20th, and recorded in this Register 31st Jan. 1906) for £72,659, 13s. 4d., by the now deceased Cromartie Sutherland Leveson Gower, Duke and Earl of Sutherland, K.G., as heir of entail in possession of the Earldom and Estate of Sutherland, to himself as an individual,—the following parts of the Earldom and Estate of SUTHERLAND, viz., (1) subjects and others [2 Acres 2 roods 35 poles 12 yards of ground, with Wool Mills, &c. thereon], in Village of BRORA, being the subjects and others described in Disp. to Thomas Murray Hunter, Woollen Manufacturer, Brora, recorded in this Register 16th Jul. 1912 [see Minute No. 37, 16th Jul. 1912], (2) the dominium utile of Piece of ground [3534 square Yards] at Pittentrail, Rogart, being the subjects and others described in Feu Ch. to Elizabeth Mackay Ross or Mackay, wife of Alexander Mackay, Pittentrail Inn, Rogart, recorded n this Register 12th May 1913 [see Minute No. 21, 12th May 1913], (3) the *dominium utile* of Piece of ground [3035 square Yards], in Royal Burgh of Dornoch, being the subjects and others described in Feu Ch. to Robert Ross Johnstone, Chemist, Dornoch, recorded in this Register 17th May 1913 [see Minute No. 30, 17th May 1913] (4) the dominium utile of subjects and others [(1) 4 Acres 1 rood, and (2) 1317 square Yards] at Lairg, being the subjects and others described in Feu Disp. to William Wallace. Hotelkeeper, Lairg, recorded in this Register 30th Jun. 1913 [see Minute No. 40, 30th Jun. 1913] (5) the dominium directum of Lot of ground in Castle Street, Dornoch being the subjects and others described in Disp. to Trustees for the Congregation of the Parish of Dornoch belonging and adhering to the Church of Scotland recorded in this Register 22nd May 1913 [see Minute No. 31, 22nd May 1913], and (6) the lands and Barony or reputed Barony of Assint or Assin, as well the dominium directum as the dominium utile, or as regards parts which have been feued out and of which the dominium utile does not belong to George Granville Sutherland, Duke and Earl of Sutherland, both the over-Superiority and the immediate or mid-Superiority thereof, and which lands and Barony, so far as regards the dominium directum are described in Disp. and Deed of Entail by said Cromartie, Duke and Earl of Sutherland, recorded in this Register 16th Sept. 1909, as the lands and Barony or reputed Barony of Assint or Assin, comprehending the Towns, lands and others after mentioned, viz., Glenlerach, Nedd, Drumpach, Culkein, Sayne, Un'apool, Cromald, Auldneachie, Elphin, Knockan, Leadbegg and Miln thereof, Leadmore, Riencreich, Stronchrubie, Douchlash, Drumswardalen, Knockneach, Inverkirkhag, Culacks, Fillin, Inver Baddidarroch, Airdrow Torbreck, Assintbeg, Lochbainick, Auchmelvich, Clashmore, Brack lich, Oldinnie and the Islands of Ellandura and Ellanchrona pertaining thereto, Stoir, Cleschtoll, Clashneshir and Miln of same, Auchnacarnan, Ardvair, Rientrade, Auchmore, with Triemoir and Toulheargan, as Pendicles thereof, Cullin Camore, two Tribegs, Inchnadamph, and Edrachalda and Miln of same, and Milns, Miln lands, Salmon and other Fishings as well in Salt as in Fresh Waters, Bays, Harbours, &c. of said ancient or reputed Barony of Assint or Assin, in Parish of Assint, with Teinds, and so far as regards the dominium utile thereof, are

10-10.30. 45(No. 1) Oct. 8. 1914. Bond for £1000 by LOVELACE SERJEANTSON of Brora, and Disp. in security by his wife ZOE MARGUERITE OWSTON or SERJEANTSON, with consent of and by him -To Trustees under Indenture of Settlement between Elizabeth Buckley (afterwards wife of the Rev. James Jordan Serjeantson) and Edward Akroyd, Edward John Ridgway and Henry Akroyd Ridgway,—of 2347 square Yards of ground, with Dwelling House thereon, at EAST BRORA, BRORA, bounded on the south east partly by ground feued to Elizabeth Buckley or Serjeantson, being part of the Earldom and Estate of SUTHERLAND, in Parish of Clyne. Dated and ratified Aug. 31, 1914; with Warrant of Registration thereon, on behalf of said Grantees. Transmitted by Post, and presented by Don. Stewart, Register of Sasines.

Lib. 48. 170.

(No. 1) Oct. 16, 1914. 46 10-10.30. Not. Instrument, Trustees of MARY THOMASINA HOUS-

described in said Disp. and Deed of Entail as the lands and Barony or reputed Barony of Assint or Assin, comprehending the Towns lands and others after mentioned, viz., Glenlerach, Nedd, Trumpack, Culkein, Ulbonny, Unlapoll, Cromald, Aldneachie [Andneachie], Elphin, Knockan, Leadbeg and Miln thereof, Leadmore, Riencreich, Stronchrubie, Douchlash, Drumswardalen, Knockineach, Inverkirkhag, Culacks, Fillin, Inverbadidarroch, Airdraw, Torbreck, Assintbeg, Lochbamich, Auchincloich, Clashmore, Bracklich, Oldinnie and Islands of Ellandura and Ellanchrona belonging to same, Stoir, Clach-toll, Clashneshie and Mill thereof Auchnacarnoch, Ardvair, Rientrade, Auchmore, with Tuimore and Poulheargan, being Pendicles of same, Cullin Camore, two Tubegs, Inchnadamph and Edrachalda, and Miln thereof, and Mills, Miln lands, &c. of same, and Salmon and other Fishings in Salt or Fresh Waters, Creeks, Havens, Harbours, &c. of said old and reputed Barony of Assint, in Parish of Assint, with Teinds, and including the Islands Meall Mhor and Meall Beag at present let to the Tenant of Drumbeg Inn, being the subjects and others, so far as in Parish of Assynt, conveyed to John William Stewart, Railway Contractor, Vancouver, conform to (1) Disp., recorded in this Register 30th Apr. 1913, and (2) Disp., recorded in this Register

Writer, Edinburgh.

15th May 1914,—and restricting the securities constituted by said Bond, so far as held by said Mar. Con. Trustees, to the lands and others therein contained not disburdened. Dated Aug. 10 and 13, 1914; with Warrant of Registration thereon, on behalf of George Granville Sutherland Leveson Gower, Duke and Earl of Sutherland. Presented by Wm. Yeaman, Writer, Edinburgh.

Lib. 48. 176.

48 (No. 1) Nov. 4. 1914. 10—10.30. Bond for £200, and Disp. in security, by GEORGE MACKAY, sometime Schoolmaster, Eday, Orkney, and now of West Clyne, Brora — To Executrices of the Rev. John Stevenson, LL.D., Minister of Glamis, Forfarshire,—of 711 square Yards of ground, with Buildings thereon, bounded on the south or front by CLYNELISH ROAD, BRORA, being part of the Earldom and Estate of SUTHERLAND, in Parish of Clyne. Dated Nov. 2, 1914; containing Clause of Direction; with Warrant of Registration thereon, on behalf of said Grantees. Transmitted by Post, and presented by Don. Stewart, Register of Sasines.

Lib. 48. 184.

(No. 1) Nov. 6. 1914. 49 1 - 2. Deed of Restriction,—whereby (First) EILEEN GWLADYS, DUCHESS OF SUTHERLAND (formerly MARCHIONESS OF STAFFORD), with consent of her husband George Granville Sutherland Leveson Gower, Duke and Earl of Sutherland (formerly Marquess of Stafford),---disburdens of Bond of Annuity (dated 11th, and recorded in this Register 30th Jul. 1912) for an annuity of £4000, by said Duke, with consent of the now deceased Cromartie Sutherland Leveson Gower, Duke and Earl of Sutherland, K.G., and (Second) Trustees for the younger children of the marriage between said first mentioned Duke and Duchess, or of any other subsequent marriage to be contracted by him and the issue per stirpes of any child predeceasing, -disburden of Bond of Provision (dated 6th Jun. and 4th Jul., and recorded in this Register 7th Sept. 1912) for £60,000, by said first mentioned Duke, with consent of said Cromartie, Duke and Earl of Sutherland,---the lands and Barony or reputed Barony of ASSINT or ASSIN (excepting a portion thereof previously sold to John William Stewart, Railway Contractor, Vancouver), being part of the Earldom and Estate of Sutherland and the Country of Reay, in Parish of Assynt, being the lands and others described in Disp. to said John William Stewart, recorded in this Register 15th May 1914, and (Third) said Duchess, with consent foresaid,-restricts the security constituted by said Bond of Annuity, and said Trustees restrict the security constituted by said Bond of Provision,-to the lands and others contained in said Bond of Annuity and Bond of Provision respectively, other than those now and previously disburdened. Dated Sept. 5, 10 and 20 and Oct. 29, 1914; with Warrant of Registration thereon, on behalf of said first mentioned Duke. Presented by Wm. Yeaman, Solicitor, Edinburgh.

#### Lib. 48. 187.

50 (No. 1) Nov. 9. 1914. 10-10.30. Disch. by PETER KEITH, Solicitor, Thurso,—disburdening of Bond (dated 10th, and recorded in this Register 17th Mar. 1910) for £1000, by Lovelace Serjeantson of Brora, and his wife Zoe Marguerite Owston or Serjeantson,—2347 square Yards of ground at EAST BRORA, BRORA, bounded on the south east partly by ground feued to Elizabeth Buckley or Serjeantson [being part of the Earldom and Estate of SUTHERLAND, in Parish of Clyne]. Dated Jan. 30, 1914; with Warrant of Registration thereon, on behalf of said spouses. Transmitted by Post, and presented by Don. Stewart, Register of Sasines.

Lib. 48. 192.

Arable lands of Mains of Spenziedale now called Spinningdale, on the east side of said Burn, (3) 2 Acres 2 roods 29 falls of the Arable lands in occupation of . . . . . Miller, (4) additional part of the lands of Spenziedale now called Spinningdale, consisting of 6 Acres 38 falls, to the eastward of said Mains, 8 Acres 1 rood 31 falls of Pasture ground, and 7 Acres 26 falls of natural Woods extending in whole to 47 Acres 2 roods 21 falls, with the Mill of Spenziedale thereon, all bounded on south by the Kyle or Firth of Dornoch, on the north partly by the Road from Dornoch to Bonar by Loch Migdale and on the east partly by the Bay of Spinningdale, with Minerals, in Parish of Creich, with right to the Water of Loch Migdale, on the lands and Estate of Skibo, and to the Mill Dam of the Corn Mill and Mill Streams, and privilege of Moss from Mosses in Estate of Pulrossie, and right to Shores and to Stones from the lands of Pulrossie, Spenziedale or the Estate of Skibo, &c. Dated Nov. 6 and 7, 1914; with Warrant of Registration thereon, on behalf of said Assignees. Presented by G. A. P. Balfour,

Lib. 49. 3.

52 (No. 1) Nov. 13. 1914. 10—10.30. Disp. by Trustees of the late MARY THOMASINA HOUS-TOUN REED or BUCKLEY, who resided at Ardassie, Brora, widow (sometime designed as of Rossal, Inverness)—To Ellerington William Buckley of the Public Works Department, Egypt,—of  $1\frac{1}{2}$  Acres of ground, with House, known as "ARD-ASSIE" &c. thereon, at EAST BRORA, bounded on the south or south west by a new Road and on the south east by Brora Links, being part of the Earldom and Estate of SUTHERLAND, in Parish of Clyne. Dated Oct. 6 and 12 and Nov. 9, 1914; with Warrant of Registration thereon, on behalf of said Grantee. Transmitted by Post, and presented by Don. Stewart, Register of Sasines.

Lib. 49. 10.

53 (No. 2) Nov. 13. 1914. 10—10.30. Disp. by ELLERINGTON WILLIAM BUCKLEY of the Public Works Department, Egypt—To Donald Mackay and Alexander Neil Macdonald, Solicitors, Thurso. as Trustees and Trustee for their Firm of Mackay & Macdonald, Solicitors there,—of the subjects in the immediately preceding Minute. Dated Nov. 9, 1914; with Warrant of Registration thereon, on behalf of said Grantees. Transmitted by Post, and presented by Don. Stewart, Register of Sasines.

Lib. 49. 14.

(No. 1) Nov. 18. 1914. 11 - 12Disp. by Trustees of the deceased WILLIAM DONALDSON, Merchant, Brora, with consent of his children Alexander Donaldson residing in Toronto, Canada, Jane Hood Donaldson residing in Brora, William Peter Donaldson, Portland, Oregon, U.S.A., Charles Hood Donaldson, 11 Braeside Street off New City Road, Glasgow, and Edwin Donaldson, Brora-To Jessie Gilchrist or Donaldson residing at Sea View, Brora, widow of said William Donaldson,-of 4998 square Feet of ground, with Buildings thereon, bounded on the east or front by the Parliamentary Road from Brora to Helmsdale and on the south by the Roadway from said Parliamentary Road to Brora Works, forming part of the Earldom and Estate of SUTHERLAND, in Parish of Clyne. Dated Aug. 22, Sept. 7, 21 and 22 and Oct. 1, 14 and 21, 1914; with Warrant of Registration thereon, on behalf of said Grantee. Transmitted by Post, and presented by Don. Stewart, Register of Sasines.

Lib. 49. 15.

55 (No. 1) Nov. 20. 1914. 11-12. Disch. by JAMES HAMILTON THOMSON, V.S., Golspie,--

(No. 1) Nov. 12. 1914. 51Assig. by Trustees of the late WILLIAM COLQUHOUN, who resided at Rossdhu, Luss-To Trustees under Ante-Nupt. Disp. and Assig. in Trust by Jane Georgina Gilchrist or Lyon, wife of Alexander Lyon residing at 18 St. Leonards Terrace, Chelsea,-of, to the extent of £1500, Bond (dated 4th, 6th and 10th Apr., and recorded in this Register 13th May 1895) for £2400, by Trustees of the late John Reoch Gilchrist of Ospisdale, to Arthur George Witherby,-and also the following lands and others of which said Jane Georgina Gilchrist or Lyon is the present Proprietrix, viz., (I.) the Town and lands of HOSPIS-DALE or OSPISDALE, with Mill, Mill lands, &c. and the Pendicle called Reaninish, (II.) Town and lands of Ardens, with Mill, Mill lands, &c., in Parish of Creich, and (III.) parts of the lands of Spinningdale, being part of the Estate of Pul-rossie, consisting of the following Parcels, viz., (1) 7 Acres 3 roods 21 falls of the Arable lands of Balnastrone, on the west side of the Burn of Spenziedale, (2) 15 Acres 32 falls of the disburdening of Bond (dated 3rd and 4th, and recorded in this Register 6th Jul. 1912) for £100, by Margaret Murray residing at West End, Brora, and by Georgina Ann Murray, with consent of her husband Grant Murray, Joiner and Builder, Brora,—3234 square Feet of ground, with Buildings thereon, on the north side of the Parliamentary Road passing through Brora, being part of the Earldom and Estate of SUTHERLAND, in Burgh of Regality of BRORA and Parish of Clyne. Dated Nov. 9, 1914; with Warrant of Registration thereon, on behalf of said Margaret Murray and Georgina Ann Murray. Transmitted by Post, and presented by Don. Stewart, Register of Sasines.

****		10
Lib.	49.	19.
LUV.	TU.	

56 (No. 2) Nov. 20. 1914. 11-12. Not. Instrument, MARGARET JOHNSON or BELL, wife of John Bell, Bank of Scotland House, Dornoch, and only child of the deceased Margaret Logan or Johnson, widow, sometime of Abden, Dornoch, thereafter residing at Bank of Scotland House aforesaid,—of Bond (dated 15th, and recorded in this Register 26th Feb. 1910) for £300, by Neil MacKay, Baker and Confectioner, Brora,—over 1555 square Yards of ground, with Buildings thereon, bounded on the north east by GOWER STREET, BRORA, being part of the Earldom and Estate of SUTHERLAND, in Parish of Clyne;—on Extract Last Will and Testament (containing a Gen. Convey.), dated 25th Sept. 1905, and registered in Books of Council and Session 23rd Oct. 1914, by said Margaret Logan or Johnson; with Warrant of Registration thereon, on behalf of said Margaret Johnson or Bell. Transmitted by Post, and presented by Don. Stewart, Register of Sasines.

Lib. 49. 21.

57 (No. 1) Nov. 26. 1914. 10–10.30. Disp. by JESSIE GILCHRIST or DONALDSON residing at Seaview, Brora, widow -To Peter Stuart, Distillery Manager, Clynelish, Brora,—of 4998 square Feet of ground, with Buildings thereon, bounded on the east or front by the Parliamentary Road from BRORA to Helmsdale and on the south by the Roadway from said Road to Brora Works, forming part of the Earldom and Estate of SUTHERLAND, in Parish of Clyne. Dated Nov. 20, 1914; with Warrant of Registration thereon, on behalf of said Grantee. Transmitted by Post, and presented by Don. Stewart, Register of Sasines.

Lib. 49. 23.

58 (No. 1) Dec. 30. 1914. 10-10.30. Disch. by ANGUS PIRIE, Birch Cottage, Rogart,—disburdening of Bond (dated 24th, and recorded in this Register 26th Feb. 1909) for £464, 6s. 6d., by John Mackenzie, Baker, Pittentrail, Rogart,—the subjects and others described in said Bond [viz., 926 square Yards of ground, with Buildings thereon, at PIT-TENTRAIL, bounded on the north by the Public Road from Golspie to Lairg and on the east by the Public Road to Rogart Railway Station, being part of the Earldom and Estate of SUTHERLAND, in Parish of Rogart]. Dated Dec. 26, 1914; with Warrant of Registration thereon, on behalf of said John Mackenzie. Transmitted by Post, and presented by Don. Stewart, Register of Sasines. Lib. 49. 24.

59 (No. 2) Dec. 30. 1914. 11-12. Disch. by JOHN LINDSAY ROBERTSON, LL.D., H.M. Inspector of Schools, Inverness,—disburdening of Bond (dated 10th, and recorded in this Register 16th Nov. 1893) for £700, by the late John Leslie, sometime Sheriff Clerk of Sutherland57-61

shire, and who resided at Castle Street, Dornoch (therein designed Solicitor, Dornoch),—(I.) 1556<sup>1</sup>/<sub>3</sub> square Yards of ground, bounded on the front or north by the MAIN STREET of DORNOCH, and (II.) Lot of Garden ground, bounded on the north by and extending 43 Feet 9 inches along said Street, all in Parish of Dornoch. Dated Dec. 7, 1914; with Warrant of Registration thereon, on behalf of *Curator Bonis* to John Barclay Leslie, son of said John Leslie. Presented by Henry Cant, Writer, Edinburgh.

Lib. 49. 25.

60 (No. 3) Dec. 30. 1914. 11-12. Extract Decr. of Sp. Serv. by Sheriff of Chancery-Of JOHN BARCLAY LESLIE, Clerk, residing at "The Shack," Burrelton, Coupar Angus, as heir of his father John Leslie, who was sometime Sheriff Clerk of Sutherlandshire and resided at Castle Street, Dornoch (otherwise designed as Solicitor, Dornoch), —in (I.) Lot of Garden ground, bounded on the north by and extending 43 Feet 9 inches along the MAIN STREET of DORNOCH; (II.)  $1556\frac{1}{3}$  square Yards of ground, bounded on the front or north by said Street; and (III.) 632 square Yards of ground, bounded on the north by Castle Street, Dornoch, and on the west by a Road, being all parts of the Earldom and Estate of SUTHERLAND, in Parish of Dornoch. Dated 14th, and recorded in Chancery 15th Dec. 1914; with Warrant of Registration thereon, on behalf of said John Barclay Leslie. Presented by Henry Cant, Writer, Edinbu-gh.

Lib. 49. 28.

(No. 1) Dec. 31. 1914. 61 11 - 12.Bond for £600 by GEORGE JAMES CAMPBELL, Advocate, Sheriff Substitute of the Sheriffdom of Ross and Cromarty and Sutherland, at Dornoch, and Disp. in security by his wife JOHANNA CHALMERS or CAMPBELL, with consent of and by him-To John Lindsay Robertson, LL.D., H.M. Chief Inspector of Schools for Scotland, residing at May Bank, Inverness,-of the following subjects, with Buildings thereon, in Burgh of DORNOCH, viz., (I.) Piece of Garden ground, bounded on the north by and extending 43 Feet 9 inches along the MAIN STREET, and (II.)  $1556\frac{1}{3}$  square Yards of ground, bounded on the front or north by said Street, being parts of the Earldom and Estate of SUTHERLAND, in Parish of Dornoch. Dated and ratified Dec. 26, 1914; with Warrant of Registration thereon, on behalf of said Grantee. Transmitted by Post, and presented by Don. Stewart, Register of Sasines.

Lib. 49. 31.

3

EDINBURGH : PRINTED BY NEILL & COMPANY, LIMITED, FOR HIS MAJESTY'S STATIONERY OFFICE.

Wt. 9/23.-1914.-N. & Co., Ltd. Gp. VII.

## INDEX OF PERSONS.

### SUTHERLAND.

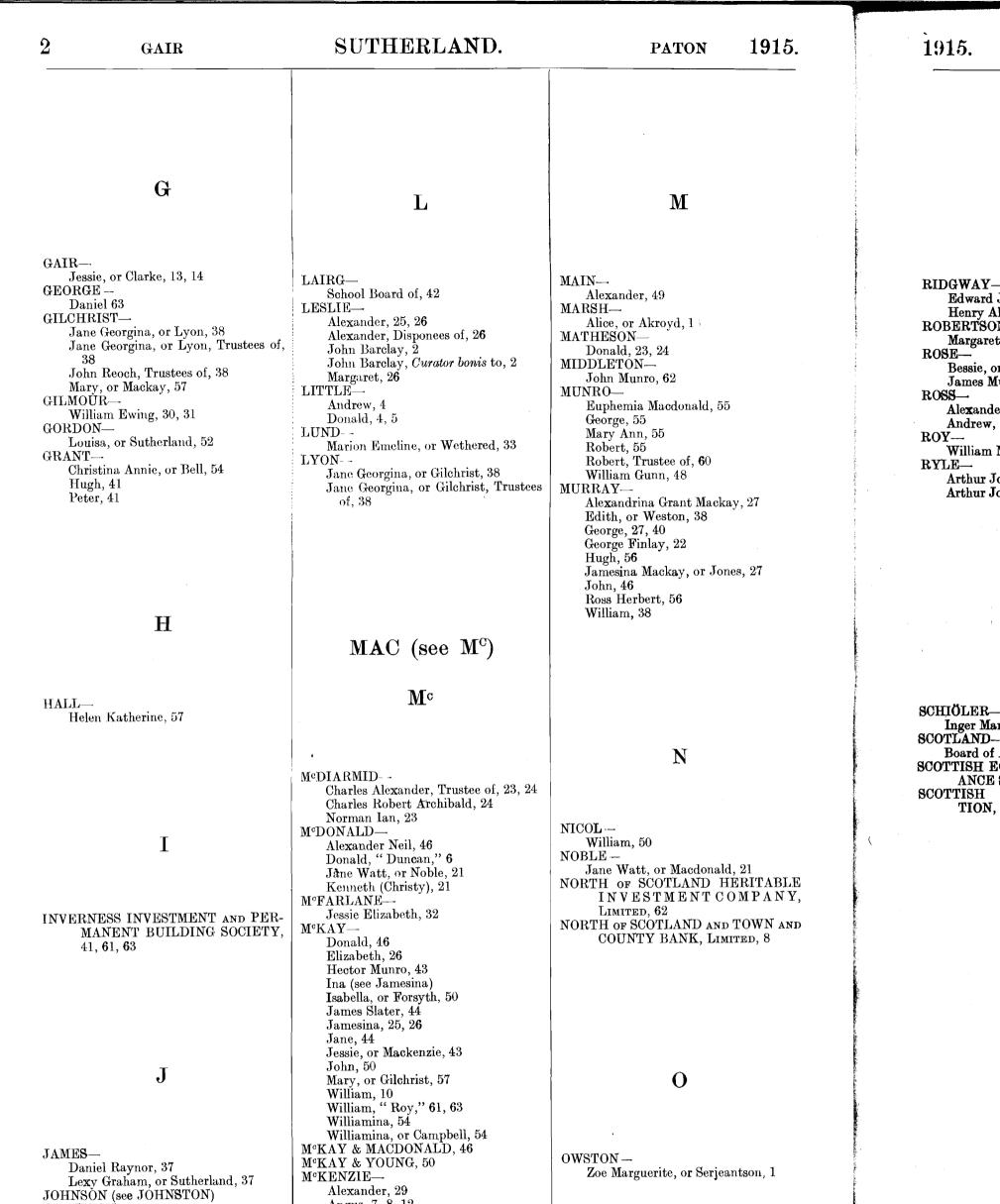
# 1915.

FREE GARDENERS

### ADAMS

BEY----Andrew Sutherland, 6 BOARD OF AGRICULTURE FOR SCOT-, LAND (see SCOTLAND, Board of Agriculture for) BONE David Boyd, 29 BOURHILL\_ D Jeannie Lennox, or Paton, 50 А BREMNER-Donald Duncan, 3 BRUCE-William, 47 DAVIDSON----BUCKLEY-Hugh, 59 ADAMS-Elizabeth, or Serjeantson, Trustees DORNOCH-William, 1 of, 1 Parish Council of, 9 AGRICULTURE FOR SCOTLAND-Ellerington William, 46 School Board of Parish of, 9 Board of (see SCOTLAND, Board of DUNCAN-Agriculture for) Donald Macdonald, 6 AITKEŇ-Margaret Craig, or Robertson, 60 Anne Louisa Gordon, or Torry, 20 DYKES-Anne Louisa Gordon, or Torry, Trus-Jean, or Struthers, Trustees of, 32 tees of, 20 Thomas, 32 AKROYD-Alice, or Marsh, 18 Edward, Trustees of, 1  $\mathbf{C}$ ARCHIBALD ARROL & SONS, LIMITED (see ARROL & SONS, LIMITED, Archibald) ARROL & SONS, LIMITED-CAMPBELL ---Archibald, 3, 52 Johanna, cr Chalmers, 2 John Robert, 31 F Williamma, or Mackay, 54 CARNEGIE-Andrew, 13, 14, 15 Louise, or Whitfield, 13, 14, 15 CHALMERS-FARR-School Board of Parish of, 36 Johanna, or Campbell, 2 FORBES-CHRISTY-В John, 7 Kenneth Macdonald, 21 CLARKE-FORSYTH-Andrew, 50 Jessie, or Gair, 13, 14 Isabella, or Mackay, 50 CLYNE-Church and Parish of, Trustees for, 6d FRASER-Elizabeth, 35, 45 Kirk Session of Parish of, 64 William, 53 COMMERCIAL BANK OF SCOTLAND, Robert James, 35 LIMITED, 12 CONGESTED DISTRICTS (SCOTLAND) William, Trustees of, 53 FREE GARDENERS FRIENDLY SO-CIETY-Highland Heath Lodge of the Aber-Christina Annie, or Grant, 54 COMMISSIONERS, 36 CREICH FREE CHURCH CONGREdeen District of British Order of George, 54 Margaret, or Johnson, 10, 40 GATION, 15 Ancient, 55 1

BEGG-BELL-



JOHNSON (see JOHNSTON) JOHNSTON— Margaret, or Bell, 10, 40 JONES— Jamesina Mackay, or Murray, 27 Perceval, 27 Pierce George (see Perceval)

Alexander, 29 Angus, 7, 8, 12 Catherine Harriet, or Sim, 43, 44 Hugh, 43, 44 Jessie, or Mackay, 43 Johan Isabella, 43 Johan Isabella, or Young, 43, 44 M°LEAN-Alexander, 39 Donald, 22 Neil, 39 M°LEOD-Donald, 32 Inger Marie, or Schiöler, 32 Robert Alexander, 32 M°PHERSON-William, 5

PATON – Jeannie Lennox, or Bourhill, 50

Ρ

Wt. 8/16.---

915.	
<u> </u>	

### SUTHERLAND.

3

SERJEANTSON-Elizabeth, or Buckley, Trustees of, 1 Lovelace, 1 Zoe Marguerite, or Owston, 1 SIM-Alexander, 44 Catherine Harriet, or Mackenzie, 43, 44 W SINCLAIR-R George, 20 SMITH-Alexander Patrick, 32 STRUTHERS-WATSON-Jean, or Dykes, Trustees of, 32 RIDGWAY-STUART---Bessie, or Rose, 11 Edward John, Trustees of, 1 Peter, 19 John, 58, 62 John Alexander, 58, 59, 62 John Murray (see John) Henry Akroyd, Trustees of, 1 SUTHERLAND-Alexander, 16, 17 Andrew, "Bey," 6 Donald, 7, 34 ROBERTSON-WESTON-Margaret Craig, or Duncan, 60 Edith, or Murray, 38 ROSE-George Andrew, 17 George Graham, 37 WETHERED-Bessie, or Watson, 11 Herbert Newton, 33 James Munro, 11 Marion Emeline, or Lund, 33 ROSS-Lexy Graham, or James, 37 WHITFIELD-Louisa, or Gordon, 52 Alexander, 32 Andrew, 3 SUTHERLAND-Louise, or Carnegie, 13, 14, 15 George Granville Sutherland, Duke and Earl of, 18, 19, 21, 22, 34, 42, ROY-William MacKay, 61, 63 45, 47, 48, 49, 51, 53 RYLE-George Granville Sutherland Leveson Arthur Johnston, 28 Gower, Duke and Earl of, 25, 26, 37, Arthur Johnston, Trustees of, 28, 33 43, 44, 64 Y  $\mathbf{T}$ YOUNG- $\mathbf{S}$ Charles, 50 George, 44 Johan Isabella, or Mackenzie, 43, 44 TONGUE UNITED FREE CHURCH CONGREGATION, 51 SCHIÖLER-TORRY-Anne Louisa Gordon, or Aitken, 20 Inger Marie, or Macleod, 32 Anne Louisa Gordon, or Aitken, Trustees of, 20 SCOTLAND-Board of Agriculture for, 36 SCOTTISH EQUITABLE LIFE ASSUR-ANCE SOCIETY, 23, 24 SCOTTISH PROVIDENT INSTITU-TION, 30 TOWN AND COUNTY BANK, LIMITED (see NORTH OF SCOTLAND AND TOWN AND COUNTY BANK,

LIMITED)

TABLE PANY,

VN AND , 8

1, 1

50

Wt. 8/16.-1915.-N. & Co., Ltd. Gp. VIL.

# INDEX OF PLACES.

### SUTHERLAND.

# 1915.

### ACHANY

GRUIDS

Å	Brora— — East, 1, 18, 20, 22, 46 — North, 64 — Roads and Streets with proper names (see under initial letters) — Subjects in or about, 3, 19, 48, 52, 57	E
Achany, 23, 24 Achiorigall, 30 Achnatowl (see Auchentowl) Achness, 30 Altas, Little and Meikle, 30 Ardassie, 46 Ardens, 38	C Cairnbeg, 30 Casseley—Cassley, Water—River of, Sal-	East (see under respective final or proper names) Embo, 41 Eriboll, 30
Armadale, 30 Auchentowl—Auchintowl, 30 Auchorigill (see Achiorigall)	Cassley—Cassley, Water—Fiver of, Sar- mon Fishing in, 30 Castle Street, 2, 54 Church Street, 21 Collier Row, 17 Colliery Road, 16 Corrielea, 30 Corrymore, 30	<b>F</b> Feulin, 7, 8, 12

Back Street, West, 25, 26 Badchrieve, 30 Baddentaggart, 30 Badichrew (see Badchrieve) Ballentaggart (see Baddentaggart) Balloan, 23, 24 Balnastrone, 38 Balngown, 30 Belgrave Arms Hotel, 45 Bishopfield, 28, 33 Bonar, 55 Bonar Bridge, 13, 14, 15, 29, 56, 60 Bridge Street, 27, 40

В

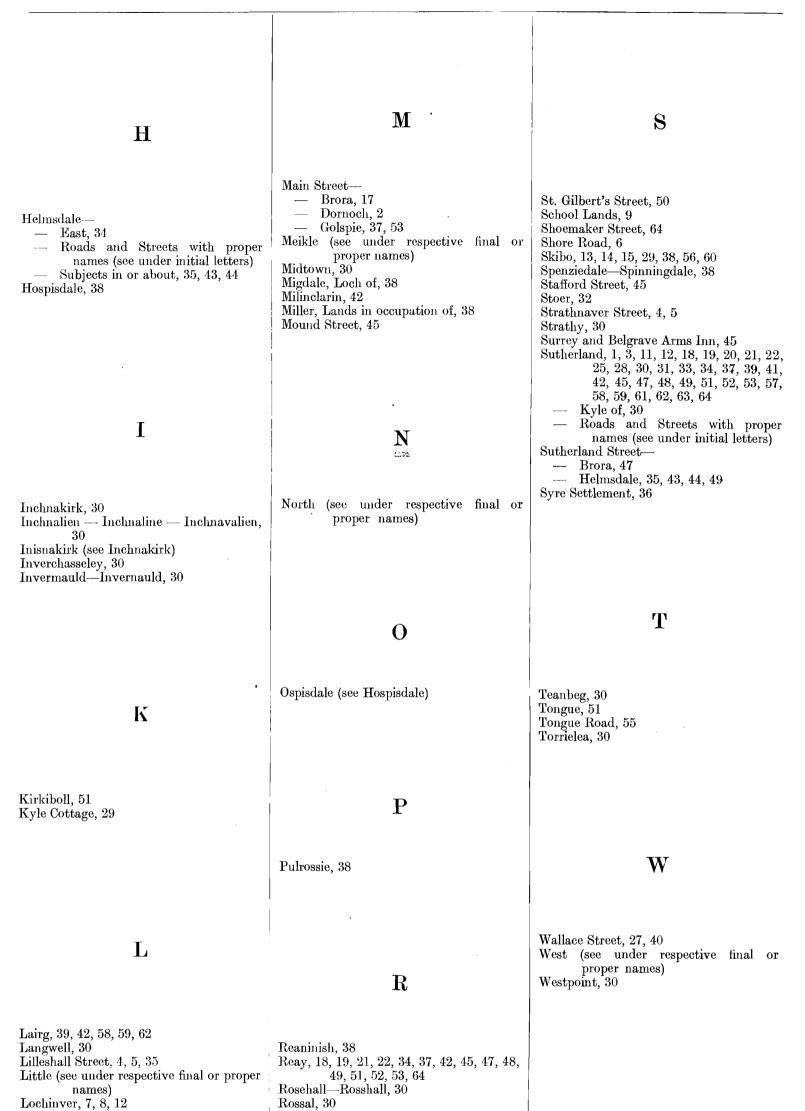
Dalharvie — Dalkarvie — Daltenrach — Daltentach—Daltonrach, 30 Dericha — Derichae — Derichea, 30 Dog Street, 10 Dornoch— — Roads and Streets with proper names (see under initial letters) — Subjects in or about, 9, 28, 33 Duchally, 30, 31 Duirness, 30 Dunrobin Street, 35, 45

Ð

Gair Memorial Hall, 15 Glencassley, 30 Glenrossal, 30 Golspie— — Roads and Streets with proper names (see under initial letters) — Subjects in or about, 61, 63 Grange Road, 9 Gruids, 23, 24

G

 $\mathbf{2}$ 



### Wt. 8/16.-1915.-N. & Co., Ltd. Gp. VII.

### SUTHERLAND.

## 1915.

1 (No. 1) Jan. 2. 1915. 10-10.30. Deed of Postponement by WILLIAM ADAMS, The Gables, Alsager, Stoke-on-Trent,-postponing Bond (dated 13th Aug., and recorded in this Register 9th Sept. 1910) for £300, by Lovelace Serjeantson residing at Fourwinds, Brora, and his wife Zoe Marguerite Owston or Serjeantson,-over 2347 square Yards of ground, with Buildings thereon, at EAST BRORA, BRORA, bounded on the south east partly by ground feued to Elizabeth Buckley or Serjeantson, being part of the Earldom and Estate of SUTHERLAND, in Parish of Clyne, to Bond (dated 31st Aug., and recorded in this Register 8th Oct. 1914) for £1000, by said Lovelace Serjeantson and Zoe Marguerite Owston or Serjeantson, to Trustees under Indenture of Settlement between Elizabeth Buckley (afterwards wife of the Rev. James Jordan Serjeantson) and Edward Akroyd, Edward John Ridgway and Henry Akroyd Ridgway,—over said subjects. Dated Dec. 29, 1914; with Warrant of Registration thereon, on behalf of said Trustees. Transmitted by Post, and presented by Don. Stewart, Register of Sasines.

Lib. 49. 35.

2 (No. 1) Jan. 5. 1915. 12—1. Disp. by JOHN BARCLAY LESLIE, Clerk, residing at "The Shack," Burrelton, Coupar Angus, with consent of his Curator bonis—To Johanna Chalmers or Campbell residing at Dornoch, wife of George James Campbell, Advocate, Sheriff-Substitute of the Sheriffdom of Ross, Cromarty and Sutherland at Dornoch, —of the following subjects in Burgh of DORNOCH, viz., (I.) Lot of Garden ground, with Buildings thereon, bounded on the north by and extending 43 Feet 9 inches along the MAIN STREET, (II.) 1556<sup>1</sup>/<sub>3</sub> square Yards of ground, with Buildings thereon, bounded on the front or north by said Street, and (III.) 632 square Yards of ground, bounded on the north by Castle Street and on the west by a Road, being all parts of the Earldom and Estate of SUTHERLAND, in Parish of Dornoch. Dated Nov. 27 and Dec. 3, 1914; with Warrant of Registration thereon, on behalf of said Grantee. Presented by R. Galbraith Stewart, S.S.C., Edinburgh.

Lib. 49. 39.

Lib. 49. 44.

1

4 (No. 1) Jan. 19. 1915. 11—12. Not. Instrument, DONALD LITTLE residing at Byng Inlet, Ontario, Canada,—of the smaller House of 2 Houses at HELMS-DALE, said smaller House being erected on Piece of ground, measuring 48 Feet in front, and bounded on the east by LILLES-HALL STREET, being part of 2 Lots of Building ground extending to 9500 square Feet, bounded on the north by STRATHNAVER STREET, part of the Earldom and Estate of SUTHERLAND, in Parish of Kildonan;—on Will (containing Disp.), dated 13th Jan. 1913, by his father Andrew Little, Carrier, Berriedale; and another Writ; with Warrant of Registration thereon, on behalf of said Donald Little. Transmitted by Post, and presented by Don. Stewart, Register of Sasines.

Lib. 49. 46.

5 (No. 2) Jan. 19. 1915. 11-12. Disp. by DONALD LITTLE residing at Byng Inlet, Ontario, Canada—To William Macpherson, Carpenter, Helmsdale,—of Piece of ground, with Buildings thereon, measuring 48 Feet in front, and bounded on the east by LILLESHALL STREET, HELMSDALE, being part of the subjects, in Parish of Kildonan, contained in Feu Ch. to Andrew Little, recorded in this Register 31st Jan. 1885 [see Minute No. 139, 31st Jan. 1885],—said subjects disponed being otherwise referred to as the smaller of 2 Houses at Helmsdale. Dated Dec. 9, 1914; with Warrant of Registration thereon, on behalf of said William Macpherson. Transmitted by Post, and presented by Don. Stewart, Register of Sasines.

Lib. 49. 48.

6 (No. 1) Jan. 20. 1915, 10–10.30. Disp. by ANDREW SUTHERLAND "BEY," Fisherman, Golspie—To Donald Macdonald "Duncan," Carter, Shore Street, Golspie,—of  $64\frac{2}{3}$  square Yards of ground, with House thereon, in Village of GOLSPIE, bounded on the south east or front by the SHORE ROAD and on the south west by a Road, being part of the Earldom and Estate of SUTHERLAND, in Parish of Golspie. Dated Feb. 28, 1914; with Warrant of Registration thereon, on behalf of said Grantee. Transmitted

by Post, and presented by Don. Stewart, Register of Sasines.

Lib. 49. 50.

3 (No. 1) Jan. 6. 1915. 10-10.30. Disp. by ARCHIBALD ARROL & SONS, LIMITED, 24 Coleman Street, London, E.C., with consent of Andrew Ross, sometime Hotelkeeper, Ulbster Arms Hotel, Halkirk, and now residing in Brora—To Donald Duncan Bremner, Mineral Water Manufacturer, Brora,—of 1349 square Yards of ground, with Buildings thereon, in Village of BRORA, bounded on the east by the Public Road or Street leading to the Fishertown of Brora, being part of the Earldom and Estate of SUTHERLAND, in Parish of Clyne. Dated Jul. 21 and Aug. 13, 1913; with Warrant of Registration thereon, on behalf of said Grantee. Transmitted by Post, and presented by Don. Stewart, Register of Sasines.

7 (No. 1) Jan. 29. 1915. 10—10.30. Disch. by DONALD SUTHERLAND, sometime of Proncy House, Helmsdale, and now Farmer, Proncy, Dornoch, disburdening of Bond (dated 18th Aug., and recorded in this Register 4th Sept. 1905) for £350, by Angus MacKenzie, Merchant, Lochinver, to John Forbes,—the subjects and others described in said Bond [viz., 2837 square Yards of ground, with Buildings thereon, at FEULIN, LOCHINVER, bounded on the south west partly by a Passage and on the north west by a Public Road, being part of the Earldom and Estate of SUTHERLAND, in Parish of Assynt (under exception)]. Dated Jan. 20, 1915; with Warrant of Registration thereon, on behalf of said Angus MacKenzie. Transmitted by Post, and presented by Don. Stewart, Register of Sasines.

8 - 17

Lib. 49. 51.

(No. 2) Jan. 29. 1915. 10-10.30. Disch. by the NORTH OF SCOTLAND AND TOWN AND COUNTY BANK, LIMITED,-(I.) disburdening of Bond of Cash Credit (dated 20th, and recorded in this Register 24th Nov. 1906) for £250, by Angus MacKenzie, Merchant, The Stores, Lochinver, and others, to the Town and County Bank, Limited,—the subjects and others described in said Bond of Cash Credit [viz., 2837 square Yards of ground, with Build-ings thereon, at FEULIN, LOCHINVER, bounded on the south west partly by a Passage and on the north west by Public Road, being part of the Earldom and Estate of SUTHERLAND, in Parish of Assynt (under exception)]; (II.) disburdening of Bond of Corrob. (dated 11th and 27th, and recorded in this Register 29th May 1909) for £250, by said Angus MacKenzie and others,-the subjects and others described in said Bond of Corrob, &c. [viz., said 2837 square Yards of ground, with Buildings thereon (under exception)]; and (III.) disburdening of Bond of Cash Credit (dated 25th, and recorded in this Register 28th Mar. 1912) for £200, by said Angus MacKenzie,-the subjects and others described in said last mentioned Bond of Cash Credit [viz., said 2837 square Yards of ground, with Buildings thereon (under exception)]. Dated Oct. 5, 1914; with Warrant of Registration thereon, on behalf of said Angus MacKenzie. Transmitted by Post, and presented by Don. Stewart, Register of Sasines.

Lib. 49. 53.

9 (No. 1) Feb. 5. 1915. 10-10.30. Disp. by The SCHOOL BOARD of the PARISH of DOR-NOCH-To the Parish Council of the Parish of Dornoch,-of the following 2 contiguous Pieces of ground extending in whole to  $1712_3^2$  square Yards, in Royal Burgh of DORNOCH, viz., (I.)  $1415_3^2$  square Yards, bounded on the south and south west partly by a Public Footpath, being part of the SCHOOL LANDS, and (II.) 297 square Yards, bounded on the south by Grange Road and on the west by a Public Footpath, being part of Piece of ground described in Feu Ch. to said School Board, recorded in this Register 21st Mar. 1900 [see Minute No. 22, 21st Mar. 1900], all in Parish of Dornoch. Dated Jan. 11, 14, 16 and 18, 1915; with Warrant of Registration thereon, on behalf of said Parish Council. Transmitted by Post, and presented by Don. Stewart, Register of Sasines. Lib. 49. 55.

10 (No. 1) Mar. 9. 1915. 11 - 12.Bond for £140, and Disp. in security, by WILLIAM MACKAY, Blacksmith, Dornoch-To Margaret Johnson or Bell, Bank of Scotland House, Dornoch, wife of John Bell, Bank Agent there, --of (I.) Piece of ground [260 square Yards], bounded on the north by DOG STREET, DORNOCH [and on the east by the Dornoch Burn], and (II.) Piece of ground [337 square Yards], bounded on the north by said Street [being both parts of the Earldom and Estate of SUTHERLAND], in Parish of Dornoch. Dated Feb. 24, 1915; with Warrant of Registration thereon, on behalf of said Grantee. Transmitted by Post, and presented by Don. Stewart, Register of Sasines.

Lib. 49. 60.

(No. 1) Mar. 17. 1915. 10-10.30. 11 Not. Instrument, BESSIE WATSON or ROSE, widow of James Munro Rose, Sanitary Inspector, Brora, and residing at Hawthorn Bank, Brora,-of 8177 square Feet of ground on the north side of the Road from Brora Bridge to the Colliery, forming part of the Earldom and Estate of SUTHERLAND. in Parish of Clyne;---on Extract Holograph Settl. (containing a Gen. Convey.), dated 28th Feb. 1905, and registered in Books of Council and Session 23rd Feb. 1915, by said James Munro Rose; and another Writ; with Warrant of Registration thereon, on behalf of said Bessie Watson or Rose. Transmitted by Post, and presented by Don. Stewart, Register of Sasines.

by the Public Road, being part of the Earldom and Estate of SUTHERLAND, in Parish of Assynt (under exception of 1418 square Yards). Dated Mar. 13, 1915; with Warrant of Registration thereon, on behalf of said Bank. Presented by George Hay, Writer, Edinburgh.

Lib. 49. 64.

(No. 1) Mar. 18. 1915. 13 10-10.30. Disp. (containing express Clause of Resig. ad rem.) by JESSIE CLARKE or GAIR, widow, residing at Bonar Bridge-To Andrew Carnegie of Skibo, and his spouse Louise Whitfield or Carnegie, conjunctly, and the survivor,---of Piece of Building ground, with Dwelling House, &c. thereon, at BONAR BRIDGE, bounded on the south by the Lot possessed by Donald Mackay, being part of the Estate and Barony of SKIBO and others, in Parish of Creich, conform to Feu Ch. to John Urquhart, recorded 16th Mar. 1876. Dated Dec. 30, 1914; with Warrant of Registration thereon, on behalf of said spouses. Transmitted by Post, and presented by Don. Stewart, Register of Sasines.

Lib. 49. 71.

(No. 1) Mar. 23. 1915. 14 Feu Ch. by ANDREW CARNEGIE of Skibo and LOUISE WHITFIELD or CARNEGIE, spouses-To Jessie Clarke or Gair, widow, residing at Bonar Bridge,-of the following subjects, with Buildings thereon, at BONAR BRIDGE, viz., (I.) Piece of ground, bounded on the west or front by the front line of Grantee's Dwelling House and Shop, excluding Porches, and on the south by a Lot of Building ground sometime possessed by Donald Mackay, and (II.) another Piece of ground, bounded on the west or front by the front line of Grantee's Dwelling House and Shop, excluding Porches, and on the north by the Lot of Building ground sometime occupied by William Gair, being both parts of the Estate of SKIBO, in Parish of Creich,-reserving Minerals and right of ish and entry to Buildings on ground to the south of said ground second disponed and to ground behind said Buildings by the Passage on the south side of said ground second disponed. Dated Feb. 9, 1915; with Warrant of Registration thereon, on behalf of said Grantee. Presented by A. Ramsay, Writer, Edinburgh.

Lib. 49. 73.

15 (No. 2) Mar. 23. 1915. 1-2. Feu Ch. by ANDREW CARNEGIE of Skibo and LOUISE WHITFIELD or CARNEGIE, spouses—To Trustees for the Congregation of the Free Church of Scotland in Creich,-of the following subjects to be converted into a Hall to be known as "THE GAIR MEMORIAL HALL," viz., Piece of ground, with Buildings thereon, at BONAR BRIDGE, bounded on the north and south by Pieces of ground feued to Jessie Clarke or Gair, being part of the Estate of SKIBO, in Parish of Creich, with ish and entry by a Passage on the north side of said subjects disponed, and under declaration of a servitude in favor of said subjects over adjoining ground with reference to Build-ings. Dated Feb. 9, 1915; with Warrant of Registration thereon, on behalf of said Grantees. Presented by A. Ramsay, Writer, Edinburgh.

Lib. 49. 77.

16 (No. 1) Apr. 13. 1915. 11-12. Disp. by ALEXANDER SUTHERLAND, sometime Carpenter, Brora, now Farmer, West Kintradwell, Brora-To Alexander Sutherland, Gamekeeper, Kintradwell, Brora,-of 1145 square Yards of ground, with Buildings thereon, bounded on the north by the Tramway leading to the Colliery and on the south by the COLLIERY ROAD, BRORA, being part of the Earldom and Estate of SUTHERLAND, in Parish of Clyne. Dated

### 1915.

18 Feu Ch. b AND EAR wife of C square Ya north wes Road, be SUTHER --**reserv**ir Registrati mitted by Sasines.

19 Feu Ch. 1 AND EAL Manager, in Village Road fro  $\mathbf{Earldom}$ REAY, i 7, 1915; said Gran Stewart, 1

20Not. Inst GORDON Street, In in this R Station H EAST BI south by Yards, bo Road, bei LAND, in Settl., da recorded 1915, by Extract I 5th, and with War Transmitt of Sasines

 $\mathbf{21}$ Feu Ch. 1 AND EA (Christy), or Macdo 522 squar bounded Entailed Country Dated Ap on behalf by Don. 8

22Feu Ch. k AND EAI Carpenter Contracto EAST BI and on t Entailed Country

Lib. 49. 62.

12 (No. 2) Mar. 17. 1915. 3-4. Bond of Cash Credit for £500 (besides £7, 15s. 9d. yearly for Premium of Assurance), and Disp. in security, by ANGUS MACKENZIE, Merchant, Lochinver—To The Commercial Bank of Scotland, Limited,—of 2837 square Yards of ground, with Buildings thereon, at FEULIN, LOCHINVER, bounded on the south west partly by a Passage and on the north west Apr. 6, 1915; with Warrant of Registration thereon, on benali of said Grantee. Transmitted by Post, and presented by Don. Stewart, Register of Sasines.

17 (No. 2) Apr. 13. 1915. 11-12. Disp. by ALEXANDER SUTHERLAND, formerly Carpenter, West Clyne, Brora, now Farmer, West Kintradwell, Brora-To George Andrew Sutherland, Carpenter, Mosshill, Brora,of 460 square Yards of ground, with Buildings thereon, in COLLIER ROW, BRORA, and bounded on the north or front by the Main Street, being part of the Earldom and Estate of SUTHERLAND, in Parish of Clyne. Dated Apr. 6, 1915; with Warrant of Registration thereon, on behalf of said Grantee. Transmitted by Post, and presented by Don. Stewart, Register of Sasines.

Lib. 49. 81.

Dated A behalf of by Don. f

Lib. 49. 80.

23Assig. b ALEXAN To Norma of, to the this Regis residing a Life Assu Estate of Dornoch, of Gruids Matheson

Dated Jan. 20, 1915; with Warrant of Registration thereon, on behalf of said Angus MacKenzie. Transmitted by Post, and presented by Don. Stewart, Register of Sasines.

Lib. 49. 51.

(No. 2) Jan. 29. 1915. 10-10.30. Disch. by the NORTH OF SCOTLAND AND TOWN AND COUNTY BANK, LIMITED,—(I.) disburdening of Bond of Cash Credit (dated 20th, and recorded in this Register 24th Nov. 1906) for £250, by Angus MacKenzie, Merchant, The Stores, Lochinver, and others, to the Town and County Bank, Limited,-the subjects and others described in said Bond of Cash Credit [viz., 2837 square Yards of ground, with Buildings thereon, at FEULIN, LOCHINVER, bounded on the south west partly by a Passage and on the north west by Public Road, being part of the Earldom and Estate of SUTHERLAND, in Parish of Assynt (under exception)]; (II.) disburdening of Bond of Corrob. (dated 11th and 27th, and recorded in this Register 29th May 1909) for £250, by said Angus MacKenzie and others,—the subjects and others described in said Bond of Corrob, &c. [viz., said 2837 square Yards of ground, with Buildings thereon (under exception)]; and (III.) disburdening of Bond of Cash Credit (dated 25th, and recorded in this Register 28th Mar. 1912) for £200, by said Angus MacKenzie,-the subjects and others described in said last mentioned Bond of Cash Credit [viz., said 2837 square Yards of ground, with Buildings thereon (under exception)]. Dated Oct. 5, 1914; with Warrant of Registration thereon, on behalf of said Angus MacKenzie. Transmitted by Post, and presented by Don. Stewart, Register of Sasines.

Lib. 49. 53.

9 (No. 1) Feb. 5. 1915. 10-10.30. Disp. by The SCHOOL BOARD of THE PARISH of DOR-NOCH-To the Parish Council of the Parish of Dornoch,-of the following 2 contiguous Pieces of ground extending in whole to 1712<sup>2</sup> square Yards, in Royal Burgh of DORNOCH, viz., (I.)  $1415\frac{2}{3}$  square Yards, bounded on the south and south west partly by a Public Footpath, being part of the SCHOOL LANDS, and (II.) 297 square Yards, bounded on the south by Grange Road and on the west by a Public Footpath, being part of Piece of ground described in Feu Ch. to said School Board, recorded in this Register 21st Mar. 1900 [see Minute No. 22, 21st Mar. 1900], all in Parish of Dornoch. Dated Jan. 11, 14, 16 and 18, 1915; with Warrant of Registration thereon, on behalf of said Parish Council. Transmitted by Post, and presented by Don. Stewart, Register of Sasines. Lib. 49. 55.

10(No. 1) Mar. 9. 1915. 11 - 12.Bond for £140, and Disp. in security, by WILLIAM MACKAY, Blacksmith, Dornoch-To Margaret Johnson or Bell, Bank of Scotland House, Dornoch, wife of John Bell, Bank Agent there, -of (I.) Piece of ground [260 square Yards], bounded on the north by DOG STREET, DORNOCH [and on the east by the Dornoch Burn], and (II.) Piece of ground [337 square Yards], bounded on the north by said Street [being both parts of the Earldom and Estate of SUTHERLAND], in Parish of Dornoch. Dated Feb. 24, 1915; with Warrant of Registration thereon, on behalf of said Grantee. Transmitted by Post, and presented by Don. Stewart, Register of Sasines.

Lib. 49. 60.

(No. 1) Mar. 17. 1915. 10 - 10.30. Not. Instrument, BESSIE WATSON or ROSE, widow of James Munro Rose, Sanitary Inspector, Brora, and residing at Hawthorn Bank, Brora,-of 8177 square Feet of ground on the north side of the Road from Brora Bridge to the Colliery, forming part of the Earldom and Estate of SUTHERLAND in Parish of Clyne;--on Extract Holograph Settl. (containing a Gen. Convey.), dated 28th Feb. 1905, and registered in Books of Council and Session 23rd Feb. 1915, by said James Munro Rose; and another Writ; with Warrant of Registration thereon, on behalf of said Bessie Watson or Rose. Transmitted by Post, and presented by Don. Stewart, Register of Sasines.

by the Public Road, being part of the Earldom and Estate of SUTHERLAND, in Parish of Assynt (under exception of 1418 square Yards). Dated Mar. 13, 1915; with Warrant of Registration thereon, on behalf of said Bank. Presented by George Hay, Writer, Edinburgh.

Lib. 49. 64.

13(No. 1) Mar. 18. 1915. 10 - 10.30Disp. (containing express Clause of Resig. ad rem.) by JESSIE CLARKE or GAIR, widow, residing at Bonar Bridge-To Andrew Carnegie of Skibo, and his spouse Louise Whitfield or Carnegie, conjunctly, and the survivor,--of Piece of Building ground, with Dwelling House, &c. thereon, at BONAR BRIDGE, bounded on the south by the Lot possessed by Donald Mackay, being part of the Estate and Barony of SKIBO and others, in Parish of Creich, conform to Feu Ch. to John Urquhart, recorded 16th Mar. 1876. Dated Dec. 30, 1914; with Warrant of Registration thereon, on behalf of said spouses. Transmitted by Post, and presented by Don. Stewart, Register of Sasines.

#### Lib. 49. 71.

(No. 1) Mar. 23. 1915. Feu Ch. by ANDREW CARNEGIE of Skibo and LOUISE WHITFIELD or CARNEGIE, spouses-To Jessie Clarke or Gair, widow, residing at Bonar Bridge,—of the following subjects, with Buildings thereon, at BONAR BRIDGE, viz., (I.) Piece of ground, bounded on the west or front by the front line of Grantee's Dwelling House and Shop, excluding Porches, and on the south by a Lot of Building ground sometime possessed by Donald Mackay, and (II.) another Piece of ground, bounded on the west or front by the front line of Grantee's Dwelling House and Shop, excluding Porches, and on the north by the Lot of Building ground sometime occupied by William Gair, being both parts of the Estate of SKIBO, in Parish of Creich,-reserving Minerals and right of ish and entry to Buildings on ground to the south of said ground second disponed and to ground behind said Buildings by the Passage on the south side of said ground second disponed. Dated Feb. 9, 1915; with Warrant of Registration thereon, on behalf of said Grantee. Presented by A. Ramsay, Writer, Edinburgh.

Lib. 49. 73.

15 (No. 2) Mar. 23. 1915. 1-2. Feu Ch. by ANDREW CARNEGIE of Skibo and LOUISE WHITFIELD or CARNEGIE, spouses-To Trustees for the Congregation of the Free Church of Scotland in Creich,-of the following subjects to be converted into a Hall to be known as "THE GAIR MEMORIAL HALL," viz., Piece of ground, with Buildings thereon, at BONAR BRIDGE, bounded on the north and south by Pieces of ground feued to Jessie Clarke or Gair, being part of the Estate of SKIBO, in Parish of Creich, with ish and entry by a Passage on the north side of said subjects disponed, and under declaration of a servitude in favor of said subjects over adjoining ground with reference to Build-ings. Dated Feb. 9, 1915; with Warrant of Registration thereon, on behalf of said Grantees. Presented by A. Ramsay, Writer, Edinburgh.

Lib. 49. 77.

(No. 1) Apr. 13. 1915. 1611 - 12Disp. by ALEXANDER SÚTHERLAND, sometime Carpenter, Brora, now Farmer, West Kintradwell, Brora-To Alexander Sutherland, Gamekeeper, Kintradwell, Brora,—of 1145 square Yards of ground, with Buildings thereon, bounded on the north by the Tramway leading to the Colliery and on the south by the COLLIERY ROAD, BRORA, being part of the Earldom and Estate of SUTHERLAND, in Parish of Clyne. Dated

Lib. 49. 62.

12 (No. 2) Mar. 17. 1915. 3-4. Bond of Cash Credit for £500 (besides £7, 15s. 9d. yearly for Premium of Assurance), and Disp. in security, by ANGUS MACKENZIE, Merchant, Lochinver-To The Commercial Bank of Scotland, Limited,--of 2837 square Yards of ground, with Buildings thereon, at FEULIN, LOCHINVER, bounded on the south west partly by a Passage and on the north west

Apr. 6, 1915; with Warrant of Registration thereon, on behalf of said Grantee. Transmitted by Post, and presented by Don. Stewart, Register of Sasines.

Lib. 49. 80.

17 (No. 2) Apr. 13. 1915. 11-12. Disp. by ALEXANDER SUTHERLAND, formerly Carpenter, West Clyne, Brora, now Farmer, West Kintradwell, Brora-To George Andrew Sutherland, Carpenter, Mosshill, Brora,of 460 square Yards of ground, with Buildings thereon, in COLLIER ROW, BRORA, and bounded on the north or front by the Main Street, being part of the Earldom and Estate of SUTHERLAND, in Parish of Clyne. Dated Apr. 6, 1915; with Warrant of Registration thereon, on behalf of said Grantee. Transmitted by Post, and presented by Don. Stewart, Register of Sasines.

Lib. 49. 81.

### 1915.

state of of 1418 of Regis-George

49. 64.

10.30. JESSIE lge—To tfield or Building RIDGE, Mackay, l others, rquhart, Warrant asmitted sines.

**!9.** 71.

1-2.LOUISE larke or ollowing E, viz., he front Porches, pmetime ground, rantee's on the pied by IBO, in nd entry second Passage Dated eon, on

Writer, 9. 73.

1-2.LOUISE for the eich,—of e known ground, nded on le Clarke f Creich, of said in favor o Buildistration Ramsay,

9. 77.

**1**—12. rpenter, lexander 5 square on the he southhe Earl-, Dated n behalf 1915.

### SUTHERLAND.

18 (No. 1) Apr. 15. 1915. 10-10.30. Feu Ch. by GEORGE GRANVILLE SUTHERLAND, DUKE AND EARL OF SUTHERLAND-To Alice Marsh or Akroyd, wife of Charles Henry Akroyd, Duncraggie, Brora,-of 3065 square Yards of ground at EAST BRORA, bounded on the north west by a new Road and on the south west by a Service Road, being part of the entailed Earldom and Estate of SUTHERLAND and Country of REAY, in Parish of Clyne, -reserving Minerals. Dated Apr. 7, 1915; with Warrant of Registration thereon, on behalf of said Grantee. Transmitted by Post, and presented by Don. Stewart, Register of Sasines.

Lib. 49. 83.

19 (No. 1) Apr. 22. 1915. 10-10.30. Feu Ch. by GEORGE GRANVILLE SUTHERLAND, DUKE AND EARL OF SUTHERLAND-To Peter Stuart, Distillery Manager, Clynelish, Brora,-of 4905 square Feet of ground in Village of BRORA, bounded on the east by the Parliamentary Road from Brora to Helmsdale, being part of the Entailed Earldom and Estate of SUTHERLAND and Country of REAY, in Parish of Clyne,-reserving Minerals. Dated Apr. 7, 1915; with Warrant of Registration thereon, on behalf of said Grantee. Transmitted by Post, and presented by Don. Stewart, Register of Sasines.

Lib. 49. 89.

(No. 1) Apr. 24. 1915. 2011 - 12Not. Instrument, Trustees of the deceased ANNE LOUISA GORDON TORRY or AITKEN, widow, residing at 3 Ardross Street, Inverness,-of Bond (dated 26th May, and recorded in this Register 4th Jun. 1910) for £1150, by George Sinclair, Station Hotel, Brora,—over the following 2 Pieces of ground at EAST BRORA, viz., (I.) 4840 square Yards, bounded on the south by the Road to Brora Golf Links, and (II.) 2106 square Yards, bounded on the south west partly by an Accommodation Road, being both parts of the Earldom and Estate of SUTHER-LAND, in Parish of Clyne ;--on Extract Gen. Trust Disp. and Settl., dated 14th Aug. 1899, and, with relative Codicils, recorded in Sheriff Court Books of Inverness-shire 29th Jan. 1915, by said Anne Louisa Gordon Torry or Aitken; and Extract Deed of Assump. (containing a Gen. Convey.), dated 5th, and recorded in said Sheriff Court Books 6th Feb. 1915; with Warrant of Registration thereon, on behalf of said Trustees. Transmitted by Post, and presented by Don. Stewart, Register of Sasines.

Lib. 49. 96.

21 (No. 1) Apr. 27. 1915. 11-12. Feu Ch. by GEORGE GRANVILLE SUTHERLAND, DUKE AND EARL OF SUTHERLAND-To Kenneth Macdonald (Christy), Fisherman, Golspie, and his wife Jane Watt Noble or Macdonald, in conjunct fee, and the survivor, in fee,-of 522 square Yards of ground in CHURCH STREET, GOLSPIE, bounded on the north by a Service Road, being part of the Entailed Earldom and Estate of SUTHERLAND and the Country of REAY, in Parish of Golspie,—reserving Minerals. Dated Apr. 14, 1915; with Warrant of Registration thereon, on behalf of said Grantees. Transmitted by Post, and presented by Don. Stewart, Register of Sasines.

Lib. 49. 100.

22 (No. 1) May 3. 1915. 10-10.30. Feu Ch. by GEORGE GRANVILLE SUTHERLAND, DUKE AND EARL OF SUTHERLAND-To George Finlay Murray, Carpenter Contractor, Brora, and Donald McLean, Mason Contractor, Dornoch,-of 3633 square Yards of ground, at EAST BRORA, bounded on the north west by a new Road, and on the north east by a Service Road, being part of the Entailed Earldom and Estate of SUTHERLAND and the Country of REAY, in Parish of Clyne,-reserving Minerals. Dated Apr. 21, 1915; with Warrant of Registration thereon, on behalf of said Grantees. Transmitted by Post, and presented 18 - 27

said lands and others are declared to be designed and known by said names (under exception of said lands of Balloan disburdened by Deed of Restriction, recorded 8th Sept. 1890). Dated Apr. 6, 1915; with Warrant of Registration thereon, on behalf of said Assignee. Presented by Francis Ferrier, Writer, Edinburgh.

Lib. 49. 113.

[The Writ in the immediately preceding Minute is engrossed at length in the 145th Book of the Division of this Register applicable to the County of Ross and Cromarty, commencing on folio 33 .]

24(No. 3) May 3. 1915. Assig. by surviving Trustee of the deceased CHARLES ALEX-ANDER M°DIARMID of Rockwood, Killin, M.D.-To Charles . Robert Archibald McDiarmid residing at Rockwood aforesaid, -of, to the extent of £5315, the Bond specified in the immediately preceding Minute,---and also, inter alia, the lands and others in said Minute. Dated Apr. 6, 1915; with Warrant of Registration thereon, on behalf of said Assignee. Presented by Francis Ferrier, Writer, Edinburgh.

Lib. 49, 113.

#### [The Writ in the immediately preceding Minute is engrossed at length in the 145th Book of the Division of this Register applicable to the County of Ross and Cromarty, commencing on folio 38 .]

25 (No. 1) May 14. 1915. 11-12. Lease by GEORGE GRANVILLE SUTHERLAND LEVE-SON GOWER, DUKE AND EARL OF SUTHERLAND, K.G. -To Alexander Leslie, Writer, Dornoch, for 99 years from Whitsunday 1856,-of Lot of Building ground measuring 35 Feet in front, and 54 Feet on the west side and 50 Feet on the east side backwards, bounded on the south by WEST BACK STREET, DORNOCH, forming part of the Entailed Estate of SUTHERLAND, in Parish of Dornoch. Dated Mar. 20 and 27, 1857; with Warrant of Registration thereon, of said Lease and of relative Not. Instrument, on behalf of Jamesina (Ina) Mackay, Sewing Maid, residing in 16 Jesmond Vale Terrace, Heaton Road, Newcastle-on-Tyne. Transmitted by Post, and presented by Don. Stewart, Register of Sasines.

### Lib. 49. 114.

(No. 2) May 14. 1915. 11 - 12. Not. Instrument, JAMESINA (INA) MACKAY, Sewing Maid, residing in 16 Jesmond Vale Terrace, Heaton Road, Newcastleon-Tyne,--of the Lease in the immediately preceding Minute; on Disp. and Settl., dated 25th Sept. 1878, and recorded in Books of Council and Session 19th Apr. 1884, by Alexander Leslie, Writer, Dornoch (the original Lessee); Assig. by Margaret Leslie, Dornoch, and others (the General Disponees of said Alexander Leslie), to Elizabeth Mackay (or Mckay), Domestic Servant, Dornoch (otherwise designed as sometime residing in 2 St. Gilbert Street, Dornoch); and Gen. Disp. and Settl., dated 17th Sept. 1914, and registered in Books of Council and Session 17th Apr. 1915, by said Elizabeth Mackay (or McKay); with Docquet and Warrant of Registration thereon, on behalf of said Jamesina (Ina) Mackay, both written thereon. Transmitted by Post, and presented by Don. Stewart, Register of Sasines.

Lib. 49. 117.

27 (No. 3) May 14. 1915. 11-12. Disp. by GEORGE MURRAY, Carpenter, sometime in Dornoch, thereafter residing at 27 Roman Camps, Uphall, Linlithgowshire, now residing at Bridge Street, Dornoch, JAMESINA MACKAY MURRAY or JONES, sometime Lady's Maid, Invernevis, Fort William, with consent of and by her husband PERCEVAL JONES (subscribing PIERCE GEORGE JONES) of 21 Comely Bank Place, Edinburgh, presently Warrant Officer, Scottish Horse, stationed at Kettering, Northampton, and ALEXANDRINA GRANT MACKAY MURRAY, Head Clerk, sometime at Fisher's Hotel, Pitlochry, now at Balmoral Hotel, Edinburgh—To said George Murray,—of 260 square Yards of ground in BRIDGE STREET, DORNOCH [bounded on the west by Bridge Street, on the south by a Street, and on the east by WALLACE STREET, being part of the Earldom and Estate of SUTHERLAND, in Parish of Dornoch], described in Feu Ch. to Robert Murray, in liferent, and said George Murray, in fee, recorded in this Register 4th Jul. 1898. Dated Feb. 8, 11 and 16, 1915; with Warrant of Registration thereon, on behalf of said George Murray. Transmitted by Post, and presented by Don. Stewart, Register of Sasines.

by Don.

9. 80.

1 - 12.arpenter, Brora---Brora, ereon, in or front Estate of l5; with Grantee. Register

19.81.

by Don. Stewart, Register of Sasines.

Lib. 49. 106.

(No. 2) May 3. 1915. 233-4.Assig. by surviving Trustee of the deceased CHARLES ALEXANDER MºDIARMID of Rockwood, Killin, M.D.-To Norman Ian McDiarmid residing at Rockwood aforesaid,--of, to the extent of £5315, Bond (dated 5th, and recorded in this Register 9th Jun. 1885) for £16,330, by Donald Matheson residing at 120 Queens Gate, London, to the Scottish Equitable Life Assurance Society,—and also, *inter alia*, the lands and Estate of ACHANY, the lands of Balloan near the Burgh of Dornoch, in Parish thereof, and the lands, Estate and Barony of Gruids, all as described in Deed of Entail to said Donald Matheson, recorded 18th Feb. 1885, and in which Deed of Entail

Lib. 49. 119.

28 (No. 4) May 14. 1915. 11-12. Not. Instrument, Trustees of the deceased ARTHUR JOHN-STON RYLE of "The Studios," Thurloe Square, County of London and of "Bisherents". London, and of "Bishopcote," Dornoch, Artist,--of 2420 square Yards of ground, at BISHOPFIELD, DORNOCH, bounded on south east and north west by Roads, being part of Earldom and Estate of SUTHERLAND, in Parish of Dornoch ;---on Probate of Will (containing a Gen. Convey.), dated 5th Apr. 1909, and Codicil annexed thereto, by said Arthur Johnston Ryle, proved and registered in the Principal Probate Registry of H.M. High Court of Justice 28th Apr. 1915; and another Writ; with Warrant of Registration thereon, on behalf of said Trustees. Transmitted by Post, and presented by Don. Stewart, Register of Sasines.

Lib. 49. 122.

(No. 1) May 17. 1915. 2910-10.30. Disch. by DAVID BOYD BONE, Engineer, residing at 28 Pollok Street, South Side, Glasgow,-disburdening of Bond (dated 3rd, and recorded in this Register 17th Dec. 1908) for £300, by Alexander Mackenzie, Officer of Inland Revenue, residing at Craigard, Bonar Bridge,-Piece of Building ground, with KYLE COTTAGE, &c. thereon, at BONAR BRIDGE, bounded on the south by the Little Burn, being part of the Estate and Barony of SKIBO and others, in Parish of Creich. Dated May 8, 1915; with Warrant of Registration thereon, on behalf of said Alexander Mackenzie. Transmitted by Post, and presented by Don. Stewart, Register of Sasines.

Lib. 49. 124.

(No. 2) May 17. 1915.  $\mathbf{30}$ 1 - 2Disch. and Deed of Restriction by THE SCOTTISH PROVIDENT INSTITUTION FOR ANNUITIES AND ASSURANCES ON LIVES,-discharging, to the extent of £2000, Bond (dated 28th, and recorded in this Register 29th May 1902) for £100,000, by William Ewing Gilmour of Glencassley and others, and of Inveroykel and others, Turkey Red Dyer and Calico Printer, Alexandria, Dumbartonshire, and residing at Woodbank House, Dumbartonshire,-and disburdening, to the extent foresaid, of said Bond,-inter alia, (I.) (1) the following lands and others, both Superiority and Property, or as regards parts which have been feued out by the Duke of Sutherland, and of which the dominium utile does not belong to him, both the over-Superiority and the immediate or mid-Superiority thereof, viz., parts of the lands of DUIRNESS, ERIBOLL and others, bounded as follows, commencing at the Sea Shore to the north west of Sandwood Loch thence in a south south easterly direction to the Parish March between Durness and Eddrachilles thence in a south easterly and southerly and northerly direction to Strathmore Water and along said Water to Loch Hope thence along the west side of said Loch and River Hope to the Sea and thence by the Sea to said first mentioned point, with Islands ex adverso of said last mentioned boundary, and the Foreshore and Salmon Fishings in Rivers and Waters within said boundaries, and in the Sea and right of Angling on Loch Hope (under exception), in Parishes of Durness and Eddrachilles, and Teinds, and (2) the following parts of the Earldom and Estate of Sutherland, viz., parts of the lands of Armadale, Strathy and others, bounded as follows, commencing at a rocky point on the Shore a little to the westward of Bighouse Bay (otherwise called Melvich Bay) known as Geo Umha Dhu, where the old Parish March between the Parishes of Farr and Reay touches the Shore, and thence in a southward, westward and northward direction to the Sea at Pollsain, and thence eastward by the Sea to said first mentioned point, with the Foreshore and Salmon Fishings in Rivers and Waters within said boundaries, and in the Sea, in Parish of Farr, with Teinds; (II.) the lands of Duchally containing 3744 Acres, with Salmon Fishings, &c., being parts of the Earldom and Estate of Suther-land, in Parish of Creich, with Teinds; (III.) (1) the lands and Estate of Rosehall and others, viz., the Town and Davoch of lands of Achness and Mill thereof, with half of the Salmon Fishing in the Water of Cassley, and Towns and lands of Inchnaline or Inchnalien or Inchnavalien, Rosshall or Rosehall, Inchnakirk or Inisnakirk, Badchrieve or Badichrew, Baddentaggart or Ballentaggart, Langwell and Daltenrach, sometime called Daltentach or Daltonrach or Dalharvie or Dalkarvie, being parts of said Davoch of lands of Achness, the Towns and Davoch of lands of Meikle and Little Altas comprehending Towns and lands of Auchintowl or Auchentowl or Achnatowl, Midtown, Torrielea, sometimes called Corrielea, Invermauld or Invernauld, Derichea or Derichae or Dericha, Achiorigall or Auchorigill and Teanbeg sometime called Cairnbeg, with Mansion House and Offices of Rosehall, in Parish of Creich, all known by the general name of the Estate of Rosehall, with Teinds, (2) portions of the lands of Inverchasseley, sometime belonging to the Estate of Balngown, on the left side of the Water or River of Casseley, being the lands and others described in Sasine of Sir James Matheson, recorded in General Register of Sasines 24th Feb. 1851, with right of Angling for Trout on the north side of the Kyle of Sutherland, and (3) the lands and Estate of Westpoint, extending to 68 Acres, part of the Estate of Rosehall, being the lands and others described in Disp. to

George Denny Mackay, recorded in this Register 9th Oct. 1871 (under exceptions); (IV.) the lands and Estate of Glencassley and others extending to 10,688 Acres, with right of Salmon Fishing in the River Cassley described in titles as half of the Salmon Fishing in the Water of Cassley, sometime forming the upper or northern portion of the Estate of Rosehall, in Parish of Creich, with Teinds, and use of landing Pier at Invernauld, &c.; and (V.) he lands and Estates of Corrymore and Rossal now known by the general name of Glenrossal, extending to 2508 Acres, with right of Salmon Fishing on the north or north east side of the River Casseley, in Parish of Creich, with Teinds, and right of Way by Cart and Carriage for said William Ewing Gilmour and his successors, in said lands and Estate of Glenrossal, over parts of the lands of Glencassley,—and di burdening of said Bond, to the full extent thereof,-said lands of Duchally containing 3744 Acres, with Salmon Fishings, &c., and Teinds,and restricting the security for £98,000 still remaining due under said Bond, to the several lands and Estates therein contained other than those wholly disburdened. Dated May 4, 1915; with Warrant of Registration thereon, on behalf of said William Ewing Gilmour. Presented by D. A. Donald, Writer, Edinburgh. (See Ross AND CROMARTY.)

Lib. 49. 126.

1915.

31 (No. 1) May 18. 1915. 11-12. Disp. by WILLIAM EWING GILMOUR of Glencassley and of Inveroykel, Turkey Red Dyer and Calico Printer, Alexandria, and residing at Woodbank House, Dumbartonshire-To John Robert Campbell, Shinness, Lairg,-of the lands of DUCHALLY containing 3744 Acres, with Salmon and other Fishings in or on the whole Rivers, Streams, Lochs and others, which are wholly or partly within or on or bound the lands and others disponed or any part thereof, being parts of the EARLDOM AND ESTATE of SUTHERLAND, in Parish of Creich, with Teinds. Dated May 10, 1915; with Warrant of Registration thereon, on behalf of said Grantee. Transmitted by Post, and presented by Don. Stewart, Register of Sasines.

Lib. 49. 152.

32 (No. 1) May 19. 1915. 10-10.30. Assig. by THOMAS DYKES, ALEXANDER ROSS and ALEXANDER PATRICK SMITH, Writers, Hamilton, as Trustees for whom it may concern-To Jessie Elizabeth McFarlane residing at Spencersyde, Hamilton,-of Bond (dated 16th and 19th, and recorded in this Register 22nd Oct. 1903) for £150, by Donald Macleod, Rector of Hamilton Academy, Hamilton, and his wife Inger Marie Schiöler or Macleod and Robert Alexander Macleod, M.D., Mill Road Infirmary, Liverpool, to Trustees of Jean Struthers or Dykes, -and also the following Pieces of ground at STOER, viz., (I.) 488 square Yards, with Teacher's Dwelling House, &c. thereon, bounded on the east by the Public Road from Lochinver to Drumbeg, (II.) 1452 square Yards, bounded on the north east by the Road to the Lower Grave Yard, and (III.) 1840 square Yards, with Buildings thereon, bounded on the east partly by said Public Road and partly by a Burn, all in Parish of Assynt. Dated May 5, 1915; with Warrant of Registration thereon, on behalf of said Assignee. Transmitted by Post, and presented by Don. Stewart, Register of Sasines.

Lib. 49. 155.

(No. 1) May 27. 1915. 11 - 12.Disp. by Trustees of the deceased ARTHUR JOHNSTON RYLE of "The Studios," Thurloe Square, London, and of "Bishopcote," Dornoch, Artist, with consent of Herbert Newton Wethered of Tighbourne Court, Witley, Surrey-To Marion Emeline Lund or Wethered, wife of said Herbert Newton Wethered,—of 2420 square Yards of ground at BISHOPFIELD, DORNOCH, bounded on the south east Transm of Sasin

35

Disch. Helmsd (dated for £200 Hotel, HELMS Bond [s **1915**: said Ro sented k

36 Minute BOARI Success COMMI duty of 10th Fe of the specified said res the east harra, f MENT, in said tration by Post,

37

Extract

obtaine Sheriffdo at the i LEVES Dunrobi and Est  $\mathbf{a}_{\mathbf{gainst}}$ Raynor James, – findinį Sutherla Feu-duty and has of 1600 front by west by SUTHĚ  $\mathbf{Earldom}$ being th Sutherla conform and in t Graham Sutherla and that into pos May 18, tration t by Post,

and north west by Roads, being part of the Earldom and Estate of SUTHERLAND, in Parish of Dornoch. Dated May 18 and 19, 1915; with Warrant of Registration thereon, on behalf of said Grantee. Transmitted by Post, and presented by Don. Stewart, Register of Sasines.

Lib. 49. 158.

(No. 1) Jun. 7. 1915. 10-10.30. 34Feu Ch. by GEORGE GRANVILLE SUTHERLAND, DUKE AND EARL OF SUTHERLAND-To Donald Sutherland, Farmer, Proncy, Dornoch,---of 1236 square Yards of ground at EAST HELMSDALE, bounded on the south east by a Service Road along the Shore, being part of the Entailed Earldom and Estate of SUTHERLAND and Country of REAY, in Parish of Kil-donan,--reserving Minerals. Dated Apr. 7, 1915; with Warrant of Registration thereon, on behalf of said Grantee.

38 Assig. 1 and by Pulrossi Compan under A Gilchris time at Leonard Feb. and Mar. 19] of Ospis ing land Lyon is HOSPI the Pen with Mi of the k rossie, c

Transmitted by Post, and presented by Don. Stewart, Register of Sasines.

Lib. 49. 161.

roods 21 falls of the Arable lands of Balnastrone, on the west side of the Burn of Spenziedale, (2) 15 Acres 32 falls of the Arable lands of Mains of Spenziedale now called Spinningdale, on the east side of said Burn, (3) 2 Acres 2 roods 29 falls of the Arable lands in occupation of . . . . Miller, (4) additional part of the lands of Spenziedale now called Spinningdale, consisting of 6 Acres 38 falls, to the eastward of said Mains, 8 Acres 1 rood 31 falls of Pasture ground, and 7 Acres 26 falls of natural Woods, extending in whole to 47 Acres 2 roods 21 falls, with the Mill of Spenziedale thereon, all contiguous and bounded on the south by the Kyle or Firth of Dornoch, on the north partly by the Road from Dornoch to Bonar by Loch Migdale and on the east partly by the Bay of Spinningdale, with Minerals, in Parish of Creich, with right to the Water of Loch Migdale, on the lands and Estate of Skibo, and to the Mill Dam of the Corn Mill and Mill Streams, and privilege of Moss from Mosses on Estate of Pulrossie, and right to Shores and to Stones from the lands of Pulrossie, Spenziedale or the Estate of Skibo, &c. Dated Jun. 24, 1915; with Warrant of Registration thereon, on behalf of said Assignees. Presented by William Cuthbert, Writer, Edinburgh.

#### Lib. 49. 172.

39 (No. 1) Jul. 16. 1915. 10-10.30. Extract Decr. of Sp. Serv. by Sheriff-Substitute of Ross, Cromarty and Sutherland-Of ALEXANDER McLEAN, Patearoa, Otago, New Zealand, as heir of his brother Neil McLean, Carpenter, Lairg,-in 800 square Yards of land in Village of LAIRG, bounded on the south west by the Public Road from Lairg to Tongue, being part of the Earldom and Estate of SUTHERLAND, in Parish of Lairg. Dated May 18, and recorded in Chancery Jun. 8, 1915; with Warrant of Registration thereon, on behalf of said Alexander McLean. Transmitted by Post, and presented by Don. Stewart, Register of Sasines.

### Lib. 49. 177.

40 (No. 1) Jul. 17. 1915. 11-12. Bond for £150, and Disp. in security, by GEORGE MURRAY, Carpenter, sometime in Dornoch, residing thereafter at 27 Roman Camps, Uphall, now at Bridge Street, Dornoch.—To Margaret Johnson or Bell, Bank of Scotland House, Dornoch, wife of John Bell, Bank Agent there,—of 260 square Yards of ground in BRIDGE STREET, DORNOCH [bounded on the west by said Street, on the south by a Street and on the east by WALLACE STREET, being part of the Earldom and Estate of SUTHERLAND, in Parish of Dornoch]. Dated Jul. 13, 1915; with Warrant of Registration thereon, on behalf of said Grantee. Transmitted by Post, and presented by Don. Stewart, Register of Sasines.

Lib. 49. 179.

41 (No. 1) Jul. 29. 1915. 11-12. Disch. by THE INVERNESS INVESTMENT AND PER-MANENT BUILDING SOCIETY,—disburdening of (I.) Bond (dated 25th, and recorded in this Register 28th Jan. 1904) for £125, and (II.) Bond (dated 31st Jan., and recorded in this Register 1st Feb. 1905) for £37, 10s., both by Hugh Grant, Mason, residing sometime at Embo Village, Dornoch, and afterwards at Fort William, Ontario, Canada,—797 square Yards of ground, with Buildings thereon, at EMBO, bounded on the south by the Public Road from Dornoch to Embo Village, being part of the Earldom and Estate of SUTHER-LAND, in Parish of Dornoch. Dated Jul. 13, 1915; with Warrant of Registration thereon, on behalf of said Hugh Grant and Peter Grant, Storeman, residing at Embo Village, Dornoch. Transmitted by Post, and presented by Don. Stewart, Register of Sasines.

Lib. 49. 181.

### 1915.

35 (No. 1) Jun. 11. 1915. 11-12. Disch. 'by ELIZABETH FRASER, Belgrave Arms Hotel, Helmsdale,—disburdening, to the extent of £1500, of Bond (dated 25th, and recorded in this Register 29th May 1909) for £2000, by Robert James Fraser, Hotelkeeper, Commercial Hotel, Helmsdale,—the subjects and others [in Village of HELMSDALE], first, second and third described in said Bond [see Minute No. 46, 29th May 1909]. Dated Jun. 8, 1915; with Warrant of Registration thereon, on behalf of said Robert James Fraser. Transmitted by Post, and presented by Don. Stewart, Register of Sasines.

Lib. 49. 168.

36 (No. 2) Jun. 11. 1915. 11-12. Minute (annexed to the Feu Ch. after mentioned) by THE BOARD OF AGRICULTURE FOR SCOTLAND, the Statutory Successors of the CONGESTED DISTRICTS (SCOTLAND) COMMISSIONERS,-restricting, to the sum of £1, the Feuduty of £1, 10s. payable under Feu Ch. (recorded in this Register 10th Feb. 1904) by said Commissioners, to the School Board of the Parish of Farr, and disburdening of said Feu-duty specified in said Feu Ch. so far as exceeding the amount of said restricted Feu-duty,  $-\frac{9}{100}$  Acre of ground, bounded on the eastern side by the Main Road from Bettyhill to Altna-harra, formerly part of Holding No. 15 of SYRE SETTLE-MENT, in Parish of Farr, being the Piece of ground described in said Feu Ch. Dated Jun. 1, 1915; with Warrant of Registration thereon, on behalf of said School Board. Transmitted by Post, and presented by Don. Stewart, Register of Sasines.

### Lib. 49. 169.

(No. 1) Jun. 28, 1915. 10-10.30 37 Extract Decr. of Declarator of Irritancy, ob non solutum canonem, obtained (in absence) in action in the Sheriff Court of the Sheriffdom of Ross and Cromarty and Sutherland, at Dornoch, at the instance of GEORGE GRANVILLE SUTHERLAND LEVESON GOWER, DUKE AND EARL OF SUTHERLAND, Dunrobin Castle, heir of entail in possession of the Earldom and Estate of Sutherland and the Country of Reay, Pursuer, against Lexy Graham Sutherland or James, wife of Daniel Raynor James, Bristol Villa, Aberavon, and said Daniel Raynor James, as her Curator and Administrator-in-Law, Defenders, -finding and declaring that the Defender Lexy Graham Sutherland or James is 2 years in arrear in payment of the Feu-duty of £3, 10s., payable for the subjects after mentioned, and has thereby incurred an irritancy, ob non solutum canonem, of 1600 square Yards of ground, bounded on the south east or front by the MAIN STREET of GOLSPIE, and on the south west by a Road, being part of the Earldom and Estate of SUTHERLAND and the Country of REAY (formerly the Earldom and Estate of SUTHERLAND), in Parish of Golspie, being the subjects feued to the now deceased George Graham Sutherland, Principal of St. Andrews College, County of Swansea, conform to Feu Ch., recorded in this Register 24th Oct. 1893, and in the *dominium utile* of which subjects the Defender Lexy Graham Sutherland or James, as heir of said George Graham Sutherland, is now in right),-that said Feu Ch. has become void, and that Pursuer, as heir of entail foresaid, is entitled to enter into possession of said subjects and to dispose thereof. Dated May 18, and extracted 22nd Jun. 1915; with Warrant of Registration thereon, on behalf of said Duke and Earl. Transmitted by Post, and presented by Don. Stewart, Register of Sasines.

Lib. 49. 170.

kes, viz., cc. ochthe II.) the all c of unsc of

55.

ON

. of

 $\mathbf{pert}$ 

-To

bert at east

18

on

ted

58.

KE

ne**r**.

\ST

oad tate

Kil-

Var-

tee.

1

ŀУ

 $\mathbf{n}$ 

16

le

ιh

d, al

to

ţh

s,

n-

ng

ly

ue

)n-

4,

nid

er,

6.

nd

ex-

₽—

of

her

ers,

pds

the

) of

; of

ited

and

as

 $\mathbf{peth}$ 

ond

2nd

 $\operatorname{ton}$ 

or

oad

5. **52.** 

> (No. 1) Jun. 30. 1915. 38 3-4.Assig. by EDITH WESTON or MURRAY, with consent of and by her husband WILLIAM MURRAY, sometime Farmer, Pulrossie, now Director of J..... Watson Lyall and Company, Limited, 118 Pall Mall, London-To Trustees under Ante-Nupt. Disp. and Assig. in Trust by Jane Georgina Gilchrist or Lyon, wife of Alexander Lyon residing sometime at 64 Ebury Street, London, and presently at 18 St. Leonard's Terrace, Chelsea,-of Bond (dated 7th and 10th Feb. and 5th and 8th Mar., and recorded in this Register 26th Mar. 1910) for £1000, by Trustees of the late John Reoch Gilchrist of Ospisdale, with consent therein mentioned,-over the following lands and others, of which said Jane Georgina Gilchrist or Lyon is the present Proprietrix, viz., (I.) the Town and lands of HOSPISDALE or OSPISDALE, with Mill, Mill lands, &c. and the Pendicle called Reaninish, (II.) Town and lands of Ardens, with Mill, Mill lands, &c., in Parish of Creich, and (III.) parts of the lands of Spinningdale, being part of the Estate of Pulrossie, consisting of the following Parcels, viz., (1) 7 Acres 3

42 (No. 1) Jul. 30. 1915. 10-10.30. Feu Ch. by GEORGE GRANVILLE SUTHERLAND, DUKE AND EARL OF SUTHERLAND—To The School Board of the Parish of Lairg,—of 5385 square Yards of ground, at MILINCLARIN, LAIRG, bounded on the west partly by ground already feued to said School Board, being part of the entailed Earldom and Estate of SUTHERLAND and the Country of REAY, in Parish of Lairg,—reserving Minerals. Dated May 18, 1915; with Warrant of Registration thereon, on behalf of said School Board. Transmitted by Post, and presented by Don. Stewart, Register of Sasines.

### Lib. 49. 183.

43 (No. 1) Aug. 23. 1915. 10-10.30. Disch. by HECTOR MUNRO MACKAY Solicitor, Dornoch, -disburdening of Bond (dated 22nd and 25th Dec. 1890,

2

r 9th Oct. 1871 e of Glencassley ight of Salmon s as half of the me forming the ehall, in Parish at Invernauld, ore and Rossal , extending to north or north ch, with Teinds, William Ewing Estate of Glennd disburdening nds of Duchally , and Teinds, remaining due es therein con-Dated May 4, behalf of said Donald, Writer,

Lib. 49. 126.

11—12. lencassley and Printer, Alexnbartonshire of the lands of non and other the and others, und the lands g parts of the b, in Parish of th Warrant of Transmitted er of Sasines.

Lib. 49. 152.

10 - 10.30. R ROSS and Hamilton, as ssie Elizabeth on,—of Bond Register 22nd or of Hamilton ne Schiöler or D., Mill Road hers or Dykes, STOER, viz., g House, &c. ad from Lochounded on the ard, and (III.) ounded on the by a Burn, all th Warrant of Transignee. rt, Register of

Lib. 49. 155.

11-12. 3 JOHNSTON ondon, and of at of Herbert y, Surrey-To said Herbert of ground at

### SUTHERLAND.

Transmitted by Post, and presented by Don. Stewart, Register of Sasines.

Lib. 49. 161.

35 (No. 1) Jun. 11. 1915. 11-12. Disch. by ELIZABETH FRASER, Belgrave Arms Hotel, Helmsdale,—disburdening, to the extent of £1500, of Bond (dated 25th, and recorded in this Register 29th May 1909) for £2000, by Robert James Fraser, Hotelkeeper, Commercial Hotel, Helmsdale,—the subjects and others [in Village of HELMSDALE], first, second and third described in said Bond [see Minute No. 46, 29th May 1909]. Dated Jun. 8, 1915; with Warrant of Registration thereon, on behalf of said Robert James Fraser. Transmitted by Post, and presented by Don. Stewart, Register of Sasines.

Lib. 49. 168.

36 (No. 2) Jun. 11. 1915. 11 - 12.Minute (annexed to the Feu Ch. after mentioned) by THE BOARD OF AGRICULTURE FOR SCOTLAND, the Statutory Successors of the CONGESTED DISTRICTS (SCOTLAND) COMMISSIONERS,--restricting, to the sum of £1, the Feuduty of £1, 10s. payable under Feu Ch. (recorded in this Register 10th Feb. 1904) by said Commissioners, to the School Board of the Parish of Farr, and disburdening of said Feu-duty specified in said Feu Ch. so far as exceeding the amount of said restricted Feu-duty,  $-\frac{9}{100}$  Acre of ground, bounded on the eastern side by the Main Road from Bettyhill to Altnaharra, formerly part of Holding No. 15 of SYRE SETTLE-MENT, in Parish of Farr, being the Piece of ground described in said Feu Ch. Dated Jun. 1, 1915; with Warrant of Registration thereon, on behalf of said School Board. Transmitted by Post, and presented by Don. Stewart, Register of Sasines.

### Lib. 49. 169.

(No. 1) Jun. 28. 1915. 37 10 - 10.30. Extract Decr. of Declarator of Irritancy, ob non solutum canonem, obtained (in absence) in action in the Sheriff Court of the Sheriffdom of Ross and Cromarty and Sutherland, at Dornoch, at the instance of GEORGE GRANVILLE SUTHERLAND LEVESON GOWER, DUKE AND EARL OF SUTHERLAND, Dunrobin Castle, heir of entail in possession of the Earldom and Estate of Sutherland and the Country of Reay, Pursuer, against Lexy Graham Sutherland or James, wife of Daniel Raynor James, Bristol Villa, Aberavon, and said Daniel Raynor James, as her Curator and Administrator-in-Law, Defenders, -finding and declaring that the Defender Lexy Graham Sutherland or James is 2 years in arrear in payment of the Feu-duty of £3, 10s., payable for the subjects after mentioned, and has thereby incurred an irritancy, ob non solutum canonem, of 1600 square Yards of ground, bounded on the south east or front by the MAIN STREET of GOLSPIE, and on the south west by a Road, being part of the Earldom and Estate of SUTHERLAND and the Country of REAY (formerly the Earldom and Estate of SUTHERLAND), in Parish of Golspie, being the subjects feued to the now deceased George Graham Sutherland, Principal of St. Andrews College, County of Swansea, conform to Feu Ch., recorded in this Register 24th Oct. 1893, and in the dominium utile of which subjects the Defender Lexy Graham Sutherland or James, as heir of said George Graham Sutherland, is now in right),-that said Feu Ch. has become void, and that Pursuer, as heir of entail foresaid, is entitled to enter into possession of said subjects and to dispose thereof. Dated May 18, and extracted 22nd Jun. 1915; with Warrant of Registration thereon, on behalf of said Duke and Earl. Transmitted by Post, and presented by Don. Stewart, Register of Sasines.

roods 21 falls of the Arable lands of Balnastrone, on the west side of the Burn of Spenziedale, (2) 15 Acres 32 falls of the Arable lands of Mains of Spenziedale now called Spinningdale, on the east side of said Burn, (3) 2 Acres 2 roods 29 falls of the Arable lands in occupation of . . . . Miller, (4) additional part of the lands of Spenziedale now called Spinningdale, consisting of 6 Acres 38 falls, to the eastward of said Mains, 8 Acres I rood 31 falls of Pasture ground, and 7 Acres 26 falls of natural Woods, extending in whole to 47 Acres 2 roods 21 falls, with the Mill of Spenziedale thereon, all contiguous and bounded on the south by the Kyle or Firth of Dornoch, on the north partly by the Road from Dornoch to Bonar by Loch Migdale and on the east partly by the Bay of Spinningdale, with Minerals, in Parish of Creich, with right to the Water of Loch Migdale, on the lands and Estate of Skibo, and to the Mill Dam of the Corn Mill and Mill Streams, and privilege of Moss from Mosses on Estate of Pulrossie, and right to Shores and to Stones from the lands of Pulrossie, Spenziedale or the Estate of Skibo, &c. Dated Jun. 24, 1915; with Warrant of Registration thereon, on behalf of said Assignees. Presented by William Cuthbert, Writer, Edinburgh.

### Lib. 49. 172.

39 (No. 1) Jul. 16. 1915. 10-10.30. Extract Decr. of Sp. Serv. by Sheriff-Substitute of Ross, Cromarty and Sutherland—Of ALEXANDER M<sup>c</sup>LEAN, Patearoa, Otago, New Zealand, as heir of his brother Neil M<sup>c</sup>Lean, Carpenter, Lairg,—in 800 square Yards of land in Village of LAIRG, bounded on the south west by the Public Road from Lairg to Tongue, being part of the Earldom and Estate of SUTHERLAND, in Parish of Lairg. Dated May 18, and recorded in Chancery Jun. 8, 1915; with Warrant of Registration thereon, on behalf of said Alexander M<sup>c</sup>Lean. Transmitted by Post, and presented by Don. Stewart, Register of Sasines.

Lib. 49. 177.

40 (No. 1) Jul. 17. 1915. 11--12. Bond for £150, and Disp. in security, by GEORGE MURRAY, Carpenter, sometime in Dornoch, residing thereafter at 27 Roman Camps, Uphall, now at Bridge Street, Dornoch--To Margaret Johnson or Bell, Bank of Scotland House, Dornoch, wife of John Bell, Bank Agent there,---of 260 square Yards of ground in BRIDGE STREET, DORNOCH [bounded on the west by said Street, on the south by a Street and on the east by WALLACE STREET, being part of the Earldom and Estate of SUTHERLAND, in Parish of Dornoch]. Dated Jul. 13, 1915; with Warrant of Registration thereon, on behalf of said Grantee. Transmitted by Post, and presented by Don. Stewart, Register of Sasines.

Lib. 49. 179.

41 (No. 1) Jul. 29. 1915. 11-12. Disch. by The INVERNESS INVESTMENT AND PER-MANENT BUILDING SOCIETY,-disburdening of (I.) Bond (dated 25th, and recorded in this Register 28th Jan. 1904) for £125, and (II.) Bond (dated 31st Jan., and recorded in this Register 1st Feb. 1905) for £37, 10s., both by Hugh Grant, Mason, residing sometime at Embo Village, Dornoch, and afterwards at Fort William, Ontario, Canada,-797 square Yards of ground, with Buildings thereon, at EMBO, bounded on the south by the Public Road from Dornoch to Embo Village, being part of the Earldom and Estate of SUTHER-LAND, in Parish of Dornoch. Dated Jul. 13, 1915; with Warrant of Registration thereon, on behalf of said Hugh Grant and Peter Grant, Storeman, residing at Embo Village, Dornoch. Transmitted by Post, and presented by Don. Stewart, Register of Sasines. Lib. 49. 181.

**lom and Estate Dated May 18 n thereon, on and presented** 

Lib. 49. 158.

10—10.30. LAND, DUKE erland, Farmer, ound at EAST Service Road om and Estate Parish of Kil-5; with Warsaid Grantee.

38 (No. 1) Jun. 30. 1915. 3-4. Assig. by EDITH WESTON or MURRAY, with consent of and by her husband WILLIAM MURRAY, sometime Farmer, Pulrossie, now Director of J . . . . . Watson Lyall and Company, Limited, 118 Pall Mall, London-To Trustees under Ante-Nupt. Disp. and Assig. in Trust by Jane Georgina Gilchrist or Lyon, wife of Alexander Lyon residing sometime at 64 Ebury Street, London, and presently at 18 St. Leonard's Terrace, Chelsea,-of Bond (dated 7th and 10th Feb. and 5th and 8th Mar., and recorded in this Register 26th Mar. 1910) for £1000, by Trustees of the late John Reoch Gilchrist of Ospisdale, with consent therein mentioned, ---over the following lands and others, of which said Jane Georgina Gilchrist or Lyon is the present Proprietrix, viz., (I.) the Town and lands of HOSPISDALE or OSPISDALE, with Mill, Mill lands, &c. and the Pendicle called Reaninish, (II.) Town and lands of Ardens, with Mill, Mill lands, &c., in Parish of Creich, and (III.) parts of the lands of Spinningdale, being part of the Estate of Pulrossie, consisting of the following Parcels, viz., (1) 7 Acres 3

42 (No. 1) Jul. 30. 1915. 10—10.30. Feu Ch. by GEORGE GRANVILLE SUTHERLAND, DUKE AND EARL OF SUTHERLAND—To The School Board of the Parish of Lairg,—of 5385 square Yards of ground, at MILINCLARIN, LAIRG, bounded on the west partly by ground already feued to said School Board, being part of the entailed Earldom and Estate of SUTHERLAND and the Country of REAY, in Parish of Lairg,—reserving Minerals. Dated May 18, 1915; with Warrant of Registration thereon, on behalf of said School Board. Transmitted by Post, and presented by Don. Stewart, Register of Sasines.

### Lib. 49. 183.

43 (No. 1) Aug. 23. 1915. 10-10.30. Disch. by HECTOR MUNRO MACKAY Solicitor, Dornoch, -disburdening of Bond (dated 22nd and 25th Dec. 1890,

2

and recorded in this Register 2nd Jan. 1891) for £40, by Jessie Mackay or Mackenzie, wife of Hugh Mackenzie, Cooper, Helmsdale (both now deceased), Catherine Harriet Mackenzie or Sim, wife of Alexander Sim, 16 George Street, Inverness, and Johan Isabella Mackenzie or Young (sometime designed Johan Isabella Mackenzie), wife of George Young, Engine Driver, Perth,-Lease (dated 20th Sept. 1853 and 23rd Sept. 1854, and recorded in this Register 26th Dec. 1890) by George Granville Sutherland Leveson Gower, Duke and Earl of Sutherland, K.G., to Hugh Mackenzie,-of 2 Lots of Building ground in Village of HELMSDALE, and Parish of Kildonan,—but in so far only as regards the following portion of the subjects leased, viz., Lot of ground measuring 52 Feet in front and 100 Feet backwards, and bounded on the south by SUTHERLAND STREET. Dated Jul. 26, 1915; with Warrant of Registration thereon, on behalf of said Catherine Harriet Mackenzie or Sim and Johan Isabella Mackenzie or Young. Transmitted by Post, and presented by R. Barron, Register of Sasines.

Lib. 49. 190.

44 (No. 2) Aug. 23. 1915. 10-10.30. Assig. by CATHERINE HARRIET MACKENZIE or SIM, with consent of and by her husband ALEXANDER SIM, 16 George Street, Inverness, and by JOHAN ISABELLA MAC-KENZIE or YOUNG, with consent of and by her husband GEORGE YOUNG, Engine Driver, Perth-To James Slater McKay, Fisherman, Old Coast Guard Station, Helmsdale, and his spouse Jane McKay, and the longest liver, in liferent, and said James Slater M<sup>e</sup>Kay, in fee, -of Lease (dated 20th Sept., 1853 and 23rd Sept. 1854, and recorded in this Register 26th Dec. 1890) by George Granville Sutherland Leveson Gower, Duke and Earl of Sutherland, K.G., to Hugh Mackenzie,of 2 Lots of Building ground in Village of HELMSDALE and Parish of Kildonan,—but in so far only as regards the following portion of the subjects leased, viz., Lot of ground measuring 52 Feet in front and 100 Feet backwards, and bounded on the south by SUTHERLAND STREET. Dated Aug. 7 and 9, 1915; with Warrant of Registration thereon, on behalf of said Assignees. Transmitted by Post, and presented by R. Barron, Register of Sasines.

Lib. 49. 192.

45 (No. 1) Aug. 30. 1915. 10—10.30. Ch. of Novod. by GEORGE GRANVILLE SUTHERLAND, DUKE AND EARL OF SUTHERLAND—To Elizabeth Fraser, Belgrave Arms Hotel, Helmsdale,—of the following subjects formerly disponed to said Grantee by Feu Ch. recorded in this Register 1st Jul. 1885, viz., 2 Lots of Building ground extending to 7059 square Feet, on which the House called sometime the SURREY AND BELGRAVE ARMS INN and now the BELGRAVE ARMS HOTEL has been built, bounded on the north by DUNROBIN STREET, on the south by MOUND STREET and on the east by STAFFORD STREET, HELMSDALE, being part of the Earldom and Estate of SUTHERLAND and the COUNTRY of REAY, in Parish of Kildonan,—reserving Minerals. Dated Jun. 4, 1915; with Warrant of Registration thereon, on behalf of said Grantee. Transmitted by Post, and presented by Don. Stewart, Register of Sasines.

Lib. 49. 194.

10-10.30. (No. 1) Sept. 4. 1915.  $\mathbf{46}$ Bond and Disp. in security,—whereby DONALD MACKAY and ALEXANDER NEIL MACDONALD, Solicitors, Thurso, bind their constituent ELLERINGTON WILLIAM BUCKLEY of the Public Works Department, Egypt, and also themselves, but only as Attorneys of said Ellerington William Buckley and not personally, to repay to John Murray, Gamekeeper, Kinloch, Parish of Tongue, the sum of £900, and in security said Donald Mackay and Alexander Neil Macdonald (as Attorneys foresaid and also as at present vest and seized in the subjects after mentioned, in virtue of Disp. ex facie absolute, dated 9th, and recorded in this Register 13th Nov. 1914, to them as Trustees for their Firm of MACKAY & MACDONALD, Solicitors, Thurso), dispone to said John Murray, $-1\frac{1}{2}$  Acres of ground, with House known as "ARDASSIE" thereon, at EAST BRORA, bounded on the south or south west by a new Road and on the south east by Brora Links, being part of the Earldom and Estate of SUTHERLAND, in Parish of Clyne. Dated Aug. 30, 1915; with Warrant of Registration thereon, on behalf of said John Murray. Transmitted by Post, and presented by Don. Stewart, Register of Sasines. Lib. 50. 3.

1

Fe

AN Wi

(fo

25

Ne

 $\mathbf{th}$ 

Bτ

rei

 $\mathbf{th}$ 

pa

an

 $\mathbf{M}$ 

 $^{\mathrm{th}}$ 

 $\mathbf{pr}$ 

D co

Je

W

Р

oı tl

N be

b

F

from Golspie to Helmsdale and on the south west by SUTHER-LAND STREET, BRORA, being part of the Entailed Earldom and Estate of SUTHERLAND and Country of REAY, in Parish of Clyne,—reserving Minerals. Dated Aug. 4, 1915; with Warrant of Registration thereon, on behalf of said Grantee. Transmitted by Post, and presented by Don. Stewart, Register of Sasines.

Lib. 50. 7.

48 (No. 1) Oct. 2. 1915. 11—12. Feu Ch. by GEORGE GRANVILLE SUTHERLAND, DUKE AND EARL OF SUTHERLAND—To William Gunn Munro, Blacksmith, Brora,—of 330 square Yards of ground, in Village of BRORA, bounded on the north by Road from Gower Street to the Public Road from Golspie to Helmsdale near the Road Bridge over the River Brora and on the east by another Road, being part of the EARLDOM AND ESTATE of SUTHERLAND AND THE COUNTRY OF REAY, in Parish of Clyne,—reserving Minerals. Dated Apr. 7, 1915; with Warrant of Registration thereon, on behalf of said Grantee. Transmitted by Post, and presented by Don. Stewart, Register of Sasines.

Lib. 50. 13.

49 (No. 1) Oct. 9. 1915. 10—10.30. Feu Ch. by GEORGE GRANVILLE SUTHERLAND, DUKE AND EARL OF SUTHERLAND—To Alexander Main, Fisherman, Helmsdale,—of 555 square Yards of ground, bounded on the north by SUTHERLAND STREET, HELMSDALE, being part of the Entailed Earldom and Estate of SUTHER-LAND, and the Country of REAY, in Parish of Kildonan, reserving Minerals. Dated Aug. 4, 1915; with Warrant of Registration thereon, on behalf of said Grantee. Transmitted by Post, and presented by Don. Stewart, Register of Sasines.

Lib. 50. 19.

50 (No. 1) Oct. 11. 1915. 3—4. Assig. by WILLIAM NICOL, Bookseller, 134 Bruntsfield Place, Edinburgh—To Jeannie Lennox Bourhill or Paton, widow, residing at 41 M<sup>c</sup>Donald Road, Edinburgh, to the extent of £150,—of Bond (dated 7th and 18th, and recorded in this Register 27th Oct. 1909) for £250, by Andrew Forsyth residing at 304 Morningside Road, Edinburgh, and his wife Isabella Mackay or Forsyth, to John Mackay, and Charles Young, as Trustees for the Firm of Mackay and Young,—and also, *inter alia*, 670 square Yards of ground, with Buildings thereon, bounded on the south by ST. GILBERT'S STREET, on the west by a common Lane and on the north by a Public Road, being part of the Earldom and Estate of SUTHERLAND, in Burgh of DORNOCH. Dated Oct. 7, 1915; with Warrant of Registration thereon, on behalf of said Assignee. Presented by F. C. Shearer, Writer, Edinburgh.

Lib. 50. 25.

[The Writ in the immediately preceding Minute is engrossed at length in the 5764th Book of the Division of this Register applicable to the County of Edinburgh, commencing on folio 90.]

51 (No. 1) Oct. 20. 1915. 2—3. Feu Ch. by GEORGE GRANVILLE SUTHERLAND, DUKE AND EARL OF SUTHERLAND—To Trustees for the United Free Church Congregation of Tongue,—of 1470 square Yards of ground at KIRKIBOLL, TONGUE, bounded on the west by the Road from Tongue Village to Ribigill and on the north partly by a Roadway, being part of the Entailed Earldom and Estate of SUTHERLAND and the Country of REAY, in Parish of Tongue,—reserving Minerals. Dated Oct. 7, 1915; with Warrant of Registration thereon, on behalf of said Grantees. Presented by Francis Grant. Writer. Edinburgh.

47 (No. 1) Sept. 9. 1915. 11-12. Feu Ch. by GEORGE GRANVILLE SUTHERLAND, DUKE AND EARL OF SUTHERLAND—To William Bruce, formerly Carpenter, Dunrobin, now residing in Brora,—of 340 square Yards of ground, bounded on the north by the Public Road Trobentou of a runoib orant, Willout, and allouight

Lib. 50. 25.

52 (No. 1) Oct. 21. 1915. 10—10.30. Disp. by ARCHIBALD ARROL & SONS, LIMITED, 24 Coleman Street, London, E.C.—To Louisa Gordon or Sutherland, widow of George Sutherland, Hotel Keeper, Sutherland Arms Hotel, Brora,—of 662 square Yards of ground in Village of BRORA, bounded on the south by the Public Road from Brora to Helmsdale and on the west partly by a Lane and partly by said Public Road, being part of the Earldom and Estate of SUTHERLAND and the Country of REAY, in Parish of Clyne. Dated Oct. 13, 1915; with Warrant of Registration thereon, on behalf of said Grantee. Transmitted by Post, and presented by Don. Stewart, Register of Sasines.

Lib. 50. 33.

1915.

THERarldom AY, in 1915; rantee. Register

50. 7.

-12. DUKE Munro, Village Street e Road

r Road,

LAND

reserv-

egistra-

y Post,

D. 13.

D.30. DUKE Fisherounded DALE, HER-

nan,---

ant of mitted ines. ). 19.

4. atsfield Paton, extent in this esiding sabella ng, as also, ereon, on the Road,

sented **25.** 

ND, in

arrant

ıs envision Edin-

--3. UKE Inited Yards west north n and Parish with ntees. SUTHERLAND.

53(No. 1) Oct. 25. 1915. 10 - 10.30. Feu Ch. by GEORGE GRANVILLE SUTHERLAND, DUKE AND EARL OF SUTHERLAND—To Trustees of the deceased William Begg, Merchant, Golspie,-of the following subjects (formerly held by virtue of (1) Lease, recorded in this Register 25th Oct. 1893, to said William Begg, of Lot of Building ground, No. 81 on Plan, and (2) Lease, with Minute thereto, recorded in this Register 14th May 1894, to said William Begg, of Lot of Building ground, No. 82 on Plan, which Leases have now been renounced), viz., 1067 square Yards of ground, bounded on the north west by the MAIN STREET of GOLSPIE, being part of the Entailed Earldom and Estate of SUTHERLAND and the Country of REAY, in Parish of Golspie,-reserving Minerals. Dated Oct. 8, 1915; with Warrant of Registration thereon, on behalf of said Trustees. Transmitted by Post, and presented by Don. Stewart, Register of Sasines.

Lib. 50. 35.

54 No. 1) Nov. 11. 1915. 10—10.30. Disch. by CHRISTINA ANNIE GRANT or BELL, with consent of and by her husband GEORGE BELL, sometime Jeweller, Dornoch,—disburdening of Bond (dated 23rd, and recorded in this Register 30th May 1898) for £400, by Williamina Mackay or Campbell (formerly Williamina Mackay), Postmistress, Dornoch,—630 square Yards of ground, bounded on the south by CASTLE STREET, DORNOCH, and on the east by Dornoch Burn [in Parish of Dornoch]. Dated Nov. 6, 1915; with Warrant of Registration thereon, on behalf of said Williamina Mackay or Campbell. Transmitted by Post, and presented by Don. Stewart, Register of Sasines.

#### Lib. 50. 42.

55 (No. 2) Nov. 11. 1915. 11-12. Disch. by Trustees of the HIGHLAND HEATH LODGE No. 411 BRANCH OF THE ABERDEEN DISTRICT OF THE BRITISH ORDER OF ANCIENT FREE GARDENERS' FRIENDLY SOCIETY,—disburdening of Bond (dated 18th and 20th, and recorded in this Register 22nd Nov. 1909) for £100, by George Munro, Draper, Bonar Bridge, with consent of Robert Munro, Euphemia Macdonald Munro and Mary Ann Munro, all residing at Bonar Bridge aforesaid,—the several Pieces of ground, with Dwelling Houses, '&c. thereon, in Village of BONAR and Parish of Creich, described in Feu Con. to which Robert Munro is a party, recorded in this Register 2nd May 1877 [see Minute No. 74, 2nd May 1877]. Dated Nov. 8, 1915; with Warrant of Registration thereon, on behalf of said George Munro. Transmitted by Post, and presented by Don. Stewart, Register of Sasines.

Lib. 50. 44.

56 (No. 1) Nov. 12. 1915. 10—10.30. Extract Decr. of Sp. Serv. (embracing a Gen. Serv.) by Sheriff of Chancery—Of ROSS HERBERT MURRAY, Shipping Clerk, residing at Clifton Lodge, No. 11 Montgomery Road, Newlands, Glasgow, as heir of his father Hugh Murray, Physician and Surgeon, Glasgow, and residing at Clifton Lodge aforesaid,—in, inter alia, Piece of Building ground at BONAR BRIDGE, with Dwelling House, &c. thereon, being part of the Estate and Barony of SKIBO and others, in Parish of Creich. Dated 22nd, and recorded in Chancery 26th Oct. 1915; with Warrant of Registration thereon, on behalf of said Ross Herbert Murray. Transmitted by Post, and presented by J. H. Leask, Register of Sasines.

Lib. 50. 45.

[The Writ in the immediately preceding Minute is en-

58 (No. 1) Dec. 10. 1915. 10-10.30. Not. Instrument, JOHN ALEXANDER WATSON, Woodland Cottage, Lairg,—of 500 square Yards of ground in Village of LAIRG, bounded on the north by the Public Road from Lairg to Rogart and on the east partly by an Occupation Road to Builnatobernich, being part of the Earldom and Estate of SUTHERLAND, in Parish of Lairg;—on Will (containing a Gen. Convey.), dated 15th Mar. 1915, by his grandfather John Murray Watson, Woodland Cottage, Lairg, otherwise designed John Watson, Merchant and Postmaster, Lairg ; and another Writ ; with Warrant of Registration thereon, on behalf of said John Alexander Watson. Transmitted by Post, and presented by Don. Stewart, Register of Sasines.

Lib. 50. 48.

59 (No. 2) Dec. 10. 1915. 10-10.30. Disp. by JOHN ALEXANDER WATSON, Woodland Cottage, Lairg—To Hugh Davidson, Merchant, there,—of the subjects in the immediately preceding Minute, with Buildings thereon. Dated Dec. 4, 1915; with Warrant of Registration thereon, on behalf of said Grantee. Transmitted by Post, and presented by Don. Stewart, Register of Sasines.

Lib. 50. 50.

60 (No. 1) Dec. 27. 1915. 10—10.30. Disp. by surviving Trustee of the deceased ROBERT MUNRO, Writer, Averon Bank, Alness—To Margaret Craig Robertson or Duncan, wife of William Duncan, Fishery Officer, Ballinoe, Culrain, Parish of Kincardine,—of 30 Poles of ground, with Houses, &c. thereon, in Village of BONAR BRIDGE, bounded on the north by the Road to Portnalick, on the east by a small Burn and on the south by the Kyle of Sutherland, being part of the lands and Estate of SKIBO. Dated Dec. 10, 1915; with Warrant of Registration thereon, on behalf of said Grantee. Transmitted by Post, and presented by T. Crossan, Register of Sasines.

Lib. 50. 52.

(No. 1) Dec. 29. 1915. 11 - 12.Certificate by a Notary Public, with reference to the sale of 795 square Yards of ground, with Buildings thereon, in Village of GOLSPIE, bounded on the south or front by the Road to the Free Church, being part of the Earldom and Estate of SUTHERLAND, in Parish of Golspie; which sale took place at the instance of THE INVERNESS INVESTMENT AND PERMANENT BUILDING SOCIETY, formerly at 16 Union Street, and presently at 59 Academy Street, Inverness, in virtue of the power of sale in Bond (dated 4th, and recorded in this Register 6th May 1899) for £135, by William Mackay "Roy," Fisherman, Golspie,—certifying that there has been submitted to said Notary Public a Statement of the Intromissions of said Society with the price of said subjects, from which it appears that no Surplus remains for consignation in Bank. Dated Dec. 28, 1915; with Warrant of Registration thereon, on behalf of said Society. Transmitted by Post, and presented by Don. Stewart, Register of Sasines.

Lib. 50. 54.

62 (No. 2) Dec. 29. 1915. 11—12. Disch. by THE NORTH OF SCOTLAND HERITABLE INVESTMENT COMPANY, LIMITED, 15 Lombard Street, Inverness,—disburdening of Bond (dated 9th, and recorded in this Register 15th Mar. 1909) for £50, by John Watson, retired Merchant and Postmaster, Lairg, to John Munro Middleton, the subjects and others described in said Bond [viz., 500 square Yards of ground, with Buildings thereon, in Village of LAIRG, bounded on the north by the Public Road from Lairg to Rogart and on the east partly by an Occupation Road to Builnatobernich, being part of the Earldom and Estate of SUTHER-LAND, in Parish of Lairg]. Dated Dec. 17, 1915; with Warrant of Registration thereon, on behalf of John Alexander Watson, Woodland Cottage, Lairg. Transmitted by Post, and presented by Don. Stewart, Register of Sasines.

25.

30. Colecland, Arms ge of Brora ly by te of lyne. rreon, pre-

**3**3.

grossed at length in the 4446th Book of the Division of this Register applicable to the County of the Barony and Regality of Glasgow, commencing on folio 188 .]

57 (No. 1) Nov. 26. 1915. 10—10.30. Disp. by MARY MACKAY or GILCHRIST residing in Brora, widow of Donald Gilchrist, who resided there—To Helen Katherine Hall of "Sunrise," Brora,—of 1067 square Yards of ground, with Buildings thereon, in Village of BRORA, bounded on the south by the Public Road from Golspie to Helmsdale, being part of the Earldom and Estate of SUTHER-LAND, in Parish of Clyne. Dated Nov. 24, 1915; with Warrant of Registration thereon, on behalf of said Grantee. Transmitted by Post, and presented by Don. Stewart, Register of Sasines.

Lib. 50. 46.

Lib. 50. 56.

63 (No. 1) Dec. 30. 1915. 10-10.30. Disp. (in virtue of the powers of sale in Bond, dated 4th, and recorded in this Register 6th May 1899, for £135, by William Mackay "Roy," Fisherman, Golspie) by THE INVERNESS INVESTMENT AND PERMANENT BUILDING SOCIETY, formerly at 16 Union Street, and presently at 59 Academy Street, Inverness—To Daniel George, Bank Agent, Golspie,--of 795 square Yards of ground, with Buildings thereon, in Village of GOLSPIE, bounded on the south or front by the Road to the Free Church, being part of the Earldom and Estate of SUTHERLAND, in Parish of Golspie. Dated Dec. 23, 1915; with Warrant of Registration thereon, on behalf of said Grantee. Transmitted by Post, and presented by Don. Stewart, Register of Sasines.

### Lib. 50. 57.

64 (No. 2) Dec. 30. 1915. 10-10.30. Disp. by GEORGE GRANVILLE SUTHERLAND LEVESON GOWER, DUKE AND EARL OF SUTHERLAND—To The Kirk Session of the Parish of Clyne, as Trustees for the Church and Parish of Clyne, and Congregation thereof,—of the following subjects holden by said Grantees of said Granter, under Feu Ch. recorded 15th Sept. 1906, viz., 2420 square Yards of ground, at NORTH BRORA, bounded on the east by the Public Road from Brora to Helmsdale and on the north by SHOE-MAKER STREET, being part of the Entailed Earldom and Estate of SUTHERLAND and the Country of REAY, in Parish of Clyne,—reserving Minerals (under burden of Feurights). Dated Nov. 25, 1915; with Warrant of Registration thereon, on behalf of said Grantees. Transmitted by Post, and presented by Don. Stewart, Register of Sasines.

Lib. 50. 61.

And the second s

EDINBURGH : PRINTED BY NEILL & COMPANY, LIMITED, FOR HIS MAJESTY'S STATIONERY ÖFFICE. Wt. 8/16.--1915.--N. & Co., Ltd. Gp. VII.

## INDEX OF PERSONS.

### SUTHERLAND.

# **1**916.

Louise, or Whitfield, 1

LIMITED, 5

George, 20, 34

Alexander, 32

John, 20

Adam Mackay, 20

George, Trustees of, 34

Georgiana Amy, or Murray, 14

Valued Rent Heritors of Parish of, 1

Church and Parish of, 3, 5 Heritors of Parish of, 5

Kirk Session of Parish of, 3, 5 CLYNELISH DISTILLERY COMPANY,

CARNEGIE-Andrew, 1

CLYNE-

COUPER-

COX-

CREICH-

CUTHBERT-

ARGO

Α

### HUNTER

G

ARGO---Archibald, 40, 41

Β

John, 18 BEGG— William, Trustees of, 25 BELL—

BAILLIE-

S. Schuller

 $\mathbf{D}$ 

GIBSON— Christina, or Turner, 32 Thomas, 32 GORDON— Kenneth, 10, 11 Louisa, or Sutherland, 40, 41 William, 41 GRANT— Neil, 45 GRAY— William, 30 GUNN— George, 30

George, 48, 49 DAVIE-BREMNĚR-Andrew Sutherland, 4 Donald Duncan, 23, 24 DRUMBEG-Elizabeth Janet Ann, or Horne, 23, 24 Free Presbyterian Church, Congrega-Η tion of, Trustees for, 26, 44 HADDOCK-Annie, or Jappy, 27 HALL- $\mathbf{C}$ Helen Katherine, 6  $\mathbf{F}$ HORNE-Elizabeth Janet Ann, or Bremner, 23,  $\mathbf{24}$ HOYES-Elizabeth, or Taylor, 15 CAMERON-FRASER-Kenneth, 43 Elizabeth, or Taylor, Trustees of, 15 Donald, 37 CAMPBELL-HUNTER----Elizabeth, 2 James, 8, 9 Thomas Murray, 12, 13 Robert James, 2 Jessie, or Ross, 8, 9 1

2	INNES	SUTHERLAND.	whitfield 1916
		M°EWEN— Elizabeth Gardiner, 7 Elizabeth Gardiner, Executor of, 7 John, 7 M°INTOSH—	· · · · · · · · · · · · · · · · · · ·
		Catherine, 30	
	_	Christina Jane, 30	
	Ι	George, 30 Helen, 30	S
		Johan Elizabeth, 30 Sarah Gray, or Mackay, 30 William George, 30	
INNES-		M°KAY	SINCLAIR-
Donald	1, 21	M°KENZIE—	Alexander, 25
	SS INVESTMENT AND PER- NENT BUILDING SOCIETY,	Bella, 43	George, 22, 23 SMITH—
44	NENT BUILDING SOCIETT,	Margaret, or Munro, 50	Elsie Bruce, or Munro, 48, 49
		Charles, Trustees of, 14, 17 M <sup>o</sup> LEOD— John, 27	STANDARD PROPERTY INVEST MENT COMPANY, LIMITED, 4, 2 STEWART—
		M°RAE—	Eliza, or Sutherland, 50
		Donald, 7	James, Trustees of, 20, 21 John William, 26, 29
			STUART (see STEWART)
	т		SUTHERLAND— Adam, 28
	$\mathbf{J}$		Alexander, 31
			Andrew, "Davie," 4
			Donald, 19, 27, 32, 46, 47 Donald Whyte (see Donald)
JAPPY		Μ	Eliza, or Stuart, 50
	, or Haddock, 27	LV.L	John Whyte, 46, 47 Louisa, or Gordon, 40, 41
			Magnus, 50
			Marion, or Sutherland, 31 SUTHERLAND—
		MANN	Cromartie Sutherland Leveson Gowe
		Christina, or Macdonald, 37	Duke and Earl of, 20, 21, 50 George Granville, Duke and Earl of
		MENNIE— Adam, 36	
	K	James, 36	George Granville Sutherland, Dul
		MORRISON George, 33, 42, 43	and Earl of, 6, 12, 30, 31, 32, 38, 4 George Granville Sutherland Levesc
		MUNDELL-	Gower, Duke and Earl of, 5, 13, 2
	•	Walter, 42 William Charles, 42	30, 33, 41 George Granville William Sutherlan
KENNED Harry	Y— Angus Alex <b>a</b> nder, 16	MUNRO-	Leveson Gower, Duke and Earl o
110117	Tingus Thonandor, 10	Elsie Bruce, or Smith, 48, 49	36, 46, 47
		Margaret, or MacKenzie, 50 MURRAY	
		David, 36	
		Georgiana Amy, or Cox, 14	
	$\mathbf{L}$		
			Т
		N	
LEWIS-	N	TN T	
Robert LOBNITZ-	t Norman, 17, 18 		TAYLOR-
	Christian, Trustees of, 20, 21	1	Elizabeth, or Hoyes, 15 Elizabeth, or Hoyes, Trustees of, 15
		NORTHERN LIGHTHOUSES-	THURSO AND NORTH OF SCOTLAN
		Commissioners of, 29	GAS CORPORATION, Limited, 3 TURNER—

### MAC (see M<sup>o</sup>)

M°

R

M°AULAY— Alfred Newton, 24 M°DONALD— Alexander, 19 Christina, or Mann, 37 George, 39 James George, 39 William, 35, 37

and the second second

RITCHIE Robert Lamont, 48, 49 ROSE Bessie, or Watson, 14, 22 James Munro, 14 ROSS Alexander, Executor of, 49 David, 49 Jessie, or Campbell, 8, 9 Peter Murray, 15, 16 W

WATSON— Bessie, or Rose, 14, 22 WEBB— Williamina, or Turner 32 WHITFIELD— Louise, or Carnegie, 1

Wt. 35/14.-1916.-N. & Co., Ltd. Gp. 7.

٠

## INDEX OF PLACES.

SUTHERLAND.

<u>1916.</u>

ASSYNT INCHARD 4 D A G Assynt, 26, 44 Dog Street, 30 Auchnacarnin, 29 Gallowshill, Dornoch, 15, 16 Dornoch-- Roads and Streets with proper Golspienames (see under initial letters) Roads and Streets with proper - Subjects in or about, 48, 49 names (see under initial letters) Subjects in or about, 4, 17, 18, 19, 38 Drummuie, 17, 18 Dunrobin Street, 2, 8 Gower Street, 41, 45 Durine, 46, 47 В Badcall, 7 E

Bettyhill, 50 Bonar Bridge, 1 Brora, 5, 6, 10, 11, 12, 13, 24, 31, 40, 45 — East, 31 — North, 3, 5 — Roads and Streets with proper names (see under initial letters)	East—Easter (see under respective final or proper names)	<b>H</b> Helmsdale, 2, 8, 9, 27, 34
С	F	, I
Clashmore, 29 Clyne Parish Church, 5 Culkein, 29	Feling, 43	Inchard, 7

ī

2	KINLOCHBERVIE	SUTHERLAND.	<b>WEST</b> 1916.
	K	N	8
Lairg Laxfo Lilles Lochi	L 5, 28 Lower, 39 ord, Loch, Islands in, 33, 42 hall Street, 2 inver, 43, 44 -Lower (see under respective final or proper names)	North (see under respective final or proper names) P Pitfure, West, 35, 37	Shin House, 39 Shoemaker Street, 3, 5 Skibo, 1 Stafford Street, 27 Stourhead, 29 Strath Fleet, 35, 37 Strathnaver Street, 27 Sutherland, 4, 6, 12, 13, 14, 15, 16, 17, 18, 19, 20, 21, 22, 23, 24, 28, 30, 31, 32, 33, 34, 35, 37, 38, 40, 42, 43, 45, 48, 49, 50 — Roads and Streets with proper names (see under initial letters) Sutherland Street, 2
	Μ	R	W
Main	Street, 25, 32, 36	Reay, 6, 7, 12, 13, 17, 18, 19, 25, 30, 31, 32, 33, 38, 40, 42, 45, 46, 47	West—Wester (see under respective final or proper names)

•

.

Wt. 35/14.---1916.---N. & Co., Ltd. Gp. 7.

### SUTHERLAND.

# 1916.

1 (No. 1) Jan. 7. 1916. 1-2. Feu Ch. by ANDREW CARNEGIE of Skibo, and LOUISE WHITFIELD or CARNEGIE, spouses-To the Valued Rent Heritors of the Parish of Creich, and their respective successors in the lands belonging to them as such Heritors,---of the following Piece of ground, for the erection thereon of a Church, &c. to be used as a place of Public Worship, and ultimately as the Parish Church of said Parish, viz., ‡ Acre of ground in Village of BONAR BRIDGE, bounded on the north by the Public Road from Migdale to Bonar Bridge and on the west by a Service Road 15 Feet wide, being part of the Estate of SKIBO, in Parish of Creich,—reserving a servitude right of Wayleave for a Water Pipe. Dated Nov. 30, 1915; with Warrant of Registration thereon, for preservation as well as for publication, on behalf of said Grantees. Presented by J. Murray Goodall, Writer, Edinburgh.

Lib. 50. 65.

2 (No. 1) Jan. 12. 1916. 11-12. Disch. by ELIZABETH FRASER, Belgrave Arms Hotel, Helmsdale,-discharging, to the extent of £500 remaining due, Bond (dated 25th, and recorded in this Register 29th May 1909) for £2000, by Robert James Fraser, Hotelkeeper, Com-mercial Hotel, Helmsdale, and *disburdening* thereof,—the subjects and others [in Village of HELMSDALE] first, second and third described in said Bond [see Minute No. 46, 29th May 1909]. Dated Jan. 8, 1916; with Warrant of Registration thereon, on behalf of said Robert James Fraser. Transmitted by Post, and presented by Don. Stewart, Register of Sasines.

Lib. 50. 68.

(No. 1) Jan. 17. 1916. 10-10.30. 3

Village of GOLSPIE, being part of the Earldom and Estate of SUTHERLAND, in Parish of Golspie. Dated Jan. 17, 1916; with Warrant of Registration thereon, on behalf of said Andrew Sutherland "Davie." Transmitted by Post, and presented by Don. Stewart, Register of Sasines.

Lib. 50. 71.

5 (No. 1) Jan. 25. 1916. 11—12. Con. of Excambion between GEORGE GRANVILLE SUTHER-LAND LEVESON GOWER, DUKE AND EARL OF SUTHER-LAND, Dunrobin Castle, Golspie, and THE CLYNELISH DISTILLERY COMPANY, LIMITED, 12 Torphichen Street, Edinburgh, Heritors of the Parish of Clyne, on behalf of themselves and the other Heritors of said Parish (on the one part), and THE KIRK SESSION OF THE PARISH OF CLYNE, as Trustees for the CHURCH AND PARISH OF CLYNE, and CONGRE-GATION thereof (on the other part), containing (I.) Disp. by said Duke and said Company as Heritors foresaid—To said Kirk Session, as Trustees foresaid, ---of the Site of the present Church of the Parish of CLYNE, with Church thereon, situated about 2 Miles north west of the Town of BRORA, in Parish of Clyne; and (II.) Disp. by said Kirk Session, as Trustese foresaid—To said Duke and said Company, for themselves as Heritors foresaid, and for all others the Heritors of said Parish,---of the following subjects to be held in all time coming as the Parish Church of said Parish of Clyne, viz., 2420 square Yards of ground, with Chapel of Ease, &c. thereon, at NORTH BRORA, bounded on the east by the Public Road from Brora to Helmsdale and on the north by SHOEMAKER STREET, in Parish of Clyne (excepting Minerals). Dated Jan. 3, 6 and 13, 1916; with two Warrants of Registration thereon, for preservation as well as for publication, one on behalf of said Duke and said Company, as Heritors foresaid, and for all others the Heritors of said Parish, and the other on behalf of said Kirk Session, as Trustees foresaid. Transmitted by Post, and presented by Don. Stewart, Register of Sasines.

Minute of Consolidation by THE KIRK SESSION OF THE PARISH OF CLYNE, as Trustees for the CHURCH AND PARISH of CLYNE and Congregation thereof, -consolidating the Property with the immediate Superiority of 2420 square Yards of ground at NORTH BRORA, bounded on the east by the Public Road from Brora to Helmsdale and on the north by SHOEMAKER STREET, in Parish of Clyne. Dated Jan. 6, 1916; with Warrant of Registration thereon, on behalf of said Kirk Session, as Trustees foresaid. Transmitted by Post, and presented by Don. Stewart, Register of Sasines.

Lib. 50. 69.

1

4 (No. 1) Jan. 21. 1916. 10-10.30. Disch. by the STANDARD PROPERTY INVESTMENT COMPANY, LIMITED, Edinburgh,—disburdening of Bond (dated 7th, and recorded in this Register 8th Jul. 1902) for £75, by Andrew Sutherland "Davie," Fisherman, Golspie,—579 square Yards of ground, with Buildings thereon [bounded on the front or south east by the line of proposed new Street and on the north east by the line of proposed new Road], in

Lib. 50. 72.

6 (No. 2) Jan 25. 1916. 11-12 Feu Ch. by GEORGE GRANVILLE SUTHERLAND, DUKE AND EARL OF SUTHERLAND-To Helen Katherine Hall, Sunrise, Brora,-of 389 square Yards of ground, in Village of BRORA, bounded on the south by the Public Road through said Village and on the west by ground now belonging to said Grantee, being part of the Entailed EARLDOM AND ESTATE or SUTHERLAND and the Country of REAY, in Parish of Clyne,—reserving Minerals. Dated Jan. 17, 1916; with Warrant of Registration thereon, on behalf of said Grantee. Transmitted by Post, and presented by Don. Stewart, Register of Sasines.

Lib. 50. 77.

10-10.30. (No. 1) Feb. 9. 1916. 7 Not. Instrument, JOHN MCEWEN, Joiner, residing at Woodbine, Aberuthven by Auchterarder, Executor dative duly confirmed of ELIZABETH GARDINER M°EWEN, who resided at Ochil View, Aberuthven aforesaid,—of, to the extent of £80 (remaining due of the sum of £100), Bond (dated 4th, and recorded in thisRegister 13th Mar. 1908) by Donald MacRae, Teacher, Badcall, Inchard by Lairg, to, *inter alios*, said Elizabeth Gardiner M°Ewen, for said £100,—over 1204 square Yards of ground at BADCALL, INCHARD, bounded on the south by the Public Road from Kinlochbervie to Rhiconich, weing part of the Estate and Country of REAY, in Parish of Eddrachilles; —on Confirmation Dative of said Elizabeth Gardiner M°Ewen, expede before the Sheriff of Perthsh re on 28th Jan. 1916; with Warrant of Registration thereon, on behalf of said John M°Ewen, Executor dative toresaid. Transmitted by Post, and pretented by Don. Stewart, Reg.ster of Sasines.

Lib. 50. 84.

8 (No. 1) Mar. 30. 1916. 2—3. Not. Instrument, JESSIE ROSS or CAMPBELL, Bun Ilidh Cottage, Helmsdale, widow of James Campbell, Inspector of Poor there,—of an irregularly shaped Piece of ground on the north side of and extending 93 Feet 3 inches along DUNROBIN STREET, HELMSDALE, and bounded on the east by and extending 65 Feet 9 inches along a Lane 10 Feet wide, being part of the Earldom and Estate of SUTHERLAND, in Parish of Kildonan;—on Extract Holograph Will (containing a Gen. Convey.), dated 16th Aug. 1892, and registered in Books of Council and Session 1st Dec. 1915, by said James Campbell; and another Writ; with Warrant of Registration thereon, on behalf of said Jessie Ross or Campbell. Transmitted by Post, and presented by Don. Stewart, Register of Sasines.

### Lib. 50. 86.

9 (No. 2) Mar. 30. 1916. 2--3. Not. Instrument, JESSIE ROSS or CAMPBELL, Bun Illidh Cottage, Helmsdale, widow of James Campbell, Inspector of Poor (sometime Teacher) there,—of 8643 square Feet of ground on the north side of the Old Road from Helmsdale to Caithness, in the Village of HELMSDALE, forming part of the Earldom and Estate of SUTHERLAND, in Parish of Kildonan;—on Extract Holograph Will (containing a Gen. Convey.), dated 16th Aug. 1892, and registered in Books of Council and Session 1st Dec. 1915, by said James Campbel; and another Writ; with Warrant of Registration thereon, on behalf of said Jessie Ross or Campbell. Transmitted by Post, and presented by Don. Stewart, Register of Sasines.

Lib. 50. 88.

### Lib. 50. 89.

11 (No. 2) Apr. 3. 1916. 10-10.30. Not. Instrument, Trustees of the deceased KENNETH and the Country of REAY, in Parish of Clyne,—reserving Minerals. Dated Apr. 19, 1916; with Warrant of Registration thereon, on behalf of said Grantee. Transmitted by Post, and presented by Don. Stewart, Register of Sasines.

Lib. 50. 93.

13 (No. 1) May 18. 1916. 10-10.30. Con. of Excambion between GEORGE GRANVILLE SUTHER-LAND LEVESON GOWER, DUKE AND EARL OF SUTHER-LAND, and THOMAS MURRAY HUNTER, Woollen Manufacturer, Brora, containing (I.) Disp. by said Duke-To said Thomas Murray Hunter,-of 15871 square Feet of ground, No. II on relative Copy Sketch, in Village of BRORA, bounded on the south and west by subjects belonging to said Thomas Murray Hunter, forming part of the entailed Estate of the Earldom and Estate of SUTHERLAND and the Country of REAY, in Parish of Clyne (under reservation of Minerals); and (II.) Disp. by said Thomas Murray Hunter-To said Duke, as heir of entail in possession of said entailed Estate,-of 1001 square Feet of ground, No. I on said relative Copy Sketch, in Village of BROKA and Parish of Clyne, forming part of the subjects [2 Acres 2 roods 35 poles 12 yards] described in Disp. to said Thomas Murray Hunter, recorded in this Register 16th Jul. 1912,—under declaration that said second mentioned Piece of ground shall be held to be a part of said Entailed Estate. Dated Apr. 4 and 19, 1916; with two Warrants of Registration thereon, for preservation as well as for publication, one on behalf of said Duke, heir of entail foresaid, and the other on behalf of said Thomas Murray Hunter. Transmitted by Post, and presented by Don. Stewart, Register of Sasines.

Lib. 50. 100.

14 (No. 2) May 18. 1916. 11-12. Disch. by Trustees of the late CHARLES MACLEAN, Draper, Golspie,—disburdening of Bond (dated 3rd, and recorded in this Register 5th Dec. 1900) for £175, by the late James Munro Rose, Sanitary Inspector, Brora, to Georgiana Amy Cox or Murray,—8177 square Feet of ground, on the north side of the Road from Brora Bridge to the Colliery, forming part of the Earldom and Estate of SUTHERLAND, in Parish of Clyne. Dated May 15, 1916; with Warrant of Registration thereon, on behalf of Bessie Watson or Rose, widow of said James Munro Rose residing sometime at Hawthorn Bank, Brora, and presently at 45 Talbot Road, Northampton. Transmitted by Post, and presented by Don. Stewart, Register of Sasines.

Lib. 50. 106.

15 (No. 1) May 19. 1916. 11-12. 4 Disch. by Trustees of the deceased ELIZABETH HOYES or TAYLOR of Saint Michael's, Dornoch, widow,—disburdening of Bond (dated 16th, and recorded in this Register 20th Dec. 1904) for £350, by Peter Murray Ross, Merchant, 9 Bread Street, London, E.C., to said Elizabeth Hoyes or Taylor,— 4980 square Yards of ground, at GALLOWSHILL, DORNOCH, bounded on the north by the new Road to Bishopfield from the Dornoch to Little Ferry Public Road, being part of the Earldom and Estate of SUTHERLAND, in Parish of Dornoch. Dated May 4 and 11, 1916; with Warrant of Registration thereon, on behalf of said Peter Murray Ross. Transmitted by Post, and presented by Don. Stewart, Register of Sasines.

#### Lib. 50. 108.

16 (No. 2) May 19. 1916. 11-12. Disch. by the Rev. HARRY ANGUS ALEXANDER KENNEDY, D.D., D.Sc., sometime Minister at Callender of the GORDON, General Merchant (otherwise Merchant), Brora, of 449 square Yards of ground in Village of BRORA, bounded on the north by the Public Road, on the south by an Accommodation Road and on the west by the junction of the Public Road and accommodation Road, being part of the Earldom and Estate of SUTHERLAND, in Parish of Ciyne;—on Extract Gen. Trust Disp. and Settl., dated 31st Mar., and registered in Books of Council and Session 17th Apr. 1913, by said Kenneth Gordon; and another Writ; with Warrant of Registration thereon, on behalf of said Trustees. Transmitted by Post, and presented by Don. Stewart, Register of Sasines.

Lib. 50. 91.

12 (No. 1) May 13. 1916. 12—1. Feu Ch. by GEORGE GRANVILLE SUTHERLAND, DUKE AND EARL OF SUTHERLAND—To Thomas Murray Hunter, Woollen Manufacturer, Brora,—of 1245 square Yards of ground, in BRORA, bounded on the east partly by the Public Road from Brora to Helmsdale, on the west by subjects belonging to said Grantee, and on the north by a Roadway, being part of the entailed Earldom and Estate of SUTHERLAND United Free Church of Scotland, now Professor of New Testament Language, Literature and Theology, New College, Edinburgh, *disburdening* of Bond (dated 31st Jan., and recorded in this Register 3rd Feb. 1905) for £350, by Peter Murray Ross, Merchant, 9 Bread Street, London, E.C.,—the subjects in the immediately preceding Minute. Dated May 4, 1916; with Warrant of Registration thereon, on behalf of said Peter Murray Ross. Transmitted by Post, and presented by Don. Stewart, Register of Sasines.

Lib. 50. 110.

17 (No. 1) May 20. 1916. 10-10.30. Disch. by Trustees of the late CHARLES MACLEAN, Draper, Golspie,—disburdening of Bond (dated 9th, and recorded in this Register 10th Sept. 1910) for £450, by Robert Norman Lewis, M.R.C.V.S., sometime residing in Golspie and now Capt., Army Veterinary Corps (Territorial), Fife and Forfar Yeomanry, presently stationed at Flixton Hall, Bungay, Suffolk,—3720 square Yards of ground to the west of the Village of GOLSPIE, and bounded on the south by the Public Road from Golspie to Dornoch, lately forming part of the Farm of DRUMMUIE, part of the Earldom and Estate of SUTHERLAND and Country of REAY, in Parish of Golspie. Dated May 15, 1916; with Warrant of Registration thereon, on behalf of said Robert Norman Lewis. Transmitted by Post, and presented by Don. Stewart, Register of Sasines.

Lib. 50. 111.

18 (No. 2) May 20. 1916. 10-10.30. Disp. by ROBERT NORMAN LEWIS, M.R.C.V.S., sometime residing in Golspie, and now a Capr. in the Army Veterinary Corps (Territorial), presently stationed at Flixton Hall, Bungar Suffolk-To John Baillie, retired Merchant, late of Kandy, Ceylon, residing sometime at Cromartie Villa, Dornoch, and presently at Windsor Lodge, Strathpeffer, —of the subjects in the immediately preceding Minute, with Buildings thereon. Dated May 12, 1916; with Warrant of Registration thereon, on behalf of said Grantee. Transmitted by Post, and presented by Don. Stewart, Register of Sasines.

### Lib. 50. 113.

19 (No. 1) May 22. 1916. 10-10.30. Disch. by DONALD SUTHERLAND, Farmer, Proncy, Dornoch, -disburdening of Bond (dated 12th, and recorded in this Register 15th Jun. 1912) for £100, by Alexander Macdonald, Fisherman, Golspie,-the subjects described in said Bond [wherein are described 1181 square Yards of ground, with Buildings thereon, at the west end of the Village of GOLSPIE, and bounded on the south east partly by a Road, being part of the Earldom and Estate of SUTHERLAND and the Country of REAY, in Parish of Golspie]. Dated May 19, 1916; with Warrant of Registration thereon, on behalf of said Alexander Macdonald. Transmitted by Post, and presented by Don. Stewart, Register of Sasines.

Lib. 50. 115.

20 (No. 1) May 23. 1916. 10-10.30. Assig. by Trustees of the late HENRY CHRISTIAN LOBNITZ, Shipbuilder and Engineer, Renfrew-To Adam Mackay Couper, John Couper and George Couper, Fishcurers, Helmsdale, and the survivors and survivor,—of, to the extent of £6000, Bond (dated 13th, and recorded in this Register 18th Feb. 1895) for £25,000, by Cromartie Sutherland Leveson Gower, Duke and Earl of Sutherland, to Trustees of James Stewart,-and also the Earldom and Estate of SUTHERLAND, in the Counties of Sutherland and Ross and Cromarty (formerly in the Counties of Sutherland and Ross) as described in Disp. and Deed of Entail by the late George Granville William Sutherland Leveson Gower, Duke and Earl of Sutherland, recorded in the Divisions of this Register applicable to the Counties of Sutherland and Ross 5th Nov. 1878, and in which said lands and others are declared to be designed and known by the Earldom and Estate of Sutherland (under exceptions). Dated May 2, 4, 5 and 8, 1916; with Warrant of Registration thereon, on behalf of said Adam Mackay Couper, John Couper and George Couper. Transmitted by Post, and presented by Don. Stewart, Register of Sasines. (See Ross AND CROMARTY.)

### Lib. 50. 116.

(No. 2) May 23. 1916. 10-10.30. 21Assig. by Trustees of the late HENRY CHRISTIAN LOBNITZ, Shipbuilder and Engineer, Renfrew—To Donald Innes, Farmer, Borlum, Reay,—of, to the extent of £4000, the Bond specified in the immediately preceding Minute,—and also the lands and others in said Minute. Dated May 2, 4, 5 and 8, 1916; with Warrant of Registration thereon, on behalf of said Assignee. Transmitted by Post, and presented by Don. Stewart, Register of Sasines. (See Ross and CROMARTY.)

Manufacturer, Brora-To Elizabeth Janet Ann Horne or Bremner, wife of said Donald Duncan Bremner,---of the subjects in the immediately preceding Minute. Dated May 15 and 17, 1916; with Warrant of Registration thereon, on behalf of said Grantee. Transmitted by Post, and presented by Don. Stewart, Register of Sasines.

#### Lib. 50. 138.

(No. 5) May 23. 1916. 2411-12. Bond for £150 by ELIZABETH JANET ANN HORNE or BREMNER and her husband DONALD DUNCAN BREMNER, Mineral Water Manufacturer, Brora—To Alfred Newton Macaulay, Solicitor, Golspie, and in security, (I.) Disp. by said Elizabeth Janet Ann Horne or Bremner, with consent of and by her husband said Donald Duncan Bremner,-of the subjects in the two immediately preceding Minutes; and (II.) Disp. by said Donald Duncan Bremner,—of 1349 square Yards of ground, with Buildings thereon, in Village of BRORA, bounded on the east by the Public Road or Street leading to the Fishertown of Brora, being part of the Earldom and Estate of SUTHERLAND, in Parish of Clyne. Dated May 17, 1916; with Warrant of Registration thereon, on behalf of said Grantee. Transmitted by Post, and presented by Don. Stewart, Register of Sasines.

Lib. 50. 140.

(No. 1) May 26. 1916. 11-12. Disp. by Trustees of the deceased WILLIAM BEGG, Merchant, Golspie-To Alexander Sinclair, Draper, Golspie,-of 1067 square Yards of ground, bounded on the north west by the MAIN STREET of GOLSPIE, being part of the Earldom and Estate of SUTHERLAND and the Country of REAY, in Parish of Golspie; with Warrant of Registration thereon, on behalf of said Grantee. Transmitted by Post, and presented by Don. Stewart, Register of Sasines.

#### Lib. 50. 144.

26 (No. 1) May 27. 1916. 10-10.30. Feu Ch. by JOHN WILLIAM STEWART of Assynt (and subscribed by Attorney on his behalf)-To Trustees for the Congregation of the Free Presbyterian Church of Scotland, worshipping at Drumbeg, Stoer, Lochinver,-of 1950 square Yards of ground on the west side of the Public Road from Lochinver to Lairg, being part of the Estate of ASSYNT, in Parish of Assynt,—reserving Minerals. Dated Apr. 11, 1916; with Warrant of Registration thereon, on behalf of said Grantees. Transmitted by Post, and presented by Don. Stewart, Register of Sasines.

Lib. 50. 146.

27 (No. 2) May 27. 1916. 10-10.30. Assig. by ANNIE JAPPY or HADDOCK residing at Thorndale, Ontario, Canada, widow-To Donald Sutherland, Farmer, Proncy, Dornoch,-of Lease (dated 11th and 22nd Sept. 1848, and recorded in General Register of Sasines 8th Nov. 1860) by the deceased George Granville Sutherland Leveson Gower, Duke and Earl of Sutherland, to John Macleod,-of 2 Lots of Building ground, measuring 90 Feet in front and 118 Feet backwards, bounded on the north or front side by STRATH-NAVER STREET and on the east by STAFFORD STREET, HELMSDALE, in Parish of Kildonan. Dated Feb. 28, 1916; with Warrant of Registration thereon, on behalf of said Assignee. Transmitted by Post, and presented by Don. Stewart, Register of Sasines.

### Lib. 50. 151.

Lib. 50. 126.

22(No. 3) May 23. 1916. 11 - 12Disp. by BESSIE WATSON or ROSE, widow, residing sometime at Hawthorn Bank, Brora, and presently at 12 Lea Road Northampton-To George Sinclair, Hotelkeeper, Station Hotel, Brora,-of 8177 square Feet of ground, with Buildings thereon, on the north side of the Road from Brora Bridge to the Colliery, forming part of the Earldom and Estate of SUTHERLAND, in Parish of Clyne. Dated May 6, 1916; with Warrant of Registration thereon, on behalf of said Grantee. Transmitted by Post, and presented by Don. Stewart, Register of Sasines.

Lib. 50. 136.

(No. 4) May 23. 1916. 11 - 12. 23Disp. by GEORGE SINCLAIR, Hotelkeeper, Station Hotel, Brora, with consent of Donald Duncan Bremner, Mineral Water

(No. 1) Jun. 8. 1916. Bond for £30, and Disp. in security, by ADAM SUTHERLAND, Saddler and Registrar, Lairg—To The Standard Property Investment Company, Limited, Edinburgh,—of 1356 square Yards of ground, with Buildings thereon, at LAIRG, bounded on the south or front by the Village Street or Public Road from Lairg to Rogart and on the west by a Road leading to the Lairg Church, being part of the Earldom and Estate of SUTHERLAND, in Parish of Lairg. Dated Jun. 1, 1916; with Warrant of Registration thereon, on behalf of said Company. Presented by Fred. Hastings, Writer, Edinburgh.

Lib. 50. 153.

29 (No. 1) Aug. 14. 1916. 10-10.30. Memorandum between JOHN WILLIAM STEWART of Assynt, immediate Superior of the subjects described in Feu Disp. to Commissioners of Northern Lighthouses, recorded in General Register of Sasines 1st Jun. 1866 [wherein are described 140 Acre, 1 Acre, and 1,4000 Acres of ground near STOURHEAD, marked A, B, and C on Plan, for the purpose of erecting a Lighthouse, &c., being parts of the Farms of CLASHMORE and CULKEIN AUCHNACARNIN, in Parish of Assynt], on the one part, and said COMMISSIONERS OF NORTHERN LIGHTHOUSES, Proprietors of the dominium utile of said subjects, on the other part,---whereby it is agreed that the dominium utile of said subjects shall, from and after Whitsunday 1916, be liable in payment to the Superior thereof of an additional yearly Feu-duty of 2s. 8d., over and above the existing yearly Feu-duty of £2, 10s., which additional Feu-duty is constituted in respect of the redemption of all Casualties or duplicands incident to said Estate of Superiority. Dated Jul. 12 and Aug. 5, 1916; with two Warrants of Registration thereon, one on behalf of said John William Stewart, and the other on behalf of said Commissioners. Transmitted by Post, and presented by L. Ockrent, Register of Sasines.

Lib. 50. 155.

(No. 1) Aug. 18. 1916. 10-10.30. 30 Feu Ch. (in lieu of and in substitution for the Lease after mentioned) by GEORGE GRANVILLE SUTHERLAND, DUKE AND EARL OF SUTHERLAND, with consent of Christina Jane McIntosh, Johan Elizabeth McIntosh, Helen McIntosh and Catherine McIntosh, all residing at Pitgrudy, Dornoch, and William George McIntosh, Teller, Bank of Scotland, Lochmaddy, the children of George McIntosh, sometime Mail Contractor, now Farmer, Pitgrudy aforesaid, and his wife Sarah Gray Mackay or McIntosh (for their right and interest under the Trust Disp. and Settl. of the late WILLIAM GRAY, who resided at Poles near Dornoch) - To said Christina Jane McIntosh,—of the following subjects (being the subjects described in Lease, dated 5th and 21st Oct. 1844, and recorded in Particular Register of Sasines for Sutherlandshire, &c. 19th Jul. 1860, by George Granville Sutherland Leveson Gower, Duke and Earl of Sutherland, to George Gunn, which has now been renounced), viz., 718 square Yards of ground, bounded on the south by the Dwelling House now belonging to said Christina Jane McIntosh, on the north by the Path or Street leading to the top of Knockinlout and on the east by DOG STREET, DORNOCH, being part of the Entailed Earldom and Estate of SUTHERLAND and the Country of REAY, in Parish of Dornoch,—reserving Minerals. Dated Apr. 25, May 5 and Jun. 21, 1916; with Warrant of Regis-tration thereon, on behalf of said Christina Jane MacIntosh. Transmitted by Post, and presented by L. Ockrent, Register of Sasines.

Lib. 50. 157.

31 (No. 1) Aug. 24. 1916. 10—10.30. Feu Ch. by GEORGE GRANVILLE SUTHERLAND, DUKE AND EARL OF SUTHERLAND—To Alexander Sutherland, sometime Farmer, West Kintradwell, Brora, now residing in Brora, and his wife Marion Sutherland or Sutherland, and the survivor,—of 1208 square Yards of ground, in EAST BRORA, BRORA, bounded on the east by the Public Road from Brora to Helmsdale, being part of the Entailed Earldom and Estate of SUTHERLAND and the Country of REAY, in Parish of Clyne,—reserving Minerals. Dated Jul. 13, 1916; with Warrant of Registration thereon, on behalf of said Grantees. Transmitted by Post, and presented by Don. Stewart, Register of Sasines.

Lib. 50. 164.

32 (No. 1) Aug. 30. 1916. 10-10.30. Feu Ch. (in lieu of the Lease after mentioned) by GEORGE GRANVILLE SUTHERLAND, DUKE AND EARL OF SUTHERLAND (and subscribed by CHRISTINA TURNER or GIBSON and her husband THOMAS GIBSON, Strathearn, Linden Avenue, Stirling, and WILLIAMINA TURNER or WEBB, widow, The Warren, Woodside Avenue, Esher)-To Donald Sutherland, Labourer, Golspie,-of the following subjects (being the subjects described in Lease, dated 12th and 26th Feb. 1855, by the deceased George Granville, Duke and Earl of Sutherland, K.G., to Alexander Cuthbert, which has now been renounced), viz., 398 square Yards of ground, bounded on the south or front by the MAIN STREET of GOLSPIE, being part of the Entailed Earldom and Estate of SUTHERLAND and the Country of REAY, in Parish of Golspie,-reserving Minerals. Dated Apr. 8 and 25 and Jun. 21, 1916; with Warrant of Registration thereon, on behalf of said Donald Sutherland. Transmitted by Post, and presented by Don, Stewart, Register of Sasines. by said Duke and Earl or his authors, and of which the dominium utile does not belong to him, both the over-Superiority and mid-Superiority thereof, viz., the lands of KIN-LOCHBERVIE and others, with the Islands ex adverso of said lands and including those in Loch Laxford to the north of the medium filum of said Loch (those to the south of said medium filum including Eilean Ard and Eilean a 'Mhadaidh being excluded), with the Foreshore of the lands before mentioned, and (except as after mentioned) the Salmon and other Fishings on the Rivers and Waters within the boundaries of the lands disponed and in the Sea ex adverso of said lands from Eilean-na-Saille north of Loch Dougal outside Loch Laxford to the north boundary of said lands at Sandwood Loch, and also (except as after mentioned) a joint right to the Salmon and other Fishings in the Fresh Water Lochs, Rivers and Streams which form, or are part of, said boundaries, being parts of the Earldom and Estate of SUTHERLAND and the Country of REAY, in Parish of Eddrachilles, with Teinds and Mines of Gold, Silver and Lead,-but excluding from said boundaries the River Laxford so far as it bounds said lands and the solum thereof, and the Salmon and other Fishings therein and in Loch Laxford and the open Sea as far as said Eilean-na-Saille, and reserving right of access to and egress from the right bank of the said portion of said River Laxford with free Passage thereon, and right of access for prosecuting the Salmon Net Fishing in Loch Laxford and use of ground for hauling and drying Nets (under exception of (1) 2 Roods 15 poles for a Pier at Droman, (2) Building used as a Coal Store at Loch Clash, (3) right to use the Pier and Store at Badcall, Laxford, and (4) Feu-rights). Dated Aug. 13, 1916; with Warrant of Registration thereon, on behalf of said Grantee. Presented by Charles Boyd, Solicitor, Coupar Angus.

### Lib. 50, 177.

34 (No. 1) Sept. 27. 1916. 10-10.30. Not. Instrument, Trustees of the deceased GEORGE COUPER, retired Fishcurer, Helmsdale,—of the following 2 Lots of ground in Village of HELMSDALE, viz., (I.) 12,770 square Feet, bounded on the north by the old Road to Caithness, and (II.) 952 square Yards, bounded on the north east by the Old Caithness Road, being both parts of the Earldom and Estate of SUTHERLAND, in Parish of Kildonan;—on Extract Gen. Trust Disp. and Settl. by said George Couper, dated 13th May 1909, and, with Codicil thereto, and Minutes of Acceptance and Declinature, registered in Books of Council and Session 14th Dec. 1915; and other Writs; with Warrant of Registration thereon, on behalf of said Trustees. Transmitted by Post, and presented by Don. Stewart, Register of Sasines.

Lib. 50. 186.

35 (No. 1) Oct. 5. 1916. 10---10.30. Extract Decr. of Sp. Serv. by Sheriff of Ross, Cromarty and Sutherland--Of WILLIAM MACDONALD, Engineer, 294 Dumbarton Road, Partick, Glasgow, as heir of his father the deceased William Macdonald, Schoolmaster, Rogart,--in 866 square Yards of ground at WEST PITFURE, STRATH FLEET, on the north east of the Public Road from Lairg to Golspie, being part of the Earldom and Estate of SUTHERLAND, in Parish of Rogart. Dated 12th, and recorded in Chancery 15th Sept. 1916; with Warrant of Registration thereon, on behalf of said first mentioned William Macdonald. Transmitted by Post, and presented by Don. Stewart, Register of Sasines.

Lib. 50. 189.

36 (No. 1) Oct. 18. 1916. 10--10.30. Not. Instrument, JAMES MENNIE, Chemist, Golspie,--of Lease (dated 9th and 15th Mar. 1866, and recorded in this Register 28th May 1875) by George Granville William Sutherland Leveson Gower, Duke and Earl of Sutherland, K.G., to David Murray,--of 2 Lots of Building ground, No. 88 on Plan, bounded on the north by and measuring 80 Feet along the MAIN STREET of GOLSPIE and on the south by the Sea Beach, being part of the Entailed Estate and Earldom of SUTHERLAND, in Parish of Golspie;--on Decr. of Gen. Serv., dated 22nd Aug., and recorded in Chancery 7th Sept. 1916, of said James Mennie, as heir of his father Adam Mennie, Merchant and Druggist, Golspie; and another Writ; with Warrant of Registration thereon, on behalf of said James Mennie. Transmitted by Post, and presented by Don. Stewart, Register of Sasines.

Lib. 50. 171.

33 (No. 1) Aug. 31. 1916. 2-3. Disp. by GEORGE GRANVILLE SUTHERLAND LEVE-SON GOWER, DUKE AND EARL OF SUTHERLAND—To George Morrison, Hotelkeeper, Ullapool,—of the following lands and others as well the *dominium directum* as the *dominium* utile, or as regards parts of the lands which have been feued Lib. 50. 190.

37 (No. 1) Oct. 21. 1916. 10-10.30. Disp. by WILLIAM MACDONALD, Engineer, 294 Dumbarton Road, Partick, Glasgow, with consent of Christina Mann or Macdonald, The Heath, Rogart, widow of William Macdonald, Schoolmaster, Rogart (for her right of terce, &c.)—To Donald Fraser, Gamekeeper, Achvrail, Rogart,—of 866 square Yards of ground, with Buildings thereon, at WEST PITFURE, STRATH

### 916.

ich the

Superif KIN*verso* of e north of said nadaidh re mend other indaries d lands e Loch ndwood t to the Rivers ndaries, RLAND s, with cluding bounds  $\mathbf{d} \ \mathbf{other}$ Sea as ccess to of said f access ord and ception ng used ier and ed Aug. ı behalf Coupar

I

### 0, 177.

10.30. UPER, Lots of re Feet, nd (II.) l Caithstate of ct Gen. ith May nce and on 14th stration y Post, 0. 186.

l Dumeceased square ET, on , being Parish h Sept. of said r Post, **).** 189.

0.30.

ty and

**D.30.** ie,—of n this Juther-

.G., to i Plan, ng the

he Sea

pm of

Serv.,

1916,

 $\mathbf{with}$ 

lennie,

James

ewart,

| 190.

.30.

barton

nn or bnald. onald rds of

RATH

### 1916.

FLEET, on the north east of the Public Road from Lairg to Golspie, being part of the Earldom and Estate of SUTHER-LAND, in Parish of Rogart. Dated Oct. 10 and 13, 1916; with Warrant of Registration thereon, on behalf of said Grantee. Transmitted by Post, and presented by Don. Stewart, Register of Sasines. Lib. 50. 192.

38 (No.1) Nov. 7. 1916. 10-10.30. Feu Ch. by GEORGE GRANVILLE SUTHERLAND, DUKE AND EARL OF SUTHERLAND-To The Thurso and North of Scotland Gas Corporation, Limited, Thurso,-of 1634 square Yards of ground, in Village of GOLSPIE, being part of the Earldom and Estate of SUTHERLAND and the Country of REAY, in Parish of Golspie,-reserving Minerals. Dated Sept. 14, 1916; with Warrant of Registration thereon, on behalf of said Corporation. Transmitted by Post, and presented by Don. Stewart, Register of Sasines.

Lib. 50. 194.

39 (No. 1) Nov. 9. 1916. 11-12. Disch. by JAMES GEORGE MACDONALD, Gamekeeper, Lairg,-disburdening of Bond (dated 2nd, and recorded in this Register 10th Sept. 1914) for £60, by George Macdonald, retired Merchant, Lower Lairg, Lairg,-the lands and others, in Parish of Lairg, described in said Bond [wherein is described Piece of land on which SHIN HOUSE and others are erected, at LOWER LAIRG, bounded on the south by the Public Road from Lairg to Shinness, with Buildings thereon, being part of the lands and others described in Disp. to said George Macdonald, recorded in this Register 11th Jan. 1896]. Dated Nov. 7, 1916; with Warrant of Registration thereon, on behalf of said George Macdonald. Transmitted by Post, and presented by Don. Stewart, Register of Sasines.

Lib. 51. 3.

(No. 1) Nov. 13. 1916. 10-10.30. **4**0 Disch. by ARCHIBALD ARGO, Solicitor and County Clerk, Golspie (in consideration of £500 paid to him),—disburdening of Bond (dated 23rd Jun., and recorded in this Register 1st Jul. 1911) [for £500], by Louisa Gordon or Sutherland, widow of George Sutherland, Sutherland Arms Hotel, Brora,-662 square Yards of ground, in Village of BRORA, bounded on the south by the Public Road from Brora to Helmsdale and on the west partly by a Lane and partly by said Public Road, being part of the Earldom and Estate of SUTHERLAND and Country of REAY, in Parish of Clyne. Dated Oct. 9, 1916; with Warrant of Registration thereon, on behalf of said Louisa Gordon or Sutherland. Transmitted by Post, and presented by Don. Stewart, Register of Sasines.

Lib. 51. 3.

(No. 2) Nov. 13. 1916. 10-10.30. Assig. by ARCHIBALD ARGO, Solicitor and County Clerk, Golspie-To Louisa Gordon or Sutherland, widow, Sutherland Arms Hotel, Brora,-of Lease (dated 18th Oct. 1849 and 15th Feb. 1850, and recorded in this Register 28th Jan. 1889) by George Granville Sutherland Leveson Gower, Duke and Earl of Sutherland, to William Gordon,-of, inter alia, Lot of building ground, bounded on the north by and extending 45 Feet along GOWER STREET, BRORA, in Parish of Clyne, -but in so far only as regards said Lot of Building ground. Dated Oct. 9, 1916; with Warrant of Registration thereon, on behalf of said Assignee. Transmitted by Post, and pre-sented by Don. Stewart, Register of Sasines.

Lib. 51. 4.

Ullapool, and KENNETH CAMERON, Factor, Ullapool,disburdening of Bond (dated 2nd, and recorded in this Register 5th Dec. 1911) for £800, by George Morrison, Hotel Keeper, Caledonian Hotel, Ullapool,—1892 square Yards of ground at FELING, LOCHINVER, bounded on the north west by the Public Road, being part of the Earldom and Estate of SUTHERLAND, in Parish of Assynt. Dated Oct. 23, 1916; with Warrant of Registration thereon, on behalf of said George Morrison. Presented by John Cameron, S.S.C., Edinburgh.

Lib. 51. 7.

44 (No. 1) Nov. 16. 1916. 10-10.30. Bond for £400, and Disp. in security, by Trustees for the Con-gregation of the FREE PRESBYTERIAN CHURCH or ŠCŎTLAND, WORSHIPPING AT DRUMBEG, STOER, LOCHIN-VER—To the Inverness Investment and Permanent Building Society, 59 Academy Street, Inverness,-of 1950 square Yards of ground, with Buildings thereon, on the west side of the Public Road from LOCHINVER to Lairg, being part of the Estate of ASSYNT, in Parish of Assynt. Dated Nov. 3 and 6, 1916; with Warrant of Registration thereon, on behalf of said Society. Transmitted by Post, and presented by Don. Stewart, Register of Sasines.

Lib. 51. 9.

45 (No. 1) Nov. 17. 1916. 10-10.30. Feu Ch. by GEORGE GRANVILLE SUTHERLAND, DUKE AND EARL OF SUTHERLAND—To Neil Grant, Carpenter, Brora,-of 548 square Yards of ground, bounded on the south west by GOWER STREET, BRORA, being part of the Entailed Earldom and Estate of SUTHERLAND and the Country of REAY, in Parish of Clyne,-reserving Minerals. Dated Oct. 30, 1916; with Warrant of Registration thereon, on behalf of said Grantee. Transmitted by Post, and presented by Don. Stewart, Register of Sasines.

Lib. 51. 12.

46 (No. 1) Nov. 23. 1916. 10-10.30. Lease by GEORGE GRANVILLE WILLIAM SUTHER-LAND LEVESON GOWER, DUKE AND EARL OF SUTHER-LAND, K.G = To Donald Sutherland residing at Durine, Durness, for 99 years from Whitsunday 1886,—of 405<sup>1</sup>/<sub>2</sub> square Yards of ground, at DURINE, bounded on the east by a Path leading from the Public Road towards the Township of Balvolich and on the south by the Public Road leading into Durine from Rhiconich, being part of the Entailed Estate and Country of REAY, in Parish of Durness,-reserving Minerals. Dated Jun. 1 and 11, 1886; with Warrant of Registration thereon, on behalf of John Whyte Sutherland, Merchant and Crofter, Rockville, Durness. Transmitted by Post, and presented by Don. Stewart, Register of Sasines.

Lib. 51. 19.

47 (No. 2) Nov. 23. 1916. 10-10.30. Not. Instrument, JOHN WHYTE SUTHERLAND, Merchant and Crofter, Rockville, Durness,-of the Lease in the immediately preceding Minute ;- on Extract Decr. of Gen. Serv., dated 24th, and recorded in Chancery 30th Oct. 1916, of said John Whyte Sutherland, as heir to his brother Donald Sutherland residing at Durine, Durness, otherwise known and designed as Donald Whyte Sutherland, Merchant and Crofter, Durine, Durness (the original Lessee); with Warrant of Regis-tration thereon, on behalf of said John Whyte Sutherland. Transmitted by Post, and presented by Don. Stewart, Register of Sasines.

Lib. 51. 27.

48 (No. 1) Dec. 4. 1916. 10-10.30. Disch. by the Rev. ROBERT LAMONT RITCHIE, Minister (No. 3) Nov. 13. 1916.  $\mathbf{42}$ 10-10.30. Bond for £4000, and Disp. in security, by GEORGE MORRI-SON of Kinlochbervie, sometime Hotelkeeper, Ullapool-To Walter Mundell and William Charles Mundell, Farmers, Dalchork, Lairg,-of the following lands and others as well the dominium directum as the dominium utile, or as regards parts of the lands which have been feued by said Granter or his authors, and of which the *dominium utile* does not belong to him, both the over-Superiority and mid-Superiority thereof, viz., the lands of KINLOCHBERVIE and others, in Parish of Eddrachilles, described in Disp. to said Granter, recorded in this Register 31st Aug. 1916 [see Minute No. 33, 31st Aug. 1916]. Dated Nov. 7, 1916; with Warrant of Registration thereon, on behalf of said Grantees. Transmitted by Post, and presented by Don. Stewart, Register of Sasines. Lib. 51. 6.

of the Parish of Creich,-disburdening, to the extent of £400, of Bond (dated 5th, and recorded in this Register 18th Aug. 1902) for £600, by Elsie Bruce Smith or Munro, widow, Balvraid, Dornoch, to said Robert Lamont Ritchie to the extent of said £400, and George Bell to the extent of £200,-2420 square Yards of ground, with Dwelling House, &c. thereon, in Burgh of DORNOCH, bounded on the north east by Public Road from Dornoch to the Mound, being part of Earldom and Estate of SUTHERLAND, in Parish of Dornoch. Dated Nov. 13, 1916; with Warrant of Registration thereon, on behalf of said Elsie Bruce Smith or Munro. Transmitted by Post, and presented by Don. Stewart, Register of Sasines. Lib. 51. 29.

(No. 4) Nov. 13. 1916. 12 - 1. 43 Disch. by BELLA MACKENZIE residing in Argyll Street,

(No. 2) Dec. 4. 1916. 10-10.30. Disch. by the Rev. ROBERT LAMONT RITCHIE, Minister

2

of the Parish of Creich, and DAVID ROSS, sometime of 92 Nelson Road, South Wimbledon, London, now residing at Rhivaig, Parish of Creich, Executor dative qua brother of ALEXANDER ROSS, Carpenter and Cabinetmaker, Rhivaig aforesaid,—disburdening, to the extent of £200, of the Bond specified in the immediately preceding Minute,—the subjects in said Minute. Dated Nov. 9 and 13, 1916; with Warrant of Registration thereon, on behalf of Elsie Bruce Smith or Munro, widow, Balvraid, Dornoch. Transmitted by Post, and presented by Don. Stewart, Register of Sasines.

Lib. 51. 30.

50 (No. 1) Dec. 15. 1916. 10-10.30. Assig. by ELIZA STUART or SUTHERLAND residing at Bettyhill, widow of Magnus Sutherland, who resided there—To Margaret Mackenzie or Munro, spouse of Alexander Munro, Post Office, Reay,—of Lease (dated 14th and 18th Jan., and recorded in this Register 6th Feb. 1893) by the deceased Cromartie Sutherland Leveson Gower, Duke and Earl of Sutherland, to said Magnus Sutherland and Eliza Stuart or Sutherland, in conjunct fee and liferent, and the survivor,—of 2400 square Yards of ground, with Dwelling House, &c. thereon, at BETTY-HILL, bounded on the south by the Public Road from Bettyhill to Thurso and on the east by the Public Road from Bettyhill to the Free Church, being part of the Earldom and Estate of SUTHERLAND in Parish of Farr. Dated Dec. 2, 1916; with Warrant of Registration thereon, on behalf of said Assignee. Transmitted by Post, and presented by Don. Stewart, Register of Sasines.

Lib. 51. 33.

議会社

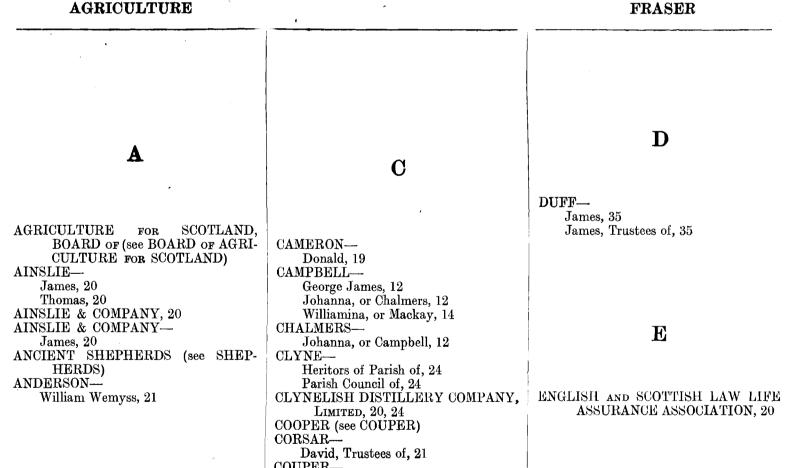
EDINBURGH : PRINTED BY NHILL & COMPANY, LIMITED, FOR HIS MAJESTY'S STATIONERY OFFICE.

. •

## INDEX OF PERSONS.

### SUTHERLAND.

1917.



BAIN--Donald, 18 BARROW--Charles Deans, 44 BARVAS--Kirk Session of, 21 BELL--George, 14 John, 27 Margaret, or Johnson, 27 BOARD OF AGRICULTURE FOR SCOT-LAND, 23, 39 BRITISH LINEN BANK, 3

B

COUPER— Adam Mackay, 5 Agnes Ann, or Paterson, 6 Daniel—Daniel, Sir, Trustees of, 5 George, 5 Harriet Grant, or Suttie, Dame, Trustees of, 5 John, 5 COWIE— Peter, 19 William, "Rover," 34 CROMB— William, 37 CUNNINGHAM— John, 2

FINNIE---Alexander, Trustees of, 8 FORBES-Alexandra Katherine May, or Fraser, Trustees of, 21 John Houblon, Trustees of, 21 Mary, or Mackay, 4 FRASER-Alexandra Katherine May, or Forbes, Trustees of, 21 Elizabeth, or Paterson, 13 George, 38 James Paterson, 13 John, 13, 38 Robert, 17 1

 $\mathbf{F}$ 

SUTHERLAND. 2 1917. GEORGE ROVER MORAY---George Philip Stuart, Earl of, Trustees of, 21MORRISON-George, 5, 39 MUNRO----Christina, or Mackenzie, 25 Margaret, or Mackenzie, 26 G MAC (see  $M^{c}$ ) MURRAY-David, 15 Grant, 3 GEORGE-Daniel, 7 M<sup>c</sup> GORDON-Alexander Maclean, 8 John, Trustee of, 21 John Anderson, 45 Mary, 45 GOVAN-M°AULAY---Ν Douglas Moncrieff, 21 Alfred Newton, 1, 2 GRAHAM---M°DIARMID----Hugh, 4 Charles Robert Archibald, 21 Norman Ian, 21 M°GREGOR-Alexander, 40, 41 NATIONAL BANK OF SCOTLAND, Donald, 40, 41 Donald, Trustee of, 40, 41 LIMITED, 21 George, 40, 41 George Frederick, 40, 41 Η Robert, 16 M°KAY---Ann, or Wilson, 28 Catherine, 22, 29 HENDERSON-Donald, 22, 29 Alexander William, 11 Donald, Executrix of, 22 Alexander William, Trustees of, 11 George, 10, 36, 37 0 HUGH-George, Factor loco tutoris to, 27, 28, William Ross, 9 29 Hector, 4 James, 32 Jane, or Paterson, 38 OLIVER-Janet, or Jack, 36, 37 Daniel Turner, 33 John, 32 Mary, or Forbes, 4 Neil, 10, 22, 27, 28, 29 Daniel Turner, Trustees of, 33 OMAN-David, 16 Robert, 35 Ι Rosie Annat, or Ross, 44 Thomas, 43 Thomas, Factor loco tutoris to, 27, 28,  $\mathbf{29}$ INNES-Williamina, or Campbell, 14 Donald, 5, 26 M°KENZIE-Christina, or Munro, 25 Margaret, or Munro, 26 Margaret Isabella Jane, 42 M°LEAN---P Alexander, 17 M°LEOD-James, 31 M°RAE-J Robert, 7 PATERSON-Agnes Ann, or Couper, 6 Elizabeth, or Fraser, 13 Jane, or McKay, 38 William, 6 JACK---PETLEY-Janet, or Mackay, 36, 37 Jane Ellen, or Matheson, 21 JAPPY-POLSON-William, 19 John, 34 JOHNSON (see JOHNSTONE) JOHNSTONE-M Christina Anderson, or Salmond, Trustees of, 21 Margaret, or Bell, 27

Margaret, or Logan, 27

LAIRG---Kirk Session of Parish of, 21 LEGAL AND GENERAL LIFE ASSUR-ANCE SOCIETY---Estate Trustees of, 21 LOCHS---Kirk Session of Parish of, 21 LOGAN---Margaret, or Johnson, 27

 $\mathbf{L}$ 

MAIN---George, 30 MATHESON-Donald, 21 Duncan, 21 James, Sir, Trustees of, 21 Jane Ellen, or Petley, 21 MELDRUM-Charles Bayne, 21 MENNIE-James, 15 MENZIES-Alan Lockhart, 21 MILLER-Agnes Wingate, or Salvesen, Trustees of, 5 Eliza Paterson, 5 Hugh, 21 Robert, Trustees of, 5 Robert Gibson, 5

RISK---John, 20 ROBERTSON---John Lindsay, 12 ROSS---Alexander, 44 Donald, 9 John, 1 Rosie Annat, or Mackay, 44 William, "Hugh," 9 ROVER---William Cowie, 34

R

SA

SA1

SCC

SHI

₩t.

3


SUTHERLAND—continued STAFFORD-Eileen Gwladys, Marchioness of (see SUTHERLAND, Eileen Gwladys. George Granville Sutherland, Duke and Earl of, 15, 16, 18, 25, 31, 32, 42 George Granville Sutherland Leveson Duchess of) George Granville Sutherland Leveson Gower, Duke and Earl of, 5, 23, 24, Gower, Marquess of (see SUTHER-32, 39 LAND, George Granville Suther-George Granville Sutherland Leveson land Leveson Gower, Duke and Ear Gower, Duke and Earl of, Trustees for younger Children of, 39 of) George Granville William Sutherland STANDARD PROPERTY INVEST-MENT COMPANY, LIMITED, 43 Leveson Gower, Duke and Earl of,  $\mathbf{S}$ STEWART-15 SUTTIE– Eliza, or Sutherland, 26 James, Trustees of, 5 STORNOWAY— Harriet Grant, or Cooper, Dame, Trustees of, 5 Kirk Session of Parish of, 21 STUART (see STEWART) SUTHERLAND---Donald, 36 Eliza, or Stuart, 26 Trustees of, 21 Robert, Trustees of, 21 SALVESEN--Magnus, 26 SUTHERLAND-Cromartie, Duke and Earl of, 5 Agnes Wingate, or Miller, Trustees of, W 5 39 Cromartie Sutherland Leveson Gower, Charles Emil, Trustees of, 5 Duke and Earl of, 5, 26, 39 SCOTLAND-Board of Agriculture for (see BOARD OF AGRICULTURE FOR SCOT-Eileen Gwladys, Duchess of, 39 Eileen Gwladys, Duchess of, Trustees for younger Children of, 39 WATSON-John, Trustees of, 5 LAND) WILSON-SHEPHERDS' FRIENDLY SOCIETY-George Granville, Duke and Earl of, Ann, or Mackay, 28 16, 35 City of Aberdeen District of, 30

### Wt. 160/19.-1917.-N. & Co., Ltd. Gp. 7.

## INDEX OF PLACES.

SUTHERLAND.

# 1917.



Caithness Road, Old, 8, 31 Castle Street, 14 Churchyard, Old, 24 Clashmugach, 45 Clyne, 20 Clyne Hill Grazings, 20 Clyne Kirkton, 20 Clyneleish Distillery, 20 Colliery Road, 36, 37

С

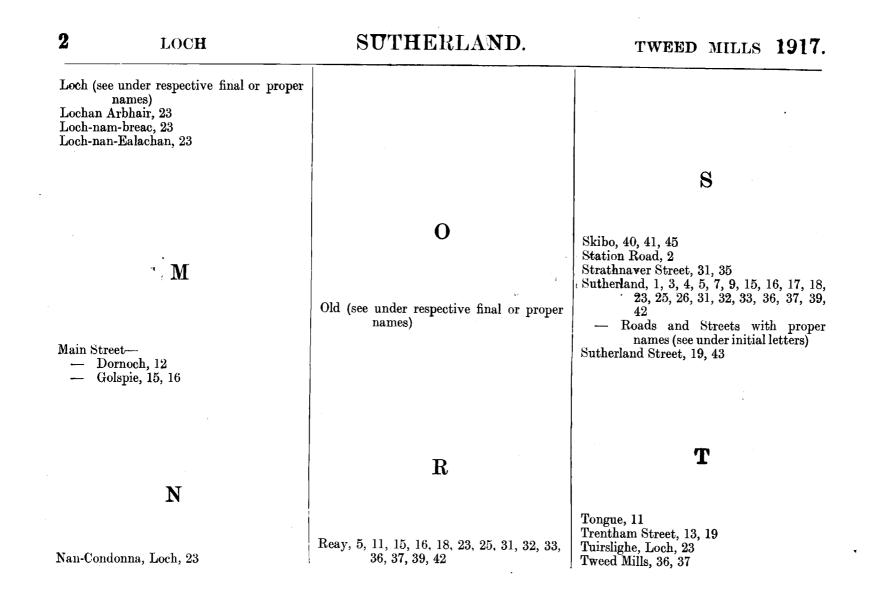
1

Kinlochbervie, 5, 39 G Golspie-Roads and Streets with proper names (see under initial letters) Subjects in or about, 7, 15, 18, 25, 42Golspie Railway Station, Subjects near  $\mathbf{38}$ Gower Street, 10, 22, 27, 28, 29 Gruids, 21

Lairg, 17 Laxford, Loch, Islands in, 5 Lilleshall Street, 6, 35

 $\mathbf{L}$ 

1



Gp. 7.

٩

### SUTHERLAND.

## 1917.

1

1 (No. 1) Jan. 13. 1917. 10–10.30. Disch. by ALFRED NEWTON MACAULAY, Solicitor and Bank Agent, Golspie,—disburdening of Bond (dated 11th, and recorded in this Register 12th Nov. 1910) for £350, by John Ross, Draper, Brora,—the subjects and others described in said Bond [wherein are described 736 square Yards of ground, in Village of BRORA, to the west of the Public Road from Brora to Helmsdale, being part of the Earldom and Estate of SUTHERLAND, in Parish of Clyne]. Dated Jan. 10, 1917; with Warrant of Registration thereon, on behalf of said John Ross. Transmitted by Post, and presented by Don. Stewart, Register of Sasines. Lib. 51. 36.

2 (No. 1) Jan. 25. 1917. 10-10.30. Disch. by ALFRED NEWTON MACAULAY, Solicitor, Golspie, -disburdening of Bond (dated 10th, and recorded in this Register 11th Nov. 1909) for £150, by John Cunningham, Ironmonger, Golspie,--the subjects and others described in said Bond [wherein are described 915 square Yards of ground, bounded on the north east by STATION ROAD, GOLSPIE, being part of the Earldom and Estate of SUTHERLAND, in Parish of Golspie]. Dated Jan. 23, 1917; with Warrant of Registration thereon, on behalf of said John Cunningham. Transmitted by Post, and presented by Don. Stewart, Register of Sasines. Lib. 51. 36.

3 (No. 1) Mar. 7. 1917. 11-12. Bond for a Cash Credit of £150, and Disp. in security. by GRANT MURRAY, Joiner and Builder, Brora-To The Dated Feb. 28, 1917; with Warrant of Registration thereon, on behalf of said Grantee. Transmitted by Post, and presented by Don. Stewart, Register of Sasines. Lib. 51. 42.

(No. 1) Apr. 2. 1917. 10 - 10.30. Deed of Restriction,-whereby (I.) Trustees of the deceased Sir JOHN WATSON, Bart., of Earnock and Neilsland, Lanarkshire, -disburden, to the extent of £10,000, of Bond (dated 13th, and recorded in this Register 18th Feb. 1895) for £25,000, by the deceased Cromartie Sutherland Leveson Gower, Duke and Earl of Sutherland, to Trustees of James Stewart; (II.) ADAM MACKAY COUPER, JOHN COUPER and GEORGE COUPER all Fishcurers, Helmsdale,-disburden, to the extent of £6000, of said Bond for £25,000; (III.) DONALD INNES, Farmer, Borlum, Reay, *disburdens*, to the extent of £4000, of said Bond for £25,000; (IV.) ROBERT GIBSON MILLER, M.D., Glasgow,-disburdens, to the extent of £5000, of Bond (dated 13th, and recorded in this Register 18th Feb. 1895) for £15,000, by said Cromartie, Duke and Earl of Sutherland, to Trustees of Robert Miller; (V.) ELIZA PATERSON MILLER residing at 1 Lilybank Terrace, Hillhead, Glasgow,-disburdens, to the extent of £5000, of said Bond for £15,000; (VI.) Mar. Con. Trustees of CHARLES EMIL SALVESEN of Toravon, Muiravonside, Stirlingshire, sometime Major in the Corps of Royal Engineers, now retired, and AGNES WINGATE MILLER or SALVESEN,—disburden, to the extent of £5000, of said Bond for £15,000; and (VII.) Mar. Con. Trustees of Sir DANIEL COOPER, Bart., sometime named and designed Daniel Cooper of 6 De Vere Gardens, Kensington, Middlesex, and Dame HARRIET GRANT SUTTIE or COOPER,-disburden, to the extent of £10,000, of Bond (dated 20th, and recorded in this Register 31st Jan. 1906) for £72,659, 13s. 4d., by said Cromartie, Duke and Earl of Sutherland, as heir of entail in possession of the Earldom and Estate of Sutherland, to himself, as an individual,---the dominium directum of the lands of KINLOCH-BERVIE and others, in Parish of Eddrachilles, described in Disp. to George Morrison, Hotelkeeper, Ullapool, recorded in this Register 31st Aug. 1916 [see Minute No. 33, 31st Aug. 1916], which dominium directum formed part of the Earldom and Estate of SUTHERLAND,-and said respective Granters of said Deed of Restriction restrict the security constituted by said Bonds to the subjects and others therein contained other than those now and previously disburdened. Dated Jan. 11, 15, 16, 18, 20, 28 and 31, Feb. 22 and Mar. 1, 22 and 26, 1917; with Warrant of Registration thereon, on behalf of George Granville Sutherland Leveson Gower, Duke and Earl of Sutherland. Transmitted by Post, and presented by Don. Stewart, Register of Sasines. Lib. 51. 44.

GRANT MURRAY, Joiner and Builder, Brora—To The British Linen Bank,—of 306 square Yards of Building ground at BRORA, bounded on the front or northeast by a Roadway between said Lot and the River Brora, and on the south west and partly on the south east by a Roadway, being part of the Earldom and Estate of SUTHERLAND, in Parish of Clyne. Dated Mar. 3, 1917; with Warrant of Registration thereon, on behalf of said Bank. Presented by G. Campbell, Writer, Edinburgh. Lib. 51. 37.

4 (No. 1) Mar. 15. 1917. 10—10.30. Disp. by MARY FORBES or MACKAY, with consent of her husband Hector Mackay, Hotelkeeper, formerly of Bunrannoch Hotel, Kinloch Rannoch, Perthshire, now of Newport Hotel, Newport, Fifeshire—To Hugh Graham, Carpenter, Builder and Contractor, Inver, Lochinver,—of 2420 square Yards of ground, with Buildings thereon, at INVER to the north of the Road from Lochinver Bridge to Badidarroch, being part of the Earldom and Estate of SUTHERLAND, in Parish of Assynt.

6 (No. 1) Apr. 7. 1917. 10-10.30. Bond for £30, and Disp. in security, by WILLIAM PATERSON, Merchant, Helmsdale-To Agnes Ann Paterson or Couper, wife of Adam Couper, Fishcurer there,-of 4000 square Feet of ground, with Buildings thereon, bounded on the south by DUNROBIN STREET and on the east by LILLESHALL STREET, HELMSDALE, forming part of the Earldom and Estate of SUTHERLAND, in Parish of Kildonan. Dated Mar. 28, 1917; with Warrant of Registration thereon, on behalf of said Grantee. Transmitted by Post, and presented by T. Curran, Register of Sasines. Lib. 51. 57.

7 (No. 2) Apr. 7. 1917. 10-10.30. Disp. by DANIEL GEORGE, Bank Agent, Golspie—To Robert Macrae, Fisherman, Golspie,—of 795 square Yards of ground, with Buildings thereon, in Village of GOLSPIE, bounded on the south or front by the Road to the Free Church, being part of the Earldom and Estate of SUTHERLAND, in Parish of Golspie. Dated Apr. 4, 1917; with Warrant of Registration thereon, on behalf of said Grantee. Transmitted by Post, and presented by T. Curran, Register of Sasines.

Lib. 51. 59.

8 (No. 1) May 8. 1917. 2—3. Bond for £100, and Disp. in security, by ALEXANDER MACLEAN GORDON, Carpenter, sometime at Helmsdale, and now residing at 94 Temple Park Crescent, Edinburgh—To Trustees of the deceased Alexander Finnie, Plasterer, 15 Jamaica Street Lane, Edinburgh,—of 1550 square Yards of ground, with Dwelling House, &c. thereon, in Village of HELMS-DALE, bounded on the south by the OLD CAITHNESS ROAD [being part of the Entailed Earldom and Estate of SUTHERLAND], in Parish of Kildonan. Dated May 3, 1917; with Warrant of Registration thereon, on behalf of said Grantees. Presented by Jas. Galloway, Writer, Edinburgh.

### Lib. 51. 61.

9 (No. 1) May 11. 1917. 10-10.30. Disch. by DONALD ROSS, Draper, sometime of 7 Charterhouse Square, London, now of 29 Saint Luke's Road, Bayswater there,—disburdening of Bond (dated 7th Apr., and recorded in this Register 1st May 1905) for £130, by William Ross "Hugh," Fisherman, Embo,—82 square Yards of ground, with Dwelling House, &c. thereon, in the Village of EMBO, bounded on the south by the Street, being part of the Earldom and Estate of SUTHERLAND, in Parish of Dornoch. Dated May 5, 1917; with Warrant of Registration thereon, on behalf of said William Ross "Hugh." Transmitted by Post, and presented by Don. Stewart, Register of Sasines.

Lib. 51. 63.

10 (No. 1) May 14. 1917. 10-10.30. Extract Decr. of Sp. Serv. by Sheriff-Substitute of Ross and Cromarty and Sutherland—Of GEORGE MACKAY residing at 35 Claremont Place, Aberdeen, as heir of his father Neil Mackay, Baker and Confectioner, Brora,—in 1555 square Yards of ground, with Buildings thereon, bounded on the north east by GOWER STREET, BRORA, being part of the Earldom and Estate of SUTHERLAND, in Parish of Clyne. Dated 20th Feb., and recorded in Chancery 14th Apr. 1917; with Warrant of Registration thereon, on behalf of said George Mackay. Transmitted by Post, and presented by Don. Stewart, Register of Sasines.

Lib. 51. 65.

the MAIN STREET, and (II.)  $1556\frac{1}{3}$  square Yards of ground, bounded on the north by said Street, with Buildings on said subjects, being parts of the Earldom and Estate of SUTHER-LAND, in Burgh and Parish of DORNOCH. Dated May 9, 1917; with Warrant of Registration thereon, on behalf of said spouses. Transmitted by Post, and presented by Don. Stewart, Register of Sasines.

Lib. 51. 68.

13 (No. 1) May 26. 1917. 10-10.30. Disp. by ELIZABETH PATERSON or FRASER, with consent of and by her husband JOHN FRASER, Chemist, Helmsdale-To James Paterson Fraser, Engineer, residing at 32 Stuart Avenue, Scotstoun, Glasgow,--of 444 square Yards of ground, with Buildings thereon, bounded on the south west by DUN-ROBIN STREET and on the south east by TRENTHAM STREET, being part of the Earldom and Estate of SUTHER-LAND, in Village of HELMSDALE and Parish of Kildonan. Dated Apr. 25, 1917; with Warrant of Registration thereon, on behalf of said Grantee. Transmitted by Post, and presented by Don. Stewart, Register of Sasines.

Lib. 51. 70.

14 (No. 1) May 29. 1917. 12—1. Disp. by GEORGE BELL residing in Dornoch—To Williamina MacKay or Campbell, Postmistress, Dornoch, wife of Alexander Campbell, Commission Agent, Dornoch,—of 630 square Yards of ground, with Dwelling House, &c. thereon, bounded on the south by CASTLE STREET and on the east by Dornoch Burn, being part of the Earldom and Estate of SUTHERLAND, in Royal Burgh and Parish of DORNOCH. Dated May 24, 1917; with Warrant of Registration thereon, on behalf of said Grantee. Transmitted by Post, and presented by Don. Stewart, Register of Sasines.

Lib. 51. 72.

15 (No. 1) Jun. 1. 1917. 10-10.30. Feu Ch. by GEORGE GRANVILLE SUTHERLAND, DUKE AND EARL OF SUTHERLAND—To James Mennic, Chenist, Golspie,—of the following subjects (in lieu of Lease, dated 9th and 15th Mar. 1866, and recorded in this Register 28th May 1875, by the deceased George Granville William Sutherland Leveson Gower, Duke and Earl of Sutherland, K.G., to David Murray, of 2 Lots of Building ground, No. 88 on Plan, to the south of [and measuring 80 Feet along] the Main Street, in Village of Golspie, which has now been renounced), viz., 1224 square Yards of ground, bounded on the north west by the Village Street and on the south west and north east by Lanes, being part of the entailed Earldom and Estate of SUTHERLAND, and Country of REAY, in Village and Parish of GOLSPIE,—reserving Minerals. Dated May 15, 1917; with Warrant of Registration thereon, on behalf of said James Mennie. Transmitted by Post, and presented by Don. Stewart, Register of Sasines.

Lib. 51. 74.

16 (No. 2) Jun. 1. 1917. 10—10.30. Feu Ch. by GEORGE GRANVILLE SUTHERLAND, DUKE AND EARL OF SUTHERLAND—To David Oman, Ironmonger, Golspie,—of the following subjects (in lieu of Lease, dated 7th and 24th Mar. 1854, by the deceased George Granville, Duke and Earl of Sutherland, to Robert MacGregor, of Lot of Building ground, No. 89 on Plan, on the south side of the Main Street, in Village of Golspie, being the subjects after mentioned, which Lease has now been renounced), viz., 596 square Yards of ground, bounded on the north west by the MAIN STREET, and on the south west by a Lane, being part of the entailed Earldom and Estate of SUTHERLAND and Country of REAY, in Village and Parish of GOLSPIE,—reserving Minerals. Dated May 15, 1917; with Warrant of Registration thereon, on behalf of said David Oman. Transmitted by Post, and presented by Don. Stewart, Register of Sasines.

### 191

18 Feu C AND Police bound of the Count reserv of Re mitteo Sasine

19 Disp. --To equal by an on th SUTJ of gr to sa Date on be by D

20

Disch LIFE Bond 6th Leith Ainsl Banl  $\mathbf{tees}$ Merc the ] of C TILIFarn of C  $\operatorname{said}$ Nov.  $\operatorname{and}$ 30th £15,6 phic pany knov land raise of a deer betv of C 14 e beha  $\operatorname{sent}$ 

> Dee AN HA ME W.S

> > resi

Wick,—of  $\frac{1}{2}$  pro indiviso of 748 square Yards of ground, bounded on the west by the Public Road, being part of the Estate and Country of REAY, in Village and Parish of TONGUE;—on Extract Holograph Will, dated 19th Nov. 1913, and registered in Books of Council and Session 28th Apr. 1916, by said Alexander William Henderson; and another Writ; with Warrant of Registration thereon, on behalf of said Trustees and Executors. Presented by Allan M. Henderson, W.S., Edinburgh.

Lib. 51. 66.

12 (No. 1) May 25. 1917. 10—10.30. Disch. by JOHN LINDSAY ROBERTSON, LL.D., H.M. Chief Inspector of Schools for Scotland, residing at Maybank, Inverness,—disburdening of Bond (dated 26th, and recorded in this Register 31st Dec. 1914) for £600, by George James Campbell, Advocate, Sheriff-Substitute of the Sheriffdom of Ross and Cromarty and Sutherland at Dornoch, and his wife Johanna Chalmers or Campbell,—(I.) Piece of Garden ground, bounded on the north by and extending 43 Feet 9 inches along Lib. 51. 80.

17 (No. 1) Jun. 2. 1917. 12—1. Disp. by ALEXANDER McLEAN, Patearoa, Otago, New Zcaland—To Robert Fraser, Smallholder, Gruids, Lairg,—of 800 square Yards of land, with Buildings thereon, bounded on the south west by the Public Road from Lairg to Tongue, being part of the Earldoni and Estate of SUTHERLAND, in Village and Parish of LAIRG. Dated Mar. 5, 1917; with Warrant of Registration thereon, on behalf of said Grantee. Transmitted by Post, and presented by Don. Stewart, Register of Sasines.

abl 21sresi of t Trvand and hol and Du Baı DA ext and  $\mathbf{L0}$  $\mathbf{OF}$ of (V]OF LnEn

Lib. 51. 86.

18 (No. 1) Jun. 18. 1917. 10—10.30. Feu Ch. by GEORGE GRANVILLE SUTHERLAND, DUKE AND EARL OF SUTHERLAND—To Donald Bain, retired Police Constable, Golspie,—of 608 square Yards of ground, bounded on the south east by the Village Street, being part of the Entailed Earldom and Estate of SUTHERLAND and Country of REAY, in Village and Parish of GOLSPIE, reserving Minerals. Dated May 15, 1917; with Warrant of Registration thereon, on behalf of said Grantee. Transmitted by Post, and presented by Don. Stewart, Register of Sasines.

Lib. 51. 87.

19 (No. 1) Jun. 19. 1917. 12-1. Disp. by DONALD CAMERON, Pulteney Distillery, Wick - To Peter Cowie and William Jappy, Fishermen, Helmsdale, equally,—of Piece of ground, bounded on the north west by and extending 43 Feet along TRENTHAM STREET, and on the north east by and extending 96 Feet 6 inches along SUTHERLAND STREET, being part of 1073 square Yards of ground, in Village of HELMSDALE, disponed in Feu Ch. to said Granter, recorded in this Register 29th Jun. 1898. Dated Apr. 14, 1917; with Warrant of Registration thereon, on behali of said Grantees. Transmitted by Post, and presented by Don, Stewart, Register of Sasines.

Lib. 51. 94.

(No. 1) Jun. 26. 1917. 11 - 12. 20Disch. by Trustees for the ENGLISH AND SCOTTISH LAW LIFE ASSURANCE ASSOCIATION,---(I.) disburdening of Bond (dated 29th and 30th Jun., and recorded in this Register 6th Jul. 1897) for £15,000, by Ainslie & Company, Distillers, Leith and Clyneleish, Brora, and James Ainslie and Thomas Ainslie, both of 201 Leith Walk, Leith, and John Risk of Bankier Distillery, Bonnybridge, the Partners of and as Trustees for said Firm, and by James Ainslie & Company, Wine Merchants, Leith, and said James Ainslie and Thomas Ainslie, the Partners of said last mentioned Firm,—parts of the lands of CLYNE and others, embracing the CLYNELEISH DIS-TILLERY, and the Farm and lands of Clyneleish and the Farm and lands of CLYNE-KIRKTON and others, in Parish of Clyne, being the subjects and others described in Disp. to said second mentioned Trustees, recorded in this Register 17th Nov. 1896, with servitudes, &c., and Teinds (under exceptions); and (II.) disburdening of Bond of Corrob. (dated 1st, 9th and 30th May, and recorded in this Register 5th Jun. 1913) for said £15,000, by Clynelish Distillery Company, Limited, 12 Torphichen Street, Edinburgh, and others,-said Distillery Company's right to the WATER of DUBH LOCHAN, on the lands known as the "CLYNE HILL GRAZINGS," being part of the lands of Clyne and others, in Parish of Clyne, with right to raise or otherwise deal with the banks of said Loch, and right of access for these purposes, also with a heritable and irre-deemable servitude, right and tolerance over the lands lying between said Dubh Lochan and the north boundary of the lands of Clynekirkton to the west of the Manse of Clyne. Dated Jun. 14 and 21, 1917; with Warrant of Registration thereon, on behalf of said Clynelish Distillery Company, Limited. Presented by William S. Rodgers, Writer, Edinburgh.

Lib. 51. 96.

21 (No. 1) Jul. 10. 1917. 2—3. Deed of Consent by, inter alios, (I.) WILLIAM WEMYSS ANDERSON residing at Barnshot, Colinton, ALAN LOCK-HART MENZIES, W.S., Edinburgh, CHARLES BAYNE MELDRUM of Balmungo, St. Andrews, and HUGH MILLER, W.S., 2 York Place, Edinburgh (Douglas Moncrieff Govan residing at 13 Ettrick Road, Edinburgh, being now dead), herit-

Lews, (X.) Mar. Con. Trustees of JOHN HOUBLON FORBES of Medwyn, Peeblesshire, Advocate, and the Hon. ALEX-ANDRA KATHERINE MAY FRASER, (XI.) surviving Trustee of the deceased JOHN GORDON of Cluny, (XII.) CHARLES ROBERT ARCHIBALD M°DIARMID and NOR-MAN IAN M°DIARMID, both residing at Rockwood, Killin, (XIII.) JANE ELLEN PETLEY or MATHESON residing at 5 Cranley Place, South Kensington, London, widow of said Donald Matheson, (XIV.) the Rev. DONALD MATHESON residing at 15 The Turl, Oxford, and (XV.) Trustees of the deceased GEORGE PHILIP STUART, EARL OF MORAY, heritable Creditors holding Bonds or other securities over or affecting, inter alia, the lands and Estate of ACHANY, and the lands, Estate and Barony of GRUIDS, described in Deed of Entail by Trustees of Sir James Matheson, recorded in this Register 18th Feb. 1885, and in which Deed of Entail said lands and others are declared to be designed and known by said names,--consenting and agreeing that (1) all Discharges or Receipts to be granted by said Duncan Matheson and his successors in said Estates, as Superiors thereof, to the Proprictors of Feus thereon, redeeming Casualties in respect of such Feus, and (2) any Memorandum forming additions to any existing Feu-duties shall be effectual without said Granters of said Deed of Consent being Consenters thereto, all in terms of the Feudal Casualties (Scotland) Act, 1914. Dated May 13, 17, 19 and 30, Jun. 7, 13 and 26, Jul. 5, Oct. 10, 11, 16, 17, 18 and 21, Nov. 15 and 29 and Dec. 6 and 8, 1916 and Jan. 15 and 30, Feb. 2, 22 and 26, Mar. 7 and 19, Jun. 14 and Jul. 4, 1917; with Warrant of Registration thereon, for preservation as well as for publication, on behalf of said Duncan Matheson. Presented by Francis Ferrier, Writer, Edinburgh.

Lib. 51. 99.

[The Writ in the immediately preceding Minute is ongrossed at length in the 154th Book of the Division of this Register applicable to the County of Ross and Cromarty, commencing on folio 15.]

22 (No. 1) Jul. 26. 1917. 10--10.30. Not. Instrument, CATHERINE MACKAY residing in Dornoch, widow of Donald Mackay, Police Constable, Brora,—of Bond (dated 15th, and recorded in this Register 28th Feb. 1910) for £250, by Neil Mackay, Baker and Confectioner, Brora,—over 1555 square Yards of ground, with Buildings thereon, bounded on the north cast by GOWER STREET, BRORA, being part of the Earldom and Estate of SUTHERLAND, in Parish of Clyne;—on Confirmation Dative of said Donald Mackay, expede before the Sheriff of Ross, Cromarty and Sutherland on 21st Sept. 1916, whereby said Catherine Mackay was ordained and confirmed Executrix dative qua relict of said Donald Mackay; with Warrant of Registration thereon, on behalf of said Catherine Mackay. Transmitted by Post, and presented by W. Brebner, Register of Sasines.

Lib. 51. 101.

23 (No. 1) Aug. 13. 1917. 11-12. Disp. by GEORGE GRANVILLE SUTHERLAND LEVESON GOWER, DUKE AND EARL OF SUTHERLAND, as heir of Entail of the lands and Estate of the Earldom and Estate of Sutherland and the Country of Reay, with consent of himself as an individual-To The Board of Agriculture for Scotland. of (as a Gift to the Nation under a scheme for settling thereon Sailors and Soldiers who have been on service in the present War, and for using part thereof for afforestation) the following lands and others as well the dominium directum as the dominium utile, or as regards parts of the lands which have been feued and of which the *dominium utile* does not belong to said Duke and Earl, both the over-Superiority and Mid-Superiority thereof, viz., the lands of BORGIE and others, being part of the Earldom and Estate of SUTHERLAND and the Country of REAY, in Parishes of Tongue and Farr, with Teinds and Mines of Gold. Silver and Lead, but excluding and reserving therefrom (1) the River Borgie, so far as within or forming part of the boundaries thereof, the solum thereof and the Salmon and other Fishings therein, (2) the tributaries of said River so far as within or forming part of said boundaries, the sola thereof and the Salmon and other Fishings therein, and (3) the whole Lochs and other Rivers and Streams within or forming part of said boundaries, the sola thereof and the Salmon and other Fishings therein, with the exception of the following Lochs, viz., Loch Tuirslighe, Lochan Arbhair, Loch-nan-Ealachan, Loch Nan-Condonna, and Loch-nam-breac, which are included in said subjects disponed,-and reserving (1) right of access to said River, Tributaries, Lochs and Streams, (2) existing rights of Peat cutting on the lands disponed, and (3) right to have an Area, not exceeding 1 Acre, in the vicinity of the Borgie River. re-conveyed to said Duke and Earl, for the erection of a Fishing Lodge (the existing Shooting Lodge being included in said Disp.), and under declarations. Dated Jul. 10, 1917; with Warrant of Registration thereon, on behalf of said Board of Agriculture. Presented by T. M. Wood, Writer, Edinburgh.

ably vest in Bond (dated 14th, and recorded in this Register 21st Sept. 1894) for £16,500, by the deceased Donald Matheson residing at 46 Harcourt Terrace, London, to the Estate Trustees of the Legal and General Life Assurance Society, (II.) Mar. Con. Trustees of ROBERT SALMOND, Manufacturer, Arbroath, and sometime residing at Fernlea near Arbroath (now deceased), and CHRISTINA ANDERSON JOHNSTONE or SALMOND. holders, to the extent of £9000, of Bond (dated 28th Jan., and recorded in this Register 7th Feb. 1905) for £33,000, by Duncan Matheson of Achany and The Lews, to the National Bank of Scotland, Limited, (III.) Trustees of the deceased DAVID CORSAR, Manufacturer, Arbroath, holders to the extent of £3000, of said Bond for £33,000, (IV.) the Members and Moderator of the KIRK SESSION OF THE PARISH OF LOCHS, (V.) the Members and Moderator of the KIRK SESSION OF THE PARISH OF BARVAS, (VI.) the Members and Moderator of the KIRK SESSION OF THE PARISH OF STORNOWAY, (VII.) the Members of the KIRK SESSION OF THE PARISH OF LAIRG, (VIII.) THE NATIONAL BANK OF SCOTLAND. LIMITED, (IX.) Trustees under Trust Settl., &c., and under English Will by Sir JAMES MATHESON of Achany and The

Lib. 51. 103.

24 (No. 1) Aug. 22. 1917. 10—10.30. Disp. by GEORGE GRANVILLE SUTHERLAND LEVESON GOWER, DUKE AND EARL OF SUTHERLAND, heir of entail in possession of the Earldom and Estate of Sutherland and the Country of Reay, and THE CLYNELISH DISTILLERY COMPANY, LIMITED, 12 Torphichen Street, Edinburgh, as HERITORS OF THE PARISH OF CLYNE—To the Parish Council of the Parish of Clyne,—of said Granter's right and interest as Heritors in, to and over the OLD CHURCHYARD, in Parish of CLYNE,—reserving Minerals. Dated Jun. 14 and Jul. 16, 1917; with Warrant of Registration thereon, on behalf of said Parish Council. Transmitted by Post, and presented by Don. Stewart, Register of Sasines.

Lib. 51. 113.

25 (No. 1) Aug. 25. 1917. 10-10.30. Feu Ch. by GEORGE GRANVILLE SUTHERLAND, DUKE AND EARL OF SUTHERLAND—To Christina Munro or Mackenzie, widow of Donald Mackenzie, Plasterer, Golspie, of 528 square Yards of ground, bounded on the south east or front by the Village Street and on the south west by a Lane, being part of the Entailed Earldom and Estate of SUTHER-LAND and Country of REAY, in Village and Parish of GOLSPIE,—reserving Minerals. Dated May 15, 1917; with Warrant of Registration thereon, on behalf of said Grantee. Transmitted by Post, and presented by Don. Stewart, Register of Sasines. Lib. 51. 114.

(No. 1) Sept. 5. 1917. 10----10.30. 26Bond for £200, and Assig. in security, by MARGARET MAC-KENZIE or MUNRO, spouse of Alexander Munro, sometime Post Office, Reay, now Post Office, Bettyhill--To Donald Innes, Farmer, Borlum, Reay, of Lease (dated 14th and 18th Jan., and recorded in this Register 6th Feb. 1893) by the deceased Cromartie Sutherland Leveson Gower, Duke and Earl of Sutherland, to Magnus Sutherland and Eliza Stuart or Sutherland,--of 2400 square Yards of ground, with Dwelling House, &c. thereon, bounded on the south by the Public Road from Bettyhill to Thurso and on the east by the Public Road from Bettyhill to the Free Church, being part of the Earldom and Estate of SUTHERLAND at BETTYHILL, in Parish of Farr. Dated Aug. 20, 1917; with Warrant of Registration thereon, on behalf of said Donald Innes. Transmitted by Post, and presented by John C. Collier, Register of Sasines. Lib. 51. 121.

27 (No. 1) Sept. 14. 1917. 10-10.30. Disch. by MARGARET JOHNSON or BELL and her husband JOHN BELL, Bank of Scotland House, Dornoch,—disburdening of Bond (dated 15th, and recorded in this Register 26th Feb. 1910) for £300, by the late Neil MacKay, Baker and Confectioner, Brora, to Margaret Logan or Johnson,—1555 square Yards of ground, with Buildings thereon, bounded on the north east by GOWER STREET, BRORA, being part of the Earldom and Estate of SUTHERLAND, in Parish of Clyne. Dated Sept. 5, 1917; with Warrant of Registration thereon, on behalf of Factor loco tutoris to George Mackay and Thomas Mackay, pupil children of said Neil Mackay. Transmitted by Post, and presented by John C. Collier, Register of Sasines.

Lib. 51. 123.

Registration thereon, on behalf of Factor *loco tutoris* to George Mackay and Thomas Mackay, pupil children of said Neil Mackay. Transmitted by Post, and presented by John C. Collier, Register of Sasines. Lib. 51. 127.

30 (No. 1) Sept. 21. 1917. 11–12. Disch. by Trustees of the CITY OF ABERDEEN DISTRICT OF THE LOYAL ORDER OF ANCIENT SHEPHERDS (ASHTON UNITY) FRIENDLY SOCIETY,—disburdening of Bond (dated 18th, and recorded in this Register 30th Nov. 1909) for £450, by George Main, formerly Fishery Manager, Bonar Bridge, now Hotel Proprietor, "The Hotel," Newtonmore,— $\frac{1}{4}$  Acre of ground, with Dwelling House, &c. thereon, bounded on the east by the Public Road from Bonar Bridge to Dornoch and on the west by the Bank of the River Kyle, to the south of the Village of BONAR BRIDGE, in Parish of Creich. Dated Sept. 13 and 14, 1917; with Warrant of Registration thereon, on behalf of said George Main. Transmitted by Post, and presented by Don. Stewart, Register of Sasines.

Lib. 51. 129.

31 (No. 1) Oct. 18. 1917. 11—12. Feu Ch. by GEORGE GRANVILLE SUTHERLAND, DUKE AND EARL OF SUTHERLAND—To James M<sup>c</sup>Leod, Blacksmith, Helmsdale,—of 1275 square Yards of ground, bounded on the south west by STRATHNAVER STREET and on the north east by the OLD CAITHNESS ROAD, being part of the Earldom and Estate of SUTHERLAND and the Country of REAY, in Village of HELMSDALE and Parish of Kildonan, reserving Minerals. Dated Oct. 4, 1917; with Warrant of Registration thereon, on behalf of said Grantee. Transmitted by Post, and presented by Don. Stewart, Register of Sasines.

Lib. 51. 131.

32 (No. 1) Oct. 22. 1917. 10-10.30. Feu Ch. by GEORGE GRANVILLE SUTHERLAND, DUKE AND EARL OF SUTHERLAND.—To John Mackay jun., Fisherman, Helmsdale,—of the following subjects (in lieu of Lease, dated 20th Sept. and 14th Nov. 1853, and recorded in this Register 13th Sept. 1895, by George Granville Sutherland Leveson Gower, Duke and Earl of Sutherland, K.G., to James Mackay, of the 2 Lots of ground therein described, which Lease has been renounced), viz., 1143 square Yards of ground, bounded on the south by DUNROBIN STREET, being part of the entailed Earldom and Estate of SUTHERLAND and Country of REAY, in Village of HELMSDALE and Parish of Kildonan,—reserving Minerals. Dated Oct. 4, 1917; with Warrant of Registration thereon, on behalf of said John Mackay jun. Transmitted by Post, and presented by Don. Stewart, Register of Sasines. Lib. 51. 137.

33 (No. 2) Oct. 22. 1917. 11-12. Not. Instrument, Trustees of the deceased DANIEL TURNER OLIVER, Stock and Share Broker, who resided at 26 Fountainhall Road, Edinburgh (sometime Stockbroker, 9 North Saint David Street there),—of 18,879 square Yards of ground, bounded on the south east partly by the Public Road from Golspie to Helmsdale and on the north west partly by a Service Road, being part of the Earldom and Estate of SUTHERLAND and Country of REAY, at WEST HELMSDALE, in Parish of Kildonan;—on Extract Gen. Trust Disp. and Settl., dated 21st Mar. 1916, and registered in Books of Council and Session 13th Feb. 1917, by said Daniel Turner Oliver; and another Writ; with Warrant of Registration thereon, on behalf of said 35

Not.

some 32 ( burn and Suth Duk of B back west by \$ DAL date

Sessi

Writ

said

Stew

36 Disci Pron disbu 16th Bror Nige [whe Build being the C COL of Re

and

Don

37 Disp her Nige Exci Yarc of th Esta Pari: Date tion More

38 Disc som Hot reco Fras grov Pub RAI 1917 Joh hill, Stev

MACKAY, pupil children of the late Neil Mackay, Baker and Confectioner, Brora—To Ann Mackay or Wilson, widow, Baker, Brora,—of 1555 square Yards of ground, with Buildings thereon, bounded on the north east by GOWER STREET, BRORA, being part of the Earldom and Estate of SUTHERLAND, in Parish of Clyne. Dated Sept. 4, 1917; with Warrant of Registration thereon, on behalf of said Grantee. Transmitted by Post, and presented by John C. Collier, Register of Sasines.

Lib. 51. 125.

29 (No. 1) Sept. 18. 1917. 12—1. Disch. by CATHERINE MACKAY residing sometime in Dornoch, now in Aberdeen, widow,—disburdening of Bond (dated 15th, and recorded in this Register 28th Feb. 1910) for £250, by Neil Mackay, Baker and Confectioner, Brora, to Donald Mackay,—1555 square Yards of ground, with Buildings thereon, bounded on the north east by GOWER STREET, BRORA, being part of the Earldom and Estate of SUTHERLAND, in Parish of Clyne. Dated Aug. 31, 1917; with Warrant of Trustees. Presented by Robert Liddle, Writer, Edinburgh. Lib. 51. 143.

34 (No. 1) Nov. 8. 1917. 10-10.30. Disp. by JOHN POLSON, M.A., residing sometime at 12 Moncrieff Terrace, now at 9 Gladstone Terrace, Edinburgh -To William Cowie (Rover), Fisherman, Stafford Street, Helmsdale,-of Piece of ground, bounded on south by and extending 44 Feet 6 inches along DUNROBIN STREET, HELMSDALE, with Buildings thereon, being part of subjects [1660 square Yards of the Earldom and Estate of SUTHER-LAND], described in Feu Ch. to Robert Robertson Hill, recorded in this Register 29th Aug. 1890, in Parish of Kildonan,-under reservation of right of access to the east Door and the north end of the Drill Hall adjoining on the west by the Entry referred to and right to lay Drainage Pipes along said Entry. Dated Oct. 27, 1917; with Warrant of Registration thereon, on behalf of said Grantee. Transmitted by Post, and presented by Don. Stewart, Register of Sasines. Lib. 51. 145.

35 (No. 1) Nov. 9. 1917. 10-10.30. Not. Instrument, Trustees of the deceased JAMES DUFF, sometime of the Ordnance Survey in Dublin, and residing at 32 Oxmantown Road there, thereafter residing at Bannock-burn House, Helmsdale,—of Lease (dated 19th Aug. 1840 and 13th Mar. 1852, and recorded in Register of Sasines for Sutherlandshire, &c. 27th Sept. 1867) by George Granville, Duke and Earl of Sutherland, to Robert Mackay,--of 2 Lots of Building ground measuring 100 Feet in front and 90 Feet back, and bounded on the east by a Lane 10 Feet wide, on the west or front by LILLESHALL STREET and on the north by STRATHNAVER STREET, in the Village of HELMS-DALE and Parish of Loth ;--on Gen. Trust Disp. and Settl., dated 3rd Aug. 1897, and recorded in Books of Council and Session 17th Oct. 1917, by said James Duff; and another Writ; with Warrant of Registration thereon, on behalf of said Trustees. Transmitted by Post, and presented by Don. Stewart, Register of Sasines.

Lib. 51. 148.

36 (No. 2) Nov. 9. 1917. 10-10.30. Disch. by DONALD SUTHERLAND, sometime Farmer, Proncy, Dornoch, now residing at Proncy House, Helmsdale,disburdening of Bond (dated 15th, and recorded in this Register 16th Aug. 1911) for £100, by Janet Jack or Mackay residing in Brora, and her husband George Mackay, Civil Servant, Northern Nigeria,—the subjects and others described in said Bond [wherein are described 1209 square Yards of ground, with Buildings thereon, to the west of the Tweed Mills, BRORA, being part of the Earldom and Estate of SUTHERLAND and the Country of REAY, in Parish of Clyne, with access from the COLLIERY ROAD]. Dated Oct. 12, 1917; with Warrant of Registration thereon, on behalf of said Janet Jack or Mackay and George Mackay. Transmitted by Post, and presented by Don. Stewart, Register of Sasines.

Lib. 51. 150.

37 (No. 1) Nov. 12. 1917. 1-2. Disp. by JANET JACK or MACKAY residing in Brora, and her husband GEORGE MACKAY, Civil Servant, Northern Nigeria, presently residing in Brora—To William Cromb, Excise Officer, residing at Clynebank, Brora,—of 1209 square Yards of ground, with Dwelling House thereon, to the west of the Tweed Mills, BRORA, being part of the Earldom and Estate of SUTHERLAND and the Country of REAY, in Parish of Clyne, with access from the COLLIERY ROAD. Dated and ratified Oct. 4, 1917; with Warrant of Registration thereon, on behalf of said Grantee. Presented by David M. More, Solicitor, Edinburgh.

Lib. 51. 151.

38 (No. 1) Nov. 13. 1917. 10-10.30. Disch. by JANE PATERSON or MACKAY, widow, residing sometime at Park Cottage, Golspie, now at Drumnadrochit Hotel, Inverness,—disburdening of Bond (dated 7th, and recorded in this Register 12th Jul. 1910) for £350, by George Fraser, Builder, Backies, Golspie,-2616 square Yards of ground, with Buildings thereon, bounded on the south by the Public Road from Golspie to the Littleferry, near GOLSPIE RAILWAY STATION, in Parish of Golspie. Dated Oct. 22. 1917; with Warrant of Registration thereon, on behalf of John Fraser, Chemist, residing at 42 Lawrence Street, Dowanhill, Glasgow. Transmitted by Post, and presented by Don. Stewart, Register of Sasines.

Lib. 51. 153.

2

Parishes of Tongue and Farr, being the lands and others described in Disp. to the Board of Agriculture for Scotland, recorded in this Register 13th Aug. 1917, and (Third) said Duchess, with consent foresaid,-restricts the security constituted by said Bond of Annuity, and said Trustees restrict the security constituted by said Bond of Provision, to the lands and others contained in said Bond of Annuity and Bond of Provision respectively, other than those now and previously disburdened. Dated Nov. 3, 13 and 20, 1917; with Warrant of Registration thereon, on behalf of said first mentioned Duke. Transmitted by Post, and presented by Don. Stewart, Register of Sasines.

Lib. 51. 154.

40 (No. 1) Dec. 11. 1917. 10-10.30. Disp. by Trustee under Trust Deed for behoof of Creditors by DONALD MACGREGOR, Mason Contractor, Bonar Bridge, with consent of said Donald MacGregor-To Alexander Mac-Gregor, Mason there,—of Piece of ground, with Dwelling House, &c. thereon, in Village of BONAR BRIDGE and Parish of Creich, being part of the subjects described in Feu Disp. to the deceased George MacGregor residing at Bonar Bridge, recorded in Register of Sasines for Sutherlandshire, &c. 9th Jan. 1863 [wherein is described Lot of ground measuring  $68\frac{1}{2}$  Feet in front by 130 Feet back, with Dwelling House, &c. thereon, bounded on the south by the Parliamentary Road and on the west by a Passage 10 Feet wide, being part of the Estate of SKIBO, in Village of Bonar Bridge and Parish of Creech]. Dated Oct. 21, 1902; with Warrant of Registration thereon, of said Disp. and of relative Not. Instrument, on behalf of George Frederick MacGregor, Bank Teller, Bank of Scotland. Inverness. Transmitted by Post, and presented by R. Burke, Register of Sasines.

Lib. 51. 161.

41 (No. 2) Dec. 11. 1917. 10-10.30. Not. Instrument, GEORGE FREDERICK MACGREGOR, Bank Teller, Bank of Scotland, Inverness,---of the subjects in the immediately preceding Minute ;- on the Disp. in said Minute; and Extract Decr. of Gen. Serv., dated 24th Jul., and recorded in Chancery 3rd Aug. 1917, of said George Frederick MacGregor, as heir of Alexander MacGregor, Mason, Bonar Bridge; with Docquet and Warrant of Registration, on behalf of said George Frederick Macgregor, both written thereon. Transmitted by Post, and presented by R. Burke, Register of Sasines.

Lib. 51. 163.

42 (No. 1) Dec. 13. 1917. 11-12. Feu Ch. by GEORGE GRANVILLE SUTHERLAND, DUKE AND EARL OF SUTHERLAND-To Margaret Isabella Jane Mackenzie, Torbreck House, Golspie, of 578 square Yards of ground, bounded on the south east by the Village Street, being part of the Entailed Earldom and Estate of SUTHERLAND and Country of REAY, in Village and Parish of GOLSPIE,reserving Minerals. Dated Oct. 4, 1917; with Warrant of Registration thereon, on behalf of said Grantee. Transmitted by Post, and presented by R. Burke, Register of Sasines.

Lib. 51. 164.

(No. 1) Dec. 20. 1917. 10-10.30. Disch. by THE STANDARD PROPERTY INVESTMENT COMPANY, LIMITED, Edinburgh,---disburdening of Bond of Credit (dated 9th, and recorded in this Register 29th Jul. 1907) for £100, by Thomas Mackay, Fisherman, Helmsdale, —Piece of ground [592 square Yards], in SUTHERLAND

(No. 1) Dec. 3. 1917. 10-10.30. 39 Deed of Restriction, -whereby (First) EILEEN GWLADYS, DUCHESS OF SUTHERLAND (formerly MARCHIONESS OF STAFFORD), with consent of her husband George Granville Sutherland Leveson Gower, Duke and Earl of Sutherland (formerly Marquess of Stafford),-disburdens of Bond of Annuity (dated 11th, and recorded in this Register 30th Jul. 1912) for an annuity of £4000, by said Duke, with consent of the now deceased Cromartie Sutherland Leveson Gower, Duke and Earl of Sutherland, K.G., and (Second) Trustees for the younger children of the marriage between said first mentioned Duke and Duchess, or of any other subsequent marriage to be contracted by him and the issue per stirpes of any child predeceasing,--disburden of Bond of Provision (dated 6th Jun. and 4th Jul., and recorded in this Register 7th Sept. 1912) for £60,000, by said first mentioned Duke, with consent of said Cromartie, Duke and Earl of Sutherland,-the following parts of the Earldom and Estate of SUTHERLAND and Country of Reay, viz., (I.) the lands of KINLOCHBERVIE and others, in Parish of Eddrachilles, being the lands and others described in Disp. to George Morrison, Hotelkeeper, Ullapool, recorded in this Register 31st Aug. 1916, and (II.) the lands of Borgie and others, in STREET, HELMSDALE, being the subjects described in said Bond. Dated Dec. 7, 1917; with Warrant of Regis-tration thereon, on behalf of said Thomas Mackay. Transmitted by Post, and presented by R. Burke, Register of Sasines.

Lib. 51. 170.

(No. 1) Dec. 24. 1917. 10-10.30. 44 Disp. by CHARLES DEANS BARROW, sometime residing at Holmewood, Tunbridge Wells, Kent, now Col. of the Queens Own Royal West Kent Reg., Chatham, with consent of Alexander Ross, Engine Driver, Dornoch-To Rosie Annat Mackay or Ross, wife of said Alexander Ross,-of 23 Poles 22 square yards 71 square feet of ground, bounded on the west by DOG STREET, sometime part of the Estate of BALLOAN, in Burgh and Parish of DORNOCH. Dated Nov. 19 and 27. 1917; with Warrant of Registration thereon, on behalf of said Grantee. Transmitted by Post, and presented by R. Burke, Register of Sasines.

Lib. 51. 171.

1

45 (No. 1) Dec. 31. 1917. 10-10.30. Not. Instrument, JOHN ANDERSON GORDON, 2nd Reserve Park, Canadian Army Service Corps, presently in France,—of Lot of ground [37 Poles Scots, bounded on the south by the PARLIAMENTARY ROAD], part of the Estate of SKIBO, at CLASHMUGACH, in Parish of Dornoch, being the subjects described in Feu Disp. to Robert Gordon, recorded in this Register 3rd May 1876;—on Extract Gen. Disp. and Settl., dated 21st Apr. 1905, and recorded in Books of Council and Session 15th Nov. 1917, by Mary Gordon residing at Clashmore, Parish of Dornoch; and another Writ; with Warrant of Registration thereon, on behalf of said John Anderson Gordon. Transmitted by Post, and presented by John C. Collier, Register of Sasines.

Lib. 51. 174.

Printed under the authority of His Majesty's Stationery Office by NEILL & Co., LTD., Edinburgh.